

# **Board of County Commissioners**

Eva J. Henry - District #1 Charles "Chaz" Tedesco - District #2 Emma Pinter - District #3 Steve O'Dorisio - District #4 Lynn Baca - District #5

### PUBLIC HEARING AGENDA

NOTICE TO READERS: The Board of County Commissioners' meeting packets are prepared several days prior to the meeting. This information is reviewed and studied by the Board members to gain a basic understanding, thus eliminating lengthy discussions. Timely action and short discussion on agenda items does not reflect a lack of thought or analysis on the Board's part. An informational packet is available for public inspection in the Board's Office one day prior to the meeting.

### THIS AGENDA IS SUBJECT TO CHANGE

Tuesday August 2, 2022 9:30 AM

- 1. ROLL CALL
- 2. PLEDGE OF ALLEGIANCE
- 3. MOTION TO APPROVE AGENDA
- 4. AWARDS AND PRESENTATIONS
- 5. PUBLIC COMMENT
  - A. Citizen Communication

During this portion of the meeting, the board will hear public comment. The Chair will determine how much time is reserved for public comment and how much time is permitted for each speaker.

## **B.** Elected Officials' Communication

### 6. CONSENT CALENDAR

A. List of Expenditures Under the Dates of July 18-2	22, 2022
--	----------

- **B.** Minutes of the Commissioners' Proceedings from July 26, 2022
- C. Resolution Approving Development Agreement between Adams County and

73rd Avenue Properties, LLC

**D.** Resolution Approving Abatement Petitions and Authorizing the Refund of

Taxes for Account Numbers P0038109, R0204619, R0204620,

R0204621, R0204622, P0038437, P0038110, R0005330, R0051396, and

P0037735

**E.** Resolution Accepting Warranty Deed Conveying Property from John C.

Burgess and Daniel L. Whelan to Adams County for Road Right-of-Way

F. Resolution Accepting Warranty Deed Conveying Property from William J. Rinkor to Adams County for Road Right-of-Way G. Resolution Accepting Special Warranty Deed Conveying Property from Juan M. Uribe to Adams County for Road Right-of-Way H. Resolution Accepting Warranty Deed Conveying Property from George Wilson and Sandra G. Skinner to Adams County for Road Right-of-Way I. Resolution Accepting Warranty Deed Conveying Property from The Angelina Helen Lucero Trust Dated January 8, 2009, to Adams County for Road Right-of-Way J. Resolution Accepting Quitclaim Deed Conveying Property from Andrew Miller to Adams County for Road Right-of-Way K. Resolution Accepting Special Warranty Deed Conveying Property from Katherine Goodman to Adams County for Road Right-of-Way Resolution Accepting Special Warranty Deed Conveying Property from L. Manuela O. Cocoa and Francisca Cocoa to Adams County for Road Right-of-Way M. Resolution Accepting Warranty Deed Conveying Property from Richard Kevin Schneider Trust to Adams County for Road Right-of-Way N. Resolution Accepting Special Warranty Deed Conveying Property from Guerrero Balbuena-Mendez to Adams County for Road Right-of-Way Resolution Accepting Special Warranty Deed Conveying Property from Ο. Cleper Homar Moreno to Adams County for Road Right-of-Way P. Resolution Accepting Warranty Deed Conveying Property from Dennis Gorham to Adams County for Road Right-of-Way Q. Resolution Accepting Warranty Deed Conveying Property from Declan Gallagher and Lauren V. Gallagher to Adams County for Road Right-of-Way R. Resolution Accepting Quitclaim Deed Conveying Property from Security Realty Company to Adams County for Right-of-Way Purposes S. Resolution Accepting Bargain and Sale Deed Conveying Property from Security Realty Company to Adams County for Right-of-Way Purposes T. Resolution Approving Development Agreement between Adams County and Trash Mahal Colorado, LLC and Receipt of Collateral in the Amount of \$229,096.71 U. Resolution Approving Right-of-Way Agreement between Adams County and Central 62 Acquisitions, LLC, for Property Necessary for the 62nd Avenue Roadway and Drainage Improvements Project from Pecos Street to Washington Street V. Resolution Approving an Intergovernmental Agreement for the Provision of Law Enforcement and Administrative Records Support Services between Adams County and Commerce City Colorado W. Resolution Approving an Intergovernmental Agreement for the Provision of Law Enforcement and Administrative Records Support Services between Adams County and Brighton, Colorado X. Resolution Approving Intergovernmental Agreement between the E-470 Public Highway Authority, City of Brighton, and Adams County, Colorado Regarding E-470 and Sable Boulevard Interchange Funding and Construction

- Y. Order Terminating a Declaration of a Disaster in and for Adams County, Colorado
- **Z.** Resolution Approving the Project Funding Agreement for Globeville Improvements between Adams County, the City and County of Denver, and the Denver Urban Renewal Authority

### 7. NEW BUSINESS

# A. COUNTY MANAGER

1. Resolution Approving Amendment One to the Agreement between Adams County and A-1 Chipseal Co., in the Amount of \$1,277,481.25, for 2022 Gravel Chip Seal

# **B. COUNTY ATTORNEY**

# 8. Motion to Adjourn into Executive Session Pursuant to C.R.S. 24-6-402(4)(b) for Legal Advice and Update Regarding Treasurer Litigation

# 9. LAND USE HEARINGS

### A. Cases to be Heard

- 1. RCU2022-00015 Gutierrez Rezone (Continuance)
- 2. PLT2021-00012 Lefor Major Subdivision Preliminary Plat
- 3. RCU2021-00023 GCSA Event Center

# 10. ADJOURNMENT

AND SUCH OTHER MATTERS OF PUBLIC BUSINESS WHICH MAY ARISE

# County of Adams

# **Net Warrant by Fund Summary**

Fund	Fund	
Number	Description	Amount
1	General Fund	1,662,632.16
4	Capital Facilities Fund	763,520.68
5	Golf Course Enterprise Fund	15,474.12
6	Equipment Service Fund	12,637.89
7	Stormwater Utility Fund	8,555.00
13	Road & Bridge Fund	1,595,517.41
19	Insurance Fund	1,189,624.55
28	Open Space Sales Tax Fund	809,465.13
31	Head Start Fund	11,014.10
34	Comm Services Blk Grant Fund	50,916.73
35	Workforce & Business Center	78,499.51
43	Colorado Air & Space Port	49,061.68
50	FLATROCK Facility Fund	3,730.42
94	Sheriff Payables	2,842.00
		6,253,491.38

# County of Adams

1	General Fund

Warrant	Supplier No	Supplier Name	Warrant Date	Amount
00009271	383698	ALLIED UNIVERSAL SECURITY SERV	7/20/2022	82,351.83
00009273	378404	CARUSO JAMES LOUIS	7/20/2022	5,625.00
00009274	37193	CINA & CINA FORENSIC CONSULTIN	7/20/2022	17,400.00
00009276	1052521	COCREATE COEVOLVE LLC	7/20/2022	750.00
00009277	625677	CODE 4 SECURITY SERVICES LLC	7/20/2022	467.22
00009278	369566	MAINTENANCE CHEF LLC	7/20/2022	1,129.51
00009279	1267815	MARATHON LEADERSHIP LLC	7/20/2022	2,250.00
00009281	145355	SANITY SOLUTIONS INC	7/20/2022	97,710.51
00009283	227044	SOUTHWESTERN PAINTING	7/20/2022	39,088.00
00009287	191633	CIVICPLUS Ilc	7/21/2022	10,100.00
00009288	51334	CREDITRON	7/21/2022	758.33
00009289	36884	EMBRY SANDRA	7/21/2022	36.00
00009293	1267815	MARATHON LEADERSHIP LLC	7/21/2022	1,850.00
00009294	5449	NORTH METRO TASK FORCE	7/21/2022	41,185.28
00009295	1178800	P8 D-C INDUSTRIAL LAST MILE LL	7/21/2022	227,916.86
00009297	1275180	ROMEO ENTERTAINMENT GROUP INC	7/21/2022	40,401.64
00009299	227044	SOUTHWESTERN PAINTING	7/21/2022	27,522.00
00009304	737980	WOLD ARCHITECTS AND ENGINEERS	7/21/2022	5,919.38
00009307	5449	NORTH METRO TASK FORCE	7/22/2022	98,332.60
00772300	410759	ABC LEGAL SERVICES	7/21/2022	19.00
00772301	13884	ADAMS COUNTY SHERIFF	7/21/2022	1,925.06
00772302	91631	ADAMSON POLICE PRODUCTS	7/21/2022	908.88
00772303	1128011	ADT COMMERCIAL LLC	7/21/2022	185.00
00772304	630412	ADVANCED LAUNDRY SYSTEMS	7/21/2022	515.96
00772306	35810	AJI FENCE LTD	7/21/2022	54,135.00
00772310	950536	ALICIA AVILA STENOGRAPHER SERV	7/21/2022	87.00
00772311	1286192	ALLEN AUDREY	7/21/2022	100.00
00772312	1286442	ALVAREZ ZUNIGA ALMA	7/21/2022	19.00
00772313	1274436	AMERICAN EAGLE ATTORNEY SERVIC	7/21/2022	19.00
00772314	1210347	ANIMAL CRACKER CONSPIRACY	7/21/2022	7,000.00
00772315	1286438	ANTHONY BENJAMIN FRANCIS	7/21/2022	19.00
00772316	221351	APEX SYSTEMS GROUP LLC	7/21/2022	17,177.36
00772317	678947	ARAPAHOE COUNTY COMMUNITY RESO	7/21/2022	9,734.19
00772318	1282242	ARELLANO RACHEL K	7/21/2022	9.00
00772321	422618	BARTON MICHAEL	7/21/2022	150.00
00772322	993099	BAYAUD ENTERPRISES INC	7/21/2022	50,155.48

2

# **County of Adams**

# **Net Warrants by Fund Detail**

**General Fund** 

Warrant	Supplier No	Supplier Name	Warrant Date	Amount
00772323	1273465	BECKER JENNIFER	7/21/2022	36.00
00772324	47314	BOGAN JOAN	7/21/2022	150.00
00772325	490725	BREAK THRU BEVERAGE	7/21/2022	4,236.29
00772326	13160	BRIGHTON CITY OF (WATER)	7/21/2022	1,980.44
00772327	13160	BRIGHTON CITY OF (WATER)	7/21/2022	863.22
00772328	13160	BRIGHTON CITY OF (WATER)	7/21/2022	5,288.44
00772329	13160	BRIGHTON CITY OF (WATER)	7/21/2022	158.41
00772330	13160	BRIGHTON CITY OF (WATER)	7/21/2022	19,726.95
00772331	13160	BRIGHTON CITY OF (WATER)	7/21/2022	30,173.26
00772332	1286435	BRINGING JUSTICE HOME	7/21/2022	19.00
00772333	38750	BUSSARD REX	7/21/2022	300.00
00772334	726898	CA SHORT COMPANY	7/21/2022	19,760.59
00772336	134826	CASA OF ADAMS & BROOMFIELD COU	7/21/2022	7,500.00
00772338	112904	CHRISTIAN VICKI	7/21/2022	150.00
00772340	852482	CLEARWAY ENERGY GROUP LLC	7/21/2022	1,533.27
00772343	5407	COLO DEPT OF LABOR & EMPLOYME	7/21/2022	80.00
00772345	460842	COLO INFORMATION SHARING CONSO	7/21/2022	8,140.00
00772348	252174	COLORADO COMMUNITY MEDIA	7/21/2022	51.92
00772349	252174	COLORADO COMMUNITY MEDIA	7/21/2022	26.40
00772350	1052113	COLORADO POVERTY LAW PROJECT	7/21/2022	8,318.60
00772351	1286431	CONNOLLY LAW FIRM	7/21/2022	19.00
00772352	13565	CORE ELECTRIC COOPERATIVE	7/21/2022	1,904.20
00772353	1189578	COVETRUS PHARMACY SERVICES LLC	7/21/2022	640.80
00772354	218467	CRAMER STEPHEN S	7/21/2022	150.00
00772355	885561	CYR RENEE MICHELE	7/21/2022	1,000.00
00772356	1286470	DAVEY SHANAN	7/21/2022	500.00
00772357	6136	DEPT OF PUBLIC SAFETY	7/21/2022	204.54
00772359	101347	DHM DESIGNS	7/21/2022	123,154.17
00772360	96944	DIVISION OF OIL AND PUBLIC SAF	7/21/2022	30.00
00772362	808844	DUPRIEST JOHN FIELDEN	7/21/2022	65.00
00772363	221698	DURANGO CREDIT AND COLLECTION	7/21/2022	19.00
00772365	510586	EGAN PRINTING CO	7/21/2022	48.00
00772368	239516	EWING DEBORAH JUNE	7/21/2022	150.00
00772374	541231	FINELINE GRAPHICS	7/21/2022	758.20
00772375	885562	FINNING DENISE M	7/21/2022	1,000.00
00772376	698569	FOREST SEAN	7/21/2022	65.00

3

# County of Adams **Net Warrants by Fund Detail**

1	General Fund

Warrant	Supplier No	Supplier Name	Warrant Date	Amount
00772377	1286471	FRITZ BENJAMIN	7/21/2022	500.00
00772378	1286434	FURR KATRINA CANDA	7/21/2022	19.00
00772379	12689	GALLS LLC	7/21/2022	4,010.91
00772380	293118	GARNER, ROSIE	7/21/2022	65.00
00772381	198893	GE JOHNSON CONSTRUCTION CO	7/21/2022	74,256.56
00772383	1286473	GLASER JUDITH H	7/21/2022	300.00
00772385	1004844	GPS SERVERS LLC	7/21/2022	57.00
00772387	1286439	HALL LAWANDA MONIQUE	7/21/2022	19.00
00772390	293122	HERRERA, AARON	7/21/2022	65.00
00772391	4387	HETTINGER KATHLEEN S	7/21/2022	150.00
00772392	486419	HIGH COUNTRY BEVERAGE	7/21/2022	1,900.25
00772393	8721	HILL & ROBBINS	7/21/2022	2,666.61
00772395	358482	HOLST AND BOETTCHER	7/21/2022	19.00
00772397	5814	I70 SCOUT THE	7/21/2022	19.80
00772398	5814	I70 SCOUT THE	7/21/2022	19.80
00772399	433932	INDUSTRIAL PIPE SOLUTIONS	7/21/2022	125.00
00772400	535598	JACHIMIAK PETERSON KUMMER LLC	7/21/2022	1,131.00
00772403	1286444	JORDAN ASHLEY N	7/21/2022	52.00
00772407	1286393	LUCERO ERIN	7/21/2022	170.00
00772409	1210186	MARIACHI VOCES MEXICANAS	7/21/2022	1,950.00
00772411	1195350	MCLAUGHLIN MEGHAN ANNE	7/21/2022	300.00
00772413	729564	METRO TRANSPORTATION PLANNING	7/21/2022	5,010.30
00772414	1286432	MICHAEL J BELFONTE PC	7/21/2022	19.00
00772415	85060	MILE HIGH GOLF CARS	7/21/2022	2,870.00
00772417	1286443	MONTOYA LISA MARIE	7/21/2022	19.00
00772418	374475	MOORE LAW GROUP APC	7/21/2022	19.00
00772419	1286469	MOORE MEREDITH	7/21/2022	150.00
00772420	13719	MORGAN COUNTY REA	7/21/2022	190.74
00772421	1286194	MOVING NEXT DOOR	7/21/2022	4,998.00
00772422	1195346	MURDOCH BRUCE	7/21/2022	225.00
00772424	13591	MWI ANIMAL HEALTH	7/21/2022	6,428.02
00772425	1270598	NELSON AND KENNARD	7/21/2022	38.00
00772426	20458	NORTHSIDE EMERGENCY PET CLINIC	7/21/2022	150.00
00772428	1175934	NURF TERF LLC	7/21/2022	5,000.00
00772429	949999	OFFICESCAPES OF DENVER LLLP	7/21/2022	17,220.21
00772431	172146	PARKS JERELD M	7/21/2022	200.00

# County of Adams

1	General Fund

Warrant	Supplier No	Supplier Name	Warrant Date	Amount
00772433	176366	PETERSON MICHELLE	7/21/2022	150.00
00772434	350851	PHIPPEN ANNELIESE	7/21/2022	150.00
00772435	39496	PIPER COMMUNICATION SERVICES I	7/21/2022	1,521.00
00772436	44148	PRO FORCE LAW ENFORCEMENT	7/21/2022	10,664.04
00772438	216245	PUSH PEDAL PULL INC	7/21/2022	5,120.60
00772439	697847	QUEEN LARRY	7/21/2022	200.00
00772440	805836	RAY L HUGHES ATTORNEY AT LAW	7/21/2022	38.00
00772441	64382	REDDY ICE CORPORATION	7/21/2022	10,110.00
00772442	53054	RICHARDSON SHARON	7/21/2022	65.00
00772445	668737	ROCKY MOUNTAIN PARKING LOT SER	7/21/2022	720.00
00772446	977432	ROCKY MOUNTAIN PERFORMANCE EXC	7/21/2022	10,000.00
00772447	51032	ROTARY CLUB OF NORTHGLENN THOR	7/21/2022	500.00
00772449	1286107	RUEGSEGGER SIMONS & STERN LLC	7/21/2022	99.00
00772450	23946	SAFEGUARD BUSINESS SYSTEMS	7/21/2022	637.42
00772451	1286031	SCHOOL OF ROCK BROOMFIELD	7/21/2022	500.00
00772453	1286440	SEUBERT MATTHEW	7/21/2022	19.00
00772455	358487	SHARP RUTH A	7/21/2022	19.00
00772456	1286675	SOLENBERGER DIANA	7/21/2022	150.00
00772457	599714	SUMMIT FOOD SERVICE LLC	7/21/2022	8,821.43
00772458	426037	SWIRE COCA-COLA USA	7/21/2022	953.60
00772459	1179365	TAG PROCESS SERVICE	7/21/2022	19.00
00772461	41127	TK ELEVATOR	7/21/2022	74,933.76
00772462	93323	TOUCH SONIC TECHNOLOGIES INC	7/21/2022	17,280.00
00772463	1094	TRI COUNTY HEALTH DEPT	7/21/2022	6,295.77
00772464	1094	TRI COUNTY HEALTH DEPT	7/21/2022	8,762.15
00772465	35211	TRI STATE FIREWORKS INC	7/21/2022	48,000.00
00772466	1270310	TRINITY SERVICES GROUP INC	7/21/2022	8,397.29
00772467	666214	TYGRETT DEBRA R	7/21/2022	500.00
00772468	13262	TYLER TECHNOLOGIES INC	7/21/2022	53,775.76
00772470	1007	UNITED POWER (UNION REA)	7/21/2022	106.64
00772471	1007	UNITED POWER (UNION REA)	7/21/2022	26,003.75
00772472	1007	UNITED POWER (UNION REA)	7/21/2022	187.72
00772473	1007	UNITED POWER (UNION REA)	7/21/2022	36,608.00
00772474	1007	UNITED POWER (UNION REA)	7/21/2022	2,906.00
00772475	1007	UNITED POWER (UNION REA)	7/21/2022	178.57
00772476	1007	UNITED POWER (UNION REA)	7/21/2022	744.23

**General Fund** 

# **Net Warrants by Fund Detail**

	<u> </u>		
Supplier No	Supplier Name	Warrant Date	Amount
1007	UNITED POWER (UNION REA)	7/21/2022	1,245.34
1007	UNITED POWER (UNION REA)	7/21/2022	83.20
1007	UNITED POWER (UNION REA)	7/21/2022	78.65
1007	UNITED POWER (UNION REA)	7/21/2022	5,592.70
1007	UNITED POWER (UNION REA)	7/21/2022	4,186.53
1007	UNITED POWER (UNION REA)	7/21/2022	7,137.20
1007	UNITED POWER (UNION REA)	7/21/2022	12,217.07
1007	UNITED POWER (UNION REA)	7/21/2022	7,389.16
1007	UNITED POWER (UNION REA)	7/21/2022	58.16
1007	UNITED POWER (UNION REA)	7/21/2022	22,523.24
1007	UNITED POWER (UNION REA)	7/21/2022	567.75
1038	WAGNER RENTS INC	7/21/2022	4,999.49
13822	XCEL ENERGY	7/21/2022	3,026.87
13822	XCEL ENERGY	7/21/2022	5,174.36
13822	XCEL ENERGY	7/21/2022	2,760.28
13822	XCEL ENERGY	7/21/2022	176.40
13822	XCEL ENERGY	7/21/2022	12,693.74
13822	XCEL ENERGY	7/21/2022	17,310.81
13822	XCEL ENERGY	7/21/2022	8,161.87
13822	XCEL ENERGY	7/21/2022	625.62
	1007 1007 1007 1007 1007 1007 1007 1007	1007 UNITED POWER (UNION REA) 1038 WAGNER RENTS INC 13822 XCEL ENERGY	1007       UNITED POWER (UNION REA)       7/21/2022         1038       WAGNER RENTS INC       7/21/2022         13822       XCEL ENERGY       7/21/2022

1,662,632.16 **Fund Total** 

5

Page -

# **Net Warrants by Fund Detail**

**Capital Facilities Fund** 

Warrant	Supplier No	Supplier Name	Warrant Date	Amount
00009298	104910	SAUNDERS CONSTRUCTION INC	7/21/2022	515,941.48
00009305	737980	WOLD ARCHITECTS AND ENGINEERS	7/21/2022	4,000.00
00772371	346750	FACTORY MOTOR PARTS	7/21/2022	28,268.00
00772405	40395	KUMAR & ASSOCIATES INC	7/21/2022	4,061.50
00772423	986500	MW GOLDEN CONSTRUCTORS	7/21/2022	191,518.10
00772444	844969	RLH ENGINEERING INC	7/21/2022	6,131.03
00772448	248870	ROTH SHEPPARD ARCHITECTS	7/21/2022	13,600.57
			Fund Total	763,520,68

Page -

5	Golf Course Enterprise Fund				
	Warrant	Supplier No	Supplier Name	Warrant Date	Amount
	00009296	6177	PROFESSIONAL RECREATION MGMT I	7/21/2022	15,474.12
				Fund Total	15,474.12

Page -

6	Equipment Service Fund					
	Warrant	Supplier No	Supplier Name	Warrant Date	Amount	
	00772339	43659	CINTAS FIRST AID & SAFETY	7/21/2022	463.76	
	00772372	346750	FACTORY MOTOR PARTS	7/21/2022	8,615.40	
	00772396	4170	HONNEN EQUIPMENT CO	7/21/2022	3,558.73	
				Fund Total	12,637.89	

Page -

7	Stormwater Utility Fund						
	Warrant	Supplier No	Supplier Name	Warrant Date	Amount		
	00772361	128693	DREXEL BARRELL & CO	7/21/2022	8,555.00		
				Fund Total	8,555.00		

10

# County of Adams **Net Warrants by Fund Detail**

13 Road & Bridge Fund

Warrant	Supplier No	Supplier Name	Warrant Date	Amount
00009290	1180246	HC PECK & ASSOCIATES INC	7/21/2022	27,926.00
00009291	1180246	HC PECK & ASSOCIATES INC	7/21/2022	295,813.00
00009292	1180246	HC PECK & ASSOCIATES INC	7/21/2022	589,344.00
00772299	1286403	8150 - 8160 STEELE ST LLC	7/21/2022	810.00
00772305	1285211	AGUIRRE TOMASA	7/21/2022	1,450.00
00772308	13074	ALBERT FREI & SONS INC	7/21/2022	31,985.04
00772320	1286401	BARRON SANTIAGO	7/21/2022	1,600.00
00772337	1286398	CHAVEZ MELECIO	7/21/2022	1,780.00
00772358	237568	DESIGN WORKSHOP	7/21/2022	9,478.95
00772367	534975	EP&A ENVIROTAC INC	7/21/2022	18,102.50
00772382	1156223	GEOCAL INC	7/21/2022	1,108.15
00772384	212385	GMCO CORPORATION	7/21/2022	60,605.33
00772401	506641	JK TRANSPORTS INC	7/21/2022	54,391.96
00772404	28851	JR ENGINEERING LTD	7/21/2022	1,730.00
00772406	40395	KUMAR & ASSOCIATES INC	7/21/2022	940.50
00772408	13082	LUMIN8 TRANSPORTATION TECHNOLO	7/21/2022	8,233.68
00772410	9379	MARTIN MARTIN CONSULTING ENGIN	7/21/2022	90,328.00
00772430	525686	OUTTA CONTROL DESIGNS	7/21/2022	5,451.24
00772452	1184363	SCOTT CONTRACTING	7/21/2022	308,963.07
00772488	1007	UNITED POWER (UNION REA)	7/21/2022	23.16
00772489	1007	UNITED POWER (UNION REA)	7/21/2022	101.56
00772490	1007	UNITED POWER (UNION REA)	7/21/2022	16.50
00772491	1007	UNITED POWER (UNION REA)	7/21/2022	16.50
00772492	1007	UNITED POWER (UNION REA)	7/21/2022	16.50
00772493	1007	UNITED POWER (UNION REA)	7/21/2022	313.39
00772494	1007	UNITED POWER (UNION REA)	7/21/2022	45.73
00772495	1007	UNITED POWER (UNION REA)	7/21/2022	94.50
00772496	1007	UNITED POWER (UNION REA)	7/21/2022	32.85
00772497	1007	UNITED POWER (UNION REA)	7/21/2022	34.00
00772498	1007	UNITED POWER (UNION REA)	7/21/2022	142.27
00772499	1007	UNITED POWER (UNION REA)	7/21/2022	20.05
00772500	1007	UNITED POWER (UNION REA)	7/21/2022	45.41
00772501	1007	UNITED POWER (UNION REA)	7/21/2022	78.50
00772502	1007	UNITED POWER (UNION REA)	7/21/2022	80.58
00772503	1007	UNITED POWER (UNION REA)	7/21/2022	48.60
00772504	1007	UNITED POWER (UNION REA)	7/21/2022	34.05

1,595,517.41

**Fund Total** 

Page -

11

13	Road &	<b>Bridge Fun</b>	d
----	--------	-------------------	---

Warrant	Supplier No	Supplier Name	Warrant Date	Amount
00772505	1007	UNITED POWER (UNION REA)	7/21/2022	33.00
00772506	1007	UNITED POWER (UNION REA)	7/21/2022	48.28
00772507	1007	UNITED POWER (UNION REA)	7/21/2022	33.00
00772508	1007	UNITED POWER (UNION REA)	7/21/2022	36.00
00772509	1007	UNITED POWER (UNION REA)	7/21/2022	88.49
00772517	1286400	WILKINS JOSEPH K	7/21/2022	500.00
00772526	13822	XCEL ENERGY	7/21/2022	80.63
00772527	13822	XCEL ENERGY	7/21/2022	23.80
00772528	13822	XCEL ENERGY	7/21/2022	221.66
00772529	13822	XCEL ENERGY	7/21/2022	53.96
00772530	13822	XCEL ENERGY	7/21/2022	24.18
00772531	13822	XCEL ENERGY	7/21/2022	277.91
00772532	13822	XCEL ENERGY	7/21/2022	138.81
00772533	13822	XCEL ENERGY	7/21/2022	47.64
00772534	13822	XCEL ENERGY	7/21/2022	169.48
00772535	13822	XCEL ENERGY	7/21/2022	71,856.44
00772536	13822	XCEL ENERGY	7/21/2022	10,698.56

# **Net Warrants by Fund Detail**

19 Insurance Fund

Warrant	Supplier No	Supplier Name	Warrant Date	Amount
00009280	760692	OPTUM BANK	7/20/2022	316.25
00009284	523053	TRISTAR RISK MANAGEMENT	7/20/2022	480.00
00009285	523053	TRISTAR RISK MANAGEMENT	7/20/2022	19,136.25
00009300	37223	UNITED HEALTH CARE INSURANCE C	7/21/2022	361,403.53
00009301	37223	UNITED HEALTH CARE INSURANCE C	7/21/2022	164,362.15
00009302	37223	UNITED HEALTH CARE INSURANCE C	7/21/2022	375,984.00
00009303	37223	UNITED HEALTH CARE INSURANCE C	7/21/2022	178,179.28
00772307	35810	AJI FENCE LTD	7/21/2022	6,765.00
00772335	419839	CAREHERE LLC	7/21/2022	46,990.90
00772344	17565	COLO FRAME & SUSPENSION	7/21/2022	8,584.12
00772347	2157	COLO OCCUPATIONAL MEDICINE PHY	7/21/2022	55.00
00772366	219503	ELKUS & SISSON PC AND	7/21/2022	759.50
00772369	99599	EXPERIAN INFORMATION SOLUTIONS	7/21/2022	118.60
00772388	1224474	HANSEN LITIGATION SERVICES	7/21/2022	364.80
00772389	1271805	HEALING WORDS COUNSELING LLC	7/21/2022	1,050.00
00772416	98413	MINES & ASSOCIATES PC	7/21/2022	750.00
00772443	36205	RITSEMA LAW LLC	7/21/2022	560.00
00772454	1031727	SGR	7/21/2022	11,526.59
00772460	862222	THE ARTWORKS UNLIMITED LLC	7/21/2022	585.00
00772469	37507	UNITED HEALTHCARE	7/21/2022	11,653.58

Fund Total 1,189,624.55

7/22/2022 13:26:43

Page -

12

13

Page -

28	Open Space Sales Tax Fund					
	Warrant	Supplier No	Supplier Name	Warrant Date	Amount	
	00009272	1075498	AURORA CITY OF	7/20/2022	775,000.00	
	00009286	39402	BIRD CONSERVANCY OF THE ROCKIE	7/21/2022	34,465.13	
				Fund Total	809,465.13	

Page -

14

31	Head Start Fund					
	Warrant	Supplier No	Supplier Name	Warrant Date	Amount	
	00009306	1063172	MAIKER HOUSING PARTNERS	7/22/2022	10,952.00	
	00772394	1102078	HOLADOCTOR INC	7/21/2022	62.10	
				Fund Total	11.014.10	

15

Page -

Warrant	Supplier No	Supplier Name	Warrant Date	Amount
00009282	2284	SENIOR HUB THE	7/20/2022	9,196.70
00772364	190240	ECPAC	7/21/2022	9,400.63
00772373	8818069	FAMILY TREE INC	7/21/2022	10,253.25
00772386	44825	GROWING HOME INC	7/21/2022	9,669.12
00772437	189016	PROJECT ANGEL HEART	7/21/2022	12,397.03
			Fund Total	50,916.73

Page -

16

35	Workforce &	Business Center			
	Warrant	Supplier No	Supplier Name	Warrant Date	Amount
	00772370	5686	EXPRESS SERVICES INC	7/21/2022	64,609.51
	00772402	1286037	JOHNSON DION TERELL	7/21/2022	40.00
	00772412	1286039	MEDISENSE	7/21/2022	2,850.00
	00772427	1017693	NUAGE PARAMEDICAL ESTHESTICS	7/21/2022	5,000.00
	00772514	737842	UNIVERSITY OF CO AT DENVER	7/21/2022	6,000.00
				Fund Total	78,499.51

17

Page -

Warrant	Supplier No	Supplier Name	Warrant Date	Amount
00009270	977209	ADT COMMERCIAL LLC	7/20/2022	195.00
00009275	709816	CITY SERVICEVALCON LLC	7/20/2022	43,898.93
00772309	88281	ALBERTS WATER & WASTEWATER SER	7/21/2022	4,279.50
00772319	80118	AT&T CORP	7/21/2022	112.90
00772515	80279	VERIZON WIRELESS	7/21/2022	575.35
			Fund Total	49,061.68

18

Page -

Warrant	Supplier No	Supplier Name	Warrant Date	Amount
00772432	612089	PBC COMMERCIAL CLEANING SYSTEM	7/21/2022	1,671.72
00772510	1007	UNITED POWER (UNION REA)	7/21/2022	101.99
00772511	1007	UNITED POWER (UNION REA)	7/21/2022	1,607.86
00772512	1007	UNITED POWER (UNION REA)	7/21/2022	62.67
00772513	1007	UNITED POWER (UNION REA)	7/21/2022	286.18

19

Page -

94	Sheriff Paya	bles			
	Warrant	Supplier No	Supplier Name	Warrant Date	Amount
	00772341	95935	CLERK OF THE COUNTY COURT	7/21/2022	1,520.00
	00772342	92474	COLO DEPT OF HUMAN SERVICES	7/21/2022	1,170.00
	00772346	44915	COLO JUDICIAL DEPT	7/21/2022	152.00
				Fund Total	2,842.00

County of Adams

**Net Warrants by Fund Detail** 

7/22/2022 13:26:43

Page -

20

Grand Total <u>6,253,491.38</u>

Page -

2051	ANS - Admin & Customer Care	<u>Fund</u>	<b>Voucher</b>	Batch No	GL Date	<b>Amount</b>
	Animal Control/Shelter					
	LUCERO ERIN	00001	1023229	422867	7/20/2022	170.00
					Account Total	170.00
				Ι	Department Total	170.00

2

Page -

1074	CA- Risk Management	<u>Fund</u>	Voucher	Batch No	GL Date	<b>Amount</b>
	Safety-Drug & Al Test/Med Cert					
	COLO OCCUPATIONAL MEDICINE PHY	00019	1023123	422770	7/19/2022	55.00
					Account Total	55.00
				De	partment Total	55.00

3

Page -

4	Capital Facilities Fund	<u>Fund</u>	Voucher	Batch No	GL Date	Amount
	Received not Vouchered Clrg					
	FACTORY MOTOR PARTS	00004	1023379	422950	7/21/2022	28,268.00
	KUMAR & ASSOCIATES INC	00004	1023275	422941	7/21/2022	4,061.50
	MW GOLDEN CONSTRUCTORS	00004	1023392	422961	7/21/2022	201,598.00
	RLH ENGINEERING INC	00004	1023341	422946	7/21/2022	402.50
	RLH ENGINEERING INC	00004	1023342	422946	7/21/2022	5,728.53
	ROTH SHEPPARD ARCHITECTS	00004	1023268	422941	7/21/2022	13,600.57
	SAUNDERS CONSTRUCTION INC	00004	1023394	422962	7/21/2022	543,096.29
	WOLD ARCHITECTS AND ENGINEERS	00004	1023396	422962	7/21/2022	4,000.00
					Account Total	800,755.39
	Retainages Payable					
	MW GOLDEN CONSTRUCTORS	00004	1023392	422961	7/21/2022	10,079.90-
	SAUNDERS CONSTRUCTION INC	00004	1023394	422962	7/21/2022	27,154.81-
					Account Total	37,234.71-
				Γ	Department Total	763,520.68

Page -

4302	<b>CASP Administration</b>	Fund	Voucher	Batch No	GL Date	Amount
	Telephone					
	AT&T CORP	00043	1023140	422773	7/19/2022	97.86
	VERIZON WIRELESS	00043	1023141	422773	7/19/2022	375.30
	VERIZON WIRELESS	00043	1023141	422773	7/19/2022	40.01
					Account Total	513.17
				D	epartment Total	513.17

5

Page -

4308	CASPATCT	Fund	<b>Voucher</b>	Batch No	GL Date	Amount
	Telephone					
	AT&T CORP	00043	1023140	422773	7/19/2022	7.52
	VERIZON WIRELESS	00043	1023141	422773	7/19/2022	40.01
					Account Total	47.53
				I	Department Total	47.53

Page -

4303	CASP FBO	<u>Fund</u>	Voucher	Batch No	GL Date	<b>Amount</b>
	Telephone					
	VERIZON WIRELESS	00043	1023141	422773	7/19/2022	80.02
					Account Total	80.02
				De	epartment Total	80.02

Page -

4304	CASP Operations/Maintenance	<u>Fund</u>	Voucher	Batch No	GL Date	Amount
	Building Repair & Maint					
	ADT COMMERCIAL LLC	00043	1023128	422772	7/19/2022	195.00
					Account Total	195.00
	Telephone					
	AT&T CORP	00043	1023140	422773	7/19/2022	7.52
	VERIZON WIRELESS	00043	1023141	422773	7/19/2022	40.01
					Account Total	47.53
				D	epartment Total	242.53

Page -

1094	CED Administration	<u>Fund</u>	Voucher	Batch No	GL Date	<b>Amount</b>
	Minor Equipment					
	PIPER COMMUNICATION SERVICES I	00001	1022286	422040	7/8/2022	1,521.00
					Account Total	1,521.00
				D	epartment Total	1,521.00

Page -

1020	CLK Administration	<u>Fund</u>	Voucher	Batch No	GL Date	<b>Amount</b>
	Special Events					
	ROTARY CLUB OF NORTHGLENN THOR	00001	1023006	422723	7/19/2022	500.00
					Account Total	500.00
				De	epartment Total	500.00

10

Page -

1022	CLK Elections	Fund	Voucher	Batch No	GL Date	Amount
	Other Professional Serv					
	ALLIED UNIVERSAL SECURITY SERV	00001	1023008	422729	7/19/2022	61.92
	MOVING NEXT DOOR	00001	1023005	422723	7/19/2022	4,998.00
					Account Total	5,059.92
				De	epartment Total	5,059.92

11

Page -

43	Colorado Air & Space Port	Fund	Voucher	Batch No	GL Date	Amount
	Received not Vouchered Clrg					
	ALBERTS WATER & WASTEWATER SER	00043	1023374	422950	7/21/2022	3,300.00
	CITY SERVICEVALCON LLC	00043	1022990	422593	7/15/2022	43,898.93
					Account Total	47,198.93
				De	epartment Total	47,198.93

12

Page -

8612	Consolidated UHC Active/COBRA	<u>Fund</u>	Voucher	Batch No	GL Date	Amount
	Administration Fee					
	UNITED HEALTHCARE	00019	1023359	422948	7/21/2022	5,753.77
	UNITED HEALTHCARE	00019	1023400	422948	7/21/2022	5,899.81
					Account Total	11,653.58
	Claims					
	UNITED HEALTH CARE INSURANCE C	00019	1023048	422738	7/19/2022	361,403.53
	UNITED HEALTH CARE INSURANCE C	00019	1023049	422738	7/19/2022	164,362.15
	UNITED HEALTH CARE INSURANCE C	00019	1023050	422738	7/19/2022	375,984.00
	UNITED HEALTH CARE INSURANCE C	00019	1023051	422738	7/19/2022	178,179.28
					Account Total	1,079,928.96
				D	1,091,582.54	

13

Page -

2055	Control/Enforcement	<u>Fund</u>	Voucher	Batch No	GL Date	<b>Amount</b>
	Other Professional Serv					
	NORTHSIDE EMERGENCY PET CLINIC	00001	1022960	422488	7/14/2022	150.00
					Account Total	150.00
				D	epartment Total	150.00

Page -

1013	County Attorney	<u>Fund</u>	Voucher	Batch No	GL Date	Amount
	Operating Supplies					
	COLORADO COMMUNITY MEDIA	00001	1023055	422750	7/19/2022	51.92
	COLORADO COMMUNITY MEDIA	00001	1023056	422750	7/19/2022	26.40
	I70 SCOUT THE	00001	1023057	422750	7/19/2022	19.80
	I70 SCOUT THE	00001	1023058	422750	7/19/2022	19.80
					Account Total	117.92
				De	partment Total	117.92

15

Page -

2031	County Coroner	Fund	Voucher	Batch No	GL Date	Amount
	Medical Services					
	CARUSO JAMES LOUIS	00001	1022992	422603	7/15/2022	5,625.00
	CINA & CINA FORENSIC CONSULTIN	00001	1022961	422491	7/14/2022	17,400.00
					Account Total	23,025.00
				De	epartment Total	23,025.00

16

Page -

1031	County Treasurer	<u>Fund</u>	Voucher	Batch No	GL Date	<b>Amount</b>
	Maintenance Contracts					
	CREDITRON	00001	1023161	422848	7/20/2022	758.33
	TYLER TECHNOLOGIES INC	00001	1023151	422843	7/20/2022	53,775.76
					Account Total	54,534.09
	Printing External					
	SAFEGUARD BUSINESS SYSTEMS	00001	1023154	422846	7/20/2022	637.42
					Account Total	637.42
				D	epartment Total	55,171.51

17

Page -

951016	CSBG	<u>Fund</u>	Voucher	Batch No	GL Date	Amount
	Grants to Other Instit					
	ECPAC	00034	1022966	422498	7/14/2022	9,400.63
	FAMILY TREE INC	00034	1022967	422498	7/14/2022	10,253.25
	GROWING HOME INC	00034	1022968	422498	7/14/2022	9,669.12
	PROJECT ANGEL HEART	00034	1022969	422498	7/14/2022	3,186.43
	PROJECT ANGEL HEART	00034	1022970	422498	7/14/2022	9,210.60
	SENIOR HUB THE	00034	1022945	422479	7/14/2022	9,196.70
					Account Total	50,916.73
				De	partment Total	50,916.73

18

Page -

9261	DA- Diversion Project	<u>Fund</u>	Voucher	Batch No	GL Date	<b>Amount</b>
	Grants thru JAIBG					
	DEPT OF PUBLIC SAFETY	00001	1023217	422860	7/20/2022	204.54
					Account Total	204.54
				De	epartment Total	204.54

Page -

1051	District Attorney	<u>Fund</u>	Voucher	Batch No	GL Date	Amount
	Court Reporting Transcripts					
	ALICIA AVILA STENOGRAPHER SERV	00001	1023215	422860	7/20/2022	87.00
	ARELLANO RACHEL K	00001	1023214	422860	7/20/2022	9.00
	BECKER JENNIFER	00001	1023216	422860	7/20/2022	36.00
	EMBRY SANDRA	00001	1023233	422871	7/20/2022	36.00
					Account Total	168.00
				De	epartment Total	168.00

20

Page -

6	Equipment Service Fund	<u>Fund</u>	Voucher	Batch No	GL Date	Amount
	Received not Vouchered Clrg					
	FACTORY MOTOR PARTS	00006	1023330	422946	7/21/2022	8,615.40
					Account Total	8,615.40
				De	epartment Total	8,615.40

21

Page -

50	FLATROCK Facility Fund	<b>Fund</b>	Voucher	Batch No	GL Date	<b>Amount</b>
	Received not Vouchered Clrg					
	PBC COMMERCIAL CLEANING SYSTEM	00050	1023390	422950	7/21/2022	1,671.72
					Account Total	1,671.72
				D	epartment Total	1,671.72

22

Page -

9114	Fleet - Commerce City	<u>Fund</u>	Voucher	Batch No	GL Date	Amount
	Medical Supplies					
	CINTAS FIRST AID & SAFETY	00006	1022962	422493	7/14/2022	8.58
	CINTAS FIRST AID & SAFETY	00006	1022963	422493	7/14/2022	455.18
					Account Total	463.76
	Vehicle Repair & Maint					
	HONNEN EQUIPMENT CO	00006	1023218	422862	7/20/2022	324.34
					Account Total	324.34
				De	epartment Total	788.10

23

Page -

9115	Fleet - Strasburg	<u>Fund</u>	Voucher	Batch No	GL Date	<b>Amount</b>
	Vehicle Repair & Maint					
	HONNEN EQUIPMENT CO	00006	1023220	422862	7/20/2022	3,234.39
					Account Total	3,234.39
				De	epartment Total	3,234.39

24

Page -

1076	FO - Adams County Svc Center	<u>Fund</u>	Voucher	Batch No	GL Date	<b>Amount</b>
	Gas & Electricity					
	Energy Cap Bill ID=13122	00001	1023176	422854	6/23/2022	12,693.74
					Account Total	12,693.74
				D	epartment Total	12,693.74

25

Page -

1091	FO - Administration	<u>Fund</u>	Voucher	Batch No	GL Date	Amount
	Gas & Electricity					
	Energy Cap Bill ID=13090	00001	1023181	422854	7/5/2022	659.03
	Energy Cap Bill ID=13091	00001	1023182	422854	7/5/2022	129.36
	Energy Cap Bill ID=13092	00001	1023183	422854	7/5/2022	744.88
					Account Total	1,533.27
	Printing External					
	EGAN PRINTING CO	00001	1023155	422847	7/20/2022	48.00
					Account Total	48.00
				De	epartment Total	1,581.27

26

Page -

1060	FO - Community Corrections	<u>Fund</u>	Voucher	Batch No	GL Date	Amount
	Gas & Electricity					
	Energy Cap Bill ID=13121	00001	1023168	422854	7/6/2022	5,174.36
					Account Total	5,174.36
				D	epartment Total	5,174.36

27

Page -

1114	FO - District Attorney Bldg.	<u>Fund</u>	Voucher	Batch No	GL Date	<b>Amount</b>
	Gas & Electricity					
	Energy Cap Bill ID=13108	00001	1023195	422854	7/6/2022	7,137.20
					Account Total	7,137.20
				D	epartment Total	7,137.20

28

Page -

2090	FO - Flatrock Facility	<u>Fund</u>	Voucher	Batch No	GL Date	Amount
	Gas & Electricity					
	Energy Cap Bill ID=13100	00050	1023204	422854	7/6/2022	101.99
	Energy Cap Bill ID=13111	00050	1023205	422854	7/6/2022	1,607.86
	Energy Cap Bill ID=13114	00050	1023206	422854	7/6/2022	62.67
	Energy Cap Bill ID=13117	00050	1023207	422854	7/6/2022	286.18
					Account Total	2,058.70
				De	partment Total	2,058.70

Page -

1077	FO - Government Center	<u>Fund</u>	Voucher	Batch No	GL Date	Amount
	Building Repair & Maint					
	ADT COMMERCIAL LLC	00001	1023157	422847	7/20/2022	185.00
	FINELINE GRAPHICS	00001	1023158	422847	7/20/2022	640.40
	FINELINE GRAPHICS	00001	1023159	422847	7/20/2022	117.80
					Account Total	943.20
	Gas & Electricity					
	Energy Cap Bill ID=13106	00001	1023177	422854	7/5/2022	36,608.00
	Energy Cap Bill ID=13107	00001	1023178	422854	7/5/2022	2,906.00
					Account Total	39,514.00
				De	epartment Total	40,457.20

30

Page -

1070	FO - Honnen/Plan&Devel/MV Ware	Fund	Voucher	Batch No	GL Date	Amount
	Gas & Electricity					
	Energy Cap Bill ID=13089	00001	1022976	422577	6/23/2022	3,026.87
	Energy Cap Bill ID=13127	00001	1023169	422854	6/23/2022	2,760.28
	Energy Cap Bill ID=13128	00001	1023170	422854	6/23/2022	176.40
					Account Total	5,963.55
				De	partment Total	5,963.55

31

Page -

1079	FO - Human Services Center	Fund	Voucher	Batch No	GL Date	Amount
	Gas & Electricity					
	Energy Cap Bill ID=13124	00001	1023179	422854	6/29/2022	17,310.81
	Energy Cap Bill ID=13126	00001	1023180	422854	6/29/2022	8,161.87
					Account Total	25,472.68
				D	epartment Total	25,472.68

32

Page -

1071	FO - Justice Center	Fund	Voucher	Batch No	GL Date	Amount
	Gas & Electricity					
	Energy Cap Bill ID=13113	00001	1023171	422854	7/6/2022	106.64
	Energy Cap Bill ID=13116	00001	1023172	422854	7/6/2022	26,003.75
					Account Total	26,110.39
				D	epartment Total	26,110.39

33

Page -

1062	FO - Other Facilities	<u>Fund</u>	Voucher	Batch No	GL Date	<b>Amount</b>
	Water/Sewer/Sanitation					
	BRIGHTON CITY OF (WATER)	00001	1023156	422847	7/20/2022	1,980.44
					Account Total	1,980.44
				De	epartment Total	1,980.44

34

Page -

1111	FO - Parks Facilities	<u>Fund</u>	Voucher	Batch No	GL Date	<b>Amount</b>
	Gas & Electricity					
	Energy Cap Bill ID=13093	00001	1023185	422854	7/6/2022	178.57
	Energy Cap Bill ID=13095	00001	1023186	422854	7/6/2022	744.23
	Energy Cap Bill ID=13096	00001	1023187	422854	7/6/2022	1,245.34
	Energy Cap Bill ID=13097	00001	1023188	422854	7/6/2022	83.20
	Energy Cap Bill ID=13098	00001	1023189	422854	7/6/2022	78.65
	Energy Cap Bill ID=13101	00001	1023190	422854	7/6/2022	5,592.70
	XCEL ENERGY	00001	1023251	422854	7/21/2022	625.62
					Account Total	8,548.31
				De	partment Total	8,548.31

35

Page -

1123	FO - Riverdale Animal Shelter	<u>Fund</u>	Voucher	Batch No	GL Date	Amount
	Building Repair & Maint COLO DEPT OF LABOR & EMPLOYME	00001	1023153	422845	7/20/2022 Account Total	80.00
	Gas & Electricity Energy Cap Bill ID=13112	00001	1023196	422854	7/5/2022	12,217.07
				D	Account Total epartment Total	12,217.07 12,297.07

Page -

36

1112	FO - Sheriff HQ/Coroner Bldg	<u>Fund</u>	Voucher	Batch No	GL Date	Amount
	Gas & Electricity					
	Energy Cap Bill ID=13109	00001	1023192	422854	7/6/2022	4,186.53
					Account Total	4,186.53
	Water/Sewer/Sanitation					
	Energy Cap Bill ID=13099	00001	1023193	422854	7/11/2022	863.22
	Energy Cap Bill ID=13105	00001	1023194	422854	7/11/2022	5,288.44
					Account Total	6,151.66
				De	epartment Total	10,338.19

37

Page -

2009	FO - Sheriff Maintenance	Fund	Voucher	Batch No	GL Date	Amount
	Gas & Electricity					
	Energy Cap Bill ID=13115	00001	1023197	422854	7/6/2022	7,389.16
	Energy Cap Bill ID=13118	00001	1023198	422854	7/6/2022	58.16
	Energy Cap Bill ID=13119	00001	1023199	422854	7/6/2022	22,523.24
	Energy Cap Bill ID=13120	00001	1023200	422854	7/6/2022	567.75
					Account Total	30,538.31
	Water/Sewer/Sanitation					
	Energy Cap Bill ID=13102	00001	1023201	422854	7/11/2022	158.41
	Energy Cap Bill ID=13103	00001	1023202	422854	7/11/2022	19,726.95
	Energy Cap Bill ID=13104	00001	1023203	422854	7/11/2022	30,173.26
					Account Total	50,058.62
				D	epartment Total	80,596.93

38

Page -

1075	FO - Strasburg/Whittier	<u>Fund</u>	Voucher	Batch No	GL Date	Amount
	Gas & Electricity					
	Energy Cap Bill ID=13094	00001	1023173	422854	7/11/2022	1,904.20
	Energy Cap Bill ID=13110	00001	1023174	422854	7/6/2022	187.72
	Energy Cap Bill ID=13123	00001	1023175	422854	7/1/2022	190.74
					Account Total	2,282.66
				De	epartment Total	2,282.66

39

Page -

1072	FO - West Services Center	<u>Fund</u>	Voucher	Batch No	GL Date	<b>Amount</b>
	Maintenance Contracts					
	DIVISION OF OIL AND PUBLIC SAF	00001	1023152	422844	7/20/2022	30.00
					Account Total	30.00
				De	epartment Total	30.00

# **Vendor Payment Report**

7/22/2022 13:55:38

Page -

1 General Fund	<b>Fund</b>	Voucher	Batch No	GL Date	<b>Amount</b>
Collateral Deposits Payable					
P8 D-C INDUSTRIAL LAST MILE LL	00001	1023054	422751	7/19/2022	227,916.86
				Account Total	227,916.86
Received not Vouchered Clrg					
ADAMSON POLICE PRODUCTS	00001	1023276	422941	7/21/2022	268.80
ADAMSON POLICE PRODUCTS	00001	1023277	422941	7/21/2022	24.26
ADAMSON POLICE PRODUCTS	00001	1023278	422941	7/21/2022	224.94
ADAMSON POLICE PRODUCTS	00001	1023279	422941	7/21/2022	6.95
ADAMSON POLICE PRODUCTS	00001	1023280	422941	7/21/2022	90.00
ADAMSON POLICE PRODUCTS	00001	1023281	422941	7/21/2022	233.98
ADAMSON POLICE PRODUCTS	00001	1023282	422941	7/21/2022	59.95
ADVANCED LAUNDRY SYSTEMS	00001	1023384	422950	7/21/2022	515.96
AJI FENCE LTD	00001	1023358	422946	7/21/2022	54,135.00
ALLIED UNIVERSAL SECURITY SERV	00001	1023106	422769	7/19/2022	6,671.55
ALLIED UNIVERSAL SECURITY SERV	00001	1023108	422769	7/19/2022	6,706.74
ALLIED UNIVERSAL SECURITY SERV	00001	1023109	422769	7/19/2022	5,988.91
ALLIED UNIVERSAL SECURITY SERV	00001	1023110	422769	7/19/2022	5,714.45
ALLIED UNIVERSAL SECURITY SERV	00001	1023111	422769	7/19/2022	6,214.11
ALLIED UNIVERSAL SECURITY SERV	00001	1023112	422769	7/19/2022	1,086.12
ALLIED UNIVERSAL SECURITY SERV	00001	1023112	422769	7/19/2022	1,086.12
ALLIED UNIVERSAL SECURITY SERV	00001	1023112	422769	7/19/2022	1,086.12
ALLIED UNIVERSAL SECURITY SERV	00001	1023114	422769	7/19/2022	5,911.50
ALLIED UNIVERSAL SECURITY SERV	00001	1023116	422769	7/19/2022	5,362.58
ALLIED UNIVERSAL SECURITY SERV	00001	1023117	422769	7/19/2022	5,429.72
ALLIED UNIVERSAL SECURITY SERV	00001	1023118	422769	7/19/2022	6,350.94
ALLIED UNIVERSAL SECURITY SERV	00001	1023120	422769	7/19/2022	6,115.16
ALLIED UNIVERSAL SECURITY SERV	00001	1023144	422769	7/19/2022	4,713.43
ALLIED UNIVERSAL SECURITY SERV	00001	1023145	422769	7/19/2022	4,850.66
ALLIED UNIVERSAL SECURITY SERV	00001	1023146	422769	7/19/2022	4,171.55
ALLIED UNIVERSAL SECURITY SERV	00001	1023147	422769	7/19/2022	4,830.25
APEX SYSTEMS GROUP LLC	00001	1023375	422950	7/21/2022	4,622.22
APEX SYSTEMS GROUP LLC	00001	1023376	422950	7/21/2022	3,095.86
APEX SYSTEMS GROUP LLC	00001	1023377	422950	7/21/2022	3,832.80
APEX SYSTEMS GROUP LLC	00001	1023378	422950	7/21/2022	5,626.48
BAYAUD ENTERPRISES INC	00001	1023269	422941	7/21/2022	28,422.55

# **Vendor Payment Report**

Page -

1	General Fund	Fund	Voucher	Batch No	GL Date	Amount
	BAYAUD ENTERPRISES INC	00001	1023270	422941	7/21/2022	21,732.93
	BREAK THRU BEVERAGE	00001	1023333	422946	7/21/2022	3,150.97
	BREAK THRU BEVERAGE	00001	1023333	422946	7/21/2022	1,085.32
	CA SHORT COMPANY	00001	1023335	422946	7/21/2022	575.31
	CA SHORT COMPANY	00001	1023336	422946	7/21/2022	714.28
	CA SHORT COMPANY	00001	1023337	422946	7/21/2022	18,471.00
	COCREATE COEVOLVE LLC	00001	1023149	422776	7/19/2022	125.00
	COCREATE COEVOLVE LLC	00001	1023149	422776	7/19/2022	125.00
	COCREATE COEVOLVE LLC	00001	1023149	422776	7/19/2022	250.00
	COCREATE COEVOLVE LLC	00001	1023149	422776	7/19/2022	250.00
	COLORADO POVERTY LAW PROJECT	00001	1023323	422946	7/21/2022	4,898.12
	COLORADO POVERTY LAW PROJECT	00001	1023324	422946	7/21/2022	3,420.48
	COVETRUS PHARMACY SERVICES LLC	00001	1023345	422946	7/21/2022	640.80
	DHM DESIGNS	00001	1023263	422941	7/21/2022	22,224.40
	DHM DESIGNS	00001	1023264	422941	7/21/2022	18,536.70
	DHM DESIGNS	00001	1023265	422941	7/21/2022	12,333.92
	DHM DESIGNS	00001	1023266	422941	7/21/2022	70,059.15
	GALLS LLC	00001	1023283	422941	7/21/2022	239.35
	GALLS LLC	00001	1023284	422941	7/21/2022	213.00
	GALLS LLC	00001	1023285	422941	7/21/2022	52.20
	GALLS LLC	00001	1023286	422941	7/21/2022	502.85
	GALLS LLC	00001	1023287	422941	7/21/2022	107.30
	GALLS LLC	00001	1023288	422941	7/21/2022	52.65
	GALLS LLC	00001	1023289	422941	7/21/2022	54.30
	GALLS LLC	00001	1023290	422941	7/21/2022	73.00
	GALLS LLC	00001	1023291	422941	7/21/2022	223.10
	GALLS LLC	00001	1023292	422941	7/21/2022	107.30
	GALLS LLC	00001	1023293	422941	7/21/2022	223.10
	GALLS LLC	00001	1023294	422941	7/21/2022	52.00
	GALLS LLC	00001	1023295	422941	7/21/2022	52.00
	GALLS LLC	00001	1023296	422941	7/21/2022	54.40
	GALLS LLC	00001	1023297	422941	7/21/2022	212.60
	GALLS LLC	00001	1023298	422941	7/21/2022	107.30
	GALLS LLC	00001	1023299	422941	7/21/2022	54.65
	GALLS LLC	00001	1023300	422941	7/21/2022	52.20
	GALLS LLC	00001	1023301	422941	7/21/2022	54.65

Page -

1 General Fund	Fund	Voucher	Batch No	GL Date	Amount
GALLS LLC	00001	1023302	422941	7/21/2022	30.00
GALLS LLC	00001	1023303	422941	7/21/2022	8.50
GALLS LLC	00001	1023304	422941	7/21/2022	55.30
GALLS LLC	00001	1023305	422941	7/21/2022	105.19
GALLS LLC	00001	1023306	422941	7/21/2022	492.42
GALLS LLC	00001	1023307	422941	7/21/2022	170.00
GALLS LLC	00001	1023308	422941	7/21/2022	119.10
GALLS LLC	00001	1023309	422941	7/21/2022	262.80
GALLS LLC	00001	1023310	422941	7/21/2022	52.65
GALLS LLC	00001	1023311	422941	7/21/2022	115.50
GALLS LLC	00001	1023312	422941	7/21/2022	111.50
GE JOHNSON CONSTRUCTION CO	00001	1023338	422946	7/21/2022	78,164.80
HIGH COUNTRY BEVERAGE	00001	1023331	422946	7/21/2022	800.25
HIGH COUNTRY BEVERAGE	00001	1023332	422946	7/21/2022	1,100.00
HILL & ROBBINS	00001	1023259	422941	7/21/2022	2,666.61
JACHIMIAK PETERSON KUMMER LLC	00001	1023260	422941	7/21/2022	1,131.00
MAINTENANCE CHEF LLC	00001	1023212	422858	7/20/2022	445.00
MAINTENANCE CHEF LLC	00001	1023213	422858	7/20/2022	684.51
MARATHON LEADERSHIP LLC	00001	1023121	422769	7/19/2022	2,250.00
MARATHON LEADERSHIP LLC	00001	1023399	422962	7/21/2022	1,850.00
MILE HIGH GOLF CARS	00001	1023370	422946	7/21/2022	2,870.00
MWI ANIMAL HEALTH	00001	1023327	422946	7/21/2022	1,604.84
MWI ANIMAL HEALTH	00001	1023327	422946	7/21/2022	3,485.13
MWI ANIMAL HEALTH	00001	1023328	422946	7/21/2022	975.34
MWI ANIMAL HEALTH	00001	1023329	422946	7/21/2022	362.71
OFFICESCAPES OF DENVER LLLP	00001	1023368	422946	7/21/2022	17,220.21
PRO FORCE LAW ENFORCEMENT	00001	1023388	422950	7/21/2022	10,664.04
PUSH PEDAL PULL INC	00001	1023387	422950	7/21/2022	5,120.60
REDDY ICE CORPORATION	00001	1023389	422950	7/21/2022	10,110.00
ROCKY MOUNTAIN PERFORMANCE EXC	00001	1023380	422950	7/21/2022	10,000.00
ROMEO ENTERTAINMENT GROUP INC	00001	1023398	422962	7/21/2022	40,401.64
SANITY SOLUTIONS INC	00001	1022991	422593	7/15/2022	33,836.75
SANITY SOLUTIONS INC	00001	1022991	422593	7/15/2022	63,873.76
SOUTHWESTERN PAINTING	00001	1023208	422858	7/20/2022	1,890.00
SOUTHWESTERN PAINTING	00001	1023209	422858	7/20/2022	1,143.00
SOUTHWESTERN PAINTING	00001	1023210	422858	7/20/2022	14,475.00

43

Page -

1	General Fund	Fund	Voucher	Batch No	GL Date	Amount
	SOUTHWESTERN PAINTING	00001	1023211	422858	7/20/2022	6,538.00
	SOUTHWESTERN PAINTING	00001	1023397	422962	7/21/2022	27,522.00
	SUMMIT FOOD SERVICE LLC	00001	1023385	422950	7/21/2022	8,821.43
	SWIRE COCA-COLA USA	00001	1023334	422946	7/21/2022	953.60
	TK ELEVATOR	00001	1023391	422950	7/21/2022	78,877.64
	TOUCH SONIC TECHNOLOGIES INC	00001	1023386	422950	7/21/2022	17,280.00
	TRI STATE FIREWORKS INC	00001	1023373	422950	7/21/2022	48,000.00
	TRINITY SERVICES GROUP INC	00001	1023381	422950	7/21/2022	5,022.72
	TRINITY SERVICES GROUP INC	00001	1023382	422950	7/21/2022	1,687.08
	TRINITY SERVICES GROUP INC	00001	1023383	422950	7/21/2022	1,687.49
	WAGNER RENTS INC	00001	1023372	422950	7/21/2022	4,999.49
	WOLD ARCHITECTS AND ENGINEERS	00001	1023395	422962	7/21/2022	5,919.38
					Account Total	880,487.97
	Retainages Payable					
	GE JOHNSON CONSTRUCTION CO	00001	1023338	422946	7/21/2022	3,908.24-
	TK ELEVATOR	00001	1023391	422950	7/21/2022	3,943.88-
					Account Total	7,852.12-
				Ε	epartment Total	1,100,552.71

Page -

5026	Golf Course- Maintenance	<u>Fund</u>	Voucher	Batch No	GL Date	Amount
	Telephone					
	PROFESSIONAL RECREATION MGMT I	00005	1023219	422861	7/20/2022	242.57
					Account Total	242.57
				D	epartment Total	242.57

## **Vendor Payment Report**

45

Page -

5021	Golf Course- Pro Shop	<u>Fund</u>	Voucher	Batch No	GL Date	<b>Amount</b>
	Building Repair & Maint					
	PROFESSIONAL RECREATION MGMT I	00005	1023219	422861	7/20/2022	495.00
					Account Total	495.00
	Golf Carts					
	PROFESSIONAL RECREATION MGMT I	00005	1023219	422861	7/20/2022	899.45
					Account Total	899.45
	Golf Merchandise					
	PROFESSIONAL RECREATION MGMT I	00005	1023219	422861	7/20/2022	435.44
	PROFESSIONAL RECREATION MGMT I	00005	1023219	422861	7/20/2022	470.00
	PROFESSIONAL RECREATION MGMT I	00005	1023219	422861	7/20/2022	1,205.78
	PROFESSIONAL RECREATION MGMT I	00005	1023219	422861	7/20/2022	760.83
	PROFESSIONAL RECREATION MGMT I	00005	1023219	422861	7/20/2022	905.28
					Account Total	3,777.33
	Insurance Premiums					
	PROFESSIONAL RECREATION MGMT I	00005	1023219	422861	7/20/2022	62.21
					Account Total	62.21
	Janitorial Services					
	PROFESSIONAL RECREATION MGMT I	00005	1023219	422861	7/20/2022	1,218.71
					Account Total	1,218.71
	Minor Equipment					
	PROFESSIONAL RECREATION MGMT I	00005	1023219	422861	7/20/2022	6,315.30
	PROFESSIONAL RECREATION MGMT I	00005	1023219	422861	7/20/2022	944.00
					Account Total	7,259.30
	Security Service					
	PROFESSIONAL RECREATION MGMT I	00005	1023219	422861	7/20/2022	1,417.57
					Account Total	1,417.57
	Telephone					
	PROFESSIONAL RECREATION MGMT I	00005	1023219	422861	7/20/2022	101.98
					Account Total	101.98
				Ι	Department Total	15,231.55

Page -

31	Head Start Fund	<u>Fund</u>	Voucher	Batch No	GL Date	Amount
	Received not Vouchered Clrg					
	HOLADOCTOR INC	00031	1023325	422946	7/21/2022	37.44
	HOLADOCTOR INC	00031	1023326	422946	7/21/2022	24.66
					Account Total	62.10
				]	Department Total	62.10

47

Page -

935122	HHS Grant	<u>Fund</u>	Voucher	Batch No	GL Date	<b>Amount</b>
	Building Rental					
	MAIKER HOUSING PARTNERS	00031	1022996	422659	7/18/2022	10,952.00
					Account Total	10,952.00
				D	epartment Total	10,952.00

Page -

2028	HIDTA Grant - NMTF	Fund	Voucher	Batch No	GL Date	Amount
	Grants to Other Instit					
	NORTH METRO TASK FORCE	00001	1023046	422739	7/19/2022	41,185.28
	NORTH METRO TASK FORCE	00001	1023402	422970	7/21/2022	98,332.60
					Account Total	139,517.88
				De	epartment Total	139,517.88

Page -

8622	Insurance -Benefits & Wellness	Fund	Voucher	Batch No	GL Date	Amount
	Other Professional Serv					
	HEALING WORDS COUNSELING LLC	00019	1023052	422744	7/19/2022	1,050.00
	MINES & ASSOCIATES PC	00019	1023053	422744	7/19/2022	750.00
	OPTUM BANK	00019	1023061	422752	7/19/2022	316.25
					Account Total	2,116.25
				De	epartment Total	2,116.25

Page -

19	Insurance Fund	<u>Fund</u>	Voucher	Batch No	GL Date	Amount
	Received not Vouchered Clrg					
	CAREHERE LLC	00019	1023261	422941	7/21/2022	36,271.44
	CAREHERE LLC	00019	1023262	422941	7/21/2022	10,719.46
	COLO FRAME & SUSPENSION	00019	1023340	422946	7/21/2022	8,584.12
	RITSEMA LAW LLC	00019	1023339	422946	7/21/2022	560.00
	SGR	00019	1023343	422946	7/21/2022	5,372.67
	SGR	00019	1023344	422946	7/21/2022	6,153.92
	TRISTAR RISK MANAGEMENT	00019	1023132	422769	7/19/2022	480.00
	TRISTAR RISK MANAGEMENT	00019	1023133	422769	7/19/2022	19,136.25
					Account Total	87,277.86
				De	partment Total	87,277.86

51

Page -

8611	Insurance- Property/Casualty	<u>Fund</u>	Voucher	Batch No	GL Date	<b>Amount</b>
	Auto Physical Damage					
	THE ARTWORKS UNLIMITED LLC	00019	1023124	422770	7/19/2022	585.00
					Account Total	585.00
	General Liab - Other than Prop					
	ELKUS & SISSON PC AND	00019	1023059	422750	7/19/2022	759.50
	HANSEN LITIGATION SERVICES	00019	1023060	422750	7/19/2022	364.80
					Account Total	1,124.30
	Insurance Premiums					
	EXPERIAN INFORMATION SOLUTIONS	00019	1023125	422770	7/19/2022	118.60
					Account Total	118.60
	Prop Claims-Under Deduct					
	AJI FENCE LTD	00019	1023126	422770	7/19/2022	6,765.00
					Account Total	6,765.00
				Ε	epartment Total	8,592.90

52

Page -

6202	Open Space Tax- Grants	Fund	Voucher	Batch No	GL Date	Amount
	Grants to Other Instit					
	AURORA CITY OF	00028	1022492	422389	7/13/2022	775,000.00
	BIRD CONSERVANCY OF THE ROCKIE	00028	1023085	422763	7/19/2022	34,465.13
					Account Total	809,465.13
				De	partment Total	809,465.13

53

Page -

1015	People Services	<u>Fund</u>	Voucher	Batch No	GL Date	<b>Amount</b>
	Insurance Premiums					
	BUSSARD REX	00001	1023071	422759	7/19/2022	300.00
					Account Total	300.00
				D	epartment Total	300.00

Page -

5010	PKS- Fair	<u>Fund</u>	Voucher	Batch No	GL Date	<b>Amount</b>
	Fair Expenses-General					
	ANIMAL CRACKER CONSPIRACY	00001	1023009	422730	7/19/2022	7,000.00
	BARTON MICHAEL	00001	1023234	422872	7/20/2022	150.00
	BOGAN JOAN	00001	1023235	422872	7/20/2022	150.00
	CHRISTIAN VICKI	00001	1023236	422872	7/20/2022	150.00
	CRAMER STEPHEN S	00001	1023237	422872	7/20/2022	150.00
	CYR RENEE MICHELE	00001	1023010	422730	7/19/2022	1,000.00
	DAVEY SHANAN	00001	1023075	422760	7/19/2022	100.00
	DAVEY SHANAN	00001	1023076	422760	7/19/2022	400.00
	EWING DEBORAH JUNE	00001	1023238	422872	7/20/2022	150.00
	FINNING DENISE M	00001	1023011	422730	7/19/2022	1,000.00
	FRITZ BENJAMIN	00001	1023074	422760	7/19/2022	500.00
	GLASER JUDITH H	00001	1023077	422760	7/19/2022	300.00
	HETTINGER KATHLEEN S	00001	1023239	422872	7/20/2022	150.00
	MARIACHI VOCES MEXICANAS	00001	1022995	422657	7/18/2022	1,950.00
	MCLAUGHLIN MEGHAN ANNE	00001	1023078	422760	7/19/2022	300.00
	MOORE MEREDITH	00001	1023079	422760	7/19/2022	150.00
	MURDOCH BRUCE	00001	1023080	422760	7/19/2022	225.00
	NURF TERF LLC	00001	1023012	422730	7/19/2022	5,000.00
	PARKS JERELD M	00001	1023081	422760	7/19/2022	200.00
	PETERSON MICHELLE	00001	1023240	422872	7/20/2022	150.00
	PHIPPEN ANNELIESE	00001	1023241	422872	7/20/2022	150.00
	QUEEN LARRY	00001	1023082	422760	7/19/2022	200.00
	SCHOOL OF ROCK BROOMFIELD	00001	1022994	422657	7/18/2022	500.00
	SOLENBERGER DIANA	00001	1023242	422872	7/20/2022	150.00
					Account Total	20,175.00
	Security Service					
	CODE 4 SECURITY SERVICES LLC	00001	1022893	422474	7/14/2022	467.22
					Account Total	467.22
				D	epartment Total	20,642.22

55

Page -

5012	PKS- Regional Complex	Fund	Voucher	Batch No	GL Date	Amount
	Improv Other Than Bldgs					
	SOUTHWESTERN PAINTING	00001	1022971	422502	7/14/2022	5,334.00
	SOUTHWESTERN PAINTING	00001	1022972	422502	7/14/2022	9,708.00
					Account Total	15,042.00
				De	epartment Total	15,042.00

56

Page -

1089	PLN- Boards & Commissions	<u>Fund</u>	Voucher	Batch No	GL Date	Amount
	Other Professional Serv					
	DUPRIEST JOHN FIELDEN	00001	1023244	422876	7/20/2022	65.00
	FOREST SEAN	00001	1023245	422876	7/20/2022	65.00
	GARNER, ROSIE	00001	1023246	422876	7/20/2022	65.00
	HERRERA, AARON	00001	1023247	422876	7/20/2022	65.00
	RICHARDSON SHARON	00001	1023248	422876	7/20/2022	65.00
					Account Total	325.00
				De	epartment Total	325.00

57

Page -

1082	PLN- Development Review	<u>Fund</u>	Voucher	Batch No	GL Date	<b>Amount</b>
	Software and Licensing					
	CIVICPLUS llc	00001	1022070	421753	7/6/2022	10,100.00
					Account Total	10,100.00
				D	epartment Total	10,100.00

Page -

3058	PW - ADA Transition Implement.	Fund	Voucher	Batch No	GL Date	Amount
	Road & Streets					
	8150 - 8160 STEELE ST LLC	00013	1023041	422737	7/19/2022	810.00
	AGUIRRE TOMASA	00013	1023042	422737	7/19/2022	1,450.00
	BARRON SANTIAGO	00013	1023043	422737	7/19/2022	1,600.00
	CHAVEZ MELECIO	00013	1023044	422737	7/19/2022	1,780.00
	WILKINS JOSEPH K	00013	1023045	422737	7/19/2022	500.00
					Account Total	6,140.00
				De	epartment Total	6,140.00

Page -

3056	PW - Capital Improvement Plan	<b>Fund</b>	Voucher	Batch No	GL Date	Amount
	Land					
	HC PECK & ASSOCIATES INC	00013	1023038	422736	7/19/2022	27,926.00
	HC PECK & ASSOCIATES INC	00013	1023039	422736	7/19/2022	295,813.00
	HC PECK & ASSOCIATES INC	00013	1023040	422736	7/19/2022	589,344.00
					Account Total	913,083.00
				De	epartment Total	913,083.00

Page -

3090	PW - GF Drainage Maintenance	<u>Fund</u>	Voucher	Batch No	GL Date	Amount
	Infrastruc Rep & Maint					
	INDUSTRIAL PIPE SOLUTIONS	00001	1023047	422740	7/19/2022	125.00
					Account Total	125.00
				D	epartment Total	125.00

61

Page -

3031	PW - Operations & Maintenance	<u>Fund</u>	Voucher	Batch No	GL Date	<b>Amount</b>
	Gas & Electricity					
	UNITED POWER (UNION REA)	00013	1022526	422392	7/13/2022	23.16
	UNITED POWER (UNION REA)	00013	1022528	422392	7/13/2022	101.56
	UNITED POWER (UNION REA)	00013	1022529	422392	7/13/2022	16.50
	UNITED POWER (UNION REA)	00013	1022530	422392	7/13/2022	16.50
	UNITED POWER (UNION REA)	00013	1022531	422392	7/13/2022	16.50
	UNITED POWER (UNION REA)	00013	1022533	422392	7/13/2022	313.39
	UNITED POWER (UNION REA)	00013	1022534	422392	7/13/2022	45.73
	UNITED POWER (UNION REA)	00013	1022536	422392	7/13/2022	94.50
	UNITED POWER (UNION REA)	00013	1022537	422392	7/13/2022	32.85
	UNITED POWER (UNION REA)	00013	1022538	422392	7/13/2022	34.00
	UNITED POWER (UNION REA)	00013	1022539	422392	7/13/2022	142.27
	UNITED POWER (UNION REA)	00013	1022540	422392	7/13/2022	20.05
	UNITED POWER (UNION REA)	00013	1022541	422392	7/13/2022	45.41
	UNITED POWER (UNION REA)	00013	1022542	422392	7/13/2022	78.50
	UNITED POWER (UNION REA)	00013	1022543	422392	7/13/2022	80.58
	UNITED POWER (UNION REA)	00013	1022544	422392	7/13/2022	48.60
	UNITED POWER (UNION REA)	00013	1022545	422392	7/13/2022	34.05
	UNITED POWER (UNION REA)	00013	1022546	422392	7/13/2022	33.00
	UNITED POWER (UNION REA)	00013	1022547	422392	7/13/2022	48.28
	UNITED POWER (UNION REA)	00013	1022548	422392	7/13/2022	33.00
	UNITED POWER (UNION REA)	00013	1022549	422392	7/13/2022	36.00
	UNITED POWER (UNION REA)	00013	1022550	422392	7/13/2022	88.49
	XCEL ENERGY	00013	1022551	422392	7/13/2022	80.63
	XCEL ENERGY	00013	1022552	422392	7/13/2022	23.80
	XCEL ENERGY	00013	1022553	422392	7/13/2022	221.66
	XCEL ENERGY	00013	1022554	422392	7/13/2022	53.96
	XCEL ENERGY	00013	1022555	422392	7/13/2022	24.18
	XCEL ENERGY	00013	1022556	422392	7/13/2022	277.91
	XCEL ENERGY	00013	1022557	422392	7/13/2022	138.81
	XCEL ENERGY	00013	1022558	422392	7/13/2022	47.64
	XCEL ENERGY	00013	1022559	422392	7/13/2022	169.48
	XCEL ENERGY	00013	1022560	422392	7/13/2022	71,856.44
	XCEL ENERGY	00013	1022561	422392	7/13/2022	10,698.56
					Account Total	84,975.99
				D	epartment Total	84,975.99

13

Page -

62

## County of Adams **Vendor Payment Report**

Road & Bridge Fund	Fund	Voucher	Batch No	GL Date	<b>Amount</b>
Received not Vouchered Clrg					
ALBERT FREI & SONS INC	00013	1023362	422946	7/21/2022	7,320.92
ALBERT FREI & SONS INC	00013	1023363	422946	7/21/2022	7,585.14
ALBERT FREI & SONS INC	00013	1023364	422946	7/21/2022	656.80
ALBERT FREI & SONS INC	00013	1023365	422946	7/21/2022	2,807.13
ALBERT FREI & SONS INC	00013	1023366	422946	7/21/2022	8,189.83
ALBERT FREI & SONS INC	00013	1023367	422946	7/21/2022	5,425.22
DESIGN WORKSHOP	00013	1023274	422941	7/21/2022	9,478.95
EP&A ENVIROTAC INC	00013	1023371	422950	7/21/2022	18,102.50
GEOCAL INC	00013	1023318	422946	7/21/2022	1,108.15
GMCO CORPORATION	00013	1023347	422946	7/21/2022	14,147.92
GMCO CORPORATION	00013	1023348	422946	7/21/2022	12,115.85
GMCO CORPORATION	00013	1023348	422946	7/21/2022	1,000.00
GMCO CORPORATION	00013	1023349	422946	7/21/2022	14,615.70
GMCO CORPORATION	00013	1023350	422946	7/21/2022	2,402.40
GMCO CORPORATION	00013	1023351	422946	7/21/2022	7,602.38
GMCO CORPORATION	00013	1023352	422946	7/21/2022	8,721.08
JK TRANSPORTS INC	00013	1023353	422946	7/21/2022	1,781.25
JK TRANSPORTS INC	00013	1023354	422946	7/21/2022	9,360.00
JK TRANSPORTS INC	00013	1023355	422946	7/21/2022	12,108.63
JK TRANSPORTS INC	00013	1023356	422946	7/21/2022	12,078.01
JK TRANSPORTS INC	00013	1023357	422946	7/21/2022	19,064.07
JR ENGINEERING LTD	00013	1023272	422941	7/21/2022	1,250.00
JR ENGINEERING LTD	00013	1023273	422941	7/21/2022	480.00
KUMAR & ASSOCIATES INC	00013	1023369	422946	7/21/2022	659.00
KUMAR & ASSOCIATES INC	00013	1023271	422941	7/21/2022	281.50
LUMIN8 TRANSPORTATION TECHNOLO	00013	1023320	422946	7/21/2022	8,233.68
MARTIN MARTIN CONSULTING ENGIN	00013	1023321	422946	7/21/2022	17,812.50
MARTIN MARTIN CONSULTING ENGIN	00013	1023322	422946	7/21/2022	72,515.50
OUTTA CONTROL DESIGNS	00013	1023360	422946	7/21/2022	334.96
OUTTA CONTROL DESIGNS	00013	1023361	422946	7/21/2022	2,002.70
OUTTA CONTROL DESIGNS	00013	1023361	422946	7/21/2022	3,113.58
SCOTT CONTRACTING	00013	1023319	422946	7/21/2022	325,224.28
				Account Total	607,579.63

63

Page -

13	Road & Bridge Fund	Fund	Voucher	Batch No	GL Date	Amount
	SCOTT CONTRACTING	00013	1023319	422946	7/21/2022	16,261.21-
					Account Total	16,261.21-
				De	partment Total	591,318.42

Page -

94	Sheriff Payables	<u>Fund</u>	Voucher	Batch No	GL Date	Amount
	Brain Trust					
	COLO DEPT OF HUMAN SERVICES	00094	1022973	422503	7/14/2022	1,170.00
					Account Total	1,170.00
	Family Friendly Fee					
	COLO JUDICIAL DEPT	00094	1022975	422503	7/14/2022	152.00
					Account Total	152.00
	State Surcharge					
	CLERK OF THE COUNTY COURT	00094	1022974	422503	7/14/2022	1,520.00
					Account Total	1,520.00
				D	epartment Total	2,842.00

65

Page -

2011	SHF- Admin Services Division	<u>Fund</u>	Voucher	Batch No	GL Date	Amount
	Concealed Handgun Permit Fees					
	ALLEN AUDREY	00001	1023092	422764	7/19/2022	100.00
					Account Total	100.00
	Other Professional Serv					
	COLO INFORMATION SHARING CONSO	00001	1023095	422764	7/19/2022	8,140.00
	ROCKY MOUNTAIN PARKING LOT SER	00001	1023101	422764	7/19/2022	720.00
					Account Total	8,860.00
	Public Relations					
	CASA OF ADAMS & BROOMFIELD COU	00001	1023094	422764	7/19/2022	7,500.00
					Account Total	7,500.00
				D	epartment Total	16,460.00

66

Page -

## **Vendor Payment Report**

2015

F- Civil Section	<u>Fund</u>	Voucher	Batch No	GL Date	<b>Amount</b>
Sheriff's Fees					
ABC LEGAL SERVICES	00001	1023025	422725	7/19/2022	19.00
ALVAREZ ZUNIGA ALMA	00001	1023019	422725	7/19/2022	19.00
AMERICAN EAGLE ATTORNEY SERVIC	00001	1023023	422725	7/19/2022	19.00
ANTHONY BENJAMIN FRANCIS	00001	1023016	422725	7/19/2022	19.00
BRINGING JUSTICE HOME	00001	1023015	422725	7/19/2022	19.00
CONNOLLY LAW FIRM	00001	1023007	422725	7/19/2022	19.0
DURANGO CREDIT AND COLLECTION	00001	1023024	422725	7/19/2022	19.00
FURR KATRINA CANDA	00001	1023014	422725	7/19/2022	19.00
GPS SERVERS LLC	00001	1023032	422725	7/19/2022	19.00
GPS SERVERS LLC	00001	1023033	422725	7/19/2022	19.0
GPS SERVERS LLC	00001	1023034	422725	7/19/2022	19.0
HALL LAWANDA MONIQUE	00001	1023017	422725	7/19/2022	19.0
HOLST AND BOETTCHER	00001	1023089	422725	7/19/2022	19.0
JORDAN ASHLEY N	00001	1023088	422725	7/19/2022	52.00
MICHAEL J BELFONTE PC	00001	1023013	422725	7/19/2022	19.0
MONTOYA LISA MARIE	00001	1023020	422725	7/19/2022	19.0
MOORE LAW GROUP APC	00001	1023026	422725	7/19/2022	19.0
NELSON AND KENNARD	00001	1023030	422725	7/19/2022	19.0
NELSON AND KENNARD	00001	1023031	422725	7/19/2022	19.0
RAY L HUGHES ATTORNEY AT LAW	00001	1023028	422725	7/19/2022	19.0
RAY L HUGHES ATTORNEY AT LAW	00001	1023029	422725	7/19/2022	19.0
RUEGSEGGER SIMONS & STERN LLC	00001	1023035	422725	7/19/2022	10.0
RUEGSEGGER SIMONS & STERN LLC	00001	1023036	422725	7/19/2022	10.0
RUEGSEGGER SIMONS & STERN LLC	00001	1023037	422725	7/19/2022	79.0
SEUBERT MATTHEW	00001	1023018	422725	7/19/2022	19.0
SHARP RUTH A	00001	1023022	422725	7/19/2022	19.0
TAG PROCESS SERVICE	00001	1023027	422725	7/19/2022	19.0
				Account Total	588.00
			De	partment Total	588.00

67

Page -

2075	SHF- Commissary Fund	<b>Fund</b>	Voucher	Batch No	GL Date	Amount
	Other Professional Serv					
	METRO TRANSPORTATION PLANNING	00001	1023096	422764	7/19/2022	5,010.30
	TYGRETT DEBRA R	00001	1023097	422764	7/19/2022	500.00
					Account Total	5,510.30
				De	epartment Total	5,510.30

Page -

2018	SHF- Records/Warrants Section	<u>Fund</u>	Voucher	Batch No	GL Date	Amount
	Extraditions					
	ADAMS COUNTY SHERIFF	00001	1023091	422764	7/19/2022	1,925.06
					Account Total	1,925.06
				De	epartment Total	1,925.06

Page -

7	Stormwater Utility Fund	Fund_	Voucher	Batch No	GL Date	<b>Amount</b>
	Received not Vouchered Clrg					
	DREXEL BARRELL & CO	00007	1023267	422941	7/21/2022	8,555.00
					Account Total	8,555.00
				De	epartment Total	8,555.00

Page -

4011	Tri County Health	<u>Fund</u>	Voucher	Batch No	GL Date	Amount
	Grants to Other Instit					
	TRI COUNTY HEALTH DEPT	00001	1023231	422868	7/20/2022	6,295.77
	TRI COUNTY HEALTH DEPT	00001	1023232	422868	7/20/2022	8,762.15
					Account Total	15,057.92
				De	epartment Total	15,057.92

71

Page -

99240	Upskilling Program	<u>Fund</u>	Voucher	Batch No	GL Date	Amount
	Supp Svcs-Incentives					
	JOHNSON DION TERELL	00035	1022480	422384	7/13/2022	40.00
					Account Total	40.00
				De	epartment Total	40.00

72

Page -

9291	Veterans Service Office	<u>Fund</u>	Voucher	Batch No	GL Date	<b>Amount</b>
	Grants to Other Instit					
	ARAPAHOE COUNTY COMMUNITY RESO	00001	1023223	422864	7/20/2022	3,926.54
	ARAPAHOE COUNTY COMMUNITY RESO	00001	1023224	422864	7/20/2022	2,582.24
	ARAPAHOE COUNTY COMMUNITY RESO	00001	1023225	422864	7/20/2022	3,225.41
					Account Total	9,734.19
				De	partment Total	9,734.19

73

Page -

4316	Wastewater Treatment Plant	<u>Fund</u>	Voucher	Batch No	GL Date	Amount
	Equipment Maint & Repair					
	ALBERTS WATER & WASTEWATER SER	00043	1023138	422773	7/19/2022	22.50
	ALBERTS WATER & WASTEWATER SER	00043	1023138	422773	7/19/2022	20.00
	ALBERTS WATER & WASTEWATER SER	00043	1023138	422773	7/19/2022	385.00
	ALBERTS WATER & WASTEWATER SER	00043	1023138	422773	7/19/2022	260.00
	ALBERTS WATER & WASTEWATER SER	00043	1023138	422773	7/19/2022	292.00
					Account Total	979.50
				De	partment Total	979.50

Page -

97200	WIOA ADULT PROGRAM	Fund	Voucher	Batch No	GL Date	Amount
	Clnt Trng-Tuition					
	MEDISENSE	00035	1022479	422384	7/13/2022	2,850.00
	NUAGE PARAMEDICAL ESTHESTICS	00035	1022626	422384	7/13/2022	5,000.00
	UNIVERSITY OF CO AT DENVER	00035	1022993	422654	7/18/2022	6,000.00
					Account Total	13,850.00
				De	epartment Total	13,850.00

75

Page -

35	Workforce & Business Center	<u>Fund</u>	Voucher	Batch No	GL Date	Amount
	Received not Vouchered Clrg					
	EXPRESS SERVICES INC	00035	1023313	422946	7/21/2022	13,535.57
	EXPRESS SERVICES INC	00035	1023314	422946	7/21/2022	12,230.32
	EXPRESS SERVICES INC	00035	1023315	422946	7/21/2022	12,680.56
	EXPRESS SERVICES INC	00035	1023316	422946	7/21/2022	12,818.43
	EXPRESS SERVICES INC	00035	1023317	422946	7/21/2022	13,344.63
					Account Total	64,609.51
				De	partment Total	64,609.51

R5504001

## County of Adams

**Vendor Payment Report** 

7/22/2022 13:55:38

Page -

**Grand Total** 

6,253,491.38

76



## **Board of County Commissioners Minutes of Commissioners' Proceedings**

Eva J. Henry - District #1
Charles "Chaz" Tedesco - District #2
Emma Pinter - District #3
Steve O'Dorisio - District #4
Lynn Baca - District #5

Tuesday July 26, 2022 9:30 AM

### 1. ROLL CALL

### Rollcall

**Present:** 4 - Commissioner Henry, Commissioner Tedesco, Commissioner Pinter, and

Commissioner O'Dorisio

**Excused:** 1 - Commissioner Baca

### 2. PLEDGE OF ALLEGIANCE

### 3. MOTION TO APPROVE AGENDA

A motion was made by Commissioner O'Dorisio, seconded by Commissioner Pinter, that this Agenda be approved. The motion carried by the following vote:

**Aye:** 4 - Commissioner Henry, Commissioner Tedesco, Commissioner Pinter, and Commissioner O'Dorisio

### 4. AWARDS AND PRESENTATIONS

### 5. PUBLIC COMMENT

#### A. Citizen Communication

During this portion of the meeting, the board will hear public comment. The Chair will determine how much time is reserved for public comment and how much time is permitted for each speaker.

### **B.** Elected Officials' Communication

### 6. CONSENT CALENDAR

A motion was made by Commissioner Pinter, seconded by Commissioner O'Dorisio, that this Consent Calendar be approved. The motion carried by the following vote:

- **Aye:** 4 Commissioner Henry, Commissioner Tedesco, Commissioner Pinter, and Commissioner O'Dorisio
- **A.** List of Expenditures Under the Dates of July 11-15, 2022
- **B.** Minutes of the Commissioners' Proceedings from July 19, 2022
- C. Resolution Approving the 2022 Annual Action Plan
- **D.** Resolution Accepting a Grant of Easement from Balboa Park Homes Association to Adams County for the Colorado Agricultural Ditch
- **E.** Resolution Accepting a Grant of Easement from Joshua A. Salz to Adams County for the Colorado Agricultural Ditch
- F. Resolution Accepting a Grant of Easement from Pia Silleto to Adams County for the Lower Clear Creek Ditch
- **G.** Resolution Accepting a Grant of Easement from Harick Inc to Adams County for the Lower Clear Creek Ditch
- H. Resolution Approving the Lease Agreement between the Adams County Board of Commissioners on behalf of Adams County Head Start and the Westminster Presbyterian Church 2022-2025
- I. Resolution Adopting Hearing Officer's Recommendations for Decision Regarding Property Tax Abatement Petitions
- **J.** Resolution Authorizing the Distribution of the 2022 Community Enrichment Grant Funds
- **K.** Resolution Approving a Lease Agreement between Adams County and Court Appointed Special Advocates for a Portion of the Pete Mirelez Human Services Center
- L. Resolution Approving Right-of-Way Agreement between Adams County and Leger Investments, LLC for Property Necessary for the York Street Roadway and Drainage Improvements Project from East 78th Avenue to East 88th Avenue
- M. Resolution Approving an Encroachment Agreement between Todd Creek Village Park and Recreation District and Adams County for Improvements in County Right-of-Way

- N. Resolution Accepting a Permanent Drainage Easement from Adams County School District No. 1, a/k/a Mapleton Public Schools to Adams County for Storm Water Drainage Purposes
- O. Resolution Accepting a Warranty Deed from the Max Fisher Trust Dated November 15, 2005, to Adams County for Right-of-Way Purposes for E. 96th Avenue
- P. Resolution Accepting a Warranty Deed from the Max Fisher Trust Dated November 15, 2005, to Adams County for Right-of-Way Purposes for Prospect Way Road
- **Q.** Resolution Approving Ambulance Service License for Greater Brighton Fire Rescue District
- **R.** Resolution Approving Ambulance Service License for PVHC, Inc. dba UCHealth LifeLine
- S. Resolution Approving Amendment One to the Agricultural Lease Agreement with Brad Unruh to Lease the Smith-Heckendorf Open Space
- T. Resolution Approving Amendment One to the Agricultural Lease Agreement with Richard Larson to Lease the Van Scoyk Open Space
- U. Resolution Appointing James Newby to the Workforce Development Board as a Wagner Peyser Representative

### 7. NEW BUSINESS

### A. COUNTY MANAGER

- 1. Resolution Approving an Agreement between Adams County and Impact Security, LLC, in the Amount of \$719,500.00, for Forced Entry Glass Protection Systems for the Justice Center
  - A motion was made by Commissioner Pinter, seconded by Commissioner O'Dorisio, that this New Business be approved. The motion carried by the following vote:
  - **Aye:** 4 Commissioner Henry, Commissioner Tedesco, Commissioner Pinter, and Commissioner O'Dorisio
- 2. Resolution Approving Change Order Eight (Amendment Four) to the Agreement between Adams County and Jalisco International, Inc., in the Amount of \$143,299.50, for the Lowell Boulevard, Clear Creek Avenue Project A motion was made by Commissioner O'Dorisio, seconded by Commissioner Pinter, that this New Business be approved. The motion carried by the following vote:

**Aye:** 4 - Commissioner Henry, Commissioner Tedesco, Commissioner Pinter, and Commissioner O'Dorisio

### **B. COUNTY ATTORNEY**

1. Resolution Approving Intergovernmental Agreement – Tri-County Public Health Department Dissolution

A motion was made by Commissioner O'Dorisio, seconded by Commissioner Pinter, that this Resolution be approved. The motion carried by the following vote:

**Aye:** 4 - Commissioner Henry, Commissioner Tedesco, Commissioner Pinter, and Commissioner O'Dorisio

### 8. LAND USE HEARINGS

### A. Cases to be Heard

- 1. EXG2022-00002 Stagecoach Inert Fill CD (Continuance)

  A motion was made by Commissioner Pinter, seconded by

  Commissioner O'Dorisio, that this Land Use Hearing be continued to

  January 24, 2023. The motion carried by the following vote:
  - **Aye:** 4 Commissioner Henry, Commissioner Tedesco, Commissioner Pinter, and Commissioner O'Dorisio
- 2. RCU2020-00003 Cambodian Buddhist of Colorado Place of Worship Conditional Use Permit

A motion was made by Commissioner Pinter, seconded by Commissioner O'Dorisio, that this Land Use Hearing be approved. The motion carried by the following vote:

**Aye:** 4 - Commissioner Henry, Commissioner Tedesco, Commissioner Pinter, and Commissioner O'Dorisio

### 9. ADJOURNMENT

AND SUCH OTHER MATTERS OF PUBLIC BUSINESS WHICH MAY ARISE



### PUBLIC HEARING AGENDA ITEM

DATE OF PUBLIC HEARING: August 2, 2022						
SUBJECT: Development Agreement with 73 <sup>rd</sup> Avenue Properties, LLC						
<b>FROM:</b> Jenni Hall, Director; Chase Evans, Deputy Director; Jen Rutter, Planning & Development Manager; Greg Labrie, Senior Engineer						
AGENCY/DEPARTMENT: Community & Economic Development						
HEARD AT STUDY SESSION ON: N/A						
AUTHORIZATION TO MOVE FORWARD:   YES   NO						
<b>RECOMMENDED ACTION:</b> That the Board of County Commissioners approve the Development Agreement with 73 <sup>rd</sup> Avenue Properties, LLC which includes a cash-in-lieu payment of \$84,670 for public improvements and a cash escrow deposit or other acceptable collateral in the amount of \$584,854.20 for onsite drainage improvements.						

### **BACKGROUND:**

The Development Agreement requires the owner of the properties located at 1253, 1161, and 1051 E. 73<sup>rd</sup> Avenue, 73<sup>rd</sup> Avenue Properties, LLC ("Developer"), to pay cash-in-lieu for the public street improvements and to provide collateral to guarantee compliance with the Development Agreement and construction of the on-site drainage improvements.

The on-site drainage improvements consist of storm drainage infrastructure as described in Exhibit "B" of the Development Agreement. The public improvements consist of curb, gutter, and sidewalk along 73rd Avenue adjacent to the project site as described in Exhibit "C" of the Development Agreement. The Developer is providing cash-in-lieu for the public improvements on 73<sup>rd</sup> Avenue as the County already has plans to widen and improve 73<sup>rd</sup> Avenue and is currently in the design phase for the 73<sup>rd</sup> Avenue Project.

## **AGENCIES, DEPARTMENTS OR OTHER OFFICES INVOLVED:**

County Attorney's Office Public Works

## **ATTACHED DOCUMENTS:**

Development Agreement with 73<sup>rd</sup> Avenue Properties, LLC Resolution

Revised 06/2016 Page 1 of 2

## **FISCAL IMPACT:**

Please check if there is no fiscal section below.	impact ⊠. If	there is fisc	al impact, pl	ease fully com	plete the
Fund:					
Cost Center:					
		Г			
			Object Account	Subledger	Amount
Current Budgeted Revenue:					
Additional Revenue not included in	n Current Budge	et:			
<b>Total Revenues:</b>				_	
				-	
			Object Account	Subledger	Amount
Current Budgeted Operating Expen	diture:				
Add'l Operating Expenditure not included in Current Budget:					
Current Budgeted Capital Expenditure:					
Add'l Capital Expenditure not included in Current Budget:					
<b>Total Expenditures:</b>				<u>-</u>	
				-	
New FTEs requested:	☐ YES	⊠ NO			
Future Amendment Needed:	☐ YES	⊠ NO			
Additional Note:					

Revised 06/2016 Page 2 of 2

# RESOLUTION APPROVING DEVELOPMENT AGREEMENT BETWEEN ADAMS COUNTY AND 73rd AVENUE PROPERTIES, LLC

Resolution 2022-XXX

WHEREAS, the Adams County Development Standards and Regulations of the County of Adams, State of Colorado, require a developer to enter into a Development Agreement for the construction of certain public and private improvements; and,

WHEREAS, 73<sup>rd</sup> Avenue Properties, LLC ("Developer"), is the owner of certain real property located at 1253 E. 73<sup>rd</sup> Avenue, 1161 E. 73<sup>rd</sup> Avenue and 1051 E. 73<sup>rd</sup> Avenue Denver, CO, 80229, Parcel Numbers: 0171935302053, 0171935302052, and 0171935302058 (collectively the "Properties"); and,

WHEREAS, it is provided by resolution of the Board of County Commissioners, County of Adams, that the Developer shall enter into a written agreement with the County prior to the final acceptance of public and/or private improvements; and,

WHEREAS, the County and the Developer desire to enter into a Development Agreement for the on-site drainage improvements and public improvements at the Properties in Case No. EGR2022-00017; and,

WHEREAS, the Developer shall be responsible to pay cash-in-lieu for the public improvements along the project site frontage on 73<sup>rd</sup> Avenue and to provide collateral to guarantee compliance with the Development Agreement and construction of the on-site drainage improvements; and,

WHEREAS, the Adams County Community & Economic Development Department recommends approval of the attached Development Agreement for Case No. EGR2022-00017.

NOW, THEREFORE, BE IT RESOLVED, by the Board of County Commissioners, County of Adams, State of Colorado, that the Development Agreement between Adams County and 73<sup>rd</sup> Avenue Properties, LLC., a copy of which is attached hereto and incorporated herein by this reference, be approved.

BE IT FURTHER RESOLVED that the Chair of the Board of County Commissioners be authorized to execute said Development Agreement on behalf of the County of Adams, State of Colorado.

### DEVELOPMENT AGREEMENT

THIS AGREEMENT ("Agreement") is made and entered into this day of , 2022, between 73<sup>rd</sup> Ave Properties, LLC, a limited liability company eligible to conduct business in the State of Colorado ("Developer"), whose address is 433 Camden Drive, Suite 1000, Beverly Hills, CA 90210, and the Board of County Commissioners of the County of Adams, State of Colorado ("County"), whose address is 4430 S. Adams County Parkway, Brighton, CO 80601.

The purpose of this Development Agreement is to specify certain improvements to be constructed by Developer pursuant to the terms and conditions of this Agreement.

### WITNESSETH:

WHEREAS, Developer is the owner of real property in the County of Adams, State of Colorado, as described in **Exhibit A** attached hereto, and by this reference made a part hereof (the "Property").

WHEREAS, the County is in the planning phases for a capital improvement road widening project for 73<sup>rd</sup> Avenue abutting the Property (the "73<sup>rd</sup> Avenue Project").

WHEREAS, it is provided by resolution of the Board of County Commissioners, County of Adams, State of Colorado, that where designated the Developer shall have entered into a written agreement with the County to install certain improvements.

WHEREAS, in light of the upcoming 73<sup>rd</sup> Avenue Project and otherwise, the County has determined that the Developer shall provide cash-in-lieu rather than construct the improvements on 73<sup>rd</sup> Avenue adjacent to the Property.

WHEREAS, to construct the 73<sup>rd</sup> Avenue Project, the County may require additional right of way along 73<sup>rd</sup> Avenue to be obtained pursuant the procedures and requirements in the applicable Colorado Revised Statutes.

NOW, THEREFORE, in consideration of the foregoing, the parties hereto promise, covenant, and agree as follows:

- Engineering Services. Developer shall furnish, at its own expense, all engineering and other services in connection with the design and construction of the improvements described and detailed on <u>Exhibit B</u> attached hereto, and by this reference made a part hereof (the "On-Site Improvements").
- 2. **Drawings and Estimates**. The Developer shall furnish drawings and cost estimates for all On-Site Improvements described and detailed on **Exhibit B** for approval by the County.
- Construction. Developer shall furnish and construct, at its own expense and in accordance with drawings and materials approved by the County, the On-Site Improvements described and detailed on Exhibit B.
- 4. Cash-in-Lieu. Developer shall furnish to the County a cash escrow deposit with sufficient funds to make all cash-in-lieu payments required pursuant to this Agreement and Developer will furnish evidence of such cash escrow deposit to the County. Said cash escrow deposit shall be sufficient to satisfy the cost of the improvements described in <u>Exhibit C</u> in the amount of \$84,670.
- 5. Time for Completion. The On-Site Improvements shall be completed according to the terms of this Agreement within "construction completion date" appearing in <u>Exhibit B</u>. The Director of Community and Economic Development Department may for good cause grant extension of time for completion of any part or all of the On-Site Improvements appearing on said <u>Exhibit B</u>. Any extension greater than 180 days may be approved only by the Board of County Commissioners. All extensions of time shall be in written form only.
- 6. Guarantee of Compliance. Developer shall furnish to the County a cash escrow deposit or other acceptable collateral, releasable only by the County, to guarantee compliance with this agreement with respect to the On-Site Improvements. Said collateral shall be in the amount

of \$584,854.20, including twenty percent (20%) to cover administration and five percent (5%) per year for the term of the Agreement to cover inflation. Upon completion of said improvements constructed according to the terms of this Agreement and inspection by the County, the collateral shall be released.

Collateral shall be furnished in an amount required and in a form acceptable to the County prior approval of building permit applications BDP22-0651 and BDP22-0652. No certificates of occupancy shall be issued until the On-Site Improvements have been inspected by the County and payment of the cash-in-lieu has been made.

- 7. Successors and Assigns. This Agreement shall be binding upon the heirs, executors, personal representatives, successors, and assigns of the Developer, and shall be deemed a covenant running with the real property as described in **Exhibit A** attached hereto.
- 8. Improvements. The undersigned developer hereby agrees to provide the following improvements, and to dedicate described property.

### A. On-Site Improvements

The On-Site improvements include construction of a detention pond and associated facilities. See **Exhibit B** for description, estimated quantities, and estimated construction costs.

- 9. Default by Developer. A default by the Developer shall exist if: (a) Developer fails to construct the On-Site Improvements in substantial compliance with the Plans and the other requirements of this Agreement; (b) Developer fails to complete construction of the On-Site Improvements by the Completion Date provided herein as the same may be extended; (c) Developer fails to cure any noncompliance specified in any written notice of noncompliance within a reasonable time after receipt of the notice of noncompliance; or (d) Developer otherwise breaches or fails to comply with any obligation of Developer under this Agreement.
- A. Remedies of County. If the County, after written notice, determines that a default by Developer exists and if Developer fails to cure such default within the time specified by the County the County shall be entitled to: (a) make a draw on the collateral for the amount reasonably determined by the County to be necessary to cure the default in a manner consistent with the approved Plans up to the face amount of the Collateral; and (b) sue the Developer for recovery of any amount necessary to cure the default over and above the amount available in the Collateral provided.
  - B. County Right to Completion of the On-Site Improvements. The right of the County to complete or cause completion of the On-Site Improvements as herein provided shall include the following rights:
    - a. The County shall have the right to complete the On-Site Improvements, in substantial accordance with the plans, the estimated costs, and other requirements of this Agreement, either itself or by contract with a third party or by assignment of its rights to a successor developer who has acquired the Property by purchase, foreclosure, or otherwise.
    - b. The County, any contractor under the County, or any such successor developer, their agents, subcontractors and employees shall have the nonexclusive right to enter upon the streets and easements shown on the final plat of the Subdivision and upon any part of the Subdivision owned by Developer for the purpose of completing the On-Site Improvements.
  - C. Use of Funds by County. Any funds obtained by the County through Collateral, or recovered by the County from Developer by suit or otherwise, shall be used by the County to pay the costs of completion of the On-Site Improvements substantially in accordance with the Plans and the other requirements of this Agreement and to pay the

- reasonable costs and expenses of the County in connection with the default by Developer, including reasonable attorneys' fees.
- 10. 73<sup>rd</sup> Avenue Project. The County is planning to widen and improve 73rd Avenue adjacent to this Property through the 73rd Avenue Project, which is currently in the design phase. The Developer and the County have worked together to align the design of the 73rd Avenue Project with the improvements to the Property. The design phase is currently 30% complete. In accordance with the 30% complete design plans, the County does not anticipate needing additional Right-of-Way for 73<sup>rd</sup> Avenue at the Property.

[Signature pages follow]

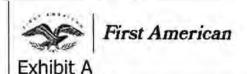
By: Starpoint Properties, LLC, a California limited liability company Its: Manager Name: Paul Daneshrad Title: Manager ACKNOWLEDGMENT A notary public or other officer completing this certificate verifies only the identity of the individual who signed the document to which this certificate is attached, and not the truthfulness, accuracy, or validity of that document. State of California County of Los Angeles before me, Ara C. Limon, Notare On July 7, 2022 appeared Paul Dane shrack, who proved to me on basis of satisfactory evidence to be the person(s) whose name(s) is/are subscribed to the within instrument and , who proved to me on the acknowledged to me that he/she/they executed the same in his/her/their authorized capacity(ies), and that by his/her/their signature(s) on the instrument the person(s), or the entity upon behalf of which the person(s) acted, I certify under PENALTY OF PERJURY under the laws of the State of California that the foregoing paragraph is true and correct. my hand nd official seal. (Seal) Signature Commission # 7366853 APPROVED BY resolution at the meeting of 20 Collateral to guarantee compliance with this agreement and construction of the On-Site Improvements shall be required in the amount of \$584,854.20. Cash-in-lieu in the amount of \$84,670, is required to satisfy the cost of improvements on 73rd Avenue. No certificates of occupancy shall be issued until said collateral and cash-in-lieu amount is furnished in the amount required and in a form acceptable to the Board of County Commissioners. BOARD OF COUNTY COMMISSIONERS ATTEST: ADAMS COUNTY, COLORADO Clerk of the Board Chair Approved as to form County Attorney

Developer: 73<sup>rd</sup> Ave Properties, LLC a Colorado limited liability company

By: StarPoint Fund Manager, LLC, a Delaware limited liability company

Its: Manager

### EXHIBIT A **Legal Description**



ISSUED BY

First American Title Insurance Company

File No: 5506-3745224

Property Address: 1253 East 73rd Avenue, Denver, CO 80229

File No.: 5506-3745224

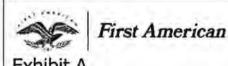
The Land referred to herein below is situated in the County of Adams, State of Colorado, and is described as follows:

WEST 1/2 OF BLOCK 16, NORTH SIDE GARDENS,

EXCEPT THE FOLLOWING DESCRIBED PARCEL CONVEYED BY DEED RECORDED AT BOOK 4686, PAGE 640 ADAMS COUNTY RECORDS:

THAT PORTION OF THE WEST 1/2 OF BLOCK 16, NORTH SIDE GARDENS, IN THE SOUTHWEST QUARTER OF SECTION 35, TOWNSHIP 2 SOUTH, RANGE 68 WEST, 6TH PRINCIPLE MERIDIAN, MORE PARTICULARLY DESCRIBED AS:

BEGINNING AT THE SOUTHWEST CORNER OF SAID BLOCK 16: THENCE N 00°04'59" E 363.03 FEET; THENCE N 89°36'39" E 120.02 FEET; THENCE S 00°04'39" E 362.98 FEET; THENCE S 89°35'16" W 119.99 FEET TO THE POINT OF BEGINNING: COUNTY OF ADAMS, STATE OF COLORADO.



ISSUED BY

First American Title Insurance Company

File No: 5506-3746007

Property Address: 1051 East 73rd Avenue, Denver, CO 80229

File No.: 5506-3746007

The Land referred to herein below is situated in the County of Adams, State of Colorado, and is described as follows:

LOT 2, MC. SUBDIVISION, COUNTY OF ADAMS, STATE OF COLORADO.



ISSUED BY

First American Title Insurance Company

File No: 5506-3745217

Property Address: 1161 East 73rd Avenue, Denver, CO 80229

File No.: 5506-3745217

The Land referred to herein below is situated in the County of Adams, State of Colorado, and is described as follows:

THAT PORTION OF THE W1/2 OF BLOCK 16, NORTH SIDE GARDENS, IN THE SW1/4 OF SECTION 35, TOWNSHIP 2 SOUTH, RANGE 68 WEST, 6TH P.M., MORE PARTICULARLY DESCRIBED AS FOLLOWS:

BEGINNING AT THE SOUTHWEST CORNER OF SAID BLOCK 16: THENCE N00°04'59"E, 363.03 FEET,
THENCE N89°36'39"W, 120.02 FEET,
THENCE S00°04'39"E, 362.98 FEET,
THENCE S89°35'16"W, 119.99 FEET TO THE TRUE POINT OF BEGINNING, COUNTY OF ADAMS, STATE OF COLORADO.

### EXHIBIT B

### On-Site Improvements

Date:

6/6/2022

# ENGINEER'S ESTIMATE 73rd & Washington Detention Pond

TEM NO.	DESCRIPTION	ONTY	UNIT	UNIT		TOTAL COST
. PUBLIC	CIMPROVEMENTS					
2032	BLOCK RETAINING WALLS	11,200	SF	\$30.00	8	336,000,00
2036	HAND/SAFETY RAIL	1,320	LF	\$60.00	S	79,200,00
2033	TYPE M RIP-RAP	20	CY	\$200.00	5	4,000.00
2054	TYPE D OUTLET STRUCTURE	T	EA	\$20,000.00	5	20,000.00
2011	18" RCP STORM SEWER	20	LF	\$75.00	5	1,500.00
2021	18" RCP FLARED END SECTION	Ţ	EA	\$900.00	5	900,00
2051	POND ACCESS DRIVE	950	SF	\$3.00	5	2,850.00
2060	CONCRETE FOREBAY	t .	LS	\$10,000.00	S	10,000,00
2062	CONCRETE TRICKLE CHANNEL	540	LF	\$18.00	S	9,720.00
			TOTAL		5	464,170.00
						Collateral
		Co	st Estimate	from Exhibit "	В"	464,170.00
		Additi	onal 20% fo	r Administrati	on	92,834.00
			Total Cost	with 20% Adn	nin	557,004.00
		Additional 5% per year of	Total Cost	with 20% Adn	nin	27,850.20
				al Cost Per Ye	_	584,854.20

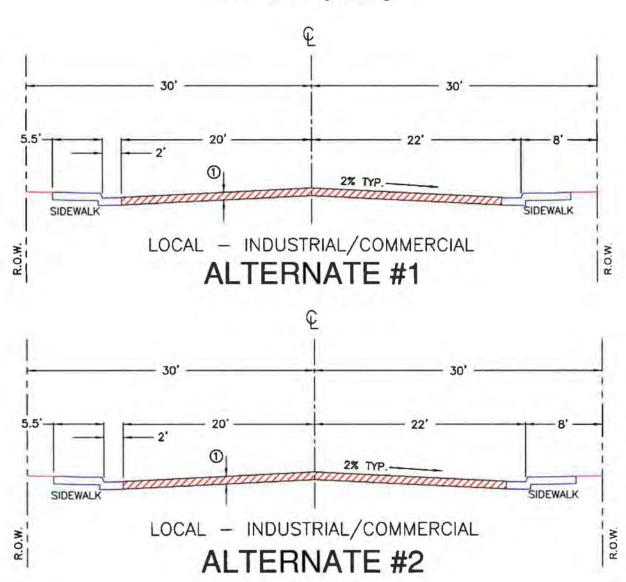
Construction Completion Date: December 1, 2023\_\_\_\_\_

## EXHIBIT C Cash in Lieu for 73<sup>rd</sup> Avenue Improvements

	73rd &	LIMINARY ESTIMATE Washington ue - Fee in Lieu	Pate	\$ a	11/10/2021
ITEM NO.	DESCRIPTION	ONLA NNIL	UNIT		TOTAL
1001	6 INCH VERTICAL CURB WITH 2 FT. GUTTER 5 FT. ATTACHED WALK (6")	560 LF 560 LF	\$13.50 \$17.00	\$	7,560.00 9,520.00
1009	CURB RETURNS W HCR'S (LOCAL - 1 RAMP)	6 EA	\$1,500.00	\$	9,000.00
1017	FULL DEPTH ASPHALT (7.0" est.)	1,110 SY	\$38.00	8	42,180.00
1020	SUBGRADEFLACEMENT (12'es.)	1,110 SY	\$13.00	8	14,430.00
1029	SAWCUT EXETING PAVING	660 LF	\$3.00	\$	1,980.00
		SUBTOTALI		\$	84,670.00

EXHIBIT D

73<sup>rd</sup> Avenue Project Design





### PUBLIC HEARING AGENDA ITEM

DATE OF PUBLIC HEARING: August 2, 2022
SUBJECT: Abatements
FROM: Meredith P. Van Horn, Assistant Adams County Attorney
AGENCY/DEPARTMENT: County Attorney
HEARD AT STUDY SESSION ON: N/A
AUTHORIZATION TO MOVE FORWARD:   YES   NO
<b>RECOMMENDED ACTION:</b> That the Board of County Commissioners approves the recommendations of the Assessor's Office for the attached abatement petitions.

### **BACKGROUND:**

The Assessor's Office reviewed the attached abatement petitions concerning tax years 2020 and 2021 and has agreed to the abated values for the respective accounts. The findings and recommendations of the Assessor's Office are attached hereto for approval and adoption.

### **AGENCIES, DEPARTMENTS OR OTHER OFFICES INVOLVED:**

Adams County Assessor's Office

### **ATTACHED DOCUMENTS:**

Resolution

Summary Findings and Recommendations of the Assessor's Office

Revised 06/2016 Page 1 of 2

### **FISCAL IMPACT:**

Please check if there is no fiscal section below.	impact ⊠. If	there is fisc	al impact, pl	ease fully com	plete the
Fund:					
Cost Center:					
		[	Object	Subledger	Amount
			Account		
Current Budgeted Revenue:					
Additional Revenue not included in	Current Budge	t:			
<b>Total Revenues:</b>				<u>-</u>	
		[	Object	Subledger	Amount
			Account		
Current Budgeted Operating Expen					
Add'l Operating Expenditure not in		nt Budget:			
Current Budgeted Capital Expendit					
Add'l Capital Expenditure not inclu	ded in Current	Budget:			
<b>Total Expenditures:</b>				=	
New FTEs requested:	☐ YES	□ NO			
Future Amendment Needed:	☐ YES	□ NO			
Additional Note:					

Revised 06/2016 Page 2 of 2

### BOARD OF COUNTY COMMISSIONERS FOR ADAMS COUNTY, STATE OF COLORADO

RESOLUTION APPROVING ABATEMENT PETITIONS AND AUTHORIZING THE REFUND OF TAXES FOR ACCOUNT NUMBERS P0038109, R0204619, R0204620, R0204621, R0204622, P0038437, P0038110, R0005330, R0051396, and P0037735

WHEREAS, pursuant to C.R.S. § 39-1-113, the Board of County Commissioners may approve abatement petitions concerning property tax assessment and may refund taxes associated therewith; and,

WHEREAS, the attached petitions for account numbers P0038109, R0204619, R0204620, R0204621, R0204622, P0038437, P0038110, R0005330, R0051396, and P0037735 have been processed, reviewed and approved by the Adams County Assessor's Office; and,

WHEREAS, information regarding the initial assessed value and the justification for reduction in assessed value and refund of taxes is included for each property in the documentation attached; and,

WHEREAS, it is the recommendation of the Assessor's Office that these petitions be approved and refunds be issued by the Board of County Commissioners; and,

WHEREAS, for account numbers R0005330, R0051396, and P0037735 approval by the Board of County Commissioners shall be forwarded as a recommendation to the Colorado Property Tax Administrator for review and approval as required by C.R.S. §§ 39-1-113(3) and 39-2-116.

NOW, THERFORE, BE IT RESOLVED, by the Board of County Commissioners, County of Adams, State of Colorado, that the abatement petitions for account numbers P0038109, R0204619, R0204620, R0204621, R0204622, P0038437, and P0038110 are hereby approved.

BE IT FURTHER RESOLVED, by the Board of County Commissioners, County of Adams, State of Colorado, that the resolution approving the petitions for account numbers R0005330, R0051396, and P0037735 be forwarded, for review, to the Colorado Property Tax Administrator to approve the abatement petitions for the Property.

	ABATEMENT FO	R TAX YEAR:	2021	
	TODAYS DATE	03/22/22		
BUSINESS NAME:	FIRST FLEET	MASTER TILTIN	G TRUST	
ACCOUNT NUMBER:	P0038109			
PARCEL NUMBER:				
	ACTUAL	ASSESSED	MILL	TAX
	VALUE	VALUE	LEVY	DOLLARS
ORIGINAL VALUE	\$47,528	\$13,780	88.623	\$1,221.22
REVISED VALUE	\$0	\$0	88.623	\$0.00
ABATED VALUE	\$47,528	\$13,780	88.623	\$1,221.22
Provide your reason for Licensed PP inappropria				.,
Licensed PP inappropria		ssessor error.	T	<i>y</i>
Licensed PP inappropria	ately assessed. A	ssessor error.		<i>y</i>
ADDED A	ately assessed. A	ssessor error.		<i>y</i>
ADDED A BUSINESS NAME: ACCOUNT NUMBER:	ately assessed. A	ssessor error.		<i>y</i> .
ADDED A BUSINESS NAME: ACCOUNT NUMBER:	ately assessed. A	ssessor error.		TAX
ADDED A BUSINESS NAME: ACCOUNT NUMBER:	SSESSMENT FO	R TAX YEAR:	T	
ADDED A BUSINESS NAME: ACCOUNT NUMBER: PARCEL NUMBER:	SSESSMENT FO	R TAX YEAR:	MILL	TAX DOLLARS
ADDED A	SSESSMENT FO	ASSESSED VALUE	MILL	TAX

### PETITION FOR ABATEMENT OR REFUND OF TAXES

County: Adams	Date Received
	(Use Assessor's or Commissioners' Date Stamp)
Section I: Petitioner, please complet	e Section I only.
Date: 03/22/2022	
Month Day Year	
Petitioner's Name: FIRST FLEET MAS	
Petitioner's Mailing Address: PO Box 1	13085
Baltimore	MD 21203-3085
City or Town	State Zip Code
SCHEDULE OR PARCEL NUMBER(S) P0038109	PROPERTY ADDRESS OR LEGAL DESCRIPTION OF PROPERTY 6350 Brighton Rd
Petitioner requests an abatement or ref above property for the property tax year the taxes have been levied erroneously clerical error, or overvaluation. Attach a Licensed personal prope	
Petitioner's estimate of value:	\$_0.00 (_2021)
	e second degree, that this petition, together with any accompanying exhibits xamined by me, and to the best of my knowledge, information, and belief, is  Daytime Phone Number (410) 771-2811  Email_rriggs@elementcorp.com
By agent's Signature	Daytime Phone Number ()
Printed Name:	Email
denies the petition for refund or abatement of tax	ition is submitted by an agent.  to § 39-10-114(1), C.R.S., or the Property Tax Administrator, pursuant to § 39-2-116, C.R.S.,  kes in whole or in part, the Petitioner may appeal to the Board of Assessment Appeals pursuant  irty days of the entry of any such decision, § 39-10-114.5(1), C.R.S.
Section II: Ass	sessor's Recommendation (For Assessor's Use Only)
Tax Year	
<u>Actual</u> Ass.	essed Tax
Original	
Corrected	
Abate/Refund	
Assessor recommends approval	
	grounds of overvaluation, no abatement or refund of taxes shall be made if an objection or protest Determination has been mailed to the taxpayer, § 39-10-114(1)(a)(I)(D), C.R.S.
Tax year: Protest? [] No []	Yes (If a protest was filed, please attach a copy of the NOD.)
☐ Assessor recommends denial for	r the following reason(s):
	Assessor's or Deputy Assessor's Signature

15-DPT-AR No. 920-66/17

FOR ASSESSORS AND COUNTY COMMISSIONERS USE ONLY
(Section III or Section IV must be completed)

Every petition for abatement or refund filed pursuant to § 39-10-114, C.R.S. shall be acted upon pursuant to the provisions of this section by the Board of County Commissioners or the Assessor, as appropriate, within six months of the date of filing such petition, § 39-1-113(1.7), C.R.S.

					**************************************
Section III:	Written		ent of Assor	essor and Petitioner	
abatement or refur property, in accord	for abater id in an ar ance with	nount of \$10,000 or § 39-1-113(1.5), C.	settle by wri less per tract R.S.	uthorize the Assessor by R tten mutual agreement any parcel, or lot of land or per	such petition for r schedule of personal
ine Assessor and	a Petition	er mutually agree i	o the values	and tax abatement/refund	ı or;
		Tax Year	_		
	Actual	<u>Assessed</u>	<u>Tax</u>		
Original					
Corrected					
Abate/Refund				=	
		t include accrued interesi nty Treasurer for full pay		ees associated with late and/or de	linquent lax payments, if
Petitioner's Signature	·		Date		
Assessor's or Deputy	Assessor's	Signature	Date		
Section IV: (Must be completed it	Section III		e County C	Commissioners	
				County. State of Colora	
called regular mee	ting held o	on / / Month Day Ye		meeting there were present	the following members:
with notice of such	meeting	and an opportunity t	o be present i	naving been given to the Pe	etitioner and the Assessor
		,	•	(being pro	
Petitioner			Name (heing n	resentnot present), and	WHEREAS the said
County Commission	oners have OLVED tha	<sub>lame</sub> e carefully considere It the Board <i>(agrees</i>	ed the within p	etition, and are fully advise gree) with the recommenda d) with an abatement/refund	d in relation thereto, ition of the Assessor.
	sed Value	Taxes Abate/Refu	 nd		
			Ob.	airperson of the Board of Count	Commission and Classics
				•	,
			certify that th	<ul> <li>Officio Clerk of the Board le above and foregoing ord ners.</li> </ul>	
IN WITNESS WHI	EREOF, I	have hereunto set n	ny hand and a	iffixed the seal of said Cour	nty
this	day of	Month	Year		
		NUITH	i eai	A 01 11 -	
					ty County Clerk's Signature
Note: Abatements gre	ater than \$1	0.000 per schedule, per y	ear, must be sub	omitted in duplicate to the Property	/ Tax Administrator for review.
Section V:				Tax Administrator ter than \$10,000)	Aldivid
The action of the I	Board of C	ounty Commissione	ers, relative to	this petition, is hereby	
3		•		Denied for the following	reason(s):
Secretan	r's Signature		Property Tax	Administrator's Signature	Date
Constant					

Ken Musso Assessor



**COUNTY BOARD OF EQUALIZATION** 

Assessor's Office
4430 South Adams County Parkway
2nd Floor, Suite C2100
Brighton, CO 80601-8201
Phone 720-523-6038
Fax 720-523-6037
www.adcogov.org

	STIPULATION (As to Tax Year(s) 2021 Actual Value(s))
1.	The Schedule Number attributed to this this Stipulation is:
	Schedule Number: P0038109
2.	The subject of this stipulation is classified as Personal Property.
3.	The County Assessor originally assigned the following actual value to the Personal Property for tax year(s):
	Personal Property Value Assigned: \$47,528
4.	The Adams County Assessor has reviewed this file and agrees to make the following adjustment to the valuation for the Personal Property for tax year(s) :
	Personal Property Value Stipulated: \$0
5.	By entering into this agreement, the Petitioner understands that they are giving up rights to further appeal of the value of the Personal Property for tax year(s) 2021.
DATED this:	March 22, 2022
Petitioner's R	Loren Digitally signed by Loren Morrow  Morrow Date: 2022.03.22 11:18:44-06'00'  Assessor Representative Adams County Assessor's Office

	ABATEMENT FO	R TAX YEAR:	2021	
	TODAYS DATE	03/22/22		
BUSINESS NAME:	FIRST FLEET	MASTER TILTIN	IG TRUST	
ACCOUNT NUMBER:	P0038110			
PARCEL NUMBER:				
	ACTUAL	ASSESSED	MILL	TAX
	VALUE	VALUE	LEVY	DOLLARS
ORIGINAL VALUE	\$81,421	\$23,610	137.56	\$3,247.79
REVISED VALUE	\$0	\$0	137.56	\$0.00
ABATED VALUE	\$81,421	\$23,610	137.56	\$3,247.79
Provide your reason for Licensed PP inappropria	ately assessed. A	ssessor error.		
Licensed PP inappropria	SSESSMENT FO			5.
Licensed PP inappropria				5.
ADDED AS				5.
ADDED A				5.
ADDED AS BUSINESS NAME: ACCOUNT NUMBER:			MILL	TAX
ADDED AS BUSINESS NAME: ACCOUNT NUMBER:	SSESSMENT FO	OR TAX YEAR:	MILL	TAX DOLLARS
ADDED AS BUSINESS NAME: ACCOUNT NUMBER:	SSESSMENT FO	OR TAX YEAR:		DOLLARS
ADDED AS BUSINESS NAME: ACCOUNT NUMBER: PARCEL NUMBER:	SSESSMENT FO	ASSESSED VALUE		

### PETITION FOR ABATEMENT OR REFUND OF TAXES

County: Adams			Date Received (Use Assessor's or Commissioners' Date Stamp)
Section I: Petitioner, please	complete Section I	only.	
Date: 03/22/2022		,.	
	ear		
CIDOT CI	TET MACTED THE	NO TOUOT	
Petitioner's Name: FIRST FLI		NG IRUSI	
Petitioner's Mailing Address:			01000 0005
Baltimore City or Town	MD	State	21 203-3085 Zip Code
SCHEDULE OR PARCEL NUMB P0038110	ER(S) PROPER 3797 Win	TY ADDRESS OR	LEGAL DESCRIPTION OF PROPERTY
above property for the property the taxes have been levied err clerical error, or overvaluation.	y tax year <u>2021</u> oneously or illegally, Attach additional sh	are incorrect whether due to e leets if necessary	and states that the taxes assessed against the for the following reasons: (Briefly describe why erroneous valuation, irregularity in levying, y.)
Licensed personal	property asse	ssea.	
Petitioner's estimate of valu	e: \$ 0.00	( 20	021 <sub>)</sub>
	V	alue Ye	ear
		me, and to the be	etition, together with any accompanying exhibits est of my knowledge, information, and belief, is one Number (410) 771-2811 s@elementcorp.com
~		Emailaa	<u> </u>
ByAgent's Signature*		_ Daytime Ph	one Number()
Printed Name:		Email	
*Letter of agency must be attached	when petition is submit	ted by an agent.	
	ment of taxes in whole or	in part, the Petitioner	roperty Tax Administrator, pursuant to § 39-2-116, C.R.S., r may appeal to the Board of Assessment Appeals pursuant cision, § 39-10-114.5(1), C.R.S.
Section II:		Recommenda sor's Use Only)	ation
	Tax Year		
<u>Actual</u>	<u>Assessed</u>	<u>Tax</u>	
Original			
Corrected			
Abate/Refund			
☐ Assessor recommends a	pproval as outlined	l above.	
			nent or refund of taxes shall be made if an objection or protest he taxpayer, § 39-10-114(1)(a)(I)(D), C.R.S.
Tax year: Protest? 🔲 N	lo ☐ Yes (If a prot	est was filed, please	e attach a copy of the NOD.)
Assessor recommends of	lenial for the follow	Ing reason(s):	
			Assessor's or Daputy Assessor's Signature
15-DPT-AR No. 920-66/17			. 200000 3 Or Deputy Assessor a digitatule

FOR ASSESSORS AND COUNTY COMMISSIONERS USE ONLY (Section III or Section IV must be completed)

Every petition for abatement or refund filed pursuant to § 39-10-114, C.R.S. shall be acted upon pursuant to the provisions of this section by the Board of County Commissioners or the Assessor, as appropriate, within six months of the date of filing such petition, § 39-1-113(1.7), C.R.S.

Section III: Written Mutual A	greement of Assessor and Petitioner (Only for abatements up to \$10,000)
The Commissioners of to review petitions for abatement or refur abatement or refund in an amount of \$10 property, in accordance with § 39-1-113(	County authorize the Assessor by Resolution No
· ·	agree to the values and tax abatement/refund of:
Tax Year <u>Actual</u> <u>Asses</u>	<b>:</b>
Original	······································
Corrected	
Abate/Refund	
Note: The total tax amount does not include accrue applicable. Please contact the County Treasurer for	ed interest, penalties, and fees associated with late and/or delinquent tax payments, if or full payment information.
Petitioner's Signature	Date
Assessor's or Deputy Assessor's Signature	Date
Section IV: Decision (Must be completed if Section III does not apply)	n of the County Commissioners
WHEREAS, the County Commissioners	of County, State of Colorado, at a duly and lawfully
called regular meeting held on/	/, at which meeting there were present the following members:
with notice of such meeting and an oppo-	ortunity to be present having been given to the Petitioner and the Assessor
of said County and Assessor	
	(being presentnot present), and WHEREAS, the said
County Commissioners have carefully con NOW BE IT RESOLVED that the Board	onsidered the within petition, and are fully advised in relation thereto, (agreesdoes not agree) with the recommendation of the Assessor, roved in partdenied) with an abatement/refund as follows:
Year Assessed Value Taxes Ab	pate/Refund
	Chairperson of the Board of County Commissioners' Signature
	County Clerk and Ex-Officio Clerk of the Board of County Commissioners of hereby certify that the above and foregoing order is truly copied from the of County Commissioners.
·	nto set my hand and affixed the seal of said County
this day of Month	Year Year
	County Clerk's or Deputy County Clerk's Signature
Note: Abatements greater than \$10,000 per sched	dule, per year, must be submitted in duplicate to the Property Tax Administrator for review.
	of the Property Tax Administrator (For all abatements greater than \$10,000)
The action of the Board of County Comn	nissioners, relative to this petition, is hereby  Denied for the following reason(s):
Secretary's Signature	Property Tax Administrator's Signature Date



### Ken Musso Assessor



COUNTY BOARD OF EQUALIZATION

Assessor's Office
4430 South Adams County Parkway
2nd Floor, Suite C2100
Brighton, CO 80601-8201
Phone 720-523-6038
Fax 720-523-6037
www.adcogov.org

	STIPULATION (As to Tax	Year(s)	2021 A	ctual Value(s))	
1.	The Schedule Number attribu	uted to this this	Stipulation is	<b>:</b> :	
	Schedule Number: P0038	3110			
2.	The subject of this stipulation	n is classified as	s Personal Pro	operty.	
3.	The County Assessor origing Personal Property for tax year			g actual value to	o the
	Personal Property Value Ass	igned:	\$81,421		
4.	The Adams County Assessed following adjustment to the:			~	
	Personal Property Value Stip	oulated:	\$0		
5.	By entering into this agreem up rights to further appeal year(s)				
DATED this:	: March 22, 2022				
THE	San	Loren Morrow	Digitally signed Loren Morrow Date: 2022.03. 11:24:29 -06'00	22	
Petitioner's R	Representative	Assessor Repre		. oor	
·		Adams County	Assessor's C	Office	

	ABATEMENT FO	R TAX YEAR:	2021	
	TODAYS DATE	06/14/22		
BUSINESS NAME:	SOSI'S HEALT	THY PLEASURE	S LLC	
ACCOUNT NUMBER:	P0038437			
PARCEL NUMBER:				
	ACTUAL	ASSESSED	MILL	TAX
	VALUE	VALUE	LEVY	DOLLARS
ORIGINAL VALUE	\$66,013	\$19,140	137.56	\$2,632.90
REVISED VALUE	\$0	\$0	137.56	\$0.00
ABATED VALUE	\$66,013	\$19,140	137.56	\$2,632.90
Personal property exem	or the Abatement opt as less than \$5			
		50,000 in actual v		TS.
	npt as less than \$5	50,000 in actual v		15.
ADDED A	npt as less than \$5	50,000 in actual v		TS.
ADDED A	npt as less than \$5	50,000 in actual v		TS.
ADDED A BUSINESS NAME: ACCOUNT NUMBER:	npt as less than \$5	50,000 in actual v		TAX
ADDED A BUSINESS NAME: ACCOUNT NUMBER:	ASSESSMENT FO	OR TAX YEAR:	value.	TAX
ADDED A BUSINESS NAME: ACCOUNT NUMBER:	ASSESSMENT FO	OR TAX YEAR:	walue.	
ADDED A BUSINESS NAME: ACCOUNT NUMBER: PARCEL NUMBER:	ASSESSMENT FO	ASSESSED VALUE	walue.	DOLLARS

### PETITION FOR ABATEMENT OR REFUND OF TAXES

County: Adams			Date Received (1758 Assessor's or Contratation et al Date Stemp)
Section I: Petitioner, please con	nplete Section I c	niy.	
Date: 06/14/2022			
Month Day 7000			
	TUV BEEACHDE	© % 1 /\"•	
Petitioner's Name: SOSI'S HEAL	, v	3 i ( ()	dalahan kannanakan san - 1, K. s 1
Petitioner's Mailing Address: PO 8			
AURORA	CD	51	80046-1952
Cally no Tenans		Stane	Zip Code
SCHEDULE OR PARCEL NUMBERG POCCEASY	5) PROPERT 21151 E 3		OR LEGAL DESCRIPTION OF PROPERTY
above properly for the properly tax the taxes have been levied erroried clerical error, or overvaluation. At	year xo ously or illegally, w ach additional she	are incor rhether due sets if neces	tops and states that the taxes assessed against the rest for the following reasons: (Briefly describe why to erroneous valuation, irregularity in levying, stary.)  to file due to value <\$50,000.00
Patitioner's estimate of value:	\$ 0.00 ww	•	
	,,,		• • • • • • • • • • • • • • • • • • • •
I decrare, under pensity of perjury or statements, has been prepared true, correct, and compilate.	n the second deg or examined by m	e, and to th	is pelition, together with any accompanying exhibits ne best of my knowledge, information, and belief, is
		Daytima	Phone Number ( 303 ) 359-9049
Perconce   Signature	*****		osi@sosishaakhypleasures.com
		L1.11211	
n		Constitute	Phone Number ()
Agent's Signature*		Dayunsa	Priorie Aumeri L
Printed Name:		Email	
FIGURE (FIREITY)		1.17-9411	A ANN MALE
denses lies patition to retain in attalement	imini to § 30-10-114(1 of losses in screw or in	). C.P.S., or it part, the Pest	te Property Tax Administrator, pursuant to § 38 2 116, C.P.S., Heree may appeal to the Board of Assessment Appeals pursuant
So the procedure of \$ 09.2-125, C.A.S., wif	in thiny days of the e-	ON OF BUTY THE	म कुल्ह्यातम्, तुः अस् सस्य १४ वर्षस्य ।
Section II:	Assessor's R		
	wer		į
<u>₩eph9</u> ]	Assessed	Táx	
Original		<del></del>	
Corrected			
Abato/Rehand	w out for a particular to the product of the particular of the par		
_			
Assessor recommends appro			
If the requisit for abstement in besset open to such valuation has been filed and a Nobi	the greenth of owered to of Deformination ha	untern, ou ste s been maked	atoment or robuid of sixes shall be made if an objection or profess. To the Inspoyer, § 29-10-10-40(GHIND), C.R.S.
Tes year: Profesi? □ No	Test () # a product	lwas tiled, pl	wase wrach a copy of the NOD.)
Assessor recommends denis	I for the followin	g reason(s	<b>4</b> :
			Assessor's of Deputy Assessor's Signature

15-1191-AR No 920-20112

FOR ASSESSORS AND COUNTY COMMISSIONERS USE ONLY
(Section III or Section IV must be completed)

Every petition for abatement or refund filed pursuant to § 39-10-114, C.R.S. shall be acted upon pursuant to the provisions of this section by the Board of County Commissioners or the Assessor, as appropriate, within six months of the date of filing such petition, § 39-1-113(1.7), C.R.S.

	eement of Assessor and Petitioner Only for abatements up to \$10,000)
The Commissioners of to review petitions for abatement or refund abatement or refund in an amount of \$10,0 property, in accordance with § 39-1-113(1.9)	County authorize the Assessor by Resolution No. and to settle by written mutual agreement any such petition for 00 or less per tract, parcel, or lot of land or per schedule of personal 5), C.R.S.
The Assessor and Petitioner mutually ag	gree to the values and tax abatement/refund of:
Actual Assesser	d <u>Tax</u>
Original	
Abate/Refund	
Note: The total tax amount does not include accrued is applicable. Please contact the County Treasurer for fi	nterest, penalties, and fees associated with late and/or delinquent lax payments, if ull payment information.
Petitioner's Signature	Date
Assessor's or Deputy Assessor's Signature	Date
Section IV: Decision (Must be completed if Section III does not apply)	of the County Commissioners
	County, State of Colorado, at a duly and lawfully
called regular meeting held on / Month Day	_/, at which meeting there were present the following members:
with notice of such meeting and an opportu	inity to be present having been given to the Petitioner and the Assessor
of said County and Assessor	(being presentnot present) and
	(being presentnot present), and WHEREAS, the said
County Commissioners have carefully cons NOW BE IT RESOLVED that the Board (a)	sidered the within petition, and are fully advised in relation thereto, greesdoes not agree) with the recommendation of the Assessor.  ved in partdenied) with an abatement/refund as follows:
Year Assessed Value Taxes Abate	∌/Refund
	Chairperson of the Board of County Commissioners' Signature
	ounty Clerk and Ex-Officio Clerk of the Board of County Commissioners ereby certify that the above and foregoing order is truly copied from the County Commissioners.
	set my hand and affixed the seal of said County
this day of Month	Year
	County Clerk's or Deputy County Clerk's Signature
Note: Abatements greater than \$10,000 per schedule	e, per year, must be submitted in duplicate to the Property Tax Administrator for review.
	f the Property Tax Administrator or all abatements greater than \$10,000)
The action of the Board of County Commis  Approved Approved in part \$	ssioners, relative to this petition, is hereby  Denied for the following reason(s):
Secretary's Signature	Property Tax Administrator's Signature Date
	·

### Ken Musso

Assessor



Assessor's Office

4430 South Adams County Parkway
2nd Floor, Suite C2100
Brighton, CO 80601-8201
Phone 720-523-6038
Fax 720-523-6037
www.adcogov.org

	ASSESSOR LEVEL	
	STIPULATION (As to Tax	x Year(s) <u>2021-2022</u> Actual Value(s))
1.	The property subject to this Schedule No. (S): R02046	
2.	The subject property is class	sified as a Commercial property.
3.	The County Assessor original subject property for tax years	nally assigned the following actual value to the r(s):
	Land Improvements Total	\$38,100 \$270,617 \$308,717
4.	•	sor has reviewed this file and agrees to make the evaluation for the subject property for tax year(s)
	Land	\$38,100
	Improvements Total	\$231,900 \$270,000
5.		nent, the Petitioner understands that they are giving peal of the value of this property for tax
DATED this:	June 6, 2022	
	1/5/	Oigitally signed by Whitney Sparks Whitney Sparks Discrewinitiney Sparks o. ou. email=wsparksgadcogov.org, c=US Date: 2022.06.17.09.46.09-06000
Petitioner's R	Representative	Assessor Representative Adams County Assessor's Office
	<u>,,</u>	

### ADAMS COUNTY ASSESSOR'S RECOMMENDATION WORKSHEET BOARD OF COUNTY COMMISSIONERS (BOCC)

Account No : R0204619

Parcel No: 01823-34-1-24-031

Petition Year: 2021

Petition Filed Date: May 31, 2022

Owner Entity: 2266 Dayton Investment LLC
Owner Address: 12903 Summit Ridge Road

Owner City: Parker

State: CO

Property Location: 2268 Dayton St. Unit B, Aurora, CO

LITOPUL	Troperty Location . E200 Dayton de Cint Di Adroid Co								
TYPE	OCC CODE	PETITIONER'S REQUESTED VALUES			ASSESSOR'S ASSIG	ORIGINAL TAX WARRANT			
ITE	OCC CODE	Actual Value	Assessed Value	Actual Value		Assessed Value	ORIGINAL IAX WARRAN		
REAL	1344	L:		L:	\$38,100	\$11,050		29.00%	
		l:	PARTE PARTIES	I:	\$270,611	· · ·	Mill Levy	115.060	
T	OTALS :	\$175,000	\$50,750		\$308,711	\$89,530	Original Tax	\$10,301	

### Retitioner's Statement:

Valuation exceeds market value.

### Assessor's Report

#### Situation:

This property was previously classified as a stand alone office building but it was split into four condos. The declaration for the condo units changed the property classification.

### Action :

I reviewed income and expense information for all four units in this complex. I also considered market leases and sales for similar properties in Aurora and was able to reconcile to a value of \$270,000.

### Recommendation :

Upon further review, a reduction in value appears warranted.

#### ASSESSOR'S RECOMMENDED ADJUSTMENT

TUDE LOCG CODE		ASSESSOR'S ASSIGNED VALUE		RECOMMEND	ED VALUE	REVISED TAX	WARRANT
TYPE	OCC CODE	Actual Value	Assessed Value	Actual Value	Assessed Value	Tax Refund	
DEAL	1344	L: \$38,100	\$11,050	L: \$38,100	\$11,050		\$1,292.12
REAL	1344	l: \$270,611	\$78,480	l: \$231,900	\$67,250	Revised Tax	
TO	OTALS :	1 1 1 1 1 1 1 1 1 1 1 1 1 1 1 1 1 1 1	\$89,530	\$270,000	\$78,300		\$9,009.20

Whitney Sparks

June 27, 2022

Appraiser

Date

### PETITION FOR ABATEMENT OR REFUND OF TAXES

County: ADAMS				ed 5/31/2022 ASSESS	
Seation I. Datti			(nza V226320).	s or Commissioners' Date Stam	:P)
Section I: Petitioner, please cor	mplete Section I o	only.			
Date: May 30, Zo  Molth Dev Year	22				
	$\langle \cdot \rangle$	ο.	,		
Petitioner's Name:	Juy F	Sraze1	<u> </u>		
Petitioner's Mailing Address: 12	1903 Su	MM:+	Ridge	<u>RD</u>	
_ YarKer		o	80	0158	
City or Town		State	. –	Zip Code	
SCHEDULE OR PARCEL NUMBER		ADDRESS OR L	EGAL DESCRIP	TION OF PROPERTY	
<u> </u>	_ 460	8 Dayto	n_unit	<u>- 5</u>	
	<u> </u>	<del>-</del>			<del></del> -
Petitioner requests an abatement	or refund of the ap	propriate taxes a	nd states that th	te taxes assessed against	the
above property for the property tax the taxes have been levied errone clerical error, or overvaluation. At	Ously or illegativy w	_ are incorrect fo hether due to em	the following re	easons: (Briefly desoribe n, irregularity in levying,	why
Petitioner's estimate of value:  I declare, under penalty of perjury or statements, has been prepared	val. In the second dean	POO ( 208	on, together with	n any accompanying exhib	oits ie
true, correct, and complete.	Or examined by mi	s, and to ute best	OI IIIY KIIUWIGU	je, momaton, and belet	, 13
		Daytime Phone	Number 30	3, 898-2998	2
Petitioner's Signature		Email G	Broze	11 10 acl. Co.	m
Ву		Daytime Phone	Number (	)	<del></del>
Agent's Signature*		Email	7.11001		
*Letter of agency must be attached whe If the Dound of County Commissioners, put denies the petition for refund or eletement to the provisions of § 39-2-125, C.R.S., with	suant to § 39-10-114(1 of taxes in whole or in	), C.R.S., or the Prop part, the Petitloner ma	ay appeal to the Bo	ard of Assessment Appeals pur	LS., suant
Section II:	Assessor's Re (For Assesse	commendation's Use Only)	on		
	Assessed	Tev			1
Actual	Assessed	Iax			
Original		<del></del>			-
Corrected					
Abata/Refund					
Assessor recommends appro	val as nutifinad at	iove.			-
If the request for abatement is besed upon protest to such valuation has been filed and	the amunds of overvely	using no shatament	or refund of taxes s to the taxpayer, § 3	hall be made if an objection or 9-10-114(1)(a)(I)(D), C.R.S.	
Tax year: Protest? 🔲 No	Yes (if a protest				
Assessor recommends denial	for the following	reason(s):			
		,	Assessor a or D	eputy Assessor's Signature	

15-DPT-AR No. 920-65/15

Scanned with CamScanner

### FOR ASSESSORS AND COUNTY COMMISSIONERS USE ONLY (Section III $\underline{or}$ Section IV must be completed)

(Section III or Section IV must be completed)

Every petition for abatement or refund filed pursuant to § 39-10-114, C.R.S. shall be acted upon pursuant to the provisions of this section by the Board of County Commissioners or the Assessor, as appropriate, within six months of the date of filing such petition, § 39-1-113(1.7), C.R.S.

Section III:	Written Mutual Agi	reement of A		titioner					
The Commissioners of County authorize the Assessor by Resolution No. to review petitions for abatement or refund and to settle by written mutual agreement any such petition for abatement or refund in an amount of \$10,000 or less per tract, parcel, or lot of land or per schedule of personal property, in accordance with § 39-1-113(1.5), C.R.S.  The Assessor and Petitioner mutually agree to the values and tax abatement/refund of:									
	Tax Year	_	Tax Ye		_				
<u>Actual</u>	<u>Assessed</u>	<u>Tax</u>	<u>Actual</u>	Assessed	<u>Tax</u>				
Original									
Corrected									
Abate/Refund					·				
	es not include accrued interest, p e County Treasurer for full payme		associated with late and/o	r delinquent tax p	payments, if				
Petitioner's Signature		<del></del>	Date						
Assessor's or Deputy Asses	sor's Signature	<del></del> i	Date						
Section IV:		ne County C	ommissioners does not apply)						
WHEREAS the County	Commissioners of	(	County State of Color	rado at a dub	and lawfully				
called regular meeting h			ing there were prese		, ,				
with notice of such meet	ing and an opportunity to b	e present havir	g been given to the F	Petitioner and	the Assessor				
of said County and Asse	essor		(being p	resentnot	oresent) and				
Petitioner	Name	Name ( <b>being prese</b>	ntnot present), an	d WHEREAS	, the said				
NOW BE IT RESOLVED	have carefully considered to b, that the Board (agrees rovedapproved in part	does not agre	e) with the recommen	dation of the					
Year Assessed Val	lue Taxes Abate/Refund	Year	Assessed Value	Taxes	Abate/Refund				
		Chairpers	on of the Board of Coun	ty Commissione	ers' Signature				
l, in and for the aforement record of the proceeding	County Cl ioned county, do hereby ce ps of the Board of County C	rtify that the ab	sio Clerk of the Board ove and foregoing on	of County Co der is truly co	ommissioners pied from the				
	F, I have hereunto set my l	nand and affixe	d the seal of said Cou	unty					
this day o	f, Month	Year							
			County Clerk's or D	eputy County C	lerk's Signature				
Note: Abatements greater tha	an \$10,000 per schedule, per yea	r, must be submitte	d in duplicate to the Prop	erty Tax Adminis	trator for review.				
Section V:	Action of the P	roperty Tax							
The action of the Board Approved Approv	of County Commissioners,	relative to this	•	,					
	ature		Tax Administrator's Signa	turo	 Date				

### Ken Musso Assessor



Assessor's Office 4430 South Adams County Parkway 2nd Floor, Suite C2100 Brighton, CO 80601-8201 Phone 720-523-6038 Fax 720-523-6037 www.adcogov.org

	ASSESSOR LEVEL			
	STIPULATION (As to	Tax Year(s)2	2021-2022 Act	ual Value(s))
1.	The property subject to Schedule No. (S): R020		Parcel N0.(S)	0182334124033
2.	The subject property is o	classified as a Con	nmercial proper	y.
3.	The County Assessor of subject property for tax			actual value to the
	Land	\$38,10	00	
	Improvements	\$270,61		
	Total	\$308.71	17	
4.	The Adams County As following adjustment to 2021-2022			
	Land	\$38,10	00	
	Improvements	\$231,90		
	Total	\$270,00		
5.	By entering into this ago	reement, the Petitic	oner understands	that they are giving

DATED this: June 6, 2022

Petitioner's Representative

BRYON HORNATH

year(s) 2021-2022

up rights to further appeal of the value of this property for tax

Whitney Sparks

DN: cn=Whitney Sparks, o, ou,
email=wsparks@adcogov.org, c=US
Date: 2022.06.07 11:12:51-0600

Assessor Representative

Adams County Assessor's Office

### ADAMS COUNTY ASSESSOR'S RECOMMENDATION WORKSHEET BOARD OF COUNTY COMMISSIONERS (BOCC)

Account No: R0204621 Parcel No: 01823-34-1-24-033
Petition Year: 2021 Petition Filed Date: May 26, 2022

Owner Entity: Self-Directed LLC

Owner Address: 290 Fillmore Street Suite 1

Owner City: **Denver** State: **CO** 

Property Location: 2266 Dayton St. Unit B, Aurora, CO

	, =====================================								
TYPE OCC CODE			PETITIONER'S REQUE	STED VALUES		ASSESSOR'S ASSIG	NED VALUES	ODICINAL T	AV MAADDANT
ITFL	TYPE OCC CODE		Actual Value	al Value Assessed Value		Actual Value	Assessed Value	ORIGINAL TAX WARRAN	
REAL	1344	L:			L:	\$38,100	\$11,050	A. Ratio	29.00%
KEAL	1544	l:			l:	\$270,611	\$78,480	Mill Levy	115.060
T(	OTALS :		\$175,000	\$50,750		\$308,711	\$89,530	Original Tax	\$10,301

#### Petitioner's Statement:

Valuation exceeds market value.

### Assessor's Report

#### Situation:

This property was previously classified as a stand alone office building but it was split into four condos. The declaration for the condo units changed the property classification.

### Action:

I reviewed income and expense information for all four units in this complex. I also considered market leases and sales for similar properties in Aurora and was able to reconcile to a value of \$270,000.

### **Recommendation:**

Upon further review, a reduction in value appears warranted.

#### ASSESSOR'S RECOMMENDED ADJUSTMENT

TVDE	TVDE OCC CODE		ASSESSOR'S ASSIGNED VALUE		RECOMMENDED VALUE			REVISED TAX	WARRANT
TYPE	OCC CODE		Actual Value	Assessed Value		Actual Value	Assessed Value	Tax Refund	
DEAL	1244	L:	\$38,100	\$11,050	L:	\$38,100	\$11,050		\$1,292.12
REAL	1344	l:	\$270,611	\$78,480	l:	\$231,900	\$67,250	Revised Tax	
TC	OTALS :		\$308,711	\$89,530		\$270,000	\$78,300		\$9,009.20

Whitney Sparks June 7, 2022

Appraiser Date

A LOU SOUL LAX REFUND

### PETITION FOR ABATEMENT OR REFUND OF TAXES

County: ADAMS			Date Received		
			(Use Assessor's or Commis	sioners' Date Stamp)	EIVED
Section I: Petitioner, please c	omplete Section I	only.		I I II	La V La L
Date: MAY 25 2 Month Day Ye	202Z			MAY	2 6 2022
Petitioner's Name:BR	off non	RVATA		OFFIC	E OF THE
Petitioner's Mailing Address:	300			ADAMS COU	NTY ASSESSOR
					- HOULDOON
City or Town		State	Zip Code		
SCHEDULE OR PARCEL NUMBE		TY ADDRESS OR LEG 266 DA 2002A, CO	GAL DESCRIPTION OF P STON ST	Suite T	3
Petitioner requests an abatemer above property for the property the taxes have been levied error clerical error, or overvaluation.	ax year neously or illegally, n	are incorrect for t whether due to erron	he following reasons: (	Briefly describe wh	e e y
Petitioner's estimate of value: I declare, under penalty ef perjur or statements, has been prepare true, correct, and complete.	y in the second deg	ne, and to the best o	, together with any according to the first three first	ation, and belief, is	6 6
Petitioner's Signature		0	Number (363) 40		_
× 1000 0 100		Email 10Ky	onhorvathe	2 Me . COM	1
ByAgent's Signature*		Daytime Phone	Number ()		-
Agent's Orginature		Email			4
*Letter of agency must be attached w	hen petition is submitt	ed by an agent.			
If the Board of County Commissioners, p denies the petition for refund or abateme to the provisions of § 39-2-125, C.R.S.,	ent of taxes in whole or it	n part, the Petitioner may	appeal to the Board of Asse		
Section II:		Recommendation	1		
		sor's Use Only)			
Actual	x Year Assessed	Tax			11
		220			
Original	·				
Abate/Refund					
Assessor recommends app	roval as outlined	ahove			
If the request for abatement is based up protest to such valuation has been filed a	on the grounds of overv	aluation, no abatement or			
Tax year: Protest?	☐ Yes (If a protes	st was filed, please attac	h a copy of the NOD.)		
Assessor recommends den	ial for the followin	ng reason(s):			
		-	Assessor's or Deputy Asse	ssor's Signature	=

15-DPT-AR No. 920-66/15

### FOR ASSESSORS AND COUNTY COMMISSIONERS USE ONLY (Section III $\underline{or}$ Section IV must be completed)

(Section III or Section IV must be completed)

Every petition for abatement or refund filed pursuant to § 39-10-114, C.R.S. shall be acted upon pursuant to the provisions of this section by the Board of County Commissioners or the Assessor, as appropriate, within six months of the date of filing such petition, § 39-1-113(1.7), C.R.S.

Section III:		reement of As	ssessor and Petition	ner							
abatement or refund in a property, in accordance	The Commissioners ofCounty authorize the Assessor by Resolution No. to review petitions for abatement or refund and to settle by written mutual agreement any such petition for abatement or refund in an amount of \$10,000 or less per tract, parcel, or lot of land or per schedule of personal property, in accordance with § 39-1-113(1.5), C.R.S.  The Assessor and Petitioner mutually agree to the values and tax abatement/refund of:										
	Tax Year	_	Tax Year								
<u>Actua</u>	Assessed	<u>Tax</u>	Actual Assess	<u>eed</u> <u>Tax</u>							
Original											
Corrected											
Abate/Refund											
	bes not include accrued interest, p le County Treasurer for full payme		sociated with late and/or delinq	uent tax payments, if							
Petitioner's Signature		Da	te								
Assessor's or Deputy Asses	ssor's Signature	Da	te	_							
Section IV:	Decision of th (Must be compl	ne County Co eted if Section III do									
WHEDEAS the County	Commissioners of	Co	unty State of Colorado	at a duly and lawfully							
called regular meeting h			g there were present the	, , , , , , , , , , , , , , , , , , ,							
with notice of such mee	ting and an opportunity to b	e present having	been given to the Petition	ner and the Assessor							
of said County and Asse	essor		(being preser	ntnot present) and							
Petitioner		Name ( <b>being presen</b>	<i>tnot present</i> ), and WH	EREAS, the said							
NOW BE IT RESOLVED	Name have carefully considered to the considered to the Do, that the Board (agrees provedapproved in part	does not agree)	with the recommendation	n of the Assessor							
Year Assessed Va	Taxes Abate/Refund	Year	Assessed Value	Taxes Abate/Refund							
		Chairpersor	of the Board of County Com	missioners' Signature							
I,in and for the aforement record of the proceeding	County Cl tioned county, do hereby ce gs of the Board of County C	ertify that the above	o Clerk of the Board of Co ve and foregoing order is	ounty Commissioners truly copied from the							
	<b>F</b> , I have hereunto set my l	hand and affixed	the seal of said County								
this day o	of, Month	Year									
			County Clerk's or Deputy	County Clerk's Signature							
Note: Abatements greater tha	an \$10,000 per schedule, per yea	r, must be submitted	in duplicate to the Property Tax	Administrator for review.							
Section V:	Action of the P	Property Tax A									
The action of the Board Approved Approv	of County Commissioners,	relative to this al	•	,							

### Ken Musso Assessor



Assessor's Office 4430 South Adams County Parkway 2nd Floor, Suite C2100 Brighton, CO 80601-8201 Phone 720-523-6038 Fax 720-523-6037 www.adcogov.org

	ASSESSOR LEVEL	
	STIPULATION (As to Tax Year(s)	<b>2021-2022</b> Actual Value(s))
1.	The property subject to this Stipulation is Schedule No. (S): R0204620	s: Parcel N0.(S) 0182334124032
2.	The subject property is classified as a <u>Co</u>	ommercial property.
3.	The County Assessor originally assigned subject property for tax year(s) 2021	_
	Land \$38, Improvements \$270, Total \$308,	617
4.	The Adams County Assessor has revie following adjustment to the valuation for 2021-2022:	e e
	Land \$38, Improvements \$231, Total \$270,	900
5.	By entering into this agreement, the Peti up rights to further appeal of the year(s) 2021-2022.	
DATED this:	June 6, 2022	
71	Whitney Sparks	Digitally signed by Whitney Sparks DN: cn=Whitney Sparks, o, ou, email=wsparks@adcogov.org, c=US Date: 2022.07.06 14:28:20 -06'00'

Petitioner's Representative

Assessor Representative

Adams County Assessor's Office

### ADAMS COUNTY ASSESSOR'S RECOMMENDATION WORKSHEET BOARD OF COUNTY COMMISSIONERS (BOCC)

Account No : **R0204620** Parcel No : **01823-34-1-24-032** Petition Year : **2021** Petition Filed Date : **May 31, 2022** 

Owner Entity: 2266 Dayton Investment LLC
Owner Address: 12903 Summit Ridge Road

Owner City: Parker State: CO

Property Location: 2268 Dayton St. Unit A, Aurora, CO

TYPE OCC CODE		PETITIONER'S REQUESTED VALUE			ASSESSOR'S ASSIGNED VALUES			ORIGINAL TAX WARRANT	
TIPE OCC CODE		Actual Value	Assessed Value		Actual Value	Assessed Value	ONIGINALI	AX WANNAINI	
REAL	1344	L:			L:	\$38,100	\$11,050	A. Ratio	29.00%
KEAL	1544	l:			l:	\$270,611	\$78,480	Mill Levy	115.060
T(	OTALS :		\$175,000	\$50,750		\$308,711	\$89,530	Original Tax	\$10,301

### Petitioner's Statement :

Valuation exceeds market value.

### Assessor's Report

### Situation :

This property was previously classified as a stand alone office building but it was split into four condos. The declaration for the condo units changed the property classification.

### Action:

I reviewed income and expense information for all four units in this complex. I also considered market leases and sales for similar properties in Aurora and was able to reconcile to a value of \$270,000.

### **Recommendation:**

Upon further review, a reduction in value appears warranted.

ASSESSOR'S RECOMMENDED ADJUSTMENT									
TVDE	066 6005	ASSESSOR'S ASSIGNED VALUE Actual Value Assessed Va		NED VALUE	RECOMMENDED VALUE			REVISED TAX WARRANT	
TYPE	OCC CODE			Assessed Value	Actual Value		Assessed Value	Tax Refund	
REAL	1344	L:	\$38,100	\$11,050	L:	\$38,100	\$11,050		\$1,292.12
KEAL	1544	l:	\$270,611	\$78,480	I:	\$231,900	\$67,250	Revised Tax	
TO	OTALS :		\$308,711	\$89,530		\$270,000	\$78,300		\$9,009.20

Whitney Sparks July 7, 2022

Appraiser

### PETITION FOR ABATEMENT OR REFUND OF TAXES

Section I: Potitioner stance		Date Received 5/31/2022 ASSESSOR C (Use Assessor's or Commissioners' Date Stamp)
Section I: Petitioner, please comple	ete Section I only.	
Data: May 30, 2022	2.	
Month Day Year		
	1 2000	1/
Petitioner's Name:	Diga	1.6.20
Petitioner's Mailing Address:	12903 Sum	mit Kinge M
Yarker	Co	80/38
City or Town	State	Zip Code
SCHEDULE OR PARCEL NUMBER(S)		RESS OR LEGAL DESCRIPTION OF PROPERTY
0182334124032	2268	Dayton Unit A
above property for the property tax ye	ear 2021 are in sly or illegally, whether	te taxes and states that the taxes assessed against the accorrect for the following reasons: (Briefly describe why due to erroneous valuation, irregularity in levying, ecessary.)
Petitioner's estimate of value:	\$ 208,000	2 ( <b>363(</b> )
I declare, under penalty of perjury in to or statements, has been prepared or true, correct, and complete	examined by me, and	at this petition, together with any accompanying exhibits to the best of my knowledge, information, and belief, is writing Phone Number 303) 898-2998
Petitioner's Signature	Day	time Phone Number
Peddoner's Signature	Em	ail GH.Brazelle aol. com
By	Day	ytime Phone Number ()
Agent's Signature*	Em	
Company of the Compan		
		S., or the Property Tax Administrator, pursuant to 9 39-2-116, C.R.S.,
If the Board of County Commissioners, pursua		
If the Board of County Commissioners, pursus denies the petition for refund or abatement of to the provisions of § 39-2-125, C.R.S., within	thirty days of the entry of a	ny such decision, § 39-10-114.5(1), C.R.S.
If the Board of County Commissioners, pursua denies the petition for refund or abatement of to the provisions of § 39-2-125, C.R.S., within Section II:	thirdy days of the entry of an Assessor's Recom (For Assessor's Us	ny such decision, § 39-10-114.5(1), C.R.S.
If the Board of County Commissioners, pursual denies the petition for refund or abatement of to the provisions of § 39-2-125, C.R.S., within Section II:	thirdy days of the entry of an unitary days of the entry days	ny such decision, § 39-10-114.5(1), C.R.S.
If the Board of County Commissioners, pursua denies the petition for refund or abatement of to the provisions of § 39-2-125, C.R.S., within Section II:	thirdy days of the entry of an Assessor's Recom (For Assessor's Us	ny such decision, § 39-10-114.5(1), C.R.S.
If the Board of County Commissioners, pursua denies the petition for refund or abatement of to the provisions of § 39-2-125, C.R.S., within Section II:	thirdy days of the entry of an unitary days of the entry days	ny such decision, § 39-10-114.5(1), C.R.S.
If the Board of County Commissioners, pursua denies the petition for refund or abatement of to the provisions of § 39-2-125, C.R.S., within Section II:  Tax Yea  Actual  Original	thirdy days of the entry of an unitary days of the entry days	ny such decision, § 39-10-114.5(1), C.R.S.
If the Board of County Commissioners, pursual denies the petition for refund or abatement of to the provisions of § 39-2-125, C.R.S., within Section II:  Tax Yea Actual  Original  Corrected	thirdy days of the entry of an unitary days of the entry days	ny such decision, § 39-10-114.5(1), C.R.S.
If the Board of County Commissioners, pursua denies the petition for refund or abatement of to the provisions of § 39-2-125, C.R.S., within Section II:  Tax Yea  Actual  Original  Corrected  Abate/Refund	thirty days of the entry of an ithirty days of the entry of an	ny such decision, § 39-10-114.5(1), C.R.S.  nmendation se Only)
If the Board of County Commissioners, pursuadenies the petition for refund or abatement of to the provisions of § 39-2-125, C.R.S., within Section II:  A Tax Yea Actual A  Original Abate/Refund  Absessor recommends approve	al as outlined above.	ny such decision, § 39-10-114.5(1), C.R.S.  nmendation se Only)
If the Board of County Commissioners, pursuadenies the petition for refund or abatement of to the provisions of § 39-2-125, C.R.S., within Section II:  Tax Yea Actual  Original  Corrected  Abate/Refund  Assessor recommends approve if the request for abatement is based upon the protest to such valuation has been filed and a	al as outlined above.  a grounds of overvaluation, a Notice of Determination has	ny such decision, § 39-10-114.5(1), C.R.S.  Immendation  Be Only)  In on abatement or refund of taxes shall be made if an objection or as been mailed to the taxpayer, § 39-10-114(1)(a)(I)(D), C.R.S.
to the provisions of § 39-2-125, C.R.S., within  Section II:  Tax Yea  Actual  Original  Corrected  Abate/Refund  Assessor recommends approva	al as outlined above.  a grounds of overvaluation, a Notice of Determination has	ny such decision, § 39-10-114.5(1), C.R.S.  Immendation  se Only)
If the Board of County Commissioners, pursua denies the petition for refund or abatement of to the provisions of § 39-2-125, C.R.S., within Section II:  Tax Yea Actual  Original  Corrected  Abate/Refund  Assessor recommends approve if the request for abatement is based upon the protest to such valuation has been filed and a	al as outlined above.  a grounds of overvaluation, a Notice of Determination has	no abatement or refund of taxes shall be made if an objection or as been mailed to the taxpayer, § 39-10-114(1)(a)(I)(D), C.R.S.
If the Board of County Commissioners, pursuadenies the petition for refund or abatement of to the provisions of § 39-2-125, C.R.S., within Section II:  Tax Yea  Actual  Original  Corrected  Abate/Refund  Assessor recommends approve If the request for abatement is based upon the protest to such valuation has been filed and a	al as outlined above.  a grounds of overvaluation, a Notice of Determination has	no abatement or refund of taxes shall be made if an objection or as been mailed to the taxpayer, § 39-10-114(1)(a)(I)(D), C.R.S.

15-DPT-AR No. 920-66/15

### FOR ASSESSORS AND COUNTY COMMISSIONERS USE ONLY (Section III $\underline{or}$ Section IV must be completed)

(Section III or Section IV must be completed)

Every petition for abatement or refund filed pursuant to § 39-10-114, C.R.S. shall be acted upon pursuant to the provisions of this section by the Board of County Commissioners or the Assessor, as appropriate, within six months of the date of filing such petition, § 39-1-113(1.7), C.R.S.

Section III:		reement of As	ssessor and Petition	ner							
abatement or refund in a property, in accordance	The Commissioners ofCounty authorize the Assessor by Resolution No. to review petitions for abatement or refund and to settle by written mutual agreement any such petition for abatement or refund in an amount of \$10,000 or less per tract, parcel, or lot of land or per schedule of personal property, in accordance with § 39-1-113(1.5), C.R.S.  The Assessor and Petitioner mutually agree to the values and tax abatement/refund of:										
	Tax Year	_	Tax Year								
<u>Actua</u>	Assessed	<u>Tax</u>	Actual Assess	<u>eed</u> <u>Tax</u>							
Original											
Corrected											
Abate/Refund											
	bes not include accrued interest, p le County Treasurer for full payme		sociated with late and/or delinq	uent tax payments, if							
Petitioner's Signature		Da	te								
Assessor's or Deputy Asses	ssor's Signature	Da	te	_							
Section IV:	Decision of th (Must be compl	ne County Co eted if Section III do									
WHEDEAS the County	Commissioners of	Co	unty State of Colorado	at a duly and lawfully							
called regular meeting h			g there were present the	, , , , , , , , , , , , , , , , , , ,							
with notice of such mee	ting and an opportunity to b	e present having	been given to the Petition	ner and the Assessor							
of said County and Asse	essor		(being preser	ntnot present) and							
Petitioner		Name ( <b>being presen</b>	<i>tnot present</i> ), and WH	EREAS, the said							
NOW BE IT RESOLVED	Name have carefully considered to the considered to the Do, that the Board (agrees provedapproved in part	does not agree)	with the recommendation	n of the Assessor							
Year Assessed Va	Taxes Abate/Refund	Year	Assessed Value	Taxes Abate/Refund							
		Chairpersor	of the Board of County Com	missioners' Signature							
I,in and for the aforement record of the proceeding	County Cl tioned county, do hereby ce gs of the Board of County C	ertify that the above	o Clerk of the Board of Co ve and foregoing order is	ounty Commissioners truly copied from the							
	<b>F</b> , I have hereunto set my l	hand and affixed	the seal of said County								
this day o	of, Month	Year									
			County Clerk's or Deputy	County Clerk's Signature							
Note: Abatements greater tha	an \$10,000 per schedule, per yea	r, must be submitted	in duplicate to the Property Tax	Administrator for review.							
Section V:	Action of the P	Property Tax A									
The action of the Board Approved Approv	of County Commissioners,	relative to this al	•	,							

### Ken Musso Assessor



# Assessor's Office 4430 South Adams County Parkway 2nd Floor, Suite C2100 Brighton, CO 80601-8201 Phone 720-523-6038 Fax 720-523-6037 www.adcogov.org

	ASSESSOR LEVEL
	STIPULATION (As to Tax Year(s) 2021-2022 Actual Value(s))
1.	The property subject to this Stipulation is: Schedule No. (S): R0204622 Parcel No.(S) 018233412403
2.	The subject property is classified as a <u>Commercial</u> property.
3.	The County Assessor originally assigned the following actual value to the subject property for tax year(s):
	Land \$38,100 Improvements \$270,617 Total \$308,717
4.	The Adams County Assessor has reviewed this file and agrees to make the following adjustment to the valuation for the subject property for tax year(s:
	Land \$38,100 Improvements \$231,900 Total \$270,000
5.	By entering into this agreement, the Petitioner understands that they are givin up rights to further appeal of the value of this property for ta year(s) 2021-2022.
DATED this	s: June 6, 2022
Patrick G	uinness Watter Parke
Petitioner's	Representative Assessor Representative

Adams County Assessor's Office

### ADAMS COUNTY ASSESSOR'S RECOMMENDATION WORKSHEET BOARD OF COUNTY COMMISSIONERS (BOCC)

Account No : **R0204622** Parcel No : **01823-34-1-24-034** Petition Year : **2021** Petition Filed Date : **May 26, 2022** 

Owner Entity: 2266 Dayton LLC Owner Address: 8729 E 23rd Ave

Owner City: **Denver** State: **CO** 

Property Location: 2266 Dayton St. Unit A, Aurora, CO

TYPE OCC CODE		PETITIONER'S REQUESTED VALUES				ASSESSOR'S ASSIG	ORIGINAL TAX WARRANT		
			Actual Value Assesse			Actual Value	Assessed Value	ORIGINAL TAX WARRANT	
DEAL	1244	L:			L:	\$38,100	\$11,050	A. Ratio	29.00%
REAL	1344	l:			l:	\$270,611	\$78,480	Mill Levy	115.060
T(	OTALS :		\$175,000	\$50,750		\$308,711	\$89,530	Original Tax	\$10,301

### Petitioner's Statement :

Valuation exceeds market value.

### Assessor's Report

### Situation :

This property was previously classified as a stand alone office building but it was split into four condos. The declaration for the condo units changed the property classification.

### Action:

I reviewed income and expense information for all four units in this complex. I also considered market leases and sales for similar properties in Aurora and was able to reconcile to a value of \$270,000.

### **Recommendation:**

Upon further review, a reduction in value appears warranted.

ASSESSOR'S RECOMMENDED ADJUSTMENT									
TVDE	066 6005	ASSESSOR'S ASSIGNED VALUE Actual Value Assessed Va		NED VALUE	RECOMMENDED VALUE			REVISED TAX WARRANT	
TYPE	OCC CODE			Assessed Value	Actual Value		Assessed Value	Tax Refund	
REAL	1344	L:	\$38,100	\$11,050	L:	\$38,100	\$11,050		\$1,292.12
KEAL	1544	l:	\$270,611	\$78,480	I:	\$231,900	\$67,250	Revised Tax	
TO	OTALS :		\$308,711	\$89,530		\$270,000	\$78,300		\$9,009.20

Whitney Sparks June 7, 2022

Appraiser

PETITION FOR ABATEMENT OR REFUND OF TAXES

Date Received

County:				Date Receive	d		
and the same				(Use Assessors	or Commissioners D	ale Starpe ECEIV	ED
Section I: Petiti	ioner, please	complete Sectio	n I only.				
Date: 9	Day Y	7027				MAY 26 2	022
Petitioner's Name	e: Rt	rick Go	nipness		A	OFFICE OF T DAMS COUNTY A	HE
Petitioner's Mailir	ng Address: _	8729	E. 230			- TIMO O O DIALL W	33E35(
	Denu	er	CO	-	0238		
	City or Town		State		Zip Code		
ZO46	ZZ	ER(S) PROP	266 Day to		Surte	A Aurora	,Co
above property for the taxes have be	or the property een levied erro	tax year oneously or illegal	e appropriate taxes ar are incorrect fo y, whether due to erro sheets if necessary.)	r the following re oneous valuation	easons: (Briefly d	escribe why	
Petitioner's esti			75,000 (70) Value Yea			ing owhibite	
or statements, ha true, correct, and Petitioner's	as been prepar complete.	ged or examined b	Daytime Phon	of my knowledge e Number (72	ge, information, a	nd belief, is	
Ву			Daytime Phone	e Number (	1		
Agent's Sig	gnature <sup>-</sup>		Email				
*Letter of agency mu	ust be attached	when petition is sub	mitted by an agent.				
denies the petition for	refund or abaten	nent of taxes in whole	114(1), C.R.S., or the Prop or in part, the Petitioner m he entry of any such decis	ay appeal to the Bo	ard of Assessment A		
Section II:			s Recommendati sessor's Use Only)	on			
	- No. 19	Tax Year					
	Actual	Assessed	Tax				
Original							
Corrected							
Abate/Refund						N.	
Assessor rec	commends ap	proval as outline	ed above.				
			vervaluation, no abatement ermination has been mailed				
Tax year:	Protest? No	Yes (If a pr	otest was filed, please at	tach a copy of the	NOD.)		
Assessor rec	ommends de	nial for the follo	wing reason(s):				
					anuly Assassaria Si		

# FOR ASSESSORS AND COUNTY COMMISSIONERS USE ONLY (Section III $\underline{or}$ Section IV must be completed)

Every petition for abatement or refund filed pursuant to § 39-10-114, C.R.S. shall be acted upon pursuant to the provisions of this section by the Board of County Commissioners or the Assessor, as appropriate, within six months of the date of filing such petition, § 39-1-113(1.7), C.R.S.

Section III:	Written Mutual Ag	reement of		etitioner				
abatement or refund in property, in accordance	County authorize the Assessor by Resolution No							
The Assessor and Pe	fulloner mutually agree to	tile values all	a tax abatement/rei	una or.				
	Tax Year			ear				
<u>Actı</u>	<u>Assessed</u>	<u>Tax</u>	<u>Actual</u>	Assessed	<u>Tax</u>			
Original								
Corrected								
Abate/Refund								
	does not include accrued interest, p the County Treasurer for full payme		associated with late and/	or delinquent tax pa	ayments, if			
Petitioner's Signature			Date					
Assessor's or Deputy Ass	essor's Signature		Date					
					1			
Section IV:		ne County C leted if Section III	commissioners					
WUEDEAG # 0 4	•							
	y Commissioners of		•		· · ·			
with notice of such me	eting and an opportunity to b	pe present havi	ng been given to the	Petitioner and t	he Assessor			
of said County and Ass	sessor	Name	(being	presentnot p	resent) and			
Petitioner	Name		<b>entnot present)</b> , a	nd WHEREAS,	the said			
NOW BE IT RESOLVE	s have carefully considered ED, that the Board <i>(agrees</i> provedapproved in part-	does not agre	e) with the recomme	ndation of the A				
Year Assessed \	/alue Taxes Abate/Refund	Year	Assessed Value	Taxes A	bate/Refund			
		Chairpers	son of the Board of Cou	nty Commissione	rs' Signature			
I,in and for the aforeme record of the proceeding	County C ntioned county, do hereby co ngs of the Board of County C	lerk and Ex-offi ertify that the al	cio Clerk of the Boar	d of County Co	mmissioners			
IN WITNESS WHERE	<b>OF,</b> I have hereunto set my	hand and affixe	ed the seal of said Co	ounty				
this day		· · ·						
	Month	Year	County Clerk's or	Deputy County Cl	erk's Signature			
Note: Abatements greater t	han \$10,000 per schedule, per yea	ır, must be submitt	ed in duplicate to the Pro	perty Tax Administr	ator for review.			
Section V:		Property Tax tements greater t	Administrator					
The action of the Boar	d of County Commissioners	, relative to this	• •	•				
Secretary's Sig	gnature	Property	/ Tax Administrator's Sigr		Date			

Ken Musso Assessor



Assessor's Office
4430 South Adams County Parkway
2nd Floor, Suite C2100
Brighton, CO 80601-8201
Phone 720-523-6038
Fax 720-523-6037
www.adcogov.org

	BOARD OF COUNTY	COMMISSIONE	RS
	STIPULATION (As to	Tax Year(s)	2020 Actual Value(s))
1.	The property subject to the Schedule No. (S): R000		Parcel N0.(S) 01569-08-1-01-021
2.	The subject property is c	lassified as a Resid	ential property.
3.	The County Assessor of subject property for tax y	· · · · · · · · · · · · · · · · · · ·	he following actual value to the
	Land Improvements Total	\$785,760 \$19,370,094 \$20,155,854	
4.	•		I this file and agrees to make the he subject property for tax year(s)
	Land Improvements Total	\$785.760 \$17,214,240 \$18,000,000	)
5.	•	appeal of the v	er understands that they are giving value of this property for tax
DATED this:	6/16/22		
-,,d-, S		Rita Anderson	Projekty sign eddy Pera Estandon (Pri sign) to Arbert sign of Arba i 1 Gorgo (Sakraka, Gust Arbert son Ome sign et al. (1) The Comment of Arbert Son Son (1) The Comment of Arbert Son (1) The Only 1922 Oct (1) The Comment of Arbert
Petitioner's, Representative Brian Walgare		Assessor Repre Adams County	sentative Assessor's Office

# ASSESSOR'S RECOMMENDATION BOARD OF COUNTY COMMISSIONERS

Owner Entity: Inglenook Senior Ventures LP Owner Address: 10 Crow Canyon Court Suite 101

Owner City: San Ramon State: CA

Property Location: 2195 Egbert St, Brighton, CO

TYPE	OCC PETITIONER'S REQUESTED VALUES			ASSESSOR'S ASSIG	ORIGINAL TAX WARRANT				
TIPE	CODE		Actual Value	Assessed Value		Actual Value	Assessed Value	ORIGINAL IA	AX WARRAIN I
REAL	312/330	L: I:			L: 1:	\$785,760 \$19,370,094	\$56,180 \$1,384,960		7.15% 99.913
TC	TALS:		\$13,535,763	\$967,810		\$20,155,854	\$1,441,140	Original Tax	\$143,989

### Petitioner's Statement:

We requested an abatement for 2020 and 2021 because of an overvaluation. Additionally COVID-19 has put a significant hardship on our financial situation. I have attached 3 comparable sales. The average per unit price is \$120,051 with 113 units.

### Assessor's Report

Situation:

### Action:

Review petitioner comparable sales and pull all available comparable sales. Analyze for impact of COVID-19 on sale prices. Request and review financials.

### Recommendation:

Upon further review, a reduction in value appears warranted.

### ASSESSOR'S RECOMMENDED ADJUSTMENT

TYPE	occ	ii -	ASSESSOR'S ASSIG	NED VALUE		RECOMMENDED VALUE		REVISED TAX WARRANT
TIPE	CODE		Actual Value	Assessed Value		Actual Value	Assessed Value	Tax Refund
DEAL	-	L: 3	\$785,760	\$56,180	L:	\$785,760	\$56,180	\$15,400.59
REAL		1:	\$19,370,094	\$1,384,960	1:	\$17,214,240	\$1,230,820	Revised Tax
/TQ	TALS:		\$20,155,854	\$1,441,140		\$18,000,000	\$1,287,000	\$128,588.03

June 15, 2022

Appraiser

Date

# PETITION FOR ABATEMENT OR REFUND OF TAXES

County: Adams		Date F	Received 2/23	/2022	
•		(Use As	sessor's or Commission	ners' Date Stamp)	
Section I: Petitioner, please comple	ete Section I only.				
Date: 2/22/2022 Month Day Year	-				
Month Day Year Petitioner's Name: Inglenook Senior	Ventures LP by Brian	n Walgenbach (Par	tner)		
Petitioner's Mailing Address: 10 Cro	w Canyon Ct Suite	101			
San Ramon	CA		84583		
City or Town	Stat	е	Zip Code		
SCHEDULE OR PARCEL NUMBER(S) Parcel A Lot 2 Brighton Center		ADDRESS OR LEGA st Egbert St	L DESCRIPTION OF	PROPERTY	
Parcel B Lot 3 Block 1 ISV subdivision  Parcel C Lot 1 Block 1 ISV subdivision		, CO 80601			
Parcel C Lot 1 Block 1 ISV subdivision	_R00053	330			
Petitioner requests an abatement or re above property for property tax year(s describe why the taxes have been lev levying, clerical error or overvaluation.	) 1 2020 and 2021 ied erroneously or illed	are incorrect f	hat the taxes asse or the following re- erroneous valuation	ssed against the asons: (Briefly on, irregularity in	
We requested an abatement for 2020 and significant hardship on our financial situa \$120,051 with 113 units.					
Petitioner's estimate of value:	\$ 13,565,763 Value	(2020 ) and \$	13,565,763	(2021	
, called a comment of value.	Value	Year	Value	Year	
I declare, under penalty of perjury in the second degree, that this petition, together with any accompanying exhibits or statements has been prepared or examined by me, and to the best of my knowledge, information and belief, is true, correct, and complete.					
Du Was Figure		ytime Phone Number			
Brian E Petitioner's Signature	Em	ail_brian@crmsc	ommunities.co	om	
ByAgent's Signature*	Da	ytime Phone Numbe	er <u>( ,</u> ) ,	v	
Printed Name:	En	nail			
*Letter of agency must be attached when per			,		
If the Board of County Commissioners, pursuan denies the petition for refund or abatement of ta to the provisions of § 39-2-125, C.R.S., within the	t to § 39-10-114(1), C.R.S., xes in whole or in part, the F	or the Property Tax Admi Petitioner may appeal to t	he Board of Assessme		
Section II:	Assessor's Reco		***************************************		
Tax Year 2	2020	Та	x Year 2021	1	
Actual Asse	ssed <u>Tax</u>	Actual	Assessed	T <u>ax</u>	
Original				. ——. 1	
Corrected					
Abate/Refund Please see attache	ed Assessor's Re	commendation	Worksheet.		
Assessor recommends approval	as outlined above.			,	
If the request for abatement is based upon the g protest to such valuation has been filed and a N					
Tax year: 2020 Protest?  ☑ No	☐Yes (if a p	rotest was filed, please	attach a copy of the l	NOD.)	
Tax year: 2021 Protest?  ☑No	∐Yes (if a p	rotest was filed, please	attach a copy of the I	NOD.)	
Assessor recommends denial fo	r the following reaso	n(s):			
		1/-	711	107/0000	
		Asses	ssor's or Deputy Asse	5/27/2022 ssor's Signature	
15-DPT-AR No. 920-66/16		A356:	o or Deputy Masse	223, 2 Signature	

# FOR ASSESSORS AND COUNTY COMMISSIONERS USE ONLY (Section III or Section IV must be completed)

Every petition for abatement or refund filed pursuant to § 39-10-114, C.R.S. shall be acted upon pursuant to the provisions of this section by the Board of County Commissioners or the Assessor, as appropriate, within six months of the date of filing such petition, § 39-1-113(1.7), C.R.S.

Section III:	Written Mutual Ag	reement of abatements up t		d Petitioner	
The Commissioners of to review petitions for abatement or refund in a property, in accordance w	n amount of \$10,000 or le	settle by writte	n mutual agreem	sor by Resolution ent any such petit id or per schedule	ion for
The Assessor and Petit	ioner mutually agree to	the values an	d tax abatemen	t/refund of:	
	Tax Year		т	ax Year	
<u>Actual</u>	Assessed	<u>Tax</u>	<u>Actual</u>	<u>Assessed</u>	<u>Tax</u>
Original				•	
Corrected				HZ	=
Abate/Refund					
Note: The total tax amount does applicable. Please contact the			associated with late	and/or delinquent tax (	payments, if
Petitioner's Signature			Date		<del></del>
Assessor's or Deputy Assess	or's Signature		Date		
Section IV:	Decision of the	ne County (	Commissione does not apply)	rs	
WHEREAS, the County (				F.Calarada ata di	beand lawfulle
called regular meeting he					
with notice of such meetil	ng and an opportunity to b	pe present hav	ing been given to	the Petitioner an	d the Assessor
of said County and Asses	ssor		(b	eing presentno	present) and
Petitioner				nt), and WHEREA	S the said
	Name		-		
County Commissioners h NOW BE IT RESOLVED and the petition be (appro	, that the Board <i>(agrees</i>	does not agr	ee) with the reco	mmendation of the	· ·
Year Assessed Valu	e Taxes Abate/Refund	Year		Value Taure	Abate/Refund
rear Assessed Valu	e raxes Abate/Neturiu	rear	Assessed V	alue raxes	Abate/Relund
		Chairper	son of the Board of	County Commission	ers' Signature
I,	ned county, do hereby co	ertify that the a	bove and foregoi	Board of County ( ing order is truly o	Commissioners opied from the
IN WITNESS WHEREOF	•	hand and affix	ed the seal of sa	id County	
this day of	Month	Year			
	Monut	1001	County Clerk	's or Deputy County (	Zierk's Signature
Note: Abatements greater than	\$10,000 per schedule, per year	r, must be submitt	ed in duplicate to the	Property Tax Adminis	rator for review.
Section V:	Action of the P	Property Tax		or	
The action of the Board o				ion is bereiv	
The action of the Board o	•		•	tion, is nereby llowing reason(s):	
Secretary's Signal	ure	Property	/ Tax Administrator's	Signature	Date

Ken Musso Assessor



Assessor's Office 4430 South Adams County Parkway 2nd Floor, Suite C2100 Brighton, CO 80601-8201 Phone 720-523-6038 Fax 720-523-6037 www.adcogov.org

	BOARD OF COUNTY CO	OMMISSIONEI	RS	
	STIPULATION (As to Tax	x Year(s)	2021 Acti	tal Value(s))
1.	The property subject to this Schedule No. (S): R000533	•	Parcel NO.(S)	01569-08-1-01-021
2.	The subject property is class	sified as a Resid	ential propert	y
3.	The County Assessor original subject property for tax year			ctual value to the
	Land Improvements Total	\$785,760 \$23,659,653 \$24,445,413	3	
4.	The Adams County Assess following adjustment to the:			<del>-</del>
	Land Improvements Total	\$785,760 \$17,214,240 \$18,000,000	)	
5.	By entering into this agreen up rights to further ap year(s) 2021			
DATED this:	6/16/22			
-5.	THE THE	Rita Anderson	Cognoly pagnishby RV's Anterson DN Intelliga Asterson, chandland Centry Obtundo, our Assessor Omos Universidades (§ Sectiops) etg. c Universidades (§ Sectiops) etg. c Universidades (§ Sectiops) etg. c	nys.
Petitioner's Re	• / . /	Assessor Repre		
Brian E. K	la George l	Adams County	Assessor's Offi	ce

# ASSESSOR'S RECOMMENDATION BOARD OF COUNTY COMMISSIONERS

Account No: R0005330 Parcel No: 01569-08-1-01-021
Petition Year: 2021 Date Filed: February 22, 2022

Owner Entity: Inglenook Senior Ventures LP Owner Address: 10 Crow Canyon Court Suite 101

Owner City: San Ramon State: CA

Property Location: 2195 Egbert St, Brighton, CO

TYPE	OCC	CC PETITIONER'S REQUESTED VALUES			ASSESSOR'S ASSIG	ORIGINAL TAX WARRANT		
TTPE	CODE	Actual Value	Assessed Value		Actual Value	Assessed Value	ORIGINAL IA	AX WARRAINT
REAL	312/330	L: L:	1 1 1 1 1 1 1 1 1 1 1 1 1 1 1 1 1 1 1	L: I:	\$785,760 \$23,659,653	\$56,180 \$1,691,670	N 31 6870 75 C	7.15% 101.473
TC	TALS:	\$13,535,763	\$967,810		\$24,445,413	\$1,747,850	Original Tax	\$177,360

### Petitioner's Statement:

We requested an abatement for 2020 and 2021 because of an overvaluation. Additionally COVID-19 has put a significant hardship on our financial situation. I have attached 3 comparable sales. The average per unit price is \$120,051 with 113 units.

# Assessor's Report

Situation:

### Action:

Confirm subject inventory is correct. Inspect and photograph property. Review petitioner comparable sales and pull all available comparable sales. Analyze sales for impact of COVID-19 on sale prices. Request and review financials.

### Recommendation:

Upon further review, a reduction in value appears warranted.

### ASSESSOR'S RECOMMENDED ADJUSTMENT

TYDE	occ		ASSESSOR'S ASSIG	NED VALUE	JE RECOMMENDED VALUE		REVISED TAX WARRANT	
TYPE	CODE		Actual Value	Assessed Value		Actual Value	Assessed Value	Tax Refund
DEAL		L:	\$785,760	\$56,180	L:	\$785,760	\$56,180	\$46,763.83
REAL		1:	\$23,659,653	\$1,691,670	1:	\$17,214,240	\$1,230,820	Revised Tax
TO	TALS:	100	\$24,445,413	\$1,747,850		\$18,000,000	\$1,287,000	\$130,595.75

June 15, 2022

Date

ser

# PETITION FOR ABATEMENT OR REFUND OF TAXES

County: Adams		Date F	Received 2/23	/2022	
•		(Use As	sessor's or Commission	ners' Date Stamp)	
Section I: Petitioner, please comple	ete Section I only.				
Date: 2/22/2022 Month Day Year	-				
Month Day Year Petitioner's Name: Inglenook Senior	Ventures LP by Brian	n Walgenbach (Par	tner)		
Petitioner's Mailing Address: 10 Cro	w Canyon Ct Suite	101			
San Ramon	CA		84583		
City or Town	Stat	е	Zip Code		
SCHEDULE OR PARCEL NUMBER(S) Parcel A Lot 2 Brighton Center		ADDRESS OR LEGA st Egbert St	L DESCRIPTION OF	PROPERTY	
Parcel B Lot 3 Block 1 ISV subdivision  Parcel C Lot 1 Block 1 ISV subdivision		, CO 80601			
Parcel C Lot 1 Block 1 ISV subdivision	_R00053	330			
Petitioner requests an abatement or re above property for property tax year(s describe why the taxes have been lev levying, clerical error or overvaluation.	) 1 2020 and 2021 ied erroneously or illed	are incorrect f	hat the taxes asse or the following re- erroneous valuation	ssed against the asons: (Briefly on, irregularity in	
We requested an abatement for 2020 and significant hardship on our financial situa \$120,051 with 113 units.					
Petitioner's estimate of value:	\$ 13,565,763 Value	(2020 ) and \$	13,565,763	(2021	
, called a comment of value.	Value	Year	Value	Year	
I declare, under penalty of perjury in the second degree, that this petition, together with any accompanying exhibits or statements has been prepared or examined by me, and to the best of my knowledge, information and belief, is true, correct, and complete.					
Du Was Figure		ytime Phone Number			
Brian E Petitioner's Signature	Em	ail_brian@crmsc	ommunities.co	om	
ByAgent's Signature*	Da	ytime Phone Numbe	er <u>( ,</u> ) ,	v	
Printed Name:	En	nail			
*Letter of agency must be attached when per			,		
If the Board of County Commissioners, pursuan denies the petition for refund or abatement of ta to the provisions of § 39-2-125, C.R.S., within the	t to § 39-10-114(1), C.R.S., xes in whole or in part, the F	or the Property Tax Admi Petitioner may appeal to t	he Board of Assessme		
Section II:	Assessor's Reco		***************************************		
Tax Year 2	2020	Та	x Year 2021	1	
Actual Asse	ssed <u>Tax</u>	Actual	Assessed	T <u>ax</u>	
Original				. ——. 1	
Corrected					
Abate/Refund Please see attache	ed Assessor's Re	commendation	Worksheet.		
Assessor recommends approval	as outlined above.			,	
If the request for abatement is based upon the g protest to such valuation has been filed and a N					
Tax year: 2020 Protest?  ☑ No	☐Yes (if a p	rotest was filed, please	attach a copy of the l	NOD.)	
Tax year: 2021 Protest?  ☑No	∐Yes (if a p	rotest was filed, please	attach a copy of the I	NOD.)	
Assessor recommends denial fo	r the following reaso	n(s):			
		1/-	711	107/0000	
		Asses	ssor's or Deputy Asse	5/27/2022 ssor's Signature	
15-DPT-AR No. 920-66/16		A356:	o or Deputy Masse	223, 2 Signature	

# FOR ASSESSORS AND COUNTY COMMISSIONERS USE ONLY (Section III or Section IV must be completed)

Every petition for abatement or refund filed pursuant to § 39-10-114, C.R.S. shall be acted upon pursuant to the provisions of this section by the Board of County Commissioners or the Assessor, as appropriate, within six months of the date of filing such petition, § 39-1-113(1.7), C.R.S.

Section III:	Written Mutual Ag	reement of abatements up t		d Petitioner	
The Commissioners of to review petitions for abatement or refund in a property, in accordance w	n amount of \$10,000 or le	settle by writte	n mutual agreem	sor by Resolution ent any such petit id or per schedule	ion for
The Assessor and Petit	ioner mutually agree to	the values an	d tax abatemen	t/refund of:	
	Tax Year		т	ax Year	
<u>Actual</u>	Assessed	<u>Tax</u>	<u>Actual</u>	<u>Assessed</u>	<u>Tax</u>
Original				•	
Corrected				HZ	=
Abate/Refund					
Note: The total tax amount does applicable. Please contact the			associated with late	and/or delinquent tax (	payments, if
Petitioner's Signature			Date		<del></del>
Assessor's or Deputy Assess	or's Signature		Date		
Section IV:	Decision of the	ne County (	Commissione does not apply)	rs	
WHEREAS, the County (				F.Calarada ata di	beand lawfulle
called regular meeting he					
with notice of such meetil	ng and an opportunity to b	pe present hav	ing been given to	the Petitioner an	d the Assessor
of said County and Asses	ssor		(b	eing presentno	present) and
Petitioner				nt), and WHEREA	S the said
	Name		-		
County Commissioners h NOW BE IT RESOLVED and the petition be (appro	, that the Board <i>(agrees</i>	does not agr	ee) with the reco	mmendation of the	· ·
Year Assessed Valu	e Taxes Abate/Refund	Year		Value Taure	Abate/Refund
rear Assessed Valu	e raxes Abate/Neturiu	rear	Assessed V	alue raxes	Abate/Relund
		Chairper	son of the Board of	County Commission	ers' Signature
I,	ned county, do hereby co	ertify that the a	bove and foregoi	Board of County ( ing order is truly o	Commissioners opied from the
IN WITNESS WHEREOF	•	hand and affix	ed the seal of sa	id County	
this day of	Month	Year			
	Monut	1001	County Clerk	's or Deputy County (	Zierk's Signature
Note: Abatements greater than	\$10,000 per schedule, per year	r, must be submitt	ed in duplicate to the	Property Tax Adminis	rator for review.
Section V:	Action of the P	Property Tax		or	
The action of the Board o				ion is bereiv	
The action of the Board o	•		•	tion, is nereby llowing reason(s):	
Secretary's Signal	ure	Property	/ Tax Administrator's	Signature	Date

Ken Musso Assessor



Assessor's Office
4430 South Adams County Parkway
2nd Floor, Suite C2100
Brighton, CO 80601-8201
Phone 720-523-6038
Fax 720-523-6037
www.adcogov.org

# **BOARD OF COUNTY COMMISSIONERS**

STIPULATION (As to Tax Year(s) 2021 Actual Value(s))

1.	The property subject to this Schedule No. (S): R005139		Parcel N0.(S)	01719-22-4-05-001
2.	The subject property is class	sified as a_Resid	dential propert	ry.
3.	The County Assessor original subject property for tax years			actual value to the
	Land Improvements Total	\$1,740,000 \$21,487,92 \$23,227,92	7	
4.	The Adams County Assess following adjustment to the 2021 :			_
	Land Improvements Total	\$1,740,000 \$19,160,000 \$20,900,000	0	
5.	By entering into this agreen up rights to further apyear(s) 2021.			
DATED this:	13th Day of June 2022			
Christian Petitioner's R Christian Segr	epresentative	Anderson Assessor Repre		<u>'</u>
		Adams Coulity	/ A33C33UI 3 UIII	

### ASSESSOR'S RECOMMENDATION **BOARD OF COUNTY COMMISSIONERS**

Account No: R0051396 Parcel No: 01719-22-4-05-001 Petition Year: 2021 Date Filed: April 14, 2022

Owner Entity: KB Oxford Owner LLC C/O Crossbeam Capital

Owner Address: 1400 Ravello Rd, Suite 110

State: TX 77449-5164

Owner City: Katy Property Location: 300 Russell Blvd, Thornton, CO

TYPE OCC		PETITIONER'S REQUESTED VALUES			ASSESSOR'S ASSIG	ORIGINAL TAX WARRANT		
TIPE	CODE	Actual Value	Assessed Value	-	Actual Value	Assessed Value	ORIGINAL TAX WARRANT	
REAL	100	L: I:		L: 1:	\$1,740,000 \$21,487,927	\$124,410 \$1,536,390	Section Control of the Control of th	7.15% 110.645
TO	TALS:	\$18,400,000	\$1,315,600		\$23,227,927	\$1,660,800	Original Tax	\$183,759.22

# Petitioner's Statement :

The subject property is valued in excess of fair market value based on the three approaches to value: cost, market and incomr. In addition, the property is valued in excess of other similarly situated properties.

### Assessor's Report

# Situation:

Subject property sold in the base period on August 27, 2019.

### Action:

Review subject sale and comps.

# Recommendation:

Upon review, a reduction in value appears warranted.

### ASSESSOR'S RECOMMENDED ADJUSTMENT

TYPE OCC		ASSESSOR'S ASSIGNED VALUE				RECOMMEND	REVISED TAX WARRANT		
TYPE	CODE		Actual Value	Assessed Value		Actual Value	Assessed Value	Tax Refund	
DEAL		L:	\$1,740,000	\$124,410	L:	\$1,740,000	\$124,410	\$18,416.86	
REAL		1:	\$21,487,927	\$1,536,390	1:	\$19,160,000	\$1,369,940	Revised Tax	
TO	TALS : /		\$23,227,927	\$1,660,800		\$20,900,000	\$1,494,350	\$165,342.36	

June 13, 2022

Date

# PETITION FOR ABATEMENT OR REFUND OF TAXES

County: Adams	Date Received 4/14/22 Assessor Office (Use Assessor's or Commissioners' Date Stamp)
Section I: Petitioner, please comple	te Section I only.
Date: 4/14/2022	
Month Day Year	
Petitioner's Name: KB Oxford C	Owner LLC c/o Ryan LLC
Petitioner's Mailing Address: 1999 Bro	padway, Suite 4100
Denver	CO 80202
City or Town	State Zip Code
SCHEDULE OR PARCEL NUMBER(S) R0051396	PROPERTY ADDRESS OR LEGAL DESCRIPTION OF PROPERTY 300 Russell Blvd, Thornton, CO 80229
above property for the property tax year the taxes have been levied erroneously clerical error, or overvaluation. Attach The subject property is valued in exc	fund of the appropriate taxes and states that the taxes assessed against the are $2021$ are incorrect for the following reasons: (Briefly describe why yor illegally, whether due to erroneous valuation, irregularity in levying, additional sheets if necessary.) eess of of fair market value based on the three approaches to value; cost, market vis valued in excess of other similarly situated properties.
Petitioner's estimate of value:	\$ 18,400,000 (2021 Year
	e second degree, that this petition, together with any accompanying exhibits xamined by me, and to the best of my knowledge, information, and belief, is
Potitionar's Signature	Daytime Phone Number ()
Petitioner's Signature	Email
By Julian Segme	Daytime Phone Number ( 303) 222-1856
Printed Name: Christian Segner	Email christian.segner@ryan.com
denies the petition for refund or abatement of tax	ition is submitted by an agent.  It to § 39-10-114(1), C.R.S., or the Property Tax Administrator, pursuant to § 39-2-116, C.R.S., tes in whole or in part, the Petitioner may appeal to the Board of Assessment Appeals pursuant irty days of the entry of any such decision, § 39-10-114.5(1), C.R.S.
Section II: As	sessor's Recommendation (For Assessor's Use Only)
Tax Year	•
	essed Tax
Original	
Corrected	
Abate/Refund Please see attached Aba	atement Worksheet
☐ Assessor recommends approval	as outlined above.
to such valuation has been filed and a Notice of	rounds of overvaluation, no abatement or refund of taxes shall be made if an objection or protest Determination has been mailed to the taxpayer, § 39-10-114(1)(a)(I)(D), C.R.S.
Tax year: 2021 Protest? <b>☒</b> No ☐	Yes (If a protest was filed, please attach a copy of the NOD.)
Assessor recommends denial for	
	K7n 6/13/2022
	Accessor's or Donuty Accessor's Signature

15-DPT-AR No. 920-66/17

# FOR ASSESSORS AND COUNTY COMMISSIONERS USE ONLY (Section III or Section IV must be completed)

Every petition for abatement or refund filed pursuant to § 39-10-114, C.R.S. shall be acted upon pursuant to the provisions of this section by the Board of County Commissioners or the Assessor, as appropriate, within six months of the date of filing such petition, § 39-1-113(1.7), C.R.S.

Section III:	Written		ent of Asso or abatements u	essor and Petitioner up to \$10,000)
abatement or refu property, in accor	s for abatem und in an an dance with	nount of \$10,000 or § 39-1-113(1.5), C.	o settle by wri less per tract, R.S.	authorize the Assessor by Resolution No itten mutual agreement any such petition for i, parcel, or lot of land or per schedule of personal
The Assessor ar	nd Petition	er mutually agree t	to the values	and tax abatement/refund of:
		Tax Year		
	Actual	Assessed	<u>Tax</u>	
Original				
Corrected				_
Abate/Refund				-
Abate/Refullu				=
		include accrued interest ity Treasurer for full payı		fees associated with late and/or delinquent tax payments, if .
Petitioner's Signatur	re		Date	
Assessor's or Deput	ty Assessor's	Signature	Date	
<u> </u>				
Section IV: (Must be completed WHEREAS, the C called regular me	County Com	loes not apply) missioners of	, at which r	Commissioners  County, State of Colorado, at a duly and lawfully meeting there were present the following members:
	•	nd an opportunity to	·	having been given to the Petitioner and the Assessor (being presentnot present) and
Petitioner			Name (hoine n	presentnot present), and WHEREAS, the said
County Commiss NOW BE IT RES and that the petiti	ioners have OLVED that on be <i>(appi</i>	the Board (agrees rovedapproved in	d the within po	petition, and are fully advised in relation thereto, gree) with the recommendation of the Assessor, d) with an abatement/refund as follows:
Year Asse	ssed Value	Taxes Abate/Refur	nd	
			Cha	airperson of the Board of County Commissioners' Signature
			certify that the	-Officio Clerk of the Board of County Commissioners are above and foregoing order is truly copied from the ners.
IN WITNESS WH	IEREOF, I h	ave hereunto set m	y hand and af	ffixed the seal of said County
this	_ day of	,	·	
		Month	Year	
				County Clerk's or Deputy County Clerk's Signature
Note: Abatements gr	eater than \$10	000 per schedule, per y	ear, must be subr	omitted in duplicate to the Property Tax Administrator for review.
Section V:				Tax Administrator ter than \$10,000)
The action of the	Board of Co	ounty Commissione	rs. relative to t	this petition, is hereby
Approved		•	_	Denied for the following reason(s):
Secretar	ry's Signature		Property Tax	Administrator's Signature Date

# LETTER OF AUTHORIZATION FOR PROPERTY TAX REPRESENTATION

**KB Oxford Owner LLC** 

Property Owner 0171922405001

Subject Property		
Adams County , CO		
Jurisdiction and State		
2021/2022		
Year		
represent the above-named named above. This authoriz returns; signing and filing appe	LLC and its affiliate, Ryan Tax Complia property as its property tax agent in the ation includes, but is not limited to: filing eals; examining property tax records; and, a on or review, or other governmental agence	jurisdiction and state property renditions or ppearances before the
undersigned property owner. A an original signing of this auth be submitted upon request.  This authorization shall remain by the owner. The person	appeal attached to this authorization has a facsimile or scanned image of a signature norization and the document containing the effective as long as permitted by law or signing below certifies that they are a containing the signing below certifies that they are a containing the signing below certifies that they are a containing the signing below certifies that they are a containing the signing that they are a containing the significant that the significant that they are a containing the significant that the signific	below shall constitute original signature will until revoked in writing duly appointed officer,
representative or agent of the authorization.	e owner and that they have the legal ca	pacity to execute this
Property Owner:	MATTHEW T. PERSON	વીચીરા
Signature MANNUM ) NETTO	Printed Name	Date
Title		
	ne this 20th day of September	, 2020.
MICHAEL TED MAGALE NOTARY PUBLIC STATE OF COLORADO NOTARY ID 2021401909 MY COMMISSION EXPIRES 05/14	My commission expires: 05	114/2025

	ABATEMENT FO	R TAX YEAR:	2020	
	TODAYS DATE	06/07/22	Abatement \	<u> </u>
BUSINESS NAME:	Lime			
ACCOUNT NUMBER:	P0037735			
PARCEL NUMBER:				
	ACTUAL	ASSESSED	MILL	TAX
	VALUE	VALUE	LEVY	DOLLARS
ORIGINAL VALUE	\$415,278	\$120,430	100.303	\$12,079.49
REVISED VALUE	\$0	\$0	100.303	\$0.00
ABATED VALUE	\$415,278	\$120,430	100.303	\$12,079.49
PP was exempt under th		d/Added in the strental period.		
ADDED AS BUSINESS NAME:		rental period.	13	
ADDED AS BUSINESS NAME: ACCOUNT NUMBER:	ne 30 day or less	rental period.	73	
ADDED AS BUSINESS NAME:	SSESSMENT FO	PR TAX YEAR:	13	TAY
ADDED AS BUSINESS NAME: ACCOUNT NUMBER:	SSESSMENT FO	PR TAX YEAR:	MILL	TAX
ADDED AS BUSINESS NAME: ACCOUNT NUMBER: PARCEL NUMBER:	SSESSMENT FO	PR TAX YEAR:  ASSESSED  VALUE	13	DOLLARS
ADDED AS BUSINESS NAME: ACCOUNT NUMBER:	SSESSMENT FO	PR TAX YEAR:	MILL	217.

# **RECEIVED**

# PETITION FOR ABATEMENT OR REFUND OF TAXES

JUN 13 2022

County: Adams	<del></del>	Date Received (Use Assessor's or Commission or	S' Date Stamp) OFFIC	E OF THE
Section I: Petitioner, please complete Section	n I only.		ADAMO OOO	MY I HOULDOOK
Date: 05/31/2022				
Month Day Year				
Petitioner's Name: LIME C/O NEUTRON HOLD	DINGS INC			
Petitioner's Mailing Address: 85 2ND ST STE 1				
SAN FRANCISCO	CA	941053400	- Marika olikana nyona na marana 17 marana W	
City or Town	State	Zip Code		
SCHEDULE OR PARCEL NUMBER(\$) P0037735	PROPERTY ADDRESS 2200 E 76th Ave Ste	OR LEGAL DESCRIPTION OF 1 C400	PROPERTY	
Petitioner requests an abatement or refund of the above property for property lax year(s) 2020 describe why the taxes have been levied errone levying, clerical error or overvaluation. Attach a Rental personal property exempt under 30 day	dditional sheets if nece	JEL ONS DISTURBORS ASIMPORT	ed against the ons: (Briefly n, irregularity in	
Petitioner's estimate of value: \$\frac{0.00}{}		_) and \$ 0.00	(2021 )	
I declare, under penalty of perjury in the second or statements, has been prepared or examined true, correct, and complete.	by me, and to the best	of my knowledge, information	and belief, is	
Potitioner's Bignature	Daytime Pho	ne Number <u>( 630 ) 444-277</u>	·	
By Tunially P. France.	S-Mail Addre	Fax@advantax.c	com	
'Letter of agency must be attached when petition is sui	omitted by an agent.			
If the Board of County Commissioners, pursuant to § 39-10 denies the petition for refund or abstement of taxes in who to the provisions of § 39-2-125, C.R.S., within thirty days of	-114(1), C.R.S., or the Prope e or in part, the Petitioner ma	ay appeal to the Board of Assessment	9-2-116, C.R.S., Appeals pursuant	
	sor's Recommend r Assessor's Use Only)	ation		
Tax Year 2020		Tax Year 2021		
Actual Assessed	Tax	Actual Assessed	Tax	
Colleges			1	
Original				
Corrected			•	
Abate/Refund Please see attac	hed Abatem	ent Worksheet		
Assessor recommends approval as outli	ined above.			
If the request for abalement is based upon the grounds of to such valuation has been filed and a Notice of Determina	overvaluation, no abatement ation has been mailed to the	or refund of taxes shell be made if al laxpayer, § 39-10-114(1)(a)(i)(D), C.F	n objection or prolest R.S.	
Tax year: 2020 Protest?	Yes (If a protest was	ifiled, please attach a copy of the l	NOD.)	
Tax year: 2021 Protest? No	Yes (If a protest was	i filed, pleise attach a copy of the i	NOD.)	
☐ Assessor recommends denial for the fol	llowing reason(s):			
		Kru	6/13/2022	
****		Ariester's or Deputy Asse	essor's Signature	

FOR ASSESSORS AND COUNTY COMMISSIONERS USE ONLY
(Section III or Section IV must be completed)

Every petition for abatement or refund filed pursuant to § 39-10-114, C.R.S., shall be acted upon pursuant to the provisions of this section by the Board of County Commissioners or the Assessor, as appropriate, within six months of the date of fing such potition, § 39-1-113(1.7), C.R.S.

Section III: Written Mutual Agreement of Assessor and Petitioner (Only for abatements up to \$10,000)							
The Commissioners of County authorize the Assessor by Resolution No to review petitions for abatement or refund and to settle by written mutual agreement any such petition for abatement or refund in an amount of \$10,000 or less per tract, parcel, or lot of and or per schedule of personal property, in accordance with § 39-1-113(1.5), C.R.S.							
The Assessor and Petitioner mutually agree to the values and tax abatement/refund of:							
Tex Year Tex Year							
Actual Assessed Tax Actual Assessed Tax							
Original							
Corrected							
Abate/Refund							
Note: The total tax amount does not include accrued interest, penalties, and fees associated with lite and/or delinquent tax payments, if applicable. Please contact the County Treasurer for full payment information.							
Petitioner's Signature Date							
Assessor's or Deputy Assessor's Signature Date							
Section IV: Decision of the County Commissioners (Must be completed if Section III does not apply)							
WHEREAS, the County Commissioners of County, State of Colorado, at a duly and lawfully							
called regular meeting held on// at which meeting there were present the following members:							
жуни од тел							
with ratios of such reading and an extensive to be proposed to the such as the Statistics and the Residence of the such as the							
with notice of such meeting and an opportunity to be present having been given to the Petitioner and the Assessor							
of said County and Assessor (being present-not present) and Name (being present-not present) and (being present-not presen							
Petitioner(being presentnot present), and WHEREAS, the said							
County Commissioners have carefully considered the within petition, and arefully advised in relation thereto, NOW BE IT RESOLVED, that the Board (agreesdoes not agree) with the recommendation of the Assessor and the petition be (approvedapproved in partdenied) with an abatement/refund as follows:							
Year Assessed Value Taxes Abate/Refund Year Assessed Value Taxes Abate/Refund							
Chairperson of the Board of County Commissioners' Signature							
l, County Clerk and Ex-officio Clerk of the Board of County Commissioners in and for the aforementioned county, do hereby certify that the above and folegoing order is truly copied from the							
record of the proceedings of the Board of County Commissioners.  IN WITNESS WHEREOF, I have hereunto set my hand and affixed the seal of said County							
this day of  Month Year County Clerk's or Deputy County Clerk's Signature							
Note: Abatements greater than \$10,000 per schedule, per year, must be submitted in duplicate to the Property Tax Administrator for review.							
THE ADDRESS AND A SECTION OF SECTION AND ASSESSMENT OF SECTION ASSESSMENT ASS							
Section V: Action of the Property Tax Administrator (For all abatements greater than \$10,000)							
The action of the Board of County Commissioners, relative to this abatement petition, is hereby							
Approved Approved in part \$ Denied for the following reason(s):							
,							

# LETTER OF AUTHORIZATION

Neutron Holdings Inc. D.B.A Lime, hereby appoints and authorizes Advantax, Inc. and/or its designee as its ad valorem tax agent. This Authorization includes, but is not limited to, the right to receive confidential ad valorem assessment information; file returns, renditions and applications; examine any property records; meet, discuss and/or appeal any tax assessments with the appropriate officials; as it pertains to property that is owned by the undersigned taxpayer, or in which the undersigned taxpayer has an ownership interest.

This authorization is effective for the 2020, 2021 and 2022 assessment and/or tax years.

Signed this 12th day of 3 usy , 20 2	22.
	By: ZAHIN RAHMAN
	Title: TAX MANAGER
State of Ove own	
County of Muttnews	
This instrument was acknowledged and signed before	ore me this 12 day of 3xy, 2012.
By Savan Dunart of	Onzoint CCU
	Alado-
SEAL)  OFFICIAL STAMP SARAH ELIZABETH DUKART NOTARY PUBLIC-OREGON COMMISSION NO. 1023853	Notary Public
MY COMMISSION EXPIRES APRIL 21, 2026	My commission expires: 4/21/20

	ABATEMENT FO	R TAX YEAR:	2021	
	TODAYS DATE	06/07/22	Abatement V	Vorksheet
BUSINESS NAME:	Lime			
ACCOUNT NUMBER:	P0037735			
PARCEL NUMBER:				
	ACTUAL	ASSESSED	MILL	TAX
	VALUE	VALUE	LEVY	DOLLARS
ORIGINAL VALUE	\$753,189	\$218,420	98.659	\$21,549.10
REVISED VALUE	\$0	\$0	98.659	\$0.00
ABATED VALUE	\$753,189	\$218,420	98.659	\$21,549.10
PP was exempt under t			pace below:	
ADDED A		rental period.	TS.	
ADDED A	the 30 day or less	rental period.	TS.	
ADDED A BUSINESS NAME: ACCOUNT NUMBER:	the 30 day or less	rental period.	MILL	TAX
ADDED A BUSINESS NAME: ACCOUNT NUMBER:	ASSESSMENT FO	R TAX YEAR:	TS.	TAX DOLLARS
ADDED A BUSINESS NAME: ACCOUNT NUMBER:	ASSESSMENT FO	R TAX YEAR:	TS.	DOLLARS
ADDED A BUSINESS NAME: ACCOUNT NUMBER: PARCEL NUMBER:	ASSESSMENT FO	ASSESSED VALUE	TS.	

# **RECEIVED**

# PETITION FOR ABATEMENT OR REFUND OF TAXES

JUN 13 2022

County: Adams	<del></del>	Date Received (Use Assessor's or Commission or	S' Date Stamp) OFFIC	E OF THE
Section I: Petitioner, please complete Section	n I only.		ADAMO OOO	MY I HOULDOOK
Date: 05/31/2022				
Month Day Year				
Petitioner's Name: LIME C/O NEUTRON HOLD	DINGS INC			
Petitioner's Mailing Address: 85 2ND ST STE 1				
SAN FRANCISCO	CA	941053400	- Marika olikana nyona na marana 17 marana W	
City or Town	State	Zip Code		
SCHEDULE OR PARCEL NUMBER(\$) P0037735	PROPERTY ADDRESS 2200 E 76th Ave Ste	OR LEGAL DESCRIPTION OF 1 C400	PROPERTY	
Petitioner requests an abatement or refund of the above property for property lax year(s) 2020 describe why the taxes have been levied errone levying, clerical error or overvaluation. Attach a Rental personal property exempt under 30 day	dditional sheets if nece	JEL ONS DISTURBORS ASIMPORT	ed against the ons: (Briefly n, irregularity in	
Petitioner's estimate of value: \$\frac{0.00}{}		_) and \$ 0.00	(2021 )	
I declare, under penalty of perjury in the second or statements, has been prepared or examined true, correct, and complete.	by me, and to the best	of my knowledge, information	and belief, is	
Potitioner's Bignature	Daytime Pho	ne Number <u>( 630 ) 444-277</u>	·	
By Tunially P. France.	S-Mail Addre	Fax@advantax.c	com	
'Letter of agency must be attached when petition is sui	omitted by an agent.			
If the Board of County Commissioners, pursuant to § 39-10 denies the petition for refund or abstement of taxes in who to the provisions of § 39-2-125, C.R.S., within thirty days of	-114(1), C.R.S., or the Prope e or in part, the Petitioner ma	ay appeal to the Board of Assessment	9-2-116, C.R.S., Appeals pursuant	
	sor's Recommend r Assessor's Use Only)	ation		
Tax Year 2020		Tax Year 2021		
Actual Assessed	Tax	Actual Assessed	Tax	
Colleges			1	
Original				
Corrected			•	
Abate/Refund Please see attac	hed Abatem	ent Worksheet		
Assessor recommends approval as outli	ined above.			
If the request for abalement is based upon the grounds of to such valuation has been filed and a Notice of Determina	overvaluation, no abatement ation has been mailed to the	or refund of taxes shell be made if al laxpayer, § 39-10-114(1)(a)(i)(D), C.F	n objection or prolest R.S.	
Tax year: 2020 Protest?	Yes (If a protest was	ifiled, please attach a copy of the l	NOD.)	
Tax year: 2021 Protest? No	Yes (If a protest was	i filed, pleise attach a copy of the i	NOD.)	
☐ Assessor recommends denial for the fol	llowing reason(s):			
		Kru	6/13/2022	
****		Ariester's or Deputy Asse	essor's Signature	

FOR ASSESSORS AND COUNTY COMMISSIONERS USE ONLY

(Section III or Section IV must be completed)

Every petition for abatement or refund filed pursuant to § 39-10-114, C.R.S. shall be acted upon pursuant to the provisions of this section by the Board of County Commissioners or the Assessor, as appropriate, within six months of the date of fling such petition, § 39-1-13(1.7), C.R.S.

Section III:	Writ		greement or abatements :		and Petitioner	
The Commissioners to review petitions to abatement or refun- property, in accordance	or abatemen	nt of \$10.000 or	o settle by wr	itten mutual agre	essor by Resolution Nement any such petiticiand or per schedule	on for
The Assessor and	Petitioner n	nutually agree t	to the values	and tax abatem	ent/refund of:	
	Тах	Year			Tax Year	
4	ctual	<u>Assessed</u>	Tax	Actual	Assessed	Tax
Original	·		***************************************		,	*
Corrected		Andrew Control of the	Edition of the second of	- All All All All All All All All All Al		
Abate/Refund				**	The state of the s	
hiote: The total tax amou applicable. Please contr					ale end/or delinquent tex po	lyments, if
Petitioner's Signature	and the second s	<del>*************************************</del>	MANAGE STATE STATES	Date		
Assessor's or Deputy	Assessor's Sign	naturė		Date		
Section IV:				y Commissió n III does not apply)		
WHEREAS, the Co called regular meet	ing held on _		, at which		of Colorado, at a duly re present the following	
	_		o be present	having been give	n to the Petitioner and	the Assessor
of said County and					(being present-not	
Petitioner	Namo		(being p	resent-not pre	<i>ent</i> ), and WHEREAS	i, the said
	VED, that th	e Board ( <b>agree</b> :	sdoes not a	gree) with the re	olly advised in relation commendation of the refund as follows:	
Year Assess	ed Value	Taxes Abate/Refue	ng Y	eer Assesse	d Value Taxes A	bate/Refund
			Chall	person of the Board	of County Commissions	rs' Signature
in and for the afore record of the proce-	mentioned co	unty, do hereby	certify that the	ne above and fore	ne Board of Gounty C going order is truly co	ommissioners opied from the
IN WITNESS WHE	-		ny hand and a	iffixed the seal of	said County	
this	ay or	Month	Year		NAME OF THE OWNER OWNER OF THE OWNER OWNE	
			43	-	erk's or Deputy County C	-
Note: Abatements grea	ler than \$10,000	per schedule, per y	igat' unnit de ant	miteo in duplicate to	the Property Tax Administr	afor for review.
Section V:	•			Tax Administrate than \$10,000)	rator	
The action of the B		•				
☐ Approved ☐ A	bbtonea iu ba	116 \$	and the last last about the second se	C) retried for the	following reason(s):	
Secretary's	s Signature	······································	Pro	openy Tax Administra	or's Signature Oata	and the state of t

# LETTER OF AUTHORIZATION

Neutron Holdings Inc. D.B.A Lime, hereby appoints and authorizes Advantax, Inc. and/or its designee as its ad valorem tax agent. This Authorization includes, but is not limited to, the right to receive confidential ad valorem assessment information; file returns, renditions and applications; examine any property records; meet, discuss and/or appeal any tax assessments with the appropriate officials; as it pertains to property that is owned by the undersigned taxpayer, or in which the undersigned taxpayer has an ownership interest.

This authorization is effective for the 2020, 2021 and 2022 assessment and/or tax years.

Signed this 12th day of July, 201	22.
	By: ZAHIN RAHMAN
	Title: TAX MANAGER
State of Ove own	
County of Muttnews	
This instrument was acknowledged and signed bef	Fore me this 12 day of 3thy, 2012.
By Salah Dunar of	Onzoint CCU
	M. 24
SARAH ELIZABETH DUKART	Notary Public
NOTARY PUBLIC-OREGON	Notary aone
MY COMMISSION EXPIRES APRIL 21, 2026	My commission expires: 4/21/20



# PUBLIC HEARING AGENDA ITEM

DATE OF PUBLIC HEARING: August 2, 2022				
<b>SUBJECT:</b> Resolution accepting Warranty Deed conveying property from John C. Burgess and Daniel L.				
Whelan to Adams County for road right-of-way				
FROM: Brian Staley, P.E., PTOE, RSP, Director of Public Works				
Janet Lundquist, Deputy Director of Public Works				
AGENCY/DEPARTMENT: Public Works				
HEARD AT STUDY SESSION ON: N/A				
AUTHORIZATION TO MOVE FORWARD:   YES   NO				
<b>RECOMMENDED ACTION:</b> That the Board of County Commissioners accepts the Warranty Deed for the acquisition of property needed for road right-of-way.				

# **BACKGROUND**:

Adams County is in the process of acquiring right-of-way along the Broadway Street-Conifer Road corridor from U.S. Highway 36 to 84<sup>th</sup> Avenue for the Miscellaneous Concrete and ADA Ramps Project. The intention of this Project is to identify and improve the overall mobility and accessibility of maturing neighborhoods with ADA accessibility connectivity including ADA-compliant sidewalks and the addition of ADA pedestrian ramps. The attached resolution allows Adams County to accept the Warranty Deed.

# AGENCIES, DEPARTMENTS OR OTHER OFFICES INVOLVED:

Adams County Public Works, Office of the County Attorney and Adams County Board of County Commissioners.

# **ATTACHED DOCUMENTS:**

Draft resolution Warranty Deed Planning Commission resolution

Revised 06/2016 Page 1 of 2

# **FISCAL IMPACT:**

Please check if there is no fiscal section below.	impact ⊠. If	there is fisc	cal impact, pl	ease fully com	plete the
Fund:					
Cost Center:					
			Object Account	Subledger	Amount
Current Budgeted Revenue:					
Additional Revenue not included in Current Budget:					
Total Revenues:					
				=	
			Object Account	Subledger	Amount
Current Budgeted Operating Expenditure:					
Add'l Operating Expenditure not included in Current Budget:		nt Budget:			
Current Budgeted Capital Expenditure:					
Add'l Capital Expenditure not included in Current Budget:					
Total Expenditures:					
New FTEs requested:	YES	⊠ NO			
Future Amendment Needed:	☐ YES	⊠ NO			
Additional Note:					

Revised 06/2016 Page 2 of 2

# BOARD OF COUNTY COMMISSIONERS FOR ADAMS COUNTY, STATE OF COLORADO

RESOLUTION ACCEPTING WARRANTY DEED CONVEYING PROPERTY FROM JOHN C. BURGESS AND DANIEL L. WHELAN TO ADAMS COUNTY FOR ROAD RIGHT-OF-WAY

WHEREAS, Adams County is in the process of acquiring right-of-way for the Miscellaneous Concrete and ADA Ramps Project along the Broadway Street-Conifer Road corridor from U.S. Highway 36 to 84<sup>th</sup> Avenue ("Project"); and,

WHEREAS, this right-of-way parcel is from property at 8200 Delaware Street, located in the Southwest Quarter of Section 27, Township 2 South, Range 68 West of the 6<sup>th</sup> Principal Meridian, County of Adams, State of Colorado and is owned by John C. Burgess and Daniel L. Whelan, ("Parcel"); and,

WHEREAS, Adams County requires ownership of the Parcel for construction of the Project; and,

WHEREAS, John C. Burgess and Daniel L. Whelan have executed a Warranty Deed to convey the Parcel for road right-of-way purposes for Delaware Street that complies with County standards and will benefit the citizens of Adams County; and,

WHEREAS, at a regular meeting of the Planning Commission for Adams County, Colorado, held at the County Government Center in Brighton on Thursday the 24<sup>th</sup> day of February, 2022, the Planning Commission recommended that the Board of County Commissioners accept said Warranty Deed.

NOW, THEREFORE, BE IT RESOLVED by the Board of County Commissioners, County of Adams, State of Colorado, that the Warranty Deed from John C. Burgess and Daniel L. Whelan, a copy of which is attached hereto and incorporated herein by this reference, be and hereby is accepted.

WARRANTY DEED 24th day of August 20 21 between JOHN C. BURGESS and THIS DEED, dated this Daniel L. Whelan, whose address is 8200 Delaware Street, Denver, Colorado 80221, grantor(s), and the COUNTY OF ADAMS, State of Colorado, whose legal address is 4430 South Adams County Parkway, Brighton, Colorado 80601 of the said County of Adams and State of Colorado, grantee(s): WITNESS, that the grantor(s), for and in consideration of the sum of TWO HUNDRED AND NO/100 DOLLARS (\$200.00), and other good and valuable consideration, the receipt and sufficiency of which is hereby acknowledged, have granted, bargained, sold and conveyed, and by these presents doth grant, bargain, sell, convey and confirm, unto the grantee(s), its successors and assigns forever, all the real property, together with improvements, if any, situate, lying and being in the said County of Adams, State of Colorado, described as follows: Legal description as set forth in Exhibit "A" attached hereto and incorporated herein by this reference. Also known by street and number as: being a portion of 8200 Delaware Street Assessor's schedule or parcel number: part of 0-1719-27-3-12-010 TOGETHER with all and singular the hereditaments and appurtenances thereto belonging, or in anywise appertaining, the reversion and reversions, remainder and remainders, rents, issues and profits thereof, and all the estate, right, title, interest, claim and demand whatsoever of the grantor(s), either in law or equity, of, in and to the above bargained premises, with the hereditaments and appurtenances; TO HAVE AND TO HOLD the said premises above bargained and described, with the appurtenances, unto the grantee(s), its successors and assigns forever. The grantor(s), for itself, its successors and assigns, do covenant, grant, bargain and agree to and with the grantee(s), its successors and assigns, that at the time of the ensealing and delivery of these presents, it is well seized of the premises above conveyed, have good, sure, perfect, absolute and indefeasible estate of inheritance, in law, in fee simple, and have good right, full power and authority to grant, bargain, sell and convey the same in manner and form as aforesaid, and that the same are free and clear from all former and other grants, bargains, sales, liens, taxes, assessments, encumbrances and restrictions of whatever kind or nature soever, except interests of record. The grantor(s) shall and will WARRANT AND FOREVER DEFEND the above bargained premises in the quiet and peaceable possession of the grantee(s), its successors and assigns, against all and every person or persons lawfully claiming the whole or any part thereof. IN WITNESS WHEREOF, the grantor(s) have executed this deed on the date set forth above. JOHN C. BURGESS DANIEL L. WHELAN Mexico County of The foregoing instrument was acknowledged before me this 4 day of 4 www., 2021, by JOHN C. BURGESS and DANIEL L. WHELAN.

Official Seal

YVONNE SALAZAR

Notary Public State of New Mexico Comm. Expires (4) Notary Public

Witness my hand and official seal.

My commission expires:

JUNE 13, 2022

# **EXHIBIT "A"**

# DEED FROM JOHN C BURGESS & DANIEL L WHELAN TO TO THE COUNTY OF ADAMS, STATE OF COLORADO

# Legal Description

A parcel of land being a portion of Lot 10, Block 2 of the SHERRELWOOD ESTATES FILING NO. 9, a Subdivision recorded on March 29, 1966 in File No. 12 Map 7 Reception No. 182702 in the Office of the Clerk and Recorder of Adams County, Colorado, located in the Southwest Quarter of Section 27, Township 2 South, Range 68 West of the 6th Principal Meridian, County of Adams, being more particularly described as follows:

All bearings are grid bearings of the Colorado State Plane Coordinate System North Zone, North American Datum of 1983 and based on the assumption that the line from the range point at the intersection of Dawson (aka Dakin) St. and Linda Lane, being a found 1" rebar with no cap in a range box and the easterly most corner of Tract A Block 28 SHERRELWOOD ESTATES FILING NO. 1 being a found #4 rebar with no cap bears South 72°55'09" East.

Commencing at said range point at the intersection of Dakin St. and Linda Lane; THENCE North 05°00'56" East a distance of 3131.31 feet to the Southwest Corner of said Lot 10, being the Point of Beginning.

THENCE North 05°05'44" West along the westerly line of said Lot a distance of 3.00 feet; THENCE leaving said westerly line South 39°00'25" East a distance of 3.58 feet to a point on the southerly line of said Lot 10;

THENCE South 84°10'59" West along the southerly line of said Lot 10 a distance of 2.00 feet to the Point of Beginning.

Containing 3 square feet, more or less.

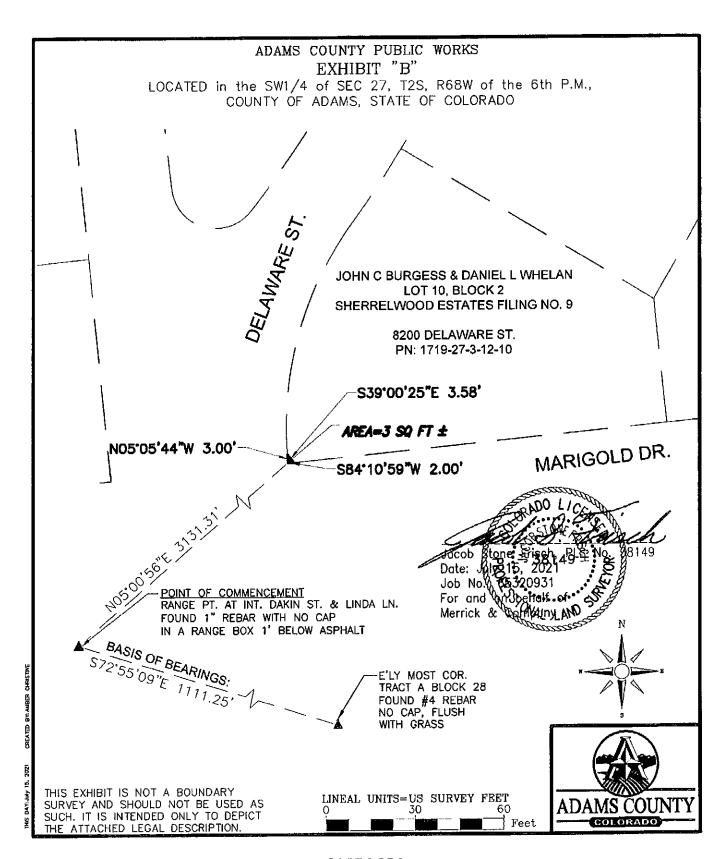
Legal description prepared by:

381549e: 五脏形成, 2021 For and on Will of Merrick & Hompany 5970 Greenwood Plaza Blvd., Greenward William CO 80111

303-751-0741

NOTE:

Exhibit "B" attached and hereby made a part thereof. Subdivision base map and ownership data provided by Adams County Public Works.



### **AGENDA ITEM**

# PLANNING COMMISSION FOR ADAMS COUNTY, STATE OF COLORADO

# RESOLUTION RECOMMENDING ACCEPTANCE OF A WARRANTY DEED FROM JOHN C. BURGESS AND DANIEL L. WHELAN TO ADAMS COUNTY FOR RIGHT-OF-WAY PURPOSES

At the regular meeting for the Planning Commission for Adams County, Colorado, held at County Government Center in Brighton on Thursday the 24th day of February, 2022, the following proceedings and others were had and done, to wit:

WHEREAS, the Adams County Planning Commission has considered the advisability of acceptance by the Board of County Commissioners of a Warranty Deed from John C. Burgess and Daniel L. Whelan for right-of-way purposes on the following described land to wit:

Legal description as set forth in Exhibit "A" attached hereto and incorporated herein by this reference.

WHEREAS, this Warranty Deed is in conjunction with the Miscellaneous Concrete and ADA Ramps Project along the Broadway Street-Conifer Road corridor from U.S. Highway 36 to 84<sup>th</sup> Avenue, located in the Southwest Quarter of Section 27, Township 2 South, Range 68 West of the 6<sup>th</sup> Principal Meridian, County of Adams, State of Colorado.

NOW, THEREFORE, BE IT RESOLVED, that the Adams County Planning Commission recommends to the Board of County Commissioners that said Warranty Deed from John C. Burgess and Daniel L. Whelan be accepted by the Board of County Commissioners.

Upon a motion duly made and seconded, the foregoing resolution was adopted.

I, \_\_\_ohn F. D.P.: ost , Chairperson/Acting Chairperson of the Adams County Planning Commission do hereby certify that the annexed foregoing resolution is a true and correct record of the proceedings of the Adams County Planning Commission.

Chairperson/Acting Chairperson
Adams County Planning Commission



# PUBLIC HEARING AGENDA ITEM

DATE OF PUBLIC HEARING: August 2, 2022				
<b>SUBJECT:</b> Resolution accepting Warranty Deed conveying property from William J. Rinkor to Adams County for road right-of-way				
FROM: Brian Staley, P.E., PTOE, RSP, Director of Public Works Janet Lundquist, Deputy Director of Public Works				
AGENCY/DEPARTMENT: Public Works				
HEARD AT STUDY SESSION ON: N/A				
AUTHORIZATION TO MOVE FORWARD:   YES   NO				
<b>RECOMMENDED ACTION:</b> That the Board of County Commissioners accepts the Warranty Deed for the acquisition of property needed for road right-of-way.				

# **BACKGROUND:**

Adams County is in the process of acquiring right-of-way along the Broadway Street-Conifer Road corridor from U.S. Highway 36 to 84<sup>th</sup> Avenue for the Miscellaneous Concrete and ADA Ramps Project. The intention of this Project is to identify and improve the overall mobility and accessibility of maturing neighborhoods with ADA accessibility connectivity including ADA-compliant sidewalks and the addition of ADA pedestrian ramps. The attached resolution allows Adams County to accept the Warranty Deed.

# AGENCIES, DEPARTMENTS OR OTHER OFFICES INVOLVED:

Adams County Public Works, Office of the County Attorney and Adams County Board of County Commissioners.

# **ATTACHED DOCUMENTS:**

Draft resolution Warranty Deed Planning Commission resolution

Revised 06/2016 Page 1 of 2

# **FISCAL IMPACT:**

Please check if there is no fiscal section below.	impact ⊠. If	there is fisc	cal impact, pl	ease fully com	plete the
Fund:					
Cost Center:					
			Object Account	Subledger	Amount
Current Budgeted Revenue:					
Additional Revenue not included in Current Budget:					
Total Revenues:					
				=	
			Object Account	Subledger	Amount
Current Budgeted Operating Expenditure:					
Add'l Operating Expenditure not included in Current Budget:		nt Budget:			
Current Budgeted Capital Expenditure:					
Add'l Capital Expenditure not included in Current Budget:					
Total Expenditures:					
New FTEs requested:	YES	⊠ NO			
Future Amendment Needed:	☐ YES	⊠ NO			
Additional Note:					

Revised 06/2016 Page 2 of 2

# BOARD OF COUNTY COMMISSIONERS FOR ADAMS COUNTY, STATE OF COLORADO

# RESOLUTION ACCEPTING WARRANTY DEED CONVEYING PROPERTY FROM WILLIAM J. RINKOR TO ADAMS COUNTY FOR ROAD RIGHT-OF-WAY

WHEREAS, Adams County is in the process of acquiring right-of-way for the Miscellaneous Concrete and ADA Ramps Project along the Broadway Street-Conifer Road corridor from U.S. Highway 36 to 84<sup>th</sup> Avenue ("Project"); and,

WHEREAS, this right-of-way parcel is from property at 8201 Delaware Street, located in the Southwest Quarter of Section 27, Township 2 South, Range 68 West of the 6<sup>th</sup> Principal Meridian, County of Adams, State of Colorado and is owned by William J. Rinkor, ("Parcel"); and.

WHEREAS, Adams County requires ownership of the Parcel for construction of the Project; and,

WHEREAS, William J. Rinkor has executed a Warranty Deed to convey the Parcel for road right-of-way purposes for Delaware Street that complies with County standards and will benefit the citizens of Adams County; and,

WHEREAS, at a regular meeting of the Planning Commission for Adams County, Colorado, held at the County Government Center in Brighton on Thursday the 24<sup>th</sup> day of February, 2022, the Planning Commission recommended that the Board of County Commissioners accept said Warranty Deed.

NOW, THEREFORE, BE IT RESOLVED by the Board of County Commissioners, County of Adams, State of Colorado, that the Warranty Deed from William J. Rinkor, a copy of which is attached hereto and incorporated herein by this reference, be and hereby is accepted.

# WARRANTY DEED

WITNESS, that the grantor(s), for and in consideration of the sum of TWO HUNDRED TWENTY AND NO/100 DOLLARS (\$220.00), and other good and valuable consideration, the receipt and sufficiency of which is hereby acknowledged, have granted, bargained, sold and conveyed, and by these presents doth grant, bargain, sell, convey and confirm, unto the grantee(s), its successors and assigns forever, all the real property, together with improvements, if any, situate, lying and being in the said County of Adams, State of Colorado, described as follows:

Legal description as set forth in Exhibit "A" attached hereto and incorporated herein by this reference.

Also known by street and number as: being a portion of 8201 Delaware Street Assessor's schedule or parcel number: part of 0-1719-27-3-10-012

**TOGETHER** with all and singular the hereditaments and appurtenances thereto belonging, or in anywise appertaining, the reversion and reversions, remainder and remainders, rents, issues and profits thereof, and all the estate, right, title, interest, claim and demand whatsoever of the grantor(s), either in law or equity, of, in and to the above bargained premises, with the hereditaments and appurtenances;

TO HAVE AND TO HOLD the said premises above bargained and described, with the appurtenances, unto the grantee(s), its successors and assigns forever. The grantor(s), for itself, its successors and assigns, do covenant, grant, bargain and agree to and with the grantee(s), its successors and assigns, that at the time of the ensealing and delivery of these presents, it is well seized of the premises above conveyed, have good, sure, perfect, absolute and indefeasible estate of inheritance, in law, in fee simple, and have good right, full power and authority to grant, bargain, sell and convey the same in manner and form as aforesaid, and that the same are free and clear from all former and other grants, bargains, sales, liens, taxes, assessments, encumbrances and restrictions of whatever kind or nature soever, except interests of record.

The grantor(s) shall and will WARRANT AND FOREVER DEFEND the above bargained premises in the quiet and peaceable possession of the grantee(s), its successors and assigns, against all and every person or persons lawfully claiming the whole or any part thereof.

IN WITNESS WHEREOF, the grantor(s) have executed this deed on the date set forth above.

WILLIAM J. RINKOR

STATE OF Colorado

The foregoing instrument was acknowledged before me this 25th day of August, 20 21, by WILLIAM J. RINKOR.

Witness my hand and official seal. My commission expires: (2) 14 2023

NOTARY PUBLIC

STATE OF COLORADO

NOTARY ID 20194047213

NOTARY DESTRIBES 12/19/2023

Notary Public

# **EXHIBIT "A"**

# DEED FROM WILLIAM J RINKOR TO TO THE COUNTY OF ADAMS, STATE OF COLORADO

# Legal Description

A parcel of land being a portion of Lot 12, Block 3 of the SHERRELWOOD ESTATES FILING NO. 9, a Subdivision recorded on March 29, 1966 in File No. 12 Map 7 Reception No. 182702 in the Office of the Clerk and Recorder of Adams County, Colorado, located in the Southwest Quarter of Section 27, Township 2 South, Range 68 West of the 6<sup>th</sup> Principal Meridian, County of Adams, State of Colorado, being more particularly described as follows:

All bearings are grid bearings of the Colorado State Plane Coordinate System North Zone, North American Datum of 1983 and based on the assumption that the line from the range point at the intersection of Dawson (aka Dakin) St. and Linda Lane, being a found 1" rebar with no cap in a range box and the easterly most corner of Tract A Block 28 SHERRELWOOD ESTATES FILING NO. 1 being a found #4 rebar with no cap bears South 72°55'09" East.

Commencing at said range point at the intersection of Dakin St. and Linda Lane; THENCE North 03°56'01" East a distance of 3120.59 feet to the Southwest Corner of said Lot 12, being the Point of Beginning.

THENCE South 84°10'59" West along the southerly line of said Lot 12 a distance of 4.00 feet; THENCE leaving said southerly line North 25°47'26" East a distance of 7.63 feet to a point on the easterly line of said Lot 12;

THENCE South 05°49'01" East along the easterly line of said Lot 12 a distance of 6.50 feet to the Point of Beginning.

Containing 13 square feet, more or less.

Legal description prepared by:

ob S. Frisch, PLS 3814

38 Dise: Like 15, 2021

For and on book of Merrick Comp

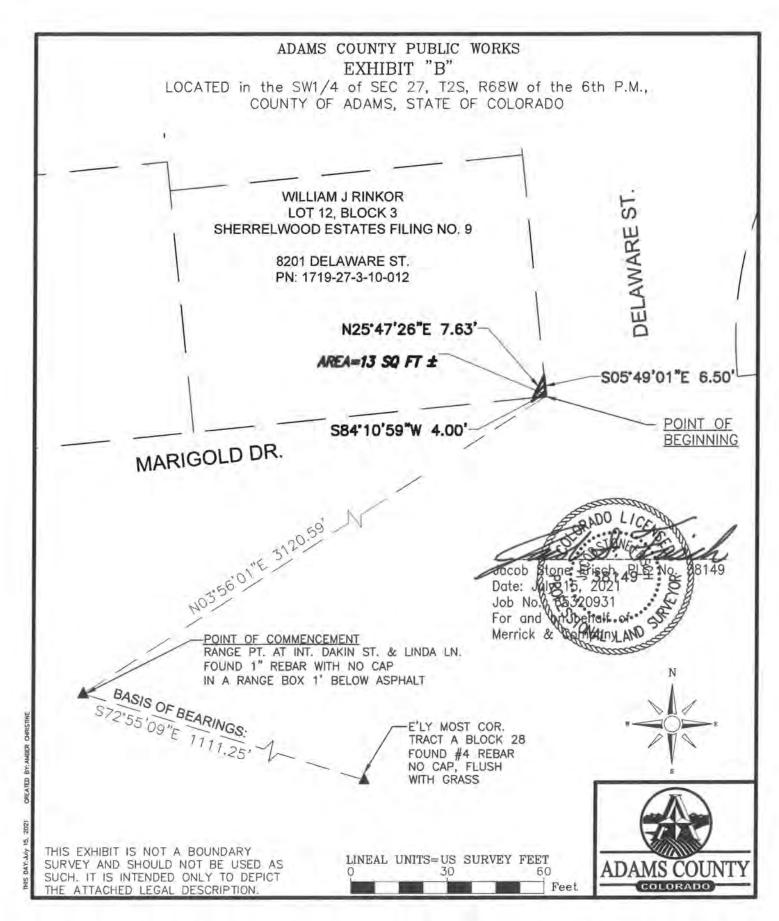
5970 Greenwood Plaza Blvd., Greenward

03-751-0741

NOTE:

Exhibit "B" attached and hereby made a part thereof.

Subdivision base map and ownership data provided by Adams County Public Works.



### **AGENDA ITEM**

# PLANNING COMMISSION FOR ADAMS COUNTY, STATE OF COLORADO

# RESOLUTION RECOMMENDING ACCEPTANCE OF A WARRANTY DEED FROM WILLIAM J. RINKOR TO ADAMS COUNTY FOR RIGHT-OF-WAY PURPOSES

At the regular meeting for the Planning Commission for Adams County, Colorado, held at County Government Center in Brighton on Thursday the 24th day of February, 2022, the following proceedings and others were had and done, to wit:

WHEREAS, the Adams County Planning Commission has considered the advisability of acceptance by the Board of County Commissioners of a Warranty Deed from William J. Rinkor for right-of-way purposes on the following described land to wit:

Legal description as set forth in Exhibit "A" attached hereto and incorporated herein by this reference.

WHEREAS, this Warranty Deed is in conjunction with the Miscellaneous Concrete and ADA Ramps Project along the Broadway Street-Conifer Road corridor from U.S. Highway 36 to 84<sup>th</sup> Avenue, located in the Southwest Quarter of Section 27, Township 2 South, Range 68 West of the 6<sup>th</sup> Principal Meridian, County of Adams, State of Colorado.

NOW, THEREFORE, BE IT RESOLVED, that the Adams County Planning Commission recommends to the Board of County Commissioners that said Warranty Deed from William J. Rinkor be accepted by the Board of County Commissioners.

Upon a motion duly made and seconded, the foregoing resolution was adopted.

I, Tohn F. Duriest, Chairperson/Acting Chairperson of the Adams County Planning Commission do hereby certify that the annexed foregoing resolution is a true and correct record of the proceedings of the Adams County Planning Commission.

Chairperson/Acting Chairperson Adams County Planning Commission



### PUBLIC HEARING AGENDA ITEM

DATE OF PUBLIC HEARING: August 2, 2022
<b>SUBJECT:</b> Resolution accepting Special Warranty Deed conveying property from Juan M. Uribe to Adams County for road right-of-way
FROM: Brian Staley, P.E., PTOE, RSP, Director of Public Works Janet Lundquist, Deputy Director of Public Works
AGENCY/DEPARTMENT: Public Works
HEARD AT STUDY SESSION ON: N/A
AUTHORIZATION TO MOVE FORWARD:   YES   NO
<b>RECOMMENDED ACTION:</b> That the Board of County Commissioners accepts the Special Warranty Deed for the acquisition of property needed for road right-of-way.

### **BACKGROUND:**

Adams County is in the process of acquiring right-of-way along the Broadway Street-Conifer Road corridor from U.S. Highway 36 to 84<sup>th</sup> Avenue for the Miscellaneous Concrete and ADA Ramps Project. The intention of this Project is to identify and improve the overall mobility and accessibility of maturing neighborhoods with ADA accessibility connectivity including ADA-compliant sidewalks and the addition of ADA pedestrian ramps. The attached resolution allows Adams County to accept the Special Warranty Deed.

### **AGENCIES, DEPARTMENTS OR OTHER OFFICES INVOLVED:**

Adams County Public Works, Office of the County Attorney and Adams County Board of County Commissioners.

### **ATTACHED DOCUMENTS:**

Draft resolution Special Warranty Deed Planning Commission resolution

Revised 06/2016 Page 1 of 2

### **FISCAL IMPACT:**

Please check if there is no fiscal section below.	impact ⊠. If	there is fisc	al impact, pl	ease fully com	plete the
Fund:					
Cost Center:					
		ŗ			
			Object Account	Subledger	Amount
Current Budgeted Revenue:					
Additional Revenue not included in	Current Budge	t:			
<b>Total Revenues:</b>					
				-	
			Object Account	Subledger	Amount
Current Budgeted Operating Expen	diture:				
Add'l Operating Expenditure not included in Current Budget:					
Current Budgeted Capital Expendit	ure:				
Add'l Capital Expenditure not inclu	ded in Current l	Budget:			
<b>Total Expenditures:</b>				_	
				•	
New FTEs requested:	☐ YES	⊠ NO			
Future Amendment Needed:	☐ YES	⊠ NO			
<b>Additional Note:</b>					

Revised 06/2016 Page 2 of 2

## BOARD OF COUNTY COMMISSIONERS FOR ADAMS COUNTY, STATE OF COLORADO

### RESOLUTION ACCEPTING SPECIAL WARRANTY DEED CONVEYING PROPERTY FROM JUAN M. URIBE TO ADAMS COUNTY FOR ROAD RIGHT-OF-WAY

WHEREAS, Adams County is in the process of acquiring right-of-way for the Miscellaneous Concrete and ADA Ramps Project along the Broadway Street-Conifer Road corridor from U.S. Highway 36 to 84<sup>th</sup> Avenue ("Project"); and,

WHEREAS, this right-of-way parcel is from property at 81 Marigold Drive, located in the Southeast Quarter of Section 27, Township 2 South, Range 68 West of the 6<sup>th</sup> Principal Meridian, County of Adams, State of Colorado and is owned by Juan M. Uribe, ("Parcel"); and,

WHEREAS, Adams County requires ownership of the Parcel for construction of the Project; and,

WHEREAS, Juan M. Uribe has executed a Special Warranty Deed to convey the Parcel for road right-of-way purposes for Marigold Drive that complies with County standards and will benefit the citizens of Adams County; and,

WHEREAS, at a regular meeting of the Planning Commission for Adams County, Colorado, held at the County Government Center in Brighton on Thursday the 24<sup>th</sup> day of February, 2022, the Planning Commission recommended that the Board of County Commissioners accept said Special Warranty Deed.

NOW, THEREFORE, BE IT RESOLVED by the Board of County Commissioners, County of Adams, State of Colorado, that the Special Warranty Deed from Juan M. Uribe, a copy of which is attached hereto and incorporated herein by this reference, be and hereby is accepted.

	SPECIAL WARRA	ANTY DEED
THIS DEED, dated this	day of	2021, between JUAN M. URIBE, whose
address is 81 Marigold Drive, Den	iver, Colorado 80221, gra	intor(s), and THE COUNTY OF ADAMS, State of
Colorado, whose legal address is 4	430 South Adams County	Parkway, Brighton, Colorado 80601 of the County of
Adams and State of Colorado, grant	tee(s):	
WITNESS, that the grantor(s),	for and in consideration of	f the sum of FOUR HUNDRED NINETY-FIVE AND
NO/100 DOLLARS (\$495.00), and	i other good and valuable	consideration, the receipt and sufficiency of which is
convey and confirm, unto the gran	ntee(s), its successors and	veyed, and by these presents doth grant, bargain, sell, I assigns forever, all the real property, together with the fadams, State of Colorado, described as follows:
Legal description as set forth in	Exhibit "A" attached here	eto and incorporated herein by this reference.
Aller Innocessia for advantage In	Court of the total of heart of	COLAG : - LID :

Also known by street and number as: being a portion of 81 Marigold Drive

Assessor's schedule or parcel number: part of 0-1719-27-3-17-005

TOGETHER with all and singular the hereditaments and appurtenances thereto belonging, or in anywise appertaining, the reversion and reversions, remainder and remainders, rents, issues and profits thereof, and all the estate, right, title, interest, claim and demand whatsoever of the grantor(s), either in law or equity, of, in and to the above bargained premises, with the hereditaments and appurtenances;

TO HAVE AND TO HOLD the said premises above bargained and described, with the appurtenances, unto the grantee(s), its successors and assigns forever. The grantor(s), for itself, its successors and assigns, do covenant, grant, bargain and agree to and with the grantee(s), its successors and assigns, does covenant, and agree that it shall and will WARRANT AND FOREVER DEFEND the above bargained premises in the quiet and peaceable possession of the grantee(s), its successors and assigns, against all and every person or persons lawfully claiming the whole or any part thereof, by, through or under grantor(s), except and subject to matters of record, and except interests of record.

IN WITNESS WHEREOF, the grantor(s) have executed this deed on the date set forth above.

JUAN M. URIBE

STATE OF Colorado County of Adams

The foregoing instrument was acknowledged before me this 17 day of September 2021, by JUAN M. URIBE.

Witness my hand and official seal.

My commission expires: June 30,2025

AYLIN VIDAL ARMENTA NOTARY PUBLIC STATE OF COLORADO

NOTARY ID 20214025975 COMMISSION EXPIRES JUNE 30, 2025

Notary Public

Name and Address of Person Creating Newly Created Legal Description (§38-35-106.5, C.R.S.)

### **EXHIBIT "A"**

### **DEED FROM JUAN M URIBE** TO TO THE COUNTY OF ADAMS, STATE OF COLORADO

### Legal Description

A parcel of land being a portion of Lot 5, Block 33 of the SHERRELWOOD ESTATES FILING NO. 5, a Subdivision recorded on October 19, 1959 in File No. 10 Map 342 Reception No. 594560 in the Office of the Clerk and Recorder of Adams County, Colorado, located in the Southeast Quarter of Section 27, Township 2 South, Range 68 West of the 6th Principal Meridian, County of Adams, State of Colorado, being more particularly described as follows:

All bearings are grid bearings of the Colorado State Plane Coordinate System North Zone, North American Datum of 1983 and based on the assumption that the line from the range point at the intersection of Dawson (aka Dakin) St. and Linda Lane, being a found 1" rebar with no cap in a range box and the easterly most corner of Tract A Block 28 SHERRELWOOD ESTATES FILING NO. 1 being a found #4 rebar with no cap bears South 72°55'09" East.

Commencing at said range point at the intersection of Dakin St. and Linda Lane; THENCE North 22°07'33" East a distance of 3203.20 feet to the Southwest Corner of said Lot 5, being the Point of Beginning.

THENCE North 00°00'37" East along the westerly of said Lot a distance of 6.00 feet;

THENCE leaving said westerly line South 39°47'58" East a distance of 7.81 feet to a point on the southerly line of said Lot 5:

THENCE North 90°00'00" West along the southerly line of said Lot 5 a distance of 5.00 feet to the Point of Beginning.

Containing 15 square feet, more or less.

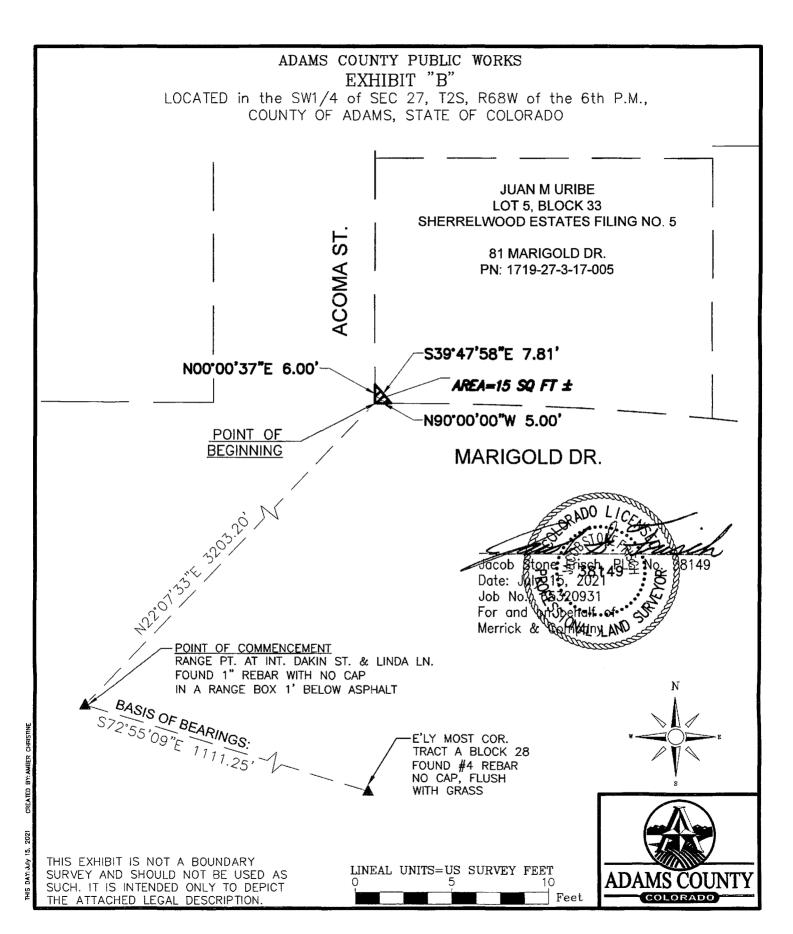
Legal description prepared by:

For and on well of Merricl 5970 Greenwood Plaza Blvd., Green

38149e: 五條

NOTE:

Exhibit "B" attached and hereby made a part thereof. Subdivision base map and ownership data provided by Adams County Public Works.



#### **AGENDA ITEM**

## PLANNING COMMISSION FOR ADAMS COUNTY, STATE OF COLORADO

# RESOLUTION RECOMMENDING ACCEPTANCE OF A SPECIAL WARRANTY DEED FROM JUAN M. URIBE TO ADAMS COUNTY FOR RIGHT-OF-WAY PURPOSES

At the regular meeting for the Planning Commission for Adams County, Colorado, held at County Government Center in Brighton on Thursday the 24th day of February, 2022, the following proceedings and others were had and done, to wit:

WHEREAS, the Adams County Planning Commission has considered the advisability of acceptance by the Board of County Commissioners of a Special Warranty Deed from Juan M. Uribe for right-of-way purposes on the following described land to wit:

Legal description as set forth in Exhibit "A" attached hereto and incorporated herein by this reference.

WHEREAS, this Special Warranty Deed is in conjunction with the Miscellaneous Concrete and ADA Ramps Project along the Broadway Street-Conifer Road corridor from U.S. Highway 36 to 84<sup>th</sup> Avenue, located in the Southeast Quarter of Section 27, Township 2 South, Range 68 West of the 6<sup>th</sup> Principal Meridian, County of Adams, State of Colorado.

NOW, THEREFORE, BE IT RESOLVED, that the Adams County Planning Commission recommends to the Board of County Commissioners that said Special Warranty Deed from Juan M. Uribe be accepted by the Board of County Commissioners.

Upon a motion duly made and seconded, the foregoing resolution was adopted.

I, <u>John F. Dorriest</u>, Chairperson/Acting Chairperson of the Adams County Planning Commission do hereby certify that the annexed foregoing resolution is a true and correct record of the proceedings of the Adams County Planning Commission.

Chairperson/Acting Chairperson Adams County Planning Commission



### PUBLIC HEARING AGENDA ITEM

DATE OF PUBLIC HEARING: August 2, 2022
<b>SUBJECT:</b> Resolution accepting Warranty Deed conveying property from George Wilson and Sandra G. Skinner to Adams County for road right-of-way
FROM: Brian Staley, P.E., PTOE, RSP, Director of Public Works Janet Lundquist, Deputy Director of Public Works
AGENCY/DEPARTMENT: Public Works
HEARD AT STUDY SESSION ON: N/A
AUTHORIZATION TO MOVE FORWARD:  YES  NO
<b>RECOMMENDED ACTION:</b> That the Board of County Commissioners accepts the Warranty Deed for the acquisition of property needed for road right-of-way.

### **BACKGROUND:**

Adams County is in the process of acquiring right-of-way along the Broadway Street-Conifer Road corridor from U.S. Highway 36 to 84<sup>th</sup> Avenue for the Miscellaneous Concrete and ADA Ramps Project. The intention of this Project is to identify and improve the overall mobility and accessibility of maturing neighborhoods with ADA accessibility connectivity including ADA-compliant sidewalks and the addition of ADA pedestrian ramps. The attached resolution allows Adams County to accept the Warranty Deed.

### AGENCIES, DEPARTMENTS OR OTHER OFFICES INVOLVED:

Adams County Public Works, Office of the County Attorney and Adams County Board of County Commissioners.

### **ATTACHED DOCUMENTS:**

Draft resolution Warranty Deed Planning Commission resolution

Revised 06/2016 Page 1 of 2

### **FISCAL IMPACT:**

Please check if there is no fiscal section below.	impact ⊠. If	there is fisc	al impact, pl	ease fully com	plete the
Fund:					
Cost Center:					
		ŗ			
			Object Account	Subledger	Amount
Current Budgeted Revenue:					
Additional Revenue not included in	Current Budge	t:			
<b>Total Revenues:</b>					
				-	
			Object Account	Subledger	Amount
Current Budgeted Operating Expen	diture:				
Add'l Operating Expenditure not included in Current Budget:					
Current Budgeted Capital Expendit	ure:				
Add'l Capital Expenditure not inclu	ded in Current l	Budget:			
<b>Total Expenditures:</b>				_	
				•	
New FTEs requested:	☐ YES	⊠ NO			
Future Amendment Needed:	☐ YES	⊠ NO			
<b>Additional Note:</b>					

Revised 06/2016 Page 2 of 2

## BOARD OF COUNTY COMMISSIONERS FOR ADAMS COUNTY, STATE OF COLORADO

## RESOLUTION ACCEPTING WARRANTY DEED CONVEYING PROPERTY FROM GEORGE WILSON AND SANDRA G. SKINNER TO ADAMS COUNTY FOR ROAD RIGHT-OF-WAY

WHEREAS, Adams County is in the process of acquiring right-of-way for the Miscellaneous Concrete and ADA Ramps Project along the Broadway Street-Conifer Road corridor from U.S. Highway 36 to 84<sup>th</sup> Avenue ("Project"); and,

WHEREAS, this right-of-way parcel is from property at 61 Marigold Drive, located in the Southeast Quarter of Section 27, Township 2 South, Range 68 West of the 6<sup>th</sup> Principal Meridian, County of Adams, State of Colorado and is owned by George Wilson and Sandra G. Skinner, ("Parcel"); and,

WHEREAS, Adams County requires ownership of the Parcel for construction of the Project; and,

WHEREAS, George Wilson and Sandra G. Skinner have executed a Warranty Deed to convey the Parcel for road right-of-way purposes for Marigold Drive that complies with County standards and will benefit the citizens of Adams County; and,

WHEREAS, at a regular meeting of the Planning Commission for Adams County, Colorado, held at the County Government Center in Brighton on Thursday the 28<sup>th</sup> day of April, 2022, the Planning Commission recommended that the Board of County Commissioners accept said Warranty Deed.

NOW, THEREFORE, BE IT RESOLVED by the Board of County Commissioners, County of Adams, State of Colorado, that the Warranty Deed from George Wilson and Sandra G. Skinner, a copy of which is attached hereto and incorporated herein by this reference, be and hereby is accepted.

### WARRANTY DEED

WITNESS, that the grantor(s), for and in consideration of the sum of TWO HUNDRED TEN AND NO/100 DOLLARS (\$210.00), and other good and valuable consideration, the receipt and sufficiency of which is hereby acknowledged, have granted, bargained, sold and conveyed, and by these presents doth grant, bargain, sell, convey and confirm, unto the grantee(s), its successors and assigns forever, all the real property, together with improvements, if any, situate, lying and being in the said County of Adams, State of Colorado, described as follows:

Legal description as set forth in Exhibit "A" attached hereto and incorporated herein by this reference.

Also known by street and number as: being a portion of 61 Marigold Drive Assessor's schedule or parcel number: part of 0-1719-27-3-17-006

**TOGETHER** with all and singular the hereditaments and appurtenances thereto belonging, or in anywise appertaining, the reversion and reversions, remainder and remainders, rents, issues and profits thereof, and all the estate, right, title, interest, claim and demand whatsoever of the grantor(s), either in law or equity, of, in and to the above bargained premises, with the hereditaments and appurtenances;

TO HAVE AND TO HOLD the said premises above bargained and described, with the appurtenances, unto the grantee(s), its successors and assigns forever. The grantor(s), for itself, its successors and assigns, do covenant, grant, bargain and agree to and with the grantee(s), its successors and assigns, that at the time of the ensealing and delivery of these presents, it is well seized of the premises above conveyed, have good, sure, perfect, absolute and indefeasible estate of inheritance, in law, in fee simple, and have good right, full power and authority to grant, bargain, sell and convey the same in manner and form as aforesaid, and that the same are free and clear from all former and other grants, bargains, sales, liens, taxes, assessments, encumbrances and restrictions of whatever kind or nature soever, except interests of record.

The grantor(s) shall and will WARRANT AND FOREVER DEFEND the above bargained premises in the quiet and peaceable possession of the grantee(s), its successors and assigns, against all and every person or persons lawfully claiming the whole or any part thereof.

IN WITNESS WHEREOF, the grantor(s) have executed this deed on the date set forth above.

GEORGE WILSON

SANDRA G. SKINNER

STATE OF Colorado

County of Jefferson

FATIMA RODRIGUEZ

NOTARY PUBLIC

STATE OF COLORADO

NOTARY ID 20204036381

NOTARY ID 20204036381 MY COMMISSION EXPIRES OCTOBER 16, 2024

The foregoing instrument was acknowledged before me this 16th day of November 2, 20 21, by GEORGE WILSON and SANDRA G. SKINNER.

Witness my hand and official seal. My commission expires:

Notary Public

### **EXHIBIT "A"**

# DEED FROM GEORGE WILSON & SANDRA G SKINNER TO TO THE COUNTY OF ADAMS, STATE OF COLORADO

### Legal Description

A parcel of land being a portion of Lot 6, Block 33 of the SHERRELWOOD ESTATES FILING NO. 5, a Subdivision recorded on October 19, 1959 in File No. 10 Map 342 Reception No. 594560 in the Office of the Clerk and Recorder of Adams County, Colorado, located in the Southeast Quarter of Section 27, Township 2 South, Range 68 West of the 6<sup>th</sup> Principal Meridian, County of Adams, State of Colorado, being more particularly described as follows:

All bearings are grid bearings of the Colorado State Plane Coordinate System North Zone, North American Datum of 1983 and based on the assumption that the line from the range point at the intersection of Dawson (aka Dakin) St. and Linda Lane, being a found 1" rebar with no cap in a range box and the easterly most corner of Tract A Block 28 SHERRELWOOD ESTATES FILING NO. 1 being a found #4 rebar with no cap bears South 72°55'09" East.

Commencing at said range point at the intersection of Dakin St. and Linda Lane; THENCE North 25°28'44" East a distance of 3266.46 feet the Southeast Corner of said Lot 6, being the Point of Beginning.

THENCE North 79°03'07" West along the southerly line of said Lot 6 a distance of 5.00 feet; THENCE leaving said southerly line North 47°32'11" East a distance of 8.71 feet to a point on the easterly line of said Lot 6;

THENCE South 12°32'23" West along said easterly line a distance of 7.00 feet to the <u>Point of</u> Beginning.

Containing 17 square feet, more or less.

Legal description prepared by:

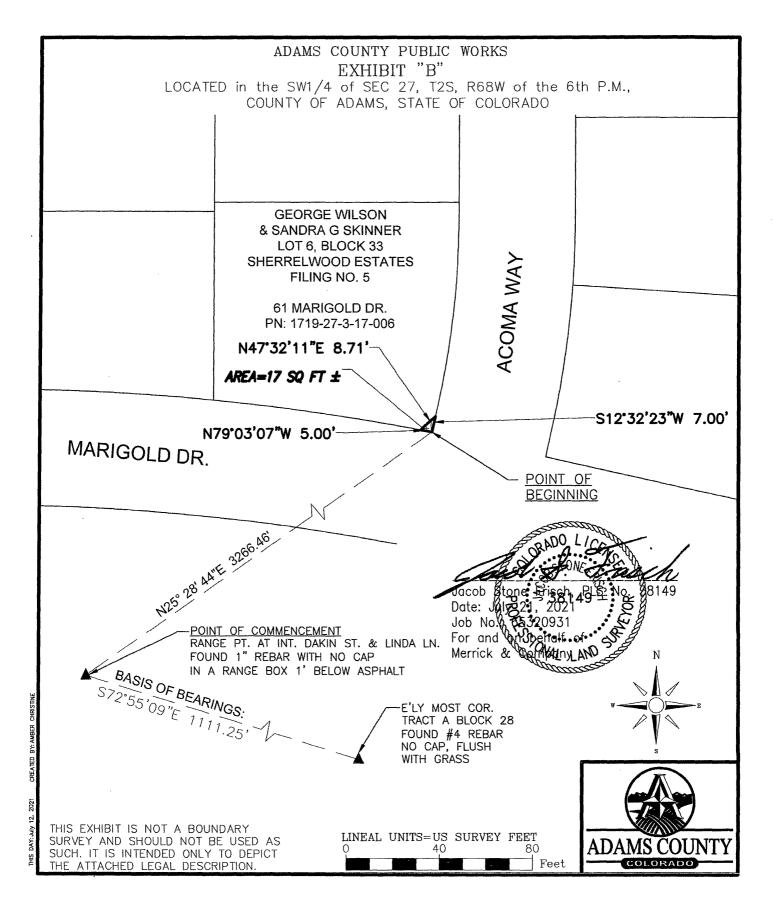
àCob S. Frisch; PLS 38149 ≤ 38149e: £i € 21, 2021

Job No 320931 For and on both of Merrick Company

5970 Greenwood Plaza Blvd., Greenwold William, CO 80111

NOTE:

Exhibit "B" attached and hereby made a part thereof. Subdivision base map and ownership data provided by Adams County Public Works.



### **AGENDA ITEM**

## PLANNING COMMISSION FOR ADAMS COUNTY, STATE OF COLORADO

# RESOLUTION RECOMMENDING ACCEPTANCE OF A WARRANTY DEED FROM GEORGE WILSON AND SANDRA G. SKINNER TO ADAMS COUNTY FOR RIGHT-OF-WAY PURPOSES

At the regular meeting for the Planning Commission for Adams County, Colorado, held at County Government Center in Brighton on Thursday the 28th day of April, 2022, the following proceedings and others were had and done, to wit:

WHEREAS, the Adams County Planning Commission has considered the advisability of acceptance by the Board of County Commissioners of a Warranty Deed from George Wilson and Sandra G. Skinner for right-of-way purposes on the following described land to wit:

Legal description as set forth in Exhibit "A" attached hereto and incorporated herein by this reference.

WHEREAS, this Warranty Deed is in conjunction with the Miscellaneous Concrete and ADA Ramps Project along the Broadway Street-Conifer Road corridor from U.S. Highway 36 to 84<sup>th</sup> Avenue, located in the Southeast Quarter of Section 27, Township 2 South, Range 68 West of the 6<sup>th</sup> Principal Meridian, County of Adams, State of Colorado.

NOW, THEREFORE, BE IT RESOLVED, that the Adams County Planning Commission recommends to the Board of County Commissioners that said Warranty Deed from George Wilson and Sandra G. Skinner be accepted by the Board of County Commissioners.

Upon a motion duly made and seconded, the foregoing resolution was adopted.

I, Asha F. Dest, Chairperson/Acting Chairperson of the Adams County Planning Commission do hereby certify that the annexed foregoing resolution is a true and correct record of the proceedings of the Adams County Planning Commission.

Chairperson/Acting Chairperson

Adams County Planning Commission



### PUBLIC HEARING AGENDA ITEM

DATE OF PUBLIC HEARING: August 2, 2022
<b>SUBJECT:</b> Resolution accepting Warranty Deed conveying property from The Angelina Helen Lucero Trust Dated January 8, 2009, to Adams County for road right-of-way
FROM: Brian Staley, P.E., PTOE, RSP, Director of Public Works Janet Lundquist, Deputy Director of Public Works
AGENCY/DEPARTMENT: Public Works
HEARD AT STUDY SESSION ON: N/A
AUTHORIZATION TO MOVE FORWARD:  YES  NO
<b>RECOMMENDED ACTION:</b> That the Board of County Commissioners accepts the Warranty Deed for the acquisition of property needed for road right-of-way.

### **BACKGROUND**:

Adams County is in the process of acquiring right-of-way along the Broadway Street-Conifer Road corridor from U.S. Highway 36 to 84<sup>th</sup> Avenue for the Miscellaneous Concrete and ADA Ramps Project. The intention of this Project is to identify and improve the overall mobility and accessibility of maturing neighborhoods with ADA accessibility connectivity including ADA-compliant sidewalks and the addition of ADA pedestrian ramps. The attached resolution allows Adams County to accept the Warranty Deed.

### AGENCIES, DEPARTMENTS OR OTHER OFFICES INVOLVED:

Adams County Public Works, Office of the County Attorney and Adams County Board of County Commissioners.

### **ATTACHED DOCUMENTS:**

Draft resolution Warranty Deed Planning Commission resolution

Revised 06/2016 Page 1 of 2

### **FISCAL IMPACT:**

Please check if there is no fiscal section below.	impact ⊠. If	there is fisc	al impact, pl	ease fully com	plete the
Fund:					
Cost Center:					
		ŗ			
			Object Account	Subledger	Amount
Current Budgeted Revenue:					
Additional Revenue not included in	Current Budge	t:			
<b>Total Revenues:</b>					
				-	
			Object Account	Subledger	Amount
Current Budgeted Operating Expen	diture:				
Add'l Operating Expenditure not included in Current Budget:					
Current Budgeted Capital Expendit	ure:				
Add'l Capital Expenditure not inclu	ded in Current l	Budget:			
<b>Total Expenditures:</b>				_	
				•	
New FTEs requested:	☐ YES	⊠ NO			
Future Amendment Needed:	☐ YES	⊠ NO			
<b>Additional Note:</b>					

Revised 06/2016 Page 2 of 2

## BOARD OF COUNTY COMMISSIONERS FOR ADAMS COUNTY, STATE OF COLORADO

RESOLUTION ACCEPTING WARRANTY DEED CONVEYING PROPERTY FROM THE ANGELINA HELEN LUCERO TRUST DATED JANUARY 8, 2009, TO ADAMS COUNTY FOR ROAD RIGHT-OF-WAY

WHEREAS, Adams County is in the process of acquiring right-of-way for the Miscellaneous Concrete and ADA Ramps Project along the Broadway Street-Conifer Road corridor from U.S. Highway 36 to 84<sup>th</sup> Avenue ("Project"); and,

WHEREAS, this right-of-way parcel is from property at 8298 Elati Street, located in the Southwest Quarter of Section 27, Township 2 South, Range 68 West of the 6<sup>th</sup> Principal Meridian, County of Adams, State of Colorado and is owned by The Angelina Helen Lucero Trust, dated January 8, 2009, ("Parcel"); and,

WHEREAS, Adams County requires ownership of the Parcel for construction of the Project; and,

WHEREAS, The Angelina Helen Lucero Trust, dated January 8, 2009, has executed a Warranty Deed to convey the Parcel for road right-of-way purposes for Elati Street that complies with County standards and will benefit the citizens of Adams County; and,

WHEREAS, at a regular meeting of the Planning Commission for Adams County, Colorado, held at the County Government Center in Brighton on Thursday the 24<sup>th</sup> day of February, 2022, the Planning Commission recommended that the Board of County Commissioners accept said Warranty Deed.

NOW, THEREFORE, BE IT RESOLVED by the Board of County Commissioners, County of Adams, State of Colorado, that the Warranty Deed from The Angelina Helen Lucero Trust, dated January 8, 2009, a copy of which is attached hereto and incorporated herein by this reference, be and hereby is accepted.

### WARRANTY DEED

THIS DEED, dated this 22 rd day of September 202, between THE ANGELINA HELEN LUCERO TRUST DATED JANUARY 8, 2009, whose address is 8294 Elati Street, Denver, Colorado 80221, grantor(s), and the COUNTY OF ADAMS, State of Colorado, whose legal address is 4430 South Adams County Parkway, Brighton, Colorado 80601 of the said County of Adams and State of Colorado, grantee(s):

WITNESS, that the grantor(s), for and in consideration of the sum of TWO THOUSAND THIRTY-FIVE AND NO/100 DOLLARS (\$2,035.00), and other good and valuable consideration, the receipt and sufficiency of which is hereby acknowledged, have granted, bargained, sold and conveyed, and by these presents doth grant, bargain, sell, convey and confirm, unto the grantee(s), its successors and assigns forever, all the real property, together with improvements, if any, situate, lying and being in the said County of Adams, State of Colorado, described as follows:

Legal description as set forth in Exhibit "A" attached hereto and incorporated herein by this reference.

Also known by street and number as: being a portion of 8298 Elati Street Assessor's schedule or parcel number: part of 0-1719-27-3-10-025

**TOGETHER** with all and singular the hereditaments and appurtenances thereto belonging, or in anywise appertaining, the reversion and reversions, remainder and remainders, rents, issues and profits thereof, and all the estate, right, title, interest, claim and demand whatsoever of the grantor(s), either in law or equity, of, in and to the above bargained premises, with the hereditaments and appurtenances;

TO HAVE AND TO HOLD the said premises above bargained and described, with the appurtenances, unto the grantee(s), its successors and assigns forever. The grantor(s), for itself, its successors and assigns, do covenant, grant, bargain and agree to and with the grantee(s), its successors and assigns, that at the time of the ensealing and delivery of these presents, it is well seized of the premises above conveyed, have good, sure, perfect, absolute and indefeasible estate of inheritance, in law, in fee simple, and have good right, full power and authority to grant, bargain, sell and convey the same in manner and form as aforesaid, and that the same are free and clear from all former and other grants, bargains, sales, liens, taxes, assessments, encumbrances and restrictions of whatever kind or nature soever, except interests of record.

The grantor(s) shall and will WARRANT AND FOREVER DEFEND the above bargained premises in the quiet and peaceable possession of the grantee(s), its successors and assigns, against all and every person or persons lawfully claiming the whole or any part thereof.

IN WITNESS WHEREOF, the grantor(s) have executed this deed on the date set forth above.

THE ANGELINA HELEN LUCERO TRUST

DATED JANUARY 8, 2009

ANGELINA HELEN LUCERO, TRUSTEE

Angelina A Caccard

STATE OF COLOYADD

MARISSA HILLJE

NOTARY PUBLIC

STATE OF COLORADO

NOTARY ID 20194046420

MY COMMISSION EXPIRES 12/12/2023

The foregoing instrument was acknowledged before me this 22<sup>nd</sup> day of September, 202, by ANGELINA HELEN LUCERO AS TRUSTEE of THE ANGELINA HELEN LUCERO TRUST DATED JANUARY 8, 2009.

Witness my hand and official seal.

My commission expires: |2 |2/2023

Notary Public

### **EXHIBIT "A"**

### DEED FROM THE ANGELINA HELEN LUCERO TRUST TO TO THE COUNTY OF ADAMS, STATE OF COLORADO

### Legal Description

A parcel of land being a portion of Lot 1, Block 3 of the SHERRELWOOD ESTATES FILING NO. 9, a Subdivision recorded on March 29, 1966 in File No. 12 Map 7 Reception No. 182702 in the Office of the Clerk and Recorder of Adams County, Colorado, located in the Southwest Quarter of Section 27, Township 2 South, Range 68 West of the 6<sup>th</sup> Principal Meridian, County of Adams, State of Colorado, being more particularly described as follows:

All bearings are grid bearings of the Colorado State Plane Coordinate System North Zone, North American Datum of 1983 and based on the assumption that the line from the range point at the intersection of Dawson (aka Dakin) St. and Linda Lane, being a found 1" rebar with no cap in a range box and the easterly most corner of Tract A Block 28 SHERRELWOOD ESTATES FILING NO. 1 being a found #4 rebar with no cap bears South 72°55'09" East.

Commencing at said range point at the intersection of Dakin St. and Linda Lane; THENCE North 00°52'33" East a distance of 3898.71 feet the Northwest Corner of said Lot 1, being the Point of Beginning.

THENCE along the northerly line of said Lot 1, along the arc of a curve to the left, having a central angle of 01°59'46", a radius of 445.02 feet, a chord bearing South 78°29'16" East a distance of 15.50 feet, and an arc distance of 15.50 feet;

THENCE leaving said northerly line South 12°30'37" West along a line being 15.50 feet easterly of and parallel with the westerly line of said Lot 1 a distance of 8.27 feet;

THENCE N77°29'23" West a distance of 15.50 feet to a point on said westerly line of Lot 1; THENCE North 12°30'37" East along said westerly line of Lot 1 a distance of 8.00 feet to the Point of Beginning.

Containing 125 square feet, more or less.

Legal description prepared by:

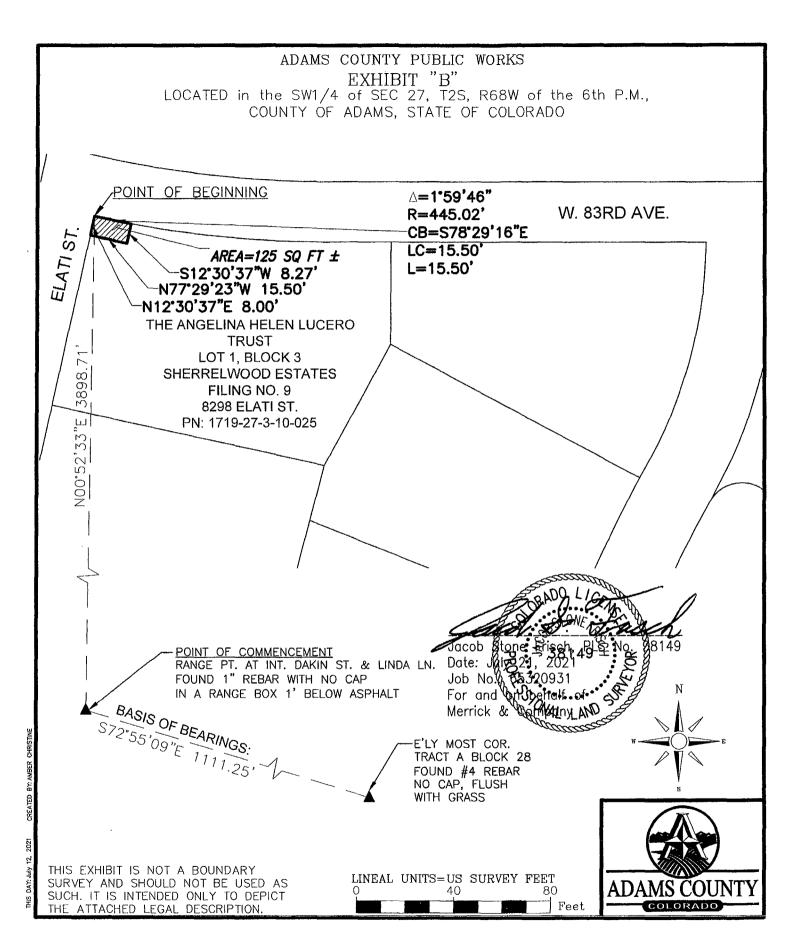
For and on behalf of Merrick as 5970 Greenwood Plaza Blvd., Greenwood Village

3-751-0741

NOTE:

Exhibit "B" attached and hereby made a part thereof.

Subdivision base map and ownership data provided by Adams County Public Works.



### **AGENDA ITEM**

## PLANNING COMMISSION FOR ADAMS COUNTY, STATE OF COLORADO

# RESOLUTION RECOMMENDING ACCEPTANCE OF A WARRANTY DEED FROM THE ANGELINA HELEN LUCERO TRUST DATED JANUARY 8, 2009, TO ADAMS COUNTY FOR RIGHT-OF-WAY PURPOSES

At the regular meeting for the Planning Commission for Adams County, Colorado, held at County Government Center in Brighton on Thursday the 24th day of February, 2022, the following proceedings and others were had and done, to wit:

WHEREAS, the Adams County Planning Commission has considered the advisability of acceptance by the Board of County Commissioners of a Warranty Deed from The Angelina Helen Lucero Trust, dated January 8, 2009, for right-of-way purposes on the following described land to wit:

Legal description as set forth in Exhibit "A" attached hereto and incorporated herein by this reference.

WHEREAS, this Warranty Deed is in conjunction with the Miscellaneous Concrete and ADA Ramps Project along the Broadway Street-Conifer Road corridor from U.S. Highway 36 to 84<sup>th</sup> Avenue, located in the Southwest Quarter of Section 27, Township 2 South, Range 68 West of the 6<sup>th</sup> Principal Meridian, County of Adams, State of Colorado.

NOW, THEREFORE, BE IT RESOLVED, that the Adams County Planning Commission recommends to the Board of County Commissioners that said Warranty Deed from The Angelina Helen Lucero Trust, dated January 8, 2009, be accepted by the Board of County Commissioners.

Upon a motion duly made and seconded, the foregoing resolution was adopted.

I, John F. Dorrest, Chairperson/Acting Chairperson of the Adams County Planning Commission do hereby certify that the annexed foregoing resolution is a true and correct record of the proceedings of the Adams County Planning Commission.

Chairperson/Acting Chairperson Adams County Planning Commission



### PUBLIC HEARING AGENDA ITEM

DATE OF PUBLIC HEARING: August 2, 2022
<b>SUBJECT:</b> Resolution accepting Quitclaim Deed conveying property from Andrew Miller to Adams County for road right-of-way
FROM: Brian Staley, P.E., PTOE, RSP, Director of Public Works Janet Lundquist, Deputy Director of Public Works
AGENCY/DEPARTMENT: Public Works
HEARD AT STUDY SESSION ON: N/A
AUTHORIZATION TO MOVE FORWARD:  YES  NO
<b>RECOMMENDED ACTION:</b> That the Board of County Commissioners accepts the Quitclaim Deed for the acquisition of property needed for road right-of-way.

### **BACKGROUND:**

Adams County is in the process of acquiring right-of-way along the Broadway Street-Conifer Road corridor from U.S. Highway 36 to 84<sup>th</sup> Avenue for the Miscellaneous Concrete and ADA Ramps Project. The intention of this Project is to identify and improve the overall mobility and accessibility of maturing neighborhoods with ADA accessibility connectivity including ADA-compliant sidewalks and the addition of ADA pedestrian ramps. The attached resolution allows Adams County to accept the Quitclaim Deed.

### AGENCIES, DEPARTMENTS OR OTHER OFFICES INVOLVED:

Adams County Public Works, Office of the County Attorney and Adams County Board of County Commissioners.

### **ATTACHED DOCUMENTS:**

Draft resolution Quitclaim Deed Planning Commission resolution

Revised 06/2016 Page 1 of 2

### **FISCAL IMPACT:**

Please check if there is no fiscal section below.	impact ⊠. If	there is fisc	al impact, pl	ease fully com	plete the
Fund:					
Cost Center:					
		ŗ			
			Object Account	Subledger	Amount
Current Budgeted Revenue:					
Additional Revenue not included in	Current Budge	t:			
<b>Total Revenues:</b>					
				-	
			Object Account	Subledger	Amount
Current Budgeted Operating Expen	diture:				
Add'l Operating Expenditure not included in Current Budget:					
Current Budgeted Capital Expendit	ure:				
Add'l Capital Expenditure not inclu	ded in Current l	Budget:			
<b>Total Expenditures:</b>				_	
				•	
New FTEs requested:	☐ YES	⊠ NO			
Future Amendment Needed:	☐ YES	⊠ NO			
<b>Additional Note:</b>					

Revised 06/2016 Page 2 of 2

## BOARD OF COUNTY COMMISSIONERS FOR ADAMS COUNTY, STATE OF COLORADO

### RESOLUTION ACCEPTING QUITCLAIM DEED CONVEYING PROPERTY FROM ANDREW MILLER TO ADAMS COUNTY FOR ROAD RIGHT-OF-WAY

WHEREAS, Adams County is in the process of acquiring right-of-way for the Miscellaneous Concrete and ADA Ramps Project along the Broadway Street-Conifer Road corridor from U.S. Highway 36 to 84<sup>th</sup> Avenue ("Project"); and,

WHEREAS, this right-of-way parcel is from property at 7627 Bannock Street, located in the Northwest Quarter of Section 34, Township 2 South, Range 68 West of the 6<sup>th</sup> Principal Meridian, County of Adams, State of Colorado and is owned by Andrew Miller ("Parcel"); and,

WHEREAS, Adams County requires ownership of the Parcel for construction of the Project; and,

WHEREAS, Andrew Miller has executed a Quitclaim Deed to convey the Parcel for road right-of-way purposes for Bannock Street that complies with County standards and will benefit the citizens of Adams County; and,

WHEREAS, at a regular meeting of the Planning Commission for Adams County, Colorado, held at the County Government Center in Brighton on Thursday the 24<sup>th</sup> day of February, 2022, the Planning Commission recommended that the Board of County Commissioners accept said Quitclaim Deed.

NOW, THEREFORE, BE IT RESOLVED by the Board of County Commissioners, County of Adams, State of Colorado, that the Quitclaim Deed from Andrew Miller, a copy of which is attached hereto and incorporated herein by this reference, be and hereby is accepted.

### QUITCLAIM DEED

THIS DEED, made this 2 day of September, 202, between ANDREW MILLER, grantee, whose legal address is 7627 Bannock Street, Denver, Colorado 80221, County of Adams and State of Colorado, grantor, and The County of Adams, State of Colorado, grantee, whose legal address is 4430 South Adams County Parkway, Brighton, Colorado 80601.

WITNESS, that the grantor, for and in consideration of the sum of THREE HUNDRED EIGHTY-FIVE AND NO/100 DOLLARS (\$385.00), and other good and valuable consideration, the receipt and sufficiency of which is hereby acknowledged, has remised, released, sold and QUITCLAIMED, and by these presents does remise, release, sell and QUITCLAIM unto the grantee, its successors and assigns forever, all the right, title, interest, claim and demand which the grantor has in and to the real property, together with improvements, if any, situate, lying and being in the said County of Adams and State of Colorado, described as follows:

Legal description as set forth is Exhibit "A" attached hereto and incorporated herein by this reference.

Also known by street and number as: 7627 Bannock Street Assessor's schedule or parcel numbers: part of 0-1719-34-2-29-010

TOGETHER with all and singular the hereditaments and appurtenances thereto belonging, or in anywise appertaining, the reversion and reversions, remainder and remainders, rents, issues and profits thereof, and all the estate, right, title, interest, claim and demand whatsoever of the grantor(s), either in law or equity, of, in and to the above bargained premises, with the hereditaments and appurtenances;

TO HAVE AND TO HOLD the same, together with all and singular the appurtenances and privileges thereunto belonging, or in anywise thereunto appertaining, and all the estate, right, title, interest and claim whatsoever of the grantor, either in law or equity, to the only proper use, benefit and behoove of the grantee, its successors and assigns forever.

The singular number shall include the plural, the plural the singular, and the use of any gender shall be applicable to all genders.

IN WITNESS WHEREOF, the grantor has executed this deed on the date set forth above.

STATE OF COLORADO )

County of Adams

The foregoing instrument was acknowledged before me this al day of September 2021. by ANDREW MILLER.

My commission expires: 9/29/2023

Witness my hand and official seal.

SUSAN R. SWARTS NOTARY PUBLIC

Notary Public

STATE OF COLORADO NOTARY ID 20114062737

COMMISSION EXPIRES 09/29/2023

### **EXHIBIT "A"**

### DEED FROM ANDREW MILLER TO TO THE COUNTY OF ADAMS, STATE OF COLORADO

### Legal Description

A parcel of land being a portion of Lot 15, Block 18 of the SHERRELWOOD ESTATES FILING NO. 1, a Subdivision recorded on December 24, 1958 in File No. 10 Map 301 Reception No. 569158 in the Office of the Clerk and Recorder of Adams County, Colorado, located in the Northwest Ouarter of Section 34, Township 2 South, Range 68 West of the 6<sup>th</sup> Principal Meridian, County of Adams, State of Colorado, being more particularly described as follows:

All bearings are grid bearings of the Colorado State Plane Coordinate System North Zone, North American Datum of 1983 and based on the assumption that the line from the range point at the intersection of Dawson (aka Dakin) St. and Linda Lane, being a found 1" rebar with no cap in a range box and the easterly most corner of Tract A Block 28 SHERRELWOOD ESTATES FILING NO. 1 being a found #4 rebar with no cap bears South 72°55'09" East.

Commencing at said range point at the intersection of Dakin St. and Linda Lane: THENCE South 53°31'33" East a distance of 1092.13 feet to the Northeast Corner of said Lot 15, being the Point of Beginning.

Beginning at the Northeast Corner of said Lot 15:

THENCE South 00°19'44" West along the easterly line of said Lot a distance of 8.00 feet; THENCE leaving said easterly line North 44°46'16" West a distance of 11.29 feet to a point on the northerly line of said Lot 15;

THENCE South 89°52'16" East along the northerly line of said Lot 15 a distance of 8.00 feet to the Point of Beginning.

Containing 32 square feet, more or less.

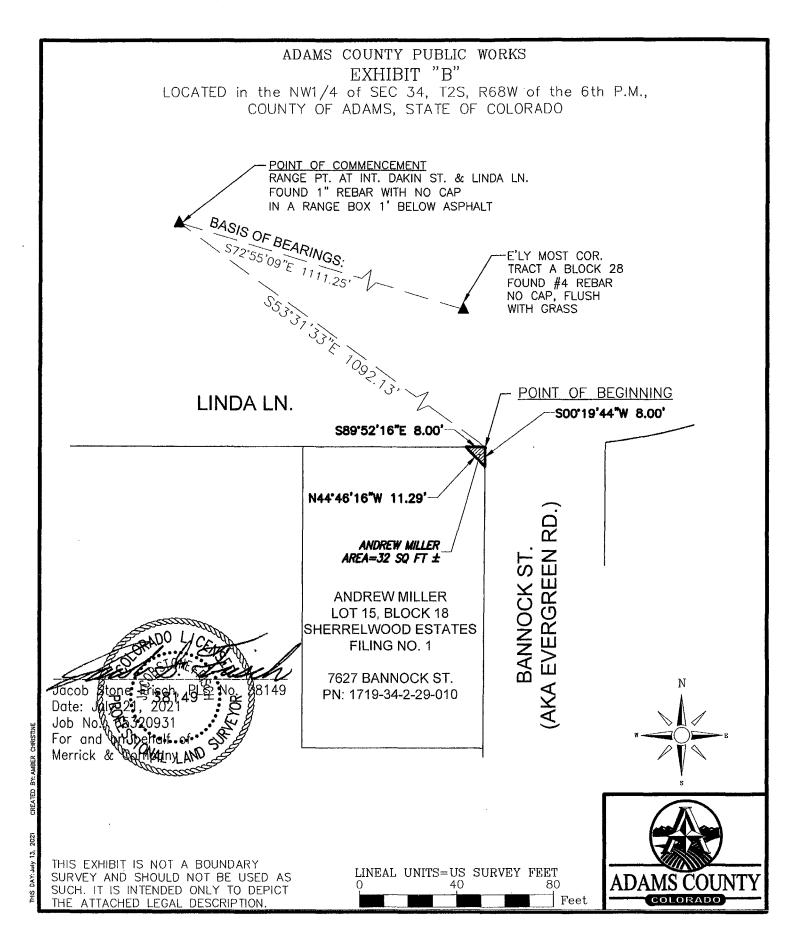
Legal description prepared by:

dacob S. Frisch, Pals 38149 38149 at £ JH 121, 2021 Job Nov: 255320931 For and on ochalf of Merrica Company 5970 Greenwood Plaza Blvd., Greenwood Plaza B

NOTE:

Exhibit "B" attached and hereby made a part thereof.

Subdivision base map and ownership data provided by Adams County Public Works.



#### **AGENDA ITEM**

## PLANNING COMMISSION FOR ADAMS COUNTY, STATE OF COLORADO

## RESOLUTION RECOMMENDING ACCEPTANCE OF A QUITCLAIM DEED FROM ANDREW MILLER TO ADAMS COUNTY FOR RIGHT-OF-WAY PURPOSES

At the regular meeting for the Planning Commission for Adams County, Colorado, held at County Government Center in Brighton on Thursday the 24th day of February, 2022, the following proceedings and others were had and done, to wit:

WHEREAS, the Adams County Planning Commission has considered the advisability of acceptance by the Board of County Commissioners of a Quitclaim Deed from Andrew Miller for right-of-way purposes on the following described land to wit:

Legal description as set forth in Exhibit "A" attached hereto and incorporated herein by this reference.

WHEREAS, this Quitclaim Deed is in conjunction with the Miscellaneous Concrete and ADA Ramps Project along the Broadway Street-Conifer Road corridor from U.S. Highway 36 to 84<sup>th</sup> Avenue, located in the Northwest Quarter of Section 34, Township 2 South, Range 68 West of the 6<sup>th</sup> Principal Meridian, County of Adams, State of Colorado.

NOW, THEREFORE, BE IT RESOLVED, that the Adams County Planning Commission recommends to the Board of County Commissioners that said Quitclaim Deed from Andrew Miller be accepted by the Board of County Commissioners.

Upon a motion duly made and seconded, the foregoing resolution was adopted.

I, John F. Dorrey, Chairperson/Acting Chairperson of the Adams County Planning Commission do hereby certify that the annexed foregoing resolution is a true and correct record of the proceedings of the Adams County Planning Commission.

Chairperson/Acting Chairperson Adams County Planning Commission



### PUBLIC HEARING AGENDA ITEM

DATE OF PUBLIC HEARING: August 2, 2022
<b>SUBJECT:</b> Resolution accepting Special Warranty Deed conveying property from Katherine Goodman to Adams County for road right-of-way
FROM: Brian Staley, P.E., PTOE, RSP, Director of Public Works Janet Lundquist, Deputy Director of Public Works
AGENCY/DEPARTMENT: Public Works
HEARD AT STUDY SESSION ON: N/A
AUTHORIZATION TO MOVE FORWARD:   YES   NO
<b>RECOMMENDED ACTION:</b> That the Board of County Commissioners accepts the Special Warranty Deed for the acquisition of property needed for road right-of-way.

### **BACKGROUND:**

Adams County is in the process of acquiring right-of-way along the Broadway Street-Conifer Road corridor from U.S. Highway 36 to 84<sup>th</sup> Avenue for the Miscellaneous Concrete and ADA Ramps Project. The intention of this Project is to identify and improve the overall mobility and accessibility of maturing neighborhoods with ADA accessibility connectivity including ADA-compliant sidewalks and the addition of ADA pedestrian ramps. The attached resolution allows Adams County to accept the Special Warranty Deed.

### **AGENCIES, DEPARTMENTS OR OTHER OFFICES INVOLVED:**

Adams County Public Works, Office of the County Attorney and Adams County Board of County Commissioners.

### **ATTACHED DOCUMENTS:**

Draft resolution Special Warranty Deed Planning Commission resolution

Revised 06/2016 Page 1 of 2

### **FISCAL IMPACT:**

Please check if there is no fiscal section below.	impact ⊠. If	there is fisc	al impact, pl	ease fully com	plete the
Fund:					
Cost Center:					
		ŗ			
			Object Account	Subledger	Amount
Current Budgeted Revenue:					
Additional Revenue not included in	Current Budge	t:			
<b>Total Revenues:</b>					
				-	
			Object Account	Subledger	Amount
Current Budgeted Operating Expen	diture:				
Add'l Operating Expenditure not included in Current Budget:					
Current Budgeted Capital Expendit	ure:				
Add'l Capital Expenditure not inclu	ded in Current l	Budget:			
<b>Total Expenditures:</b>				_	
				•	
New FTEs requested:	☐ YES	⊠ NO			
Future Amendment Needed:	☐ YES	⊠ NO			
<b>Additional Note:</b>					

Revised 06/2016 Page 2 of 2

## BOARD OF COUNTY COMMISSIONERS FOR ADAMS COUNTY, STATE OF COLORADO

### RESOLUTION ACCEPTING SPECIAL WARRANTY DEED CONVEYING PROPERTY FROM KATHERINE GOODMAN TO ADAMS COUNTY FOR ROAD RIGHT-OF-WAY

WHEREAS, Adams County is in the process of acquiring right-of-way for the Miscellaneous Concrete and ADA Ramps Project along the Broadway Street-Conifer Road corridor from U.S. Highway 36 to 84<sup>th</sup> Avenue ("Project"); and,

WHEREAS, this right-of-way parcel is from property at 8348 Cherokee Street, located in the Southwest Quarter of Section 27, Township 2 South, Range 68 West of the 6<sup>th</sup> Principal Meridian, County of Adams, State of Colorado and is owned by Katherine Goodman ("Parcel"); and,

WHEREAS, Adams County requires ownership of the Parcel for construction of the Project; and,

WHEREAS, Katherine Goodman has executed a Special Warranty Deed to convey the Parcel for road right-of-way purposes for Cherokee Street that complies with County standards and will benefit the citizens of Adams County; and,

WHEREAS, at a regular meeting of the Planning Commission for Adams County, Colorado, held at the County Government Center in Brighton on Thursday the 24<sup>th</sup> day of February, 2022, the Planning Commission recommended that the Board of County Commissioners accept said Special Warranty Deed.

NOW, THEREFORE, BE IT RESOLVED by the Board of County Commissioners, County of Adams, State of Colorado, that the Special Warranty Deed from Katherine Goodman, a copy of which is attached hereto and incorporated herein by this reference, be and hereby is accepted.

### SPECIAL WARRANTY DEED

day of Sepember 2021, between KATHERINE GOODMAN, THIS DEED, dated this whose address is 8348 Cherokee Street, Denver, Colorado 80221, grantor(s), and THE COUNTY OF ADAMS, State of Colorado, whose legal address is 4430 South Adams County Parkway, Brighton, Colorado 80601 of the County of Adams and State of Colorado, grantee(s):

WITNESS, that the grantor(s), for and in consideration of the sum of TWO HUNDRED AND NO/100 DOLLARS (\$200.00), and other good and valuable consideration, the receipt and sufficiency of which is hereby acknowledged, have granted, bargained, sold and conveyed, and by these presents doth grant, bargain, sell, convey and confirm, unto the grantee(s), its successors and assigns forever, all the real property, together with improvements, if any, situate, lying and being in the said County of Adams, State of Colorado, described as follows:

Legal description as set forth in Exhibit "A" attached hereto and incorporated herein by this reference.

Also known by street and number as: being a portion of 8348 Cherokee Street

Assessor's schedule or parcel number: part of 0-1719-27-3-02-005

TOGETHER with all and singular the hereditaments and appurtenances thereto belonging, or in anywise appertaining, the reversion and reversions, remainder and remainders, rents, issues and profits thereof, and all the estate, right, title, interest, claim and demand whatsoever of the grantor(s), either in law or equity, of, in and to the above bargained premises, with the hereditaments and appurtenances;

TO HAVE AND TO HOLD the said premises above bargained and described, with the appurtenances, unto the grantee(s), its successors and assigns forever. The grantor(s), for itself, its successors and assigns, do covenant, grant, bargain and agree to and with the grantee(s), its successors and assigns, does covenant, and agree that it shall and will WARRANT AND FOREVER DEFEND the above bargained premises in the quiet and peaceable possession of the grantee(s), its successors and assigns, against all and every person or persons lawfully claiming the whole or any part thereof, by, through or under grantor(s), except and subject to matters of record, and except interests of record.

IN WITNESS WHEREOF, the grantor(s) have executed this deed on the date set forth above.

KATHERINE GOODMAN

STATE OF 10 Drado County of Adams

MY COMMISSION EXP The foregoing instrument was acknowledged before me this

KATHERINE GOODMAN.

Witness my hand and official seal. My commission expires:

12/12/2023

MARISSA HILLJE NOTARY PUBLIC STATE OF COLORADO NOTARY ID 20194046420

Notary Public

Name and Address of Person Creating Newly Created Legal Description (§38-35-106.5, C.R.S.)

### **EXHIBIT "A"**

# DEED FROM KATHERINE GOODMAN TO TO THE COUNTY OF ADAMS, STATE OF COLORADO

### Legal Description

A parcel of land being a portion of Lot 5, Block 5 of the SHERRELWOOD ESTATES FILING NO. 7, a Subdivision recorded on February 24, 1960 in File No. 10 Map 352 Reception No. 602722 in the Office of the Clerk and Recorder of Adams County, Colorado, located in the Southwest Quarter of Section 27, Township 2 South, Range 68 West of the 6<sup>th</sup> Principal Meridian, County of Adams, State of Colorado, being more particularly described as follows:

All bearings are grid bearings of the Colorado State Plane Coordinate System North Zone, North American Datum of 1983 and based on the assumption that the line from the range point at the intersection of Dawson (aka Dakin) St. and Linda Lane, being a found 1" rebar with no cap in a range box and the easterly most corner of Tract A Block 28 SHERRELWOOD ESTATES FILING NO. 1 being a found #4 rebar with no cap bears South 72°55'09" East.

Commencing at said range point at the intersection of Dakin St. and Linda Lane; THENCE North 09°02'32" East a distance of 3987.16 feet the Southwest Corner of said Lot 5, being the Point of Beginning.

THENCE North 00°00'37" East along the westerly line of said Lot a distance of 4.00 feet; THENCE leaving said westerly line South 60°14'41" East a distance of 8.06 feet to a point on the southerly line of said Lot 5;

THENCE North 89°59'23" West along the southerly line of said Lot 5 a distance of 7.00 feet to the <u>Point of Beginning</u>.

Containing 14 square feet, more or less.

Legal description prepared by:

b S. Frischig PLS 38149 30 49: Jan 5 2021

Job No. \$5,20931

5970 Greenwood Plaza Blvd., Greenwo

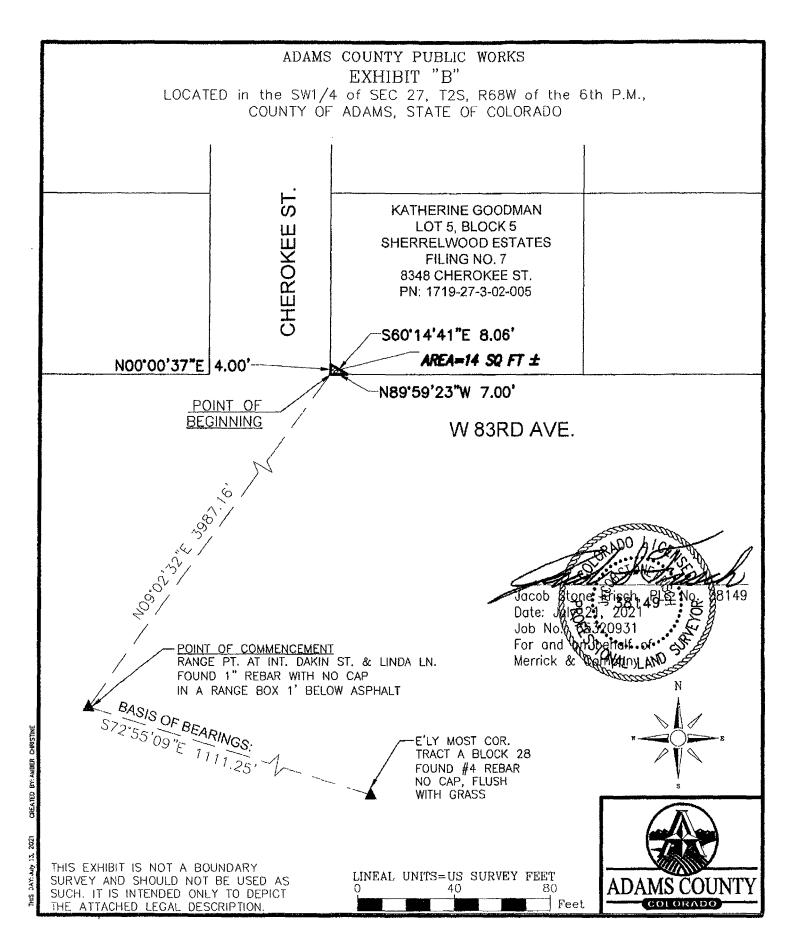
For and on behalt of Merrick & Company aza Blvd., Green and Walage CO 80111

303-751-0741

NOTE:

Exhibit "B" attached and hereby made a part thereof.

Subdivision base map and ownership data provided by Adams County Public Works.



### **AGENDA ITEM**

### PLANNING COMMISSION FOR ADAMS COUNTY, STATE OF COLORADO

### RESOLUTION RECOMMENDING ACCEPTANCE OF A SPECIAL WARRANTY DEED FROM KATHERINE GOODMAN TO ADAMS COUNTY FOR RIGHT-OF-WAY PURPOSES

At the regular meeting for the Planning Commission for Adams County, Colorado, held at County Government Center in Brighton on Thursday the 24th day of February, 2022, the following proceedings and others were had and done, to wit:

WHEREAS, the Adams County Planning Commission has considered the advisability of acceptance by the Board of County Commissioners of a Special Warranty Deed from Katherine Goodman for right-of-way purposes on the following described land to wit:

Legal description as set forth in Exhibit "A" attached hereto and incorporated herein by this reference.

WHEREAS, this Special Warranty Deed is in conjunction with the Miscellaneous Concrete and ADA Ramps Project along the Broadway Street-Conifer Road corridor from U.S. Highway 36 to 84th Avenue, located in the Southwest Quarter of Section 27, Township 2 South, Range 68 West of the 6<sup>th</sup> Principal Meridian, County of Adams, State of Colorado.

NOW, THEREFORE, BE IT RESOLVED, that the Adams County Planning Commission recommends to the Board of County Commissioners that said Special Warranty Deed from Katherine Goodman be accepted by the Board of County Commissioners.

Upon a motion duly made and seconded, the foregoing resolution was adopted.

I, John F. D. Piest, Chairperson/Acting Chairperson of the Adams County Planning Commission do hereby certify that the annexed foregoing resolution is a true and correct record of the proceedings of the Adams County Planning Commission.

Chairperson/Acting Chairperson

Adams County Planning Commission



### PUBLIC HEARING AGENDA ITEM

DATE OF PUBLIC HEARING: August 2, 2022
<b>SUBJECT:</b> Resolution accepting Special Warranty Deed conveying property from Manuela O. Cocoa and Francisca Cocoa to Adams County for road right-of-way
FROM: Brian Staley, P.E., PTOE, RSP, Director of Public Works Janet Lundquist, Deputy Director of Public Works
AGENCY/DEPARTMENT: Public Works
HEARD AT STUDY SESSION ON: N/A
AUTHORIZATION TO MOVE FORWARD:  YES NO
<b>RECOMMENDED ACTION:</b> That the Board of County Commissioners accepts the Special Warranty Deed for the acquisition of property needed for road right-of-way.

### **BACKGROUND:**

Adams County is in the process of acquiring right-of-way along the Broadway Street-Conifer Road corridor from U.S. Highway 36 to 84<sup>th</sup> Avenue for the Miscellaneous Concrete and ADA Ramps Project. The intention of this Project is to identify and improve the overall mobility and accessibility of maturing neighborhoods with ADA accessibility connectivity including ADA-compliant sidewalks and the addition of ADA pedestrian ramps. The attached resolution allows Adams County to accept the Special Warranty Deed.

### **AGENCIES, DEPARTMENTS OR OTHER OFFICES INVOLVED:**

Adams County Public Works, Office of the County Attorney and Adams County Board of County Commissioners.

### **ATTACHED DOCUMENTS:**

Draft resolution Special Warranty Deed Planning Commission resolution

Revised 06/2016 Page 1 of 2

#### **FISCAL IMPACT:**

Please check if there is no fiscal section below.	impact ⊠. If	there is fisc	al impact, pl	ease fully com	plete the
Fund:					
Cost Center:					
		ŗ			
			Object Account	Subledger	Amount
Current Budgeted Revenue:					
Additional Revenue not included in	Current Budge	t:			
<b>Total Revenues:</b>					
				-	
			Object Account	Subledger	Amount
Current Budgeted Operating Expen	diture:				
Add'l Operating Expenditure not included in Current Budget:					
Current Budgeted Capital Expenditure:					
Add'l Capital Expenditure not included in Current Budget:					
<b>Total Expenditures:</b>				_	
				•	
New FTEs requested:	☐ YES	⊠ NO			
Future Amendment Needed:	☐ YES	⊠ NO			
Additional Note:					

Revised 06/2016 Page 2 of 2

## BOARD OF COUNTY COMMISSIONERS FOR ADAMS COUNTY, STATE OF COLORADO

## RESOLUTION ACCEPTING SPECIAL WARRANTY DEED CONVEYING PROPERTY FROM MANUELA O. COCOA AND FRANCISCA COCOA TO ADAMS COUNTY FOR ROAD RIGHT-OF-WAY

WHEREAS, Adams County is in the process of acquiring right-of-way for the Miscellaneous Concrete and ADA Ramps Project along the Broadway Street-Conifer Road corridor from U.S. Highway 36 to 84<sup>th</sup> Avenue ("Project"); and,

WHEREAS, this right-of-way parcel is from property at 8299 Cherokee Street, located in the Southwest Quarter of Section 27, Township 2 South, Range 68 West of the 6<sup>th</sup> Principal Meridian, County of Adams, State of Colorado and is owned by Manuela O. Cocoa and Francisca Cocoa ("Parcel"); and,

WHEREAS, Adams County requires ownership of the Parcel for construction of the Project; and,

WHEREAS, Manuela O. Cocoa and Francisca Cocoa have executed a Special Warranty Deed to convey the Parcel for road right-of-way purposes for Cherokee Street that complies with County standards and will benefit the citizens of Adams County; and,

WHEREAS, at a regular meeting of the Planning Commission for Adams County, Colorado, held at the County Government Center in Brighton on Thursday the 28<sup>th</sup> day of April, 2022, the Planning Commission recommended that the Board of County Commissioners accept said Special Warranty Deed.

NOW, THEREFORE, BE IT RESOLVED by the Board of County Commissioners, County of Adams, State of Colorado, that the Special Warranty Deed from Manuela O. Cocoa and Francisca Cocoa, a copy of which is attached hereto and incorporated herein by this reference, be and hereby is accepted.

#### SPECIAL WARRANTY DEED

day of NOV fm r 207, between MANUELA O. COCOA AND THIS DEED, dated this FRANCISCA COCOA, whose address is 8299 Cherokee Street, Denver, Colorado 80221, grantor(s), and THE COUNTY OF ADAMS, State of Colorado, whose legal address is 4430 South Adams County Parkway, Brighton, Colorado 80601 of the County of Adams and State of Colorado, grantee(s):

WITNESS, that the grantor(s), for and in consideration of the sum of SIX HUNDRED FORTY-FIVE AND NO/100 DOLLARS (\$645.00), and other good and valuable consideration, the receipt and sufficiency of which is hereby acknowledged, have granted, bargained, sold and conveyed, and by these presents doth grant, bargain, sell, convey and confirm, unto the grantee(s), its successors and assigns forever, all the real property, together with improvements, if any, situate, lying and being in the said County of Adams, State of Colorado, described as follows:

Legal description as set forth in Exhibit "A" attached hereto and incorporated herein by this reference.

Also known by street and number as: being a portion of 8299 Cherokee Street

Assessor's schedule or parcel number: part of 0-1719-27-3-12-020

TOGETHER with all and singular the hereditaments and appurtenances thereto belonging, or in anywise appertaining, the reversion and reversions, remainder and remainders, rents, issues and profits thereof, and all the estate, right, title, interest, claim and demand whatsoever of the grantor(s), either in law or equity, of, in and to the above bargained premises, with the hereditaments and appurtenances;

TO HAVE AND TO HOLD the said premises above bargained and described, with the appurtenances, unto the grantee(s), its successors and assigns forever. The grantor(s), for itself, its successors and assigns, do covenant, grant, bargain and agree to and with the grantee(s), its successors and assigns, does covenant, and agree that it shall and will WARRANT AND FOREVER DEFEND the above bargained premises in the quiet and peaceable possession of the grantee(s), its successors and assigns, against all and every person or persons lawfully claiming the whole or any part thereof, by, through or under grantor(s), except and subject to matters of record, and except interests of record.

IN WITNESS WHEREOF, the grantor(s) have executed this deed on the date set forth above.

FRANCISCA COCOA MANUELA O, COCOA STATE OF County of Helan The foregoing instrument was acknowledged before me this day of November 20 2 by MANUELA O. COCOA and FRANCISCA COCOA. Witness my hand and official seal. My commission expires: anually 122025

SANDY ALEJANDRA TORRES ESPINO

Notary Public

Name and Address of Person Creating Newly Created Legal Description 1887 1165 PUBLIC STATE OF COLORADO

NOTARY ID 20164048092

No. 932. Rev. 3-98. WARRANTY DEED (For MOTO GAMMALS SIDALEX BIRES JANUARY 12, 2025

#### **EXHIBIT "A"**

#### DEED FROM MANUELA O & FRANCISCO COCOA TO TO THE COUNTY OF ADAMS, STATE OF COLORADO

#### Legal Description

A parcel of land being a portion of Lot 20, Block 2 of the SHERRELWOOD ESTATES FILING NO. 7, a Subdivision recorded on February 24, 1960 in File No. 10 Map 352 Reception No. 602722 in the Office of the Clerk and Recorder of Adams County, Colorado, located in the Southwest Quarter of Section 27, Township 2 South, Range 68 West of the 6<sup>th</sup> Principal Meridian, County of Adams, State of Colorado, being more particularly described as follows:

All bearings are grid bearings of the Colorado State Plane Coordinate System North Zone, North American Datum of 1983 and based on the assumption that the line from the range point at the intersection of Dawson (aka Dakin) St. and Linda Lane, being a found 1" rebar with no cap in a range box and the easterly most corner of Tract A Block 28 SHERRELWOOD ESTATES FILING NO. 1 being a found #4 rebar with no cap bears South 72°55'09" East.

<u>Commencing</u> at said range point at the intersection of Dakin St. and Linda Lane; THENCE North 08°26'13" East a distance of 3930.15 feet to the Northeast Corner of said Lot 20, being the <u>Point of Beginning</u>.

THENCE South 00°00'37" West along the easterly line of said Lot 20 a distance of 7.00 feet; THENCE leaving said easterly line North 44°59'23" West a distance of 9.90 feet to a point on the northerly line of said Lot 20;

THENCE South 89°59'23" East along said northerly line of Lot 20 a distance of 7.00 feet to the <u>Point of Beginning.</u>

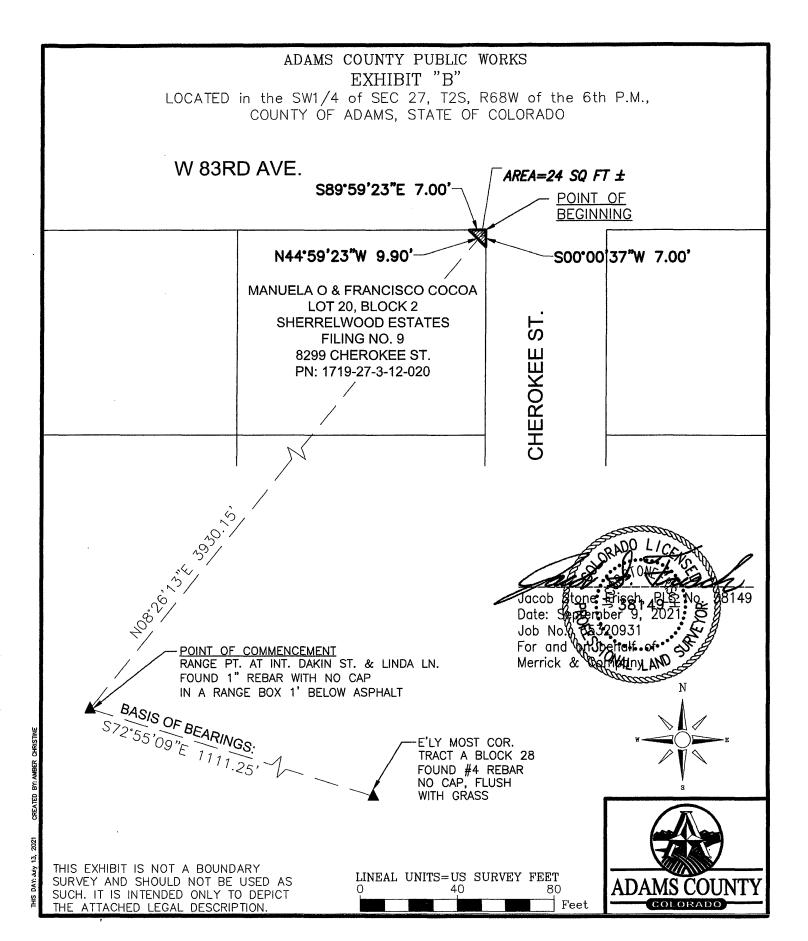
Containing 24 square feet, more or less.

Legal description prepared by:

For and on behalf of Mercel & Company
5970 Greenwood Plaza Blvd., Greenwood Plaza Blvd., Greenwood Plaza Blvd.

NOTE:

Exhibit "B" attached and hereby made a part thereof. Subdivision base map and ownership data provided by Adams County Public Works.



#### AGENDA ITEM

#### PLANNING COMMISSION FOR ADAMS COUNTY, STATE OF COLORADO

#### RESOLUTION RECOMMENDING ACCEPTANCE OF A SPECIAL WARRANTY DEED FROM MANUELA O. COCOA AND FRANCISCA COCOA TO ADAMS COUNTY FOR RIGHT-OF-WAY PURPOSES

At the regular meeting for the Planning Commission for Adams County, Colorado, held at County Government Center in Brighton on Thursday the 28th day of April, 2022, the following proceedings and others were had and done, to wit:

WHEREAS, the Adams County Planning Commission has considered the advisability of acceptance by the Board of County Commissioners of a Special Warranty Deed from Manuela O. Cocoa and Francisca Cocoa for right-of-way purposes on the following described land to wit:

Legal description as set forth in Exhibit "A" attached hereto and incorporated herein by this reference.

WHEREAS, this Special Warranty Deed is in conjunction with the Miscellaneous Concrete and ADA Ramps Project along the Broadway Street-Conifer Road corridor from U.S. Highway 36 to 84<sup>th</sup> Avenue, located in the Southwest Quarter of Section 27, Township 2 South, Range 68 West of the 6th Principal Meridian, County of Adams, State of Colorado.

NOW, THEREFORE, BE IT RESOLVED, that the Adams County Planning Commission recommends to the Board of County Commissioners that said Special Warranty Deed from Manuela O. Cocoa and Francisca Cocoa be accepted by the Board of County Commissioners.

Upon a motion duly made and seconded, the foregoing resolution was adopted.

I, John t. D. Piest, Chairperson/Acting Chairperson of the Adams County Planning Commission do hereby certify that the annexed foregoing resolution is a true and correct record of the proceedings of the Adams County Planning Commission.

Chairperson/Acting Chairperson

Adams County Planning Commission



#### PUBLIC HEARING AGENDA ITEM

DATE OF PUBLIC HEARING: August 2, 2022
<b>SUBJECT:</b> Resolution accepting Warranty Deed conveying property from Richard Kevin Schneider Trust to Adams County for road right-of-way
FROM: Brian Staley, P.E., PTOE, RSP, Director of Public Works Janet Lundquist, Deputy Director of Public Works
AGENCY/DEPARTMENT: Public Works
HEARD AT STUDY SESSION ON: N/A
AUTHORIZATION TO MOVE FORWARD:  YES  NO
<b>RECOMMENDED ACTION:</b> That the Board of County Commissioners accepts the Warranty Deed for the acquisition of property needed for road right-of-way.

#### **BACKGROUND:**

Adams County is in the process of acquiring right-of-way along the Broadway Street-Conifer Road corridor from U.S. Highway 36 to 84<sup>th</sup> Avenue for the Miscellaneous Concrete and ADA Ramps Project. The intention of this Project is to identify and improve the overall mobility and accessibility of maturing neighborhoods with ADA accessibility connectivity including ADA-compliant sidewalks and the addition of ADA pedestrian ramps. The attached resolution allows Adams County to accept the Warranty Deed.

#### AGENCIES, DEPARTMENTS OR OTHER OFFICES INVOLVED:

Adams County Public Works, Office of the County Attorney and Adams County Board of County Commissioners.

#### **ATTACHED DOCUMENTS:**

Draft resolution Warranty Deed Planning Commission resolution

Revised 06/2016 Page 1 of 2

#### **FISCAL IMPACT:**

Please check if there is no fiscal section below.	impact ⊠. If	there is fisc	al impact, pl	ease fully com	plete the
Fund:					
Cost Center:					
		,			
			Object Account	Subledger	Amount
Current Budgeted Revenue:					
Additional Revenue not included in	Current Budge	t:			
<b>Total Revenues:</b>					
				-	
			Object Account	Subledger	Amount
Current Budgeted Operating Expen	diture:				
Add'l Operating Expenditure not included in Current Budget:					
Current Budgeted Capital Expenditure:					
Add'l Capital Expenditure not included in Current Budget:					
<b>Total Expenditures:</b>				_	
				•	
New FTEs requested:	☐ YES	⊠ NO			
Future Amendment Needed:	☐ YES	⊠ NO			
Additional Note:					

Revised 06/2016 Page 2 of 2

## BOARD OF COUNTY COMMISSIONERS FOR ADAMS COUNTY, STATE OF COLORADO

## RESOLUTION ACCEPTING WARRANTY DEED CONVEYING PROPERTY FROM RICHARD KEVIN SCHNEIDER TRUST TO ADAMS COUNTY FOR ROAD RIGHT-OF-WAY

WHEREAS, Adams County is in the process of acquiring right-of-way for the Miscellaneous Concrete and ADA Ramps Project along the Broadway Street-Conifer Road corridor from U.S. Highway 36 to 84<sup>th</sup> Avenue ("Project"); and,

WHEREAS, this right-of-way parcel is from property at 401 Del Norte Street, located in the Northwest Quarter of Section 34, Township 2 South, Range 68 West of the 6<sup>th</sup> Principal Meridian, County of Adams, State of Colorado and is owned by Richard Kevin Schneider Trust ("Parcel"); and,

WHEREAS, Adams County requires ownership of the Parcel for construction of the Project; and,

WHEREAS, Richard Kevin Schneider Trust has executed a Warranty Deed to convey the Parcel for road right-of-way purposes for Del Norte Street that complies with County standards and will benefit the citizens of Adams County; and,

WHEREAS, at a regular meeting of the Planning Commission for Adams County, Colorado, held at the County Government Center in Brighton on Thursday the 24<sup>th</sup> day of February, 2022, the Planning Commission recommended that the Board of County Commissioners accept said Warranty Deed.

NOW, THEREFORE, BE IT RESOLVED by the Board of County Commissioners, County of Adams, State of Colorado, that the Warranty Deed from Richard Kevin Schneider Trust, a copy of which is attached hereto and incorporated herein by this reference, be and hereby is accepted.

#### WARRANTY DEED

THIS DEED, dated this day of 20 21, between RICHARD KEVIN SCHNEIDER TRUST, whose address is 2879 Tierra Ridge Court, Superior, Colorado 80027, grantor(s), and the COUNTY OF ADAMS, State of Colorado, whose legal address is 4430 South Adams County Parkway, Brighton, Colorado 80601 of the said County of Adams and State of Colorado, grantee(s):

WITNESS, that the grantor(s), for and in consideration of the sum of NINE THOUSAND AND NO/100 DOLLARS (\$9,000.00), and other good and valuable consideration, the receipt and sufficiency of which is hereby acknowledged, have granted, bargained, sold and conveyed, and by these presents doth grant, bargain, sell, convey and confirm, unto the grantee(s), its successors and assigns forever, all the real property, together with improvements, if any, situate, lying and being in the said County of Adams, State of Colorado, described as follows:

Legal description as set forth in Exhibit "A" attached hereto and incorporated herein by this reference.

Also known by street and number as: being a portion of 401 Del Norte Street Assessor's schedule or parcel number: part of 0-1719-34-2-00-004

**TOGETHER** with all and singular the hereditaments and appurtenances thereto belonging, or in anywise appertaining, the reversion and reversions, remainder and remainders, rents, issues and profits thereof, and all the estate, right, title, interest, claim and demand whatsoever of the grantor(s), either in law or equity, of, in and to the above bargained premises, with the hereditaments and appurtenances:

TO HAVE AND TO HOLD the said premises above bargained and described, with the appurtenances, unto the grantee(s), its successors and assigns forever. The grantor(s), for itself, its successors and assigns, do covenant, grant, bargain and agree to and with the grantee(s), its successors and assigns, that at the time of the ensealing and delivery of these presents, it is well seized of the premises above conveyed, have good, sure, perfect, absolute and indefeasible estate of inheritance, in law, in fee simple, and have good right, full power and authority to grant, bargain, sell and convey the same in manner and form as aforesaid, and that the same are free and clear from all former and other grants, bargains, sales, liens, taxes, assessments, encumbrances and restrictions of whatever kind or nature soever, except interests of record.

The grantor(s) shall and will WARRANT AND FOREVER DEFEND the above bargained premises in the quiet and peaceable possession of the grantee(s), its successors and assigns, against all and every person or persons lawfully claiming the whole or any part thereof.

IN WITNESS WHEREOF, the grantor(s) have executed this deed on the date set forth above.

MARIETTA E RAMIREZ

NOTARY PUBLIC

STATE OF COLORADO

NOTARY ID 20174041870

MY COMMISSION EXPIRES OCTOBER 08, 2008

Richard Kevin Schneider, Trustee

RICHARD KEVIN SCHNEIDER TRUST

STATE OF

County of

The foregoing instrument was acknowledged before me this Kevin Schneider, Trustee of Richard Kevin Schneider Trust.

Witness my hand and official seal.

My commission expires: (0/2)

day of

October, 20,21, by Richa

Notary Public

#### EXHIBIT "A"

#### DEED FROM RICHARD KEVIN SCHNEIDER TRUST TO THE COUNTY OF ADAMS, STATE OF COLORADO

#### Legal Description

A portion of a parcel of land described in Reception No. 2016000057478 recorded July 19<sup>th</sup>, 2016 in the Adams County Clerk and Recorder's Office, located in the Northwest Quarter of Section 34, Township 2 South, Range 68 West of the 6<sup>th</sup> Principal Meridian, County of Adams, State of Colorado, being more particularly described as follows:

All bearings are grid bearings of the Colorado State Plane Coordinate System North Zone, North American Datum of 1983 and based on the assumption that the line from the range point at the intersection of Dawson (aka Dakin) St. and Linda Lane, being a found 1" rebar with no cap in a range box and the easterly most corner of Tract A Block 28 SHERRELWOOD ESTATES FILING NO. 1 being a found #4 rebar with no cap bears South 72°55'09" East.

Commencing at said range point at the intersection of Dakin St. and Linda Lane; THENCE South 06°47'52" East a distance of 893.02 feet to a point on the westerly line of said parcel of land described in Reception No. 2016000057478, said point being on the easterly right-of-way Fernando Rd. and the Point of Beginning.

THENCE the following 3 courses along a line being 0.5 feet easterly of and parallel with the easterly line of an existing concrete sidewalk:

- 1. S44°40'44"E a distance of 14.75 feet;
- 2. THENCE S43°32'26"E a distance of 20.23 feet;
- 3. THENCE S42°42'00"E, non-tangent with the following described curve a distance of 60.26 feet to a point on the northerly right-of-way Del Norte St.;

THENCE the following two (2) courses along the southerly and westerly lines of said parcel of land described in Reception No. 2016000057478:

Legal description prepared by:

For and on bear

PAGE 1 OF 3

NOTE: Exhibit "B" attached and hereby made a part thereof. Subdivision base map and ownership data provided by Adams County Public Works. RUS

- 1. along said northerly right-of-way, along the arc of a curve to the left, having a central angle of 00°52'51", a radius of 1460.00 feet, a chord bearing S73°58'59"W a distance of 22.24 feet, and an arc distance of 22.24 feet;
- 2. THENCE along the arc of a curve to the left, having a central angle of 25°26'48", a radius of 198.31 feet, a chord bearing N30°05'45"W a distance of 87.35 feet, and an arc distance of 88.07 feet to the Point of Beginning.

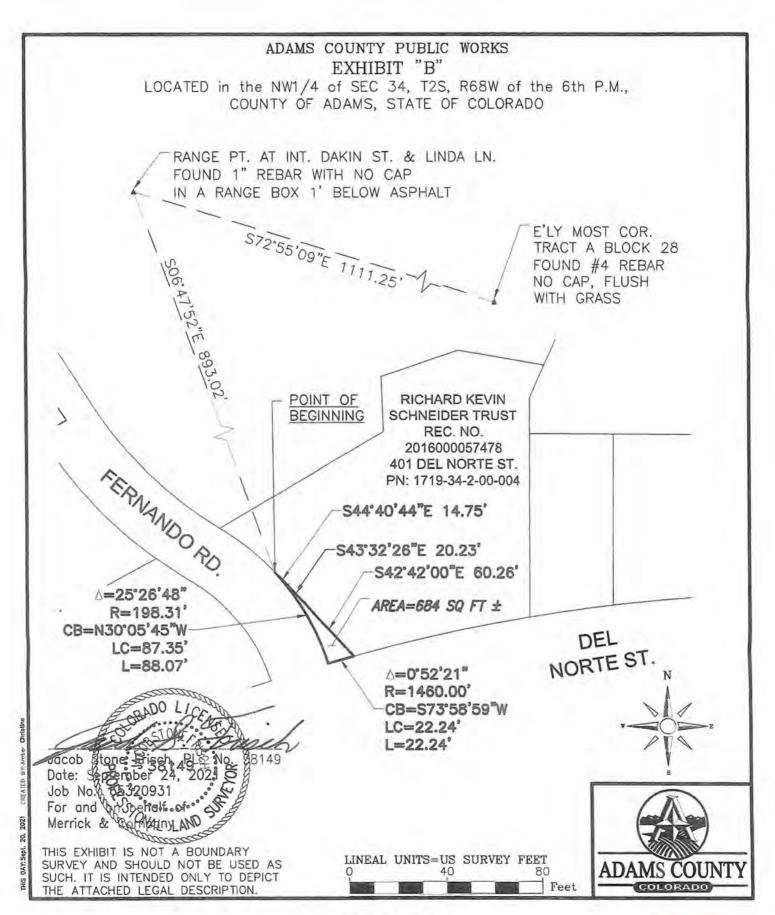
Containing 684 square feet, more or less.

Legal description prepared by:

Job No.

Company

Greenwood Village, CO 80111





#### **AGENDA ITEM**

### PLANNING COMMISSION FOR ADAMS COUNTY, STATE OF COLORADO

## RESOLUTION RECOMMENDING ACCEPTANCE OF A WARRANTY DEED FROM THE RICHARD KEVIN SCHNEIDER TRUST TO ADAMS COUNTY FOR RIGHT-OF-WAY PURPOSES

At the regular meeting for the Planning Commission for Adams County, Colorado, held at County Government Center in Brighton on Thursday the 24th day of February, 2022, the following proceedings and others were had and done, to wit:

WHEREAS, the Adams County Planning Commission has considered the advisability of acceptance by the Board of County Commissioners of a Warranty Deed from the Richard Kevin Schneider Trust for right-of-way purposes on the following described land to wit:

Legal description as set forth in Exhibit "A" attached hereto and incorporated herein by this reference.

WHEREAS, this Warranty Deed is in conjunction with the Miscellaneous Concrete and ADA Ramps Project along the Broadway Street-Conifer Road corridor from U.S. Highway 36 to 84<sup>th</sup> Avenue, located in the Northwest Quarter of Section 34, Township 2 South, Range 68 West of the 6<sup>th</sup> Principal Meridian, County of Adams, State of Colorado.

NOW, THEREFORE, BE IT RESOLVED, that the Adams County Planning Commission recommends to the Board of County Commissioners that said Warranty Deed from the Richard Kevin Schneider Trust be accepted by the Board of County Commissioners.

Upon a motion duly made and seconded, the foregoing resolution was adopted.

I, Tohn F. DPi ast, Chairperson/Acting Chairperson of the Adams County Planning Commission do hereby certify that the annexed foregoing resolution is a true and correct record of the proceedings of the Adams County Planning Commission.

Chairperson/Acting Chairperson
Adams County Planning Commission



#### PUBLIC HEARING AGENDA ITEM

DATE OF PUBLIC HEARING: August 2, 2022
<b>SUBJECT:</b> Resolution accepting Special Warranty Deed conveying property from Guerrero Balbuena- Mendez to Adams County for road right-of-way
FROM: Brian Staley, P.E., PTOE, RSP, Director of Public Works Janet Lundquist, Deputy Director of Public Works
AGENCY/DEPARTMENT: Public Works
HEARD AT STUDY SESSION ON: N/A
AUTHORIZATION TO MOVE FORWARD:  YES  NO
<b>RECOMMENDED ACTION:</b> That the Board of County Commissioners accepts the Special Warranty Deed for the acquisition of property needed for road right-of-way.

#### **BACKGROUND**:

Adams County is in the process of acquiring right-of-way along the Broadway Street-Conifer Road corridor from U.S. Highway 36 to 84<sup>th</sup> Avenue for the Miscellaneous Concrete and ADA Ramps Project. The intention of this Project is to identify and improve the overall mobility and accessibility of maturing neighborhoods with ADA accessibility connectivity including ADA-compliant sidewalks and the addition of ADA pedestrian ramps. The attached resolution allows Adams County to accept the Special Warranty Deed.

#### **AGENCIES, DEPARTMENTS OR OTHER OFFICES INVOLVED:**

Adams County Public Works, Office of the County Attorney and Adams County Board of County Commissioners.

#### **ATTACHED DOCUMENTS:**

Draft resolution Special Warranty Deed Planning Commission resolution

Revised 06/2016 Page 1 of 2

#### **FISCAL IMPACT:**

Please check if there is no fiscal section below.	impact ⊠. If	there is fisc	al impact, pl	ease fully com	plete the
Fund:					
Cost Center:					
		,			
			Object Account	Subledger	Amount
Current Budgeted Revenue:					
Additional Revenue not included in	Current Budge	t:			
<b>Total Revenues:</b>					
				-	
			Object Account	Subledger	Amount
Current Budgeted Operating Expen	diture:				
Add'l Operating Expenditure not included in Current Budget:					
Current Budgeted Capital Expenditure:					
Add'l Capital Expenditure not included in Current Budget:					
<b>Total Expenditures:</b>				_	
				•	
New FTEs requested:	☐ YES	⊠ NO			
Future Amendment Needed:	☐ YES	⊠ NO			
Additional Note:					

Revised 06/2016 Page 2 of 2

## BOARD OF COUNTY COMMISSIONERS FOR ADAMS COUNTY, STATE OF COLORADO

## RESOLUTION ACCEPTING SPECIAL WARRANTY DEED CONVEYING PROPERTY FROM GUERRERO BALBUENA-MENDEZ TO ADAMS COUNTY FOR ROAD RIGHT-OF-WAY

WHEREAS, Adams County is in the process of acquiring right-of-way for the Miscellaneous Concrete and ADA Ramps Project along the Broadway Street-Conifer Road corridor from U.S. Highway 36 to 84<sup>th</sup> Avenue ("Project"); and,

WHEREAS, this right-of-way parcel is from property at 7628 Bannock Street, located in the Northeast Quarter of Section 34, Township 2 South, Range 68 West of the 6<sup>th</sup> Principal Meridian, County of Adams, State of Colorado and is owned by Guerrero Balbuena-Mendez ("Parcel"); and,

WHEREAS, Adams County requires ownership of the Parcel for construction of the Project; and,

WHEREAS, Guerrero Balbuena-Mendez has executed a Special Warranty Deed to convey the Parcel for road right-of-way purposes for Bannock Street that complies with County standards and will benefit the citizens of Adams County; and,

WHEREAS, at a regular meeting of the Planning Commission for Adams County, Colorado, held at the County Government Center in Brighton on Thursday the 24<sup>th</sup> day of February, 2022, the Planning Commission recommended that the Board of County Commissioners accept said Special Warranty Deed.

NOW, THEREFORE, BE IT RESOLVED by the Board of County Commissioners, County of Adams, State of Colorado, that the Special Warranty Deed from Guerrero Balbuena-Mendez, a copy of which is attached hereto and incorporated herein by this reference, be and hereby is accepted.

#### SPECIAL WARRANTY DEED

THIS DEED, dated this 2526 day of October 2021, between GUERRERO BALBUENA-MENDEZ, whose address is 7628 Bannock Street, Denver, Colorado 80221, grantor(s), and THE COUNTY OF ADAMS, State of Colorado, whose legal address is 4430 South Adams County Parkway, Brighton, Colorado 80601 of the County of Adams and State of Colorado, grantee(s):

WITNESS, that the grantor(s), for and in consideration of the sum of TWO THOUSAND THIRTY AND NO/100 DOLLARS (\$2.030.00), and other good and valuable consideration, the receipt and sufficiency of which is hereby acknowledged, have granted, bargained, sold and conveyed, and by these presents doth grant, bargain, sell, convey and confirm, unto the grantee(s), its successors and assigns forever, all the real property, together with improvements, if any, situate, lying and being in the said County of Adams, State of Colorado, described as follows:

Legal description as set forth in Exhibit "A" attached hereto and incorporated herein by this reference.

Also known by street and number as: being a portion of 7628 Bannock Street

Assessor's schedule or parcel number: part of 0-1719-34-2-30-001

TOGETHER with all and singular the hereditaments and appurtenances thereto belonging, or in anywise appertaining, the reversion and reversions, remainder and remainders, rents, issues and profits thereof, and all the estate, right, title, interest, claim and demand whatsoever of the grantor(s), either in law or equity, of, in and to the above bargained premises, with the hereditaments and appurtenances;

TO HAVE AND TO HOLD the said premises above bargained and described, with the appurtenances, unto the grantee(s), its successors and assigns forever. The grantor(s), for itself, its successors and assigns, do covenant, grant, bargain and agree to and with the grantee(s), its successors and assigns, does covenant, and agree that it shall and will WARRANT AND FOREVER DEFEND the above bargained premises in the quiet and peaceable possession of the grantee(s), its successors and assigns, against all and every person or persons lawfully claiming the whole or any part thereof, by, through or under grantor(s), except and subject to matters of record, and except interests of record.

IN WITNESS WHEREOF, the grantor(s) have executed this deed on the date set forth above.

**GUERRERO BALBUENA-MENDEZ** Suemo Belbure

STATE OF

County of County of

The foregoing instrument was acknowledged before me this 35 GUERRERO BALBUENA-MENDEZ.

Witness my hand and official seal.

My commission expires: Anuary 12205

SANDY ALEJANDRA TORRES ESPINO

Name and Address of Person Creating Newly CNOTAGE YER 184 (38-35-106.5, C.R.S.)

STATE OF COLORADO

NOTARY ID 20164048092

MY COMMISSION EXPIRES JANUARY 12, 2025

Notary Public

#### EXHIBIT "A"

# DEED FROM BALBUENA MENDEZ GUERRERO TO THE COUNTY OF ADAMS, STATE OF COLORADO

#### Legal Description

A parcel of land being a portion of Lot 3, Block 8, SHERRELWOOD ESTATES FILING NO. 4, a Subdivision recorded on October 19, 1959 in File No. 10 Map 343 Reception No. 594561 in the Office of the Clerk and Recorder of Adams County, Colorado, located in the Northeast Quarter of Section 34, Township 2 South, Range 68 West of the 6<sup>th</sup> Principal Meridian, County of Adams, State of Colorado, being more particularly described as follows:

All bearings are grid bearings of the Colorado State Plane Coordinate System North Zone, North American Datum of 1983 and based on the assumption that the line from the range point at the intersection of Dawson (aka Dakin) St. and Linda Lane, being a found 1" rebar with no cap in a range box and the easterly most corner of Tract A Block 28 SHERRELWOOD ESTATES FILING NO. 1 being a found #4 rebar with no cap bears South 72°55'09" East.

Commencing at said range point at the intersection of Dakin St. and Linda Lane; THENCE South 55°06'33" East a distance of 1131.76 feet to the northwest corner of said Lot 3, being the Point of Beginning.

THENCE along the northerly line of said Lot 3, along the arc of a curve to the left, having a central angle of 14°32'00", a radius of 242.80 feet, a chord bearing N75°47'03"E a distance of 61.42 feet, and an arc distance of 61.59 feet;

THENCE along a line being 0.5 feet southerly of and parallel with an existing concrete sidewalk, along the arc of a curve to the right, having a central angle of 23°48'08", a radius of 125.00 feet, a chord bearing S71°51'44"W a distance of 51.41 feet, and an arc distance of 51.78 feet; THENCE S83°43'45"W tangent with the last described curve a distance of 0.84 feet; THENCE along the arc of a curve to the left, having a central angle of 83°24'03", a radius of 10.00 feet, a chord bearing S42°01'46"W a distance of 13.30 feet, and an arc distance of 14.56 feet;

Legal description prepared by:

or and chalf of Merrick & Company

PAGE 1 OF 3

NOTE: Exhibit "B" attached and hereby made a part thereof.
Subdivision base map and ownership data provided by Adams County Public Works.

THENCE S00°19'44"W tangent with the last described curve, along a line being 1.00 feet easterly of and parallel with the westerly line of said Lot 3 a distance of 13.00 feet to a point on the northerly line of an existing concrete driveway;

THENCE N89°40'44"W along said northerly line of existing concrete driveway a distance of 1.00 feet to a point on the westerly line of said Lot 3;

THENCE N00°19'44"E along said westerly line of Lot 3 a distance of 23.89 feet to the Point of Beginning.

Containing 169 square feet, more or less.

Legal description prepared by:

Company

Greenwood Village, CO 80111

PAGE 2 OF 3

#### ADAMS COUNTY PUBLIC WORKS EXHIBIT "B" LOCATED in the NE1/4 of SEC 34, T2S, R68W of the 6th P.M. COUNTY OF ADAMS, STATE OF COLORADO RANGE PT. AT INT. DAKIN ST. & LINDA LN. FOUND 1" REBAR WITH NO CAP IN A RANGE BOX 1' BELOW ASPHALT S72.55'09"E 1111.25 E'LY MOST COR. TRACT A BLOCK 28 FOUND #4 REBAR NO CAP, FLUSH WITH GRASS △=14°32'00" R=242.80° CB=N75°47'03"E LC=61.42' A=23°44'08" AREA=169 SQ FT ± L=61.59' R=125.00° LINDA LN. CB=S71'51'44"W POINT OF LC=51.41' BEGINNING L=51.78' A=83°24'03" S83'43'45"W 0.84' NO0°19'44"E 23.89' R=10.00' CB=S42°01'46"W S00°19'44"W \13.00' LC=13.30' N89'40'44"W 1.00' BALBUENA MENDEZ L=14.56' GUERRERO (A.K.A. EVERGREEN RD LOT 3, BLOCK 8 SHERRELWOOD **ESTATES** FILING NO. 4 7628 BANNOCK ST. PN: 1719-34-2-30-001 book stone sig Date: Spenber Job No. 65320931 For and Wiberrali Merrick & Communication THIS EXHIBIT IS NOT A BOUNDARY LINEAL UNITS=US SURVEY FEET SURVEY AND SHOULD NOT BE USED AS SUCH. IT IS INTENDED ONLY TO DEPICT Feet THE ATTACHED LEGAL DESCRIPTION.

#### **AGENDA ITEM**

### PLANNING COMMISSION FOR ADAMS COUNTY, STATE OF COLORADO

## RESOLUTION RECOMMENDING ACCEPTANCE OF A SPECIAL WARRANTY DEED FROM GUERRERO BALBUENA-MENDEZ TO ADAMS COUNTY FOR RIGHT-OF-WAY PURPOSES

At the regular meeting for the Planning Commission for Adams County, Colorado, held at County Government Center in Brighton on Thursday the 24th day of February, 2022, the following proceedings and others were had and done, to wit:

WHEREAS, the Adams County Planning Commission has considered the advisability of acceptance by the Board of County Commissioners of a Special Warranty Deed from Guerrero Balbuena-Mendez for right-of-way purposes on the following described land to wit:

Legal description as set forth in Exhibit "A" attached hereto and incorporated herein by this reference.

WHEREAS, this Special Warranty Deed is in conjunction with the Miscellaneous Concrete and ADA Ramps Project along the Broadway Street-Conifer Road corridor from U.S. Highway 36 to 84<sup>th</sup> Avenue, located in the Northeast Quarter of Section 34, Township 2 South, Range 68 West of the 6<sup>th</sup> Principal Meridian, County of Adams, State of Colorado.

NOW, THEREFORE, BE IT RESOLVED, that the Adams County Planning Commission recommends to the Board of County Commissioners that said Special Warranty Deed from Guerrero Balbuena-Mendez be accepted by the Board of County Commissioners.

Upon a motion duly made and seconded, the foregoing resolution was adopted.

I, John F. Do Priost, Chairperson/Acting Chairperson of the Adams County Planning Commission do hereby certify that the annexed foregoing resolution is a true and correct record of the proceedings of the Adams County Planning Commission.

Chairperson/Acting Chairperson Adams County Planning Commission



#### PUBLIC HEARING AGENDA ITEM

DATE OF PUBLIC HEARING: August 2, 2022
<b>SUBJECT:</b> Resolution accepting Special Warranty Deed conveying property from Cleper Homar Moreno to Adams County for road right-of-way
FROM: Brian Staley, P.E., PTOE, RSP, Director of Public Works Janet Lundquist, Deputy Director of Public Works
AGENCY/DEPARTMENT: Public Works
HEARD AT STUDY SESSION ON: N/A
AUTHORIZATION TO MOVE FORWARD:   YES   NO
<b>RECOMMENDED ACTION:</b> That the Board of County Commissioners accepts the Special Warranty Deed for the acquisition of property needed for road right-of-way.

#### **BACKGROUND:**

Adams County is in the process of acquiring right-of-way along the Broadway Street-Conifer Road corridor from U.S. Highway 36 to 84<sup>th</sup> Avenue for the Miscellaneous Concrete and ADA Ramps Project. The intention of this Project is to identify and improve the overall mobility and accessibility of maturing neighborhoods with ADA accessibility connectivity including ADA-compliant sidewalks and the addition of ADA pedestrian ramps. The attached resolution allows Adams County to accept the Special Warranty Deed.

#### **AGENCIES, DEPARTMENTS OR OTHER OFFICES INVOLVED:**

Adams County Public Works, Office of the County Attorney and Adams County Board of County Commissioners.

#### **ATTACHED DOCUMENTS:**

Draft resolution Special Warranty Deed Planning Commission resolution

Revised 06/2016 Page 1 of 2

#### **FISCAL IMPACT:**

Please check if there is no fiscal section below.	impact ⊠. If	there is fisc	al impact, pl	ease fully com	plete the
Fund:					
Cost Center:					
		,			
			Object Account	Subledger	Amount
Current Budgeted Revenue:					
Additional Revenue not included in	Current Budge	t:			
<b>Total Revenues:</b>					
				-	
			Object Account	Subledger	Amount
Current Budgeted Operating Expen	diture:				
Add'l Operating Expenditure not included in Current Budget:					
Current Budgeted Capital Expenditure:					
Add'l Capital Expenditure not included in Current Budget:					
<b>Total Expenditures:</b>				_	
				•	
New FTEs requested:	☐ YES	⊠ NO			
Future Amendment Needed:	☐ YES	⊠ NO			
Additional Note:					

Revised 06/2016 Page 2 of 2

## BOARD OF COUNTY COMMISSIONERS FOR ADAMS COUNTY, STATE OF COLORADO

## RESOLUTION ACCEPTING SPECIAL WARRANTY DEED CONVEYING PROPERTY FROM CLEPER HOMAR MORENO TO ADAMS COUNTY FOR ROAD RIGHT-OF-WAY

WHEREAS, Adams County is in the process of acquiring right-of-way for the Miscellaneous Concrete and ADA Ramps Project along the Broadway Street-Conifer Road corridor from U.S. Highway 36 to 84<sup>th</sup> Avenue ("Project"); and,

WHEREAS, this right-of-way parcel is from property at 8004 Conifer Road, located in the Southwest Quarter of Section 27, Township 2 South, Range 68 West of the 6<sup>th</sup> Principal Meridian, County of Adams, State of Colorado and is owned by Cleper Homar Moreno ("Parcel"); and,

WHEREAS, Adams County requires ownership of the Parcel for construction of the Project; and,

WHEREAS, Cleper Homar Moreno has executed a Special Warranty Deed to convey the Parcel for road right-of-way purposes for Conifer Road that complies with County standards and will benefit the citizens of Adams County; and,

WHEREAS, at a regular meeting of the Planning Commission for Adams County, Colorado, held at the County Government Center in Brighton on Thursday the 24<sup>th</sup> day of February, 2022, the Planning Commission recommended that the Board of County Commissioners accept said Special Warranty Deed.

NOW, THEREFORE, BE IT RESOLVED by the Board of County Commissioners, County of Adams, State of Colorado, that the Special Warranty Deed from Cleper Homar Moreno, a copy of which is attached hereto and incorporated herein by this reference, be and hereby is accepted.

SPECIAL WARRANTY DEED THIS DEED, dated this 23 day of 4 vays 2021, between CLEPER HOMAR MORENO, whose address is 4865 North Raritan Street, Denver, Colorado 80221-1518 of the County of Denver and State of Colorado, grantor(s), and THE COUNTY OF ADAMS, State of Colorado, whose legal address is 4430 South Adams County Parkway, Brighton, Colorado 80601 of the County of Adams and State of Colorado, grantee(s): WITNESS, that the grantor(s), for and in consideration of the sum of NINE HUNDRED SIXTY-FIVE AND NO/100 DOLLARS (\$965.00), and other good and valuable consideration, the receipt and sufficiency of which is hereby acknowledged, have granted, bargained, sold and conveyed, and by these presents doth grant, bargain, sell, convey and confirm, unto the grantee(s), its successors and assigns forever, all the real property, together with improvements, if any, situate, lying and being in the said County of Adams, State of Colorado, described as follows: Legal description as set forth in Exhibit "A" attached hereto and incorporated herein by this reference. Also known by street and number as: being a portion of 8004 Conifer Road Assessor's schedule or parcel number: part of 0-1719-27-3-24-001 TOGETHER with all and singular the hereditaments and appurtenances thereto belonging, or in anywise appertaining, the reversion and reversions, remainder and remainders, rents, issues and profits thereof, and all the estate, right, title, interest, claim and demand whatsoever of the grantor(s), either in law or equity, of, in and to the above bargained premises, with the hereditaments and appurtenances; TO HAVE AND TO HOLD the said premises above bargained and described, with the appurtenances, unto the grantee(s), its successors and assigns forever. The grantor(s), for itself, its successors and assigns, do covenant, grant, bargain and agree to and with the grantee(s), its successors and assigns, does covenant, and agree that it shall and will WARRANT AND FOREVER DEFEND the above bargained premises in the quiet and peaceable possession of the grantee(s), its successors and assigns, against all and every person or persons lawfully claiming the whole or any part thereof, by, through or under grantor(s), except and subject to matters of record, and except interests of record. IN WITNESS WHEREOF, the grantor(s) have executed this deed on the date set forth above. CLEPER HOMAR MORENO STATE OF Colorado
County of Denver The foregoing instrument was acknowledged before me this  $\frac{\partial}{\partial t}$  day of  $\frac{\partial}{\partial t}$ , 2021, by CLEPER HOMAR MORENO. RUBEN MAGANA Witness my hand and official seal **NOTARY PUBLIC** STATE OF COLORADO My commission expires:0///3/25

NOTARY ID 1946208 MY COMMISSION EXPIRES 01/13/2025

Notary Public

Name and Address of Person Creating Newly Created Legal Description (§38-35-106.5, C.R.S.)

#### **EXHIBIT "A"**

# DEED FROM CLEPAR HOMAR MORENO TO THE COUNTY OF ADAMS, STATE OF COLORADO

#### Legal Description

A parcel of land being a portion of Lot 1, Block 40 of the SHERRELWOOD ESTATES FILING NO. 5, a Subdivision recorded on October 19, 1959 in File No. 10 Map 342 Reception No. 594560 in the Office of the Clerk and Recorder of Adams County, Colorado, located in the Southwest Quarter of Section 27, Township 2 South, Range 68 West of the 6<sup>th</sup> Principal Meridian, being more particularly described as follows:

Beginning at the Southwesterly Corner of said Lot 1, thence North 0°08'21" West, along the Westerly line of said Lot 1, a distance of 10.00 feet;

Thence leaving said Westerly line, South 45°08'21" East, a distance of 14.14 feet to a point on the Southerly line of said Lot 1;

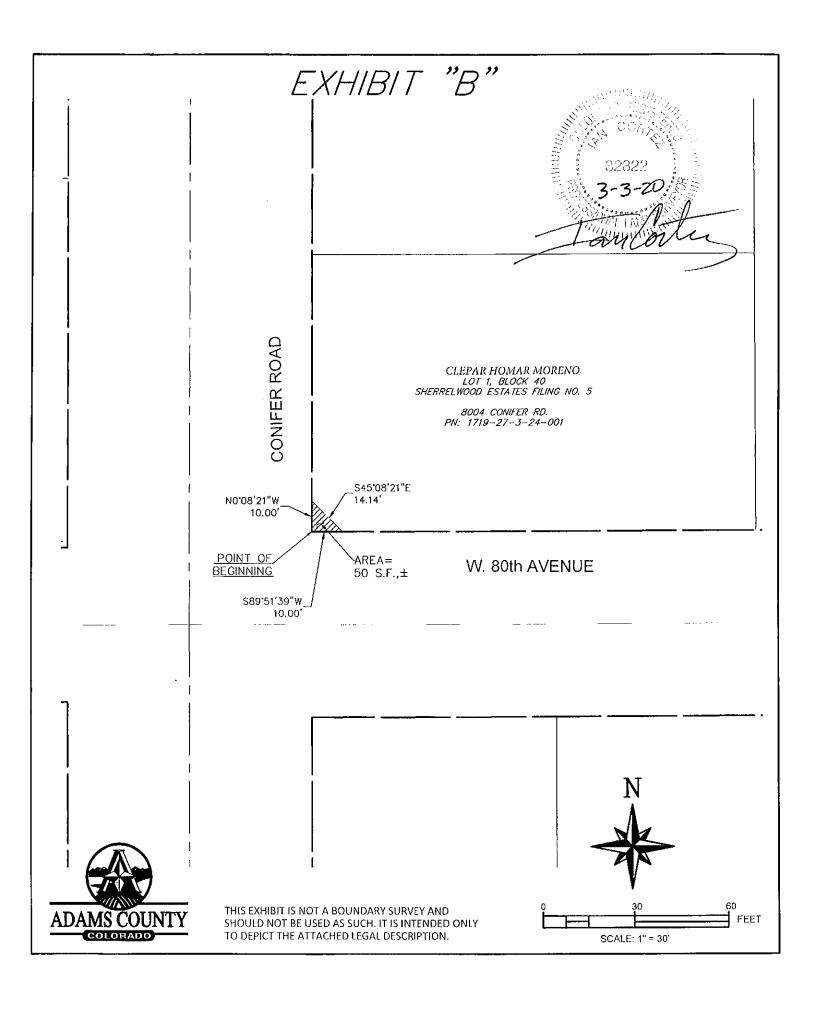
Thence South 89°51'39" West, along the Southerly line of said Lot 1, a distance of 10.00 feet to the <u>Point of Beginning</u>.

Containing: 50 square feet, more or less.

Legal description prepared by:

Ian Cortez, PLS Colorado Professional Land Surveyor No. 32822 For and on behalf of: Adams County, Colorado

Exhibit "B" attached and hereby made a part thereof.



#### AGENDA ITEM

#### PLANNING COMMISSION FOR ADAMS COUNTY, STATE OF COLORADO

#### RESOLUTION RECOMMENDING ACCEPTANCE OF A SPECIAL WARRANTY DEED FROM CLEPER HOMAR MORENO TO ADAMS COUNTY FOR RIGHT-OF-WAY PURPOSES

At the regular meeting for the Planning Commission for Adams County, Colorado, held at County Government Center in Brighton on Thursday the 24th day of February, 2022, the following proceedings and others were had and done, to wit:

WHEREAS, the Adams County Planning Commission has considered the advisability of acceptance by the Board of County Commissioners of a Special Warranty Deed from Cleper Homar Moreno for right-of-way purposes on the following described land to wit:

Legal description as set forth in Exhibit "A" attached hereto and incorporated herein by this reference.

WHEREAS, this Special Warranty Deed is in conjunction with the Miscellaneous Concrete and ADA Ramps Project along the Broadway Street-Conifer Road corridor from U.S. Highway 36 to 84<sup>th</sup> Avenue, located in the Southwest Quarter of Section 27, Township 2 South, Range 68 West of the 6<sup>th</sup> Principal Meridian, County of Adams, State of Colorado.

NOW, THEREFORE, BE IT RESOLVED, that the Adams County Planning Commission recommends to the Board of County Commissioners that said Special Warranty Deed from Cleper Homar Moreno be accepted by the Board of County Commissioners.

Upon a motion duly made and seconded, the foregoing resolution was adopted.

I, John F. Deriest, Chairperson/Acting Chairperson of the Adams County Planning Commission do hereby certify that the annexed foregoing resolution is a true and correct record of the proceedings of the Adams County Planning Commission.

> Chairperson/Acting Chairperson **Adams County Planning Commission**



#### PUBLIC HEARING AGENDA ITEM

DATE OF PUBLIC HEARING: August 2, 2022
<b>SUBJECT:</b> Resolution accepting Warranty Deed conveying property from Dennis Gorham to Adams County for road right-of-way
FROM: Brian Staley, P.E., PTOE, RSP, Director of Public Works Janet Lundquist, Deputy Director of Public Works
AGENCY/DEPARTMENT: Public Works
HEARD AT STUDY SESSION ON: N/A
AUTHORIZATION TO MOVE FORWARD:   YES   NO
<b>RECOMMENDED ACTION:</b> That the Board of County Commissioners accepts the Warranty Deed for the acquisition of property needed for road right-of-way.

#### **BACKGROUND**:

Adams County is in the process of acquiring right-of-way along the Broadway Street-Conifer Road corridor from U.S. Highway 36 to 84<sup>th</sup> Avenue for the Miscellaneous Concrete and ADA Ramps Project. The intention of this Project is to identify and improve the overall mobility and accessibility of maturing neighborhoods with ADA accessibility connectivity including ADA-compliant sidewalks and the addition of ADA pedestrian ramps. The attached resolution allows Adams County to accept the Warranty Deed.

#### AGENCIES, DEPARTMENTS OR OTHER OFFICES INVOLVED:

Adams County Public Works, Office of the County Attorney and Adams County Board of County Commissioners.

#### **ATTACHED DOCUMENTS:**

Draft resolution Warranty Deed Planning Commission resolution

Revised 06/2016 Page 1 of 2

#### **FISCAL IMPACT:**

Please check if there is no fiscal section below.	impact ⊠. If	there is fisc	al impact, pl	ease fully com	plete the
Fund:					
Cost Center:					
		,			
			Object Account	Subledger	Amount
Current Budgeted Revenue:					
Additional Revenue not included in	Current Budge	t:			
<b>Total Revenues:</b>					
				-	
			Object Account	Subledger	Amount
Current Budgeted Operating Expen	diture:				
Add'l Operating Expenditure not included in Current Budget:					
Current Budgeted Capital Expenditure:					
Add'l Capital Expenditure not included in Current Budget:					
<b>Total Expenditures:</b>				_	
				•	
New FTEs requested:	☐ YES	⊠ NO			
Future Amendment Needed:	☐ YES	⊠ NO			
Additional Note:					

Revised 06/2016 Page 2 of 2

## BOARD OF COUNTY COMMISSIONERS FOR ADAMS COUNTY, STATE OF COLORADO

### RESOLUTION ACCEPTING WARRANTY DEED CONVEYING PROPERTY FROM DENNIS GORHAM TO ADAMS COUNTY FOR ROAD RIGHT-OF-WAY

WHEREAS, Adams County is in the process of acquiring right-of-way for the Miscellaneous Concrete and ADA Ramps Project along the Broadway Street-Conifer Road corridor from U.S. Highway 36 to 84<sup>th</sup> Avenue ("Project"); and,

WHEREAS, this right-of-way parcel is from property at 7611 Fernando Road, located in the Northwest Quarter of Section 34, Township 2 South, Range 68 West of the 6<sup>th</sup> Principal Meridian, County of Adams, State of Colorado and is owned by Dennis Gorham ("Parcel"); and,

WHEREAS, Adams County requires ownership of the Parcel for construction of the Project; and,

WHEREAS, Dennis Gorham has executed a Warranty Deed to convey the Parcel for road right-of-way purposes for Fernando Road that complies with County standards and will benefit the citizens of Adams County; and,

WHEREAS, at a regular meeting of the Planning Commission for Adams County, Colorado, held at the County Government Center in Brighton on Thursday the 24<sup>th</sup> day of February, 2022, the Planning Commission recommended that the Board of County Commissioners accept said Warranty Deed.

NOW, THEREFORE, BE IT RESOLVED by the Board of County Commissioners, County of Adams, State of Colorado, that the Warranty Deed from Dennis Gorham, a copy of which is attached hereto and incorporated herein by this reference, be and hereby is accepted.

WARRANTY DEED day of Ange 2021, between DENNIS GORHAM, whose THIS DEED, dated this address is 7611 Fernando Road, Denver, Colorado 80221, grantor(s), and the COUNTY OF ADAMS, State of Colorado, whose legal address is 4430 South Adams County Parkway, Brighton, Colorado 80601 of the said County of Adams and State of Colorado, grantee(s): WITNESS, that the grantor(s), for and in consideration of the sum of TWO HUNDRED AND NO/100 DOLLARS (\$200.00), and other good and valuable consideration, the receipt and sufficiency of which is hereby acknowledged, have granted, bargained, sold and conveyed, and by these presents doth grant, bargain, sell, convey and confirm, unto the grantee(s), its successors and assigns forever, all the real property, together with improvements, if any, situate, lying and being in the said County of Adams, State of Colorado, described as follows: Legal description as set forth in Exhibit "A" attached hereto and incorporated herein by this reference. Also known by street and number as: being a portion of 7611 Fernando Road Assessor's schedule or parcel number: part of 0-1719-34-2-28-001 TOGETHER with all and singular the hereditaments and appurtenances thereto belonging, or in anywise appertaining, the reversion and reversions, remainder and remainders, rents, issues and profits thereof, and all the estate, right, title, interest, claim and demand whatsoever of the grantor(s), either in law or equity, of, in and to the above bargained premises, with the hereditaments and appurtenances; TO HAVE AND TO HOLD the said premises above bargained and described, with the appurtenances, unto the grantee(s), its successors and assigns forever. The grantor(s), for itself, its successors and assigns, do covenant, grant, bargain and agree to and with the grantee(s), its successors and assigns, that at the time of the ensealing and delivery of these presents, it is well seized of the premises above conveyed, have good, sure, perfect, absolute and indefeasible estate of inheritance, in law, in fee simple, and have good right, full power and authority to grant, bargain, sell and convey the same in manner and form as aforesaid, and that the same are free and clear from all former and other grants, bargains, sales, liens, taxes, assessments, encumbrances and restrictions of whatever kind or nature soever, except interests of record. The grantor(s) shall and will WARRANT AND FOREVER DEFEND the above bargained premises in the quiet and peaceable possession of the grantee(s), its successors and assigns, against all and every person or persons lawfully claiming the whole or any part thereof. IN WITNESS WHEREOF, the grantor(s) have executed this deed on the date set forth above. **DENNIS GORHAM** 

STATE OF Colora do ) (County of Adams )

The foregoing instrument was acknowledged before me this 9 day of August , 2021, by DENNIS GORHAM.

Witness my hand and official seal. My commission expires: RATNA BHANDARI NOTARY PUBLIC STATE OF COLORADO NOTARY ID 20204033997 MY COMMISSION EXPIRES SEPT. 30, 2024

Notary Public

#### **EXHIBIT "A"**

#### DEED FROM DENNIS GORHAM, TO THE COUNTY OF ADAMS, STATE OF COLORADO

#### Legal Description

Being a portion of Lot 4 Block 22 of the SHERRELWOOD ESTATES FILING NO. 1, a Subdivision recorded on December 24, 1958 in File No. 10 Map 301 Reception No. 569158 in the Office of the Clerk and Recorder of Adams County, Colorado, located in the Northwest Quarter of Section 34, Township 2 South, Range 68 West of the 6<sup>th</sup> Principal Meridian, being more particularly described as follows:

Beginning at the most Northerly Corner of said Lot 4, thence South 61°02'44" West, along the Northwest line of said Lot 4, a distance of 1.00 feet;

Thence leaving said Northwest line, South 77°33'02" East, a distance of 1.50 feet to a point on a curve concave Northeasterly and having a radius of 370.27 feet, said curve being the Northeast line of said Lot 4;

Thence Northwesterly along said curve a distance of 1.00 feet through a central angle of 00°09'17", said curve having a chord bearing of North 36°08'49" West, a chord distance of 1.00 feet to the Point of Beginning.

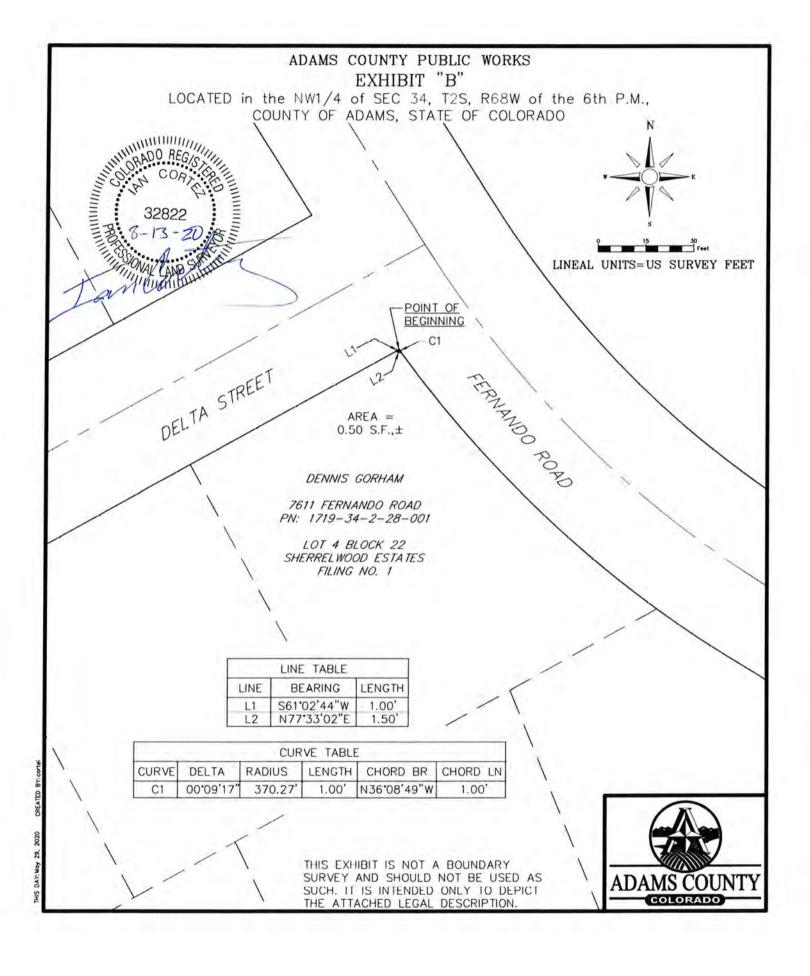
32822

Containing: 0.50 square feet, more or less.

Legal description prepared by:

Ian Cortez, PLS Colorado Professional Land Surveyor No. 32822 For and on behalf of: Adams County, Colorado

Exhibit "B" attached and hereby made a part thereof.



#### **AGENDA ITEM**

### PLANNING COMMISSION FOR ADAMS COUNTY, STATE OF COLORADO

## RESOLUTION RECOMMENDING ACCEPTANCE OF A WARRANTY DEED FROM DENNIS GORHAM TO ADAMS COUNTY FOR RIGHT-OF-WAY PURPOSES

At the regular meeting for the Planning Commission for Adams County, Colorado, held at County Government Center in Brighton on Thursday the 24th day of February, 2022, the following proceedings and others were had and done, to wit:

WHEREAS, the Adams County Planning Commission has considered the advisability of acceptance by the Board of County Commissioners of a Warranty Deed from Dennis Gorham for right-of-way purposes on the following described land to wit:

Legal description as set forth in Exhibit "A" attached hereto and incorporated herein by this reference.

WHEREAS, this Warranty Deed is in conjunction with the Miscellaneous Concrete and ADA Ramps Project along the Broadway Street-Conifer Road corridor from U.S. Highway 36 to 84<sup>th</sup> Avenue, located in the Northwest Quarter of Section 34, Township 2 South, Range 68 West of the 6<sup>th</sup> Principal Meridian, County of Adams, State of Colorado.

NOW, THEREFORE, BE IT RESOLVED, that the Adams County Planning Commission recommends to the Board of County Commissioners that said Warranty Deed from Dennis Gorham be accepted by the Board of County Commissioners.

Upon a motion duly made and seconded, the foregoing resolution was adopted.

I, John F. Do Priest, Chairperson/Acting Chairperson of the Adams County Planning Commission do hereby certify that the annexed foregoing resolution is a true and correct record of the proceedings of the Adams County Planning Commission.

Chairperson/Acting Chairperson Adams County Planning Commission



#### PUBLIC HEARING AGENDA ITEM

DATE OF PUBLIC HEARING: August 2, 2022
<b>SUBJECT:</b> Resolution accepting Warranty Deed conveying property from Declan Gallagher and Lauren V. Gallagher to Adams County for road right-of-way
FROM: Brian Staley, P.E., PTOE, RSP, Director of Public Works Janet Lundquist, Deputy Director of Public Works
AGENCY/DEPARTMENT: Public Works
HEARD AT STUDY SESSION ON: N/A
AUTHORIZATION TO MOVE FORWARD:   YES   NO
<b>RECOMMENDED ACTION:</b> That the Board of County Commissioners accepts the Warranty Deed for the acquisition of property needed for road right-of-way.

#### **BACKGROUND:**

Adams County is in the process of acquiring right-of-way along the Broadway Street-Conifer Road corridor from U.S. Highway 36 to 84<sup>th</sup> Avenue for the Miscellaneous Concrete and ADA Ramps Project. The intention of this Project is to identify and improve the overall mobility and accessibility of maturing neighborhoods with ADA accessibility connectivity including ADA-compliant sidewalks and the addition of ADA pedestrian ramps. The attached resolution allows Adams County to accept the Warranty Deed.

#### AGENCIES, DEPARTMENTS OR OTHER OFFICES INVOLVED:

Adams County Public Works, Office of the County Attorney and Adams County Board of County Commissioners.

#### **ATTACHED DOCUMENTS:**

Draft resolution Warranty Deed Planning Commission resolution

Revised 06/2016 Page 1 of 2

#### **FISCAL IMPACT:**

Please check if there is no fiscal section below.	impact ⊠. If	there is fisc	cal impact, pl	ease fully com	plete the
Fund:					
Cost Center:					
			Object Account	Subledger	Amount
Current Budgeted Revenue:					
Additional Revenue not included in	Current Budge	t:			
<b>Total Revenues:</b>					
				=	
			Object Account	Subledger	Amount
Current Budgeted Operating Expend					
Add'l Operating Expenditure not inc		nt Budget:			
Current Budgeted Capital Expenditu					
Add'l Capital Expenditure not inclu	ded in Current	Budget:			
<b>Total Expenditures:</b>					
New FTEs requested:	YES	⊠ NO			
Future Amendment Needed:	☐ YES	⊠ NO			
Additional Note:					

Revised 06/2016 Page 2 of 2

## BOARD OF COUNTY COMMISSIONERS FOR ADAMS COUNTY, STATE OF COLORADO

# RESOLUTION ACCEPTING WARRANTY DEED CONVEYING PROPERTY FROM DECLAN GALLAGHER AND LAUREN V. GALLAGHER TO ADAMS COUNTY FOR ROAD RIGHT-OF-WAY

WHEREAS, Adams County is in the process of acquiring right-of-way for the Miscellaneous Concrete and ADA Ramps Project along the Broadway Street-Conifer Road corridor from U.S. Highway 36 to 84<sup>th</sup> Avenue ("Project"); and,

WHEREAS, this right-of-way parcel is from property at 191 Del Norte Street, located in the Northwest Quarter of Section 34, Township 2 South, Range 68 West of the 6<sup>th</sup> Principal Meridian, County of Adams, State of Colorado and is owned by Declan Gallagher and Lauren V. Gallagher ("Parcel"); and,

WHEREAS, Adams County requires ownership of the Parcel for construction of the Project; and,

WHEREAS, Declan Gallagher and Lauren V. Gallagher has executed a Warranty Deed to convey the Parcel for road right-of-way purposes for Del Norte Street that complies with County standards and will benefit the citizens of Adams County; and,

WHEREAS, at a regular meeting of the Planning Commission for Adams County, Colorado, held at the County Government Center in Brighton on Thursday the 24<sup>th</sup> day of February, 2022, the Planning Commission recommended that the Board of County Commissioners accept said Warranty Deed.

NOW, THEREFORE, BE IT RESOLVED by the Board of County Commissioners, County of Adams, State of Colorado, that the Warranty Deed from Declan Gallagher and Lauren V. Gallagher, a copy of which is attached hereto and incorporated herein by this reference, be and hereby is accepted.

#### WARRANTY DEED

7th day of October 20 21 , between DECLAN GALLAGHER THIS DEED, dated this and LAUREN V. GALLAGHER, whose address is 191 Del Norte Street, Denver, Colorado 80221, grantor(s), and the COUNTY OF ADAMS, State of Colorado, whose legal address is 4430 South Adams County Parkway, Brighton, Colorado 80601 of the said County of Adams and State of Colorado, grantee(s):

WITNESS, that the grantor(s), for and in consideration of the sum of FOUR HUNDRED EIGHTY AND NO/100 DOLLARS (\$480.00), and other good and valuable consideration, the receipt and sufficiency of which is hereby acknowledged, have granted, bargained, sold and conveyed, and by these presents doth grant, bargain, sell, convey and confirm, unto the grantee(s), its successors and assigns forever, all the real property, together with improvements, if any, situate, lying and being in the said County of Adams, State of Colorado, described as follows:

Legal description as set forth in Exhibit "A" attached hereto and incorporated herein by this reference.

Also known by street and number as: being a portion of 191 Del Norte Street Assessor's schedule or parcel number: part of 0-1719-34-2-30-003

TOGETHER with all and singular the hereditaments and appurtenances thereto belonging, or in anywise appertaining, the reversion and reversions, remainder and remainders, rents, issues and profits thereof, and all the estate, right, title, interest, claim and demand whatsoever of the grantor(s), either in law or equity, of, in and to the above bargained premises, with the hereditaments and appurtenances;

TO HAVE AND TO HOLD the said premises above bargained and described, with the appurtenances, unto the grantee(s), its successors and assigns forever. The grantor(s), for itself, its successors and assigns, do covenant, grant, bargain and agree to and with the grantee(s), its successors and assigns, that at the time of the ensealing and delivery of these presents, it is well seized of the premises above conveyed, have good, sure, perfect, absolute and indefeasible estate of inheritance, in law, in fee simple, and have good right, full power and authority to grant, bargain, sell and convey the same in manner and form as aforesaid, and that the same are free and clear from all former and other grants, bargains, sales, liens, taxes, assessments, encumbrances and restrictions of whatever kind or nature soever, except interests of record.

The grantor(s) shall and will WARRANT AND FOREVER DEFEND the above bargained premises in the quiet and peaceable possession of the grantee(s), its successors and assigns, against all and every person or persons lawfully claiming the whole or any part thereof.

IN WITNESS WHEREOF, the grantor(s) have executed this deed on the date set forth above.

**DECLAN GALLAGHER** 

LAUREN V. GALLAGHER

County of

The foregoing instrument was acknowledged before me this day of October, 20 21, by DECLAN GALLAGHER and LAUREN V. GALLAGHER.

Witness my hand and official seal.

My commission expires: Feb. 25,2023

Notary Public

#### **EXHIBIT "A"**

# DEED FROM DECLAN AND LAUREN V. GALLAGHER TO THE COUNTY OF ADAMS, STATE OF COLORADO

#### Legal Description

Being a portion of Lot 1 Block 8 of the SHERRELWOOD ESTATES FILING NO. 4, a Subdivision recorded on October 19, 1959 in File No. 10 Map 343 Reception No. 594561 in the Office of the Clerk and Recorder of Adams County, Colorado, located in the Northwest Quarter of Section 34, Township 2 South, Range 68 West of the 6<sup>th</sup> Principal Meridian, being more particularly described as follows:

Beginning at the Southwest Corner of said Lot 1, thence North 00°19'44" East, along the West line of said Lot 1, a distance of 16.00 feet;

Thence perpendicular from said West line, South 89°40'16" East, a distance of 2.50 feet to a point on a line being 2.50 feet Easterly and parallel with the West line of said Lot 1;

Thence South 00°19'44" West, along said line being 2.50 feet Easterly and parallel with the West line of said Lot 1, a distance of 16.00 feet to the South line of said Lot 1;

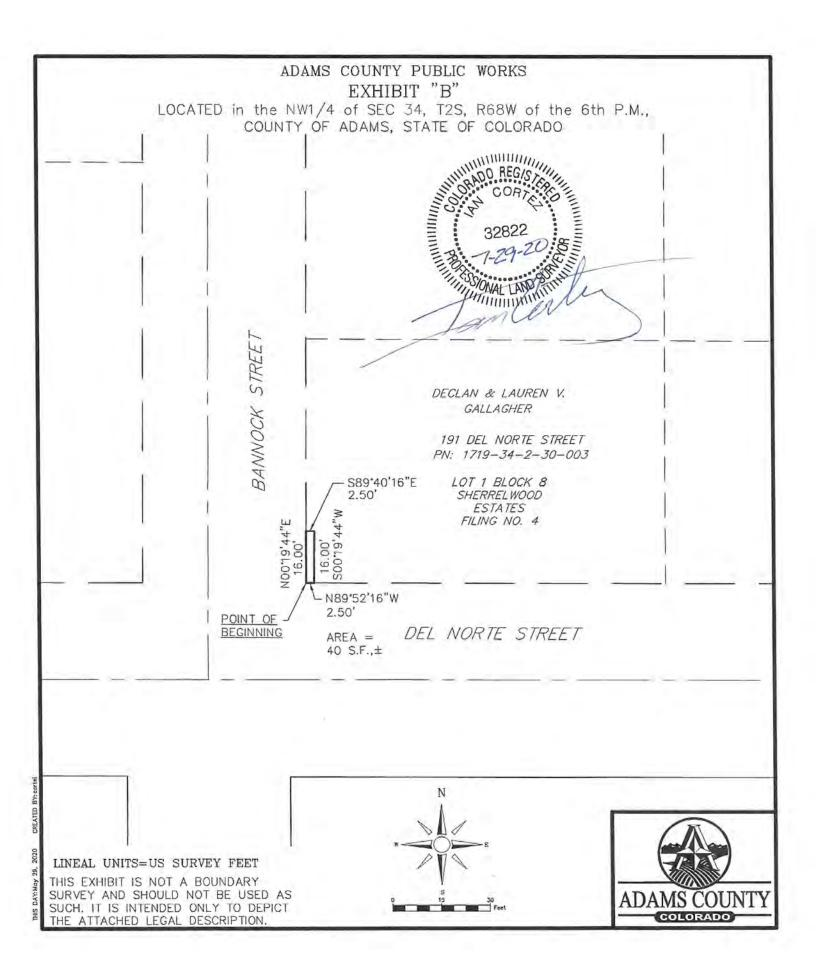
Thence North 89°52'16" West, along the South line of said Lot 1, a distance of 2.50 feet to the Point of Beginning.

Containing: 40 square feet, more or less.

Legal description prepared by:

Ian Cortez, PLS Colorado Professional Land Surveyor No. 32822 For and on behalf of: Adams County, Colorado

Exhibit "B" attached and hereby made a part thereof.



#### AGENDA ITEM

## PLANNING COMMISSION FOR ADAMS COUNTY, STATE OF COLORADO

## RESOLUTION RECOMMENDING ACCEPTANCE OF A WARRANTY DEED FROM DECLAN GALLAGHER AND LAUREN V. GALLAGHER TO ADAMS COUNTY FOR RIGHT-OF-WAY PURPOSES

At the regular meeting for the Planning Commission for Adams County, Colorado, held at County Government Center in Brighton on Thursday the 24th day of February, 2022, the following proceedings and others were had and done, to wit:

WHEREAS, the Adams County Planning Commission has considered the advisability of acceptance by the Board of County Commissioners of a Warranty Deed from Declan Gallagher and Lauren V. Gallagher for right-of-way purposes on the following described land to wit:

Legal description as set forth in Exhibit "A" attached hereto and incorporated herein by this reference.

WHEREAS, this Warranty Deed is in conjunction with the Miscellaneous Concrete and ADA Ramps Project along the Broadway Street-Conifer Road corridor from U.S. Highway 36 to 84<sup>th</sup> Avenue, located in the Northwest Quarter of Section 34, Township 2 South, Range 68 West of the 6<sup>th</sup> Principal Meridian, County of Adams, State of Colorado.

NOW, THEREFORE, BE IT RESOLVED, that the Adams County Planning Commission recommends to the Board of County Commissioners that said Warranty Deed from Declan Gallagher and Lauren V. Gallagher be accepted by the Board of County Commissioners.

Upon a motion duly made and seconded, the foregoing resolution was adopted.

I, Zohn F. Driest, Chairperson/Acting Chairperson of the Adams County Planning Commission do hereby certify that the annexed foregoing resolution is a true and correct record of the proceedings of the Adams County Planning Commission.

Chairperson/Acting Chairperson Adams County Planning Commission



#### PUBLIC HEARING AGENDA ITEM

DATE OF PUBLIC HEARING: August 2, 2022
SUBJECT: Resolution accepting Quitclaim Deed conveying property from Security Realty Company to
Adams County for right-of-way purposes
FROM: Brian Staley, P.E., PTOE, RSP, Director of Public Works
Janet Lundquist, Deputy Director of Public Works
AGENCY/DEPARTMENT: Public Works
HEARD AT STUDY SESSION ON: N/A
AUTHORIZATION TO MOVE FORWARD:   YES   NO
<b>RECOMMENDED ACTION:</b> That the Board of County Commissioners approve a resolution for accepting a Quitclaim Deed for the acquisition of property needed for road right-of-way.

**BACKGROUND:** Adams County is in the process of acquiring right-of-way and temporary construction easements along York Street from 78<sup>th</sup> Avenue to 88<sup>th</sup> Avenue for the York Street Improvement Project. Security Realty Company has executed a Quitclaim Deed to Adams County for right-of-way purposes. The property is located in the Northeast Quarter of Section 35, Township 2 South, Range 68 West of the 6<sup>th</sup> Principal Meridian. The Quitclaim Deed will convey property needed for the York Street Phase 2 CIP project.

#### AGENCIES, DEPARTMENTS OR OTHER OFFICES INVOLVED:

Adams County Public Works, Office of the County Attorney and Adams County Board of County Commissioners.

#### **ATTACHED DOCUMENTS:**

Quitclaim Deed Draft resolution Planning Commission Resolution

Revised 06/2016 Page 1 of 2

#### **FISCAL IMPACT:**

Please check if there is no fiscal section below.	impact ⊠. If	there is fisc	cal impact, pl	ease fully com	plete the
<b>Fund:</b> 13					
Cost Center: 3056					
			Object Account	Subledger	Amount
Current Budgeted Revenue:					
Additional Revenue not included in	n Current Budge	et:			
<b>Total Revenues:</b>				=	
			Object Account	Subledger	Amount
Current Budgeted Operating Expen		D 1			
Add'l Operating Expenditure not in		nt Budget:			
Current Budgeted Capital Expendit		D 1 /			
Add'l Capital Expenditure not inclu	ided in Current	Budget:			Ф.
<b>Total Expenditures:</b>				-	\$
New FTEs requested:	☐ YES	⊠ NO			
Future Amendment Needed:	☐ YES	⊠ NO			
Additional Note:					

Revised 06/2016 Page 2 of 2

## BOARD OF COUNTY COMMISSIONERS FOR ADAMS COUNTY, STATE OF COLORADO

# RESOLUTION ACCEPTING QUITCLAIM DEED CONVEYING PROPERTY FROM SECURITY REALTY COMPANY TO ADAMS COUNTY FOR RIGHT-OF-WAY PURPOSES

WHEREAS, Adams County is in the process of acquiring right-of-way for the York Street Capital Improvement Program Project - York Street from 78<sup>th</sup> Avenue to 88<sup>th</sup> Avenue ("Project"); and,

WHEREAS, the right-of-way parcel is from property located in the Northeast Quarter of Section 35, Township 2 South, Range 68 West of the 6<sup>th</sup> Principal Meridian, County of Adams, State of Colorado and is owned by Security Realty Company ("Parcel RW-202C"); and,

WHEREAS, Adams County requires ownership of the Parcel RW-202C for construction of the Project; and,

WHEREAS, Security Realty Company has executed a Quitclaim Deed to convey Parcel RW-202C for road right-of-way purposes for York Street that complies with County standards and will benefit the citizens of Adams County; and,

WHEREAS, at a regular meeting of the Planning Commission for Adams County, Colorado, held at the County Government Center in Brighton on Thursday the 23<sup>rd</sup> day of June 2022, the Planning Commission recommended that the Board of County Commissioners accept said Quitclaim Deed.


NOW, THEREFORE, BE IT RESOLVED by the Board of County Commissioners, County of Adams, State of Colorado, that the Quitclaim Deed from Security Realty Company, a copy of which is attached hereto and incorporated herein by this reference, be and hereby is accepted.

Electronically Recorded RECEPTION#: 2022000046794,

5/26/2022 at 8:57 AM, 1 OF 2,

DocStamp: \$0.00

TD Pgs: 0 Josh Zygielbaum, Adams County, CO.



#### QUITCLAIM DEED

THIS DEED, made this 25th day of May, 2022, between Security Realty Company, whose legal address is 600 Josephine St, Denver, Colorado 80206, grantor(s) and The County of Adams, State of Colorado, a body politic, whose legal address is 4430 South Adams County Parkway, Brighton, Colorado 80601, grantee(s):

WITNESS, that the grantor, for and in consideration of the sum of One Hundred Four Thousand, One Hundred Fourteen and no hundredth (\$104,114.00) DOLLARS and other good and valuable consideration, the receipt and sufficiency of which is hereby acknowledged, has remised, released, sold and QUITCLAIMED, and by these presents does remise, release, sell and QUITCLAIM unto the grantee, its successors and assigns forever, all the right, title, interest, claim and demand which the grantor has in and to the real property, together with improvements, if any, situate, lying and being in the said County of Adams and State of Colorado, described as follows:

Legal description as set forth in Exhibit "A" attached hereto and incorporated herein by this reference.

Assessor's schedule or parcel numbers: all of 0171935100048

TO HAVE AND TO HOLD the same, together with all and singular the appurtenances and privileges thereunto belonging, or in anywise thereunto appertaining, and all the estate, right, title, interest and claim whatsoever of the grantor, either in law or equity, to the only proper use, benefit and behoove of the grantee, its successors and assigns forever.

The singular number shall include the plural, the plural the singular, and the use of any gender shall be applicable to all genders.

IN WITNESS WHEREOF, the grantor has executed this deed on the date set forth above.

Security Realty Co.

By: Bowen McDougal Its: Vice President

STATE OF COLORADO

) §

CITY AND COUNTY OF DENVER)

The foregoing instrument was acknowledged before me this 25<sup>th</sup> day of May, 2022 by Bowen McDougal as Vice President of Security Realty Company.

My commission expires:

MICHELE A SPENCER
Notary Public
State of Colorado
Notary ID# 19984030370
My Commission Expires 11-02-2022

Notaty Publi

Electronically Recorded RECEPTION#: 2022000046794,

5/26/2022 at 8:57 AM, 2 OF 2,

TD Pgs: 0 Josh Zygielbaum, Adams County, CO.

#### EXHIBIT "C"

# DEED FROM SECURITY REALTY COMPANY, TO THE COUNTY OF ADAMS, STATE OF COLORADO

#### Legal Description

Being that parcel of land described in the Redemption Certificate recorded on March 29, 1976 in Book 2053 Page 927 in the Office of the Clerk and Recorder of Adams County, Colorado, located in the Northeast Quarter of Section 35, Township 2 South, Range 68 West of the 6<sup>th</sup> Principal Meridian, being more particularly described as follows:

Commencing at the Southeast Corner of the North Half of said Northeast Quarter of Section 35, whence the Northeast Corner of the Northeast Quarter of said Section 35 bears North 00°12'25" East, a distance of 1316.24 feet; thence South 89°44'41" West, along the South line of the North Half of the Northeast Quarter said Section 35, a distance of 200.00 feet to the Southeast Corner of the parcel of land described in said Book 2053 Page 927, said corner being coincident with the Southwest Corner of the parcel of land described in the Quit Claim Deed recorded on January 9, 1958 in Book 691 Page 386 in said Office of the Adams County Clerk and Recorder, and the Point of Beginning:

Thence continuing South 89°44'41" West, along the South line of said Book 2053 Page 927 and said South line of the North Half of the Northeast Quarter of Section 35, a distance of 1,312.68 (1,312.95 – record) to the Southwest Corner of said Book 2053 Page 927;

Thence North 29°05'49" East, along the Westerly line of the parcel of land described in said Book 2053 Page 927, a distance 45.89 feet to the Northwest Corner thereof, said corner being coincident with the Southwest Corner of the Plot 1 of CIANCIO SUBDIVISION, FIRST FILING, a subdivision recorded on November 17, 1969 in File No. 12 Map No. 176 in said Office of the Adams County Clerk and Recorder;

Thence North 89°44'41" East, along the Northerly line of the parcel of land described in said Book 2053 Page 927, said line also being coincident with the South lines of Plots 1, 2, and 3 of said CIANCIO SUBDIVISION, FIRST FILING, a distance of 1,290.19 (1,290.79 – record) feet to the Northeast Corner of said Book 2053 Page 927;

Thence South 00°15'19" East, along the Easterly line of the parcel of land described in said Book 2053 Page 927, said line also being the Westerly line of the parcel of land described in said Book 691 Page 386, a distance of 40.00 feet to the <u>Point of Beginning</u>.

Containing: 52,057 square feet or 1.20 acres, more or less.

Legal description prepared by:

Ian Cortez, PLS Colorado Professional Land Surveyor No. 32822 For and on behalf of: Adams County, Colorado

## PLANNING COMMISSION FOR ADAMS COUNTY, STATE OF COLORADO

## RESOLUTION RECOMMENDING ACCEPTANCE OF A QUITCLAIM DEED FROM SECURITY REALTY COMPANY TO ADAMS COUNTY FOR RIGHT-OF-WAY PURPOSES

At the regular meeting for the Planning Commission for Adams County, Colorado, held at County Government Center in Brighton on Thursday the 23<sup>rd</sup> day of June 2022, the following proceedings and others were had and done, to wit:

WHEREAS, the Adams County Planning Commission has considered the advisability of acceptance by the Board of County Commissioners of a Quitclaim Deed from Security Realty Company for right-of-way purposes on the following described land to wit:

Legal description as set forth in Exhibit "A" attached hereto and incorporated herein by this reference.

WHEREAS, this Quitclaim Deed is in conjunction with the York Street Capital Improvement Program Project – York Street from 78<sup>th</sup> Avenue to 88<sup>th</sup> Avenue, for a portion of property located in the Northeast Quarter of Section 35, Township 2 South, Range 68 West of the 6<sup>th</sup> Principal Meridian, County of Adams, State of Colorado.

NOW, THEREFORE, BE IT RESOLVED, that the Adams County Planning Commission recommends to the Board of County Commissioners that said Quitclaim Deed from Security Realty Company be accepted by the Board of County Commissioners.

Upon a motion duly made and seconded, the foregoing resolution was adopted.

I, John F. Do Priest, Chairperson/Acting Chairperson of the Adams County Planning Commission do hereby certify that the annexed foregoing resolution is a true and correct record of the proceedings of the Adams County Planning Commission.

Chairperson/Acting Chairperson Adams County Planning Commission



#### PUBLIC HEARING AGENDA ITEM

DATE OF PUBLIC HEARING: August 2, 2022
SUBJECT: Resolution accepting Bargain and Sale Deed conveying property from Security Realty
Company to Adams County for right-of-way purposes
FROM: Brian Staley, P.E., PTOE, RSP, Director of Public Works
Janet Lundquist, Deputy Director of Public Works
AGENCY/DEPARTMENT: Public Works
HEARD AT STUDY SESSION ON: N/A
AUTHORIZATION TO MOVE FORWARD:   YES   NO
<b>RECOMMENDED ACTION:</b> That the Board of County Commissioners approve a resolution for accepting a Bargain and Sale Deed for the acquisition of property needed for road right-of-way.

**BACKGROUND:** Adams County is in the process of acquiring right-of-way and temporary construction easements along York Street from 78<sup>th</sup> Avenue to 88<sup>th</sup> Avenue for the York Street Improvement Project. Security Realty Company has executed a Bargain and Sale Deed to Adams County for right-of-way purposes. The property is located in the Northeast Quarter of Section 35, Township 2 South, Range 68 West of the 6<sup>th</sup> Principal Meridian. The Bargain and Sale Deed will convey property needed for the York Street Phase 2 CIP project.

#### **AGENCIES, DEPARTMENTS OR OTHER OFFICES INVOLVED:**

Adams County Public Works, Office of the County Attorney and Adams County Board of County Commissioners.

#### **ATTACHED DOCUMENTS:**

Bargain and Sale Deed Draft resolution Planning Commission Resolution

Revised 06/2016 Page 1 of 2

#### **FISCAL IMPACT:**

Please check if there is no fiscal section below.	impact ⊠. If	there is fisc	cal impact, pl	ease fully com	plete the
<b>Fund:</b> 13					
Cost Center: 3056					
			Object Account	Subledger	Amount
Current Budgeted Revenue:					
Additional Revenue not included in	Current Budge	t:			
<b>Total Revenues:</b>					
		,		-	
			Object Account	Subledger	Amount
Current Budgeted Operating Expen					
Add'l Operating Expenditure not in		nt Budget:			
Current Budgeted Capital Expendit					
Add'l Capital Expenditure not inclu	ded in Current l	Budget:			
<b>Total Expenditures:</b>				_	\$
New FTEs requested:	☐ YES	⊠ NO			
<b>Future Amendment Needed:</b>	☐ YES	⊠ NO			
Additional Note:					

Revised 06/2016 Page 2 of 2

## BOARD OF COUNTY COMMISSIONERS FOR ADAMS COUNTY, STATE OF COLORADO

# RESOLUTION ACCEPTING BARGAIN AND SALE DEED CONVEYING PROPERTY FROM SECURITY REALTY COMPANY TO ADAMS COUNTY FOR RIGHT-OF-WAY PURPOSES

WHEREAS, Adams County is in the process of acquiring right-of-way for the York Street Capital Improvement Program Project - York Street from 78<sup>th</sup> Avenue to 88<sup>th</sup> Avenue ("Project"); and,

WHEREAS, the right-of-way parcels are from property at 7801 York Street, located in the Northeast Quarter of Section 35, Township 2 South, Range 68 West of the 6<sup>th</sup> Principal Meridian, County of Adams, State of Colorado and is owned by Security Realty Company ("Parcel RW-202A and RW-202B"); and,

WHEREAS, Adams County requires ownership of the Parcels RW-202A and RW-202B for construction of the Project; and,

WHEREAS, Security Realty Company has executed a Bargain and Sale Deed to convey Parcels RW-202A and RW-202B for road right-of-way purposes for York Street that complies with County standards and will benefit the citizens of Adams County; and,

WHEREAS, at a regular meeting of the Planning Commission for Adams County, Colorado, held at the County Government Center in Brighton on Thursday the 23<sup>rd</sup> day of June 2022, the Planning Commission recommended that the Board of County Commissioners accept said Bargain and Sale Deed.

NOW, THEREFORE, BE IT RESOLVED by the Board of County Commissioners, County of Adams, State of Colorado, that the Bargain and Sale Deed from Security Realty Company, a copy of which is attached hereto and incorporated herein by this reference, be and hereby is accepted.

Electronically Recorded RECEPTION#: 2022000046793,

5/26/2022 at 8:57 AM, 1 OF 5,

DocStamp: \$0.00

**FD Pgs: 0 Josh Zygielbaum, Adams County, CO.** 

#### BARGAIN AND SALE DEED

KNOW ALL BY THESE PRESENTS, That Security Realty Co. (whether one, or more than one), the "Grantor," whose legal address is 600 Josephine St., Denver, CO 80206,

NO DOCUMENTARY FEE NEEDED ADAMS COUNTY IS EXEMPT

for the consideration of the sum of NINETY-FOUR THOUSAND, THIRTY AND 00/100 DOLLARS, (\$94,030.00), in hand paid, hereby sells and conveys to the County of Adams, State of Colorado, a body politic (whether one, or more than one), the "Grantee," whose legal address is 4430 South Adams County Parkway, Brighton, CO 80601, the following real property situate in the County of Adams and State of Colorado, to wit:

Legal description as set forth in Exhibits "A" attached hereto and incorporated herein by this reference.

also known by street address as: a portion of 7801 York Street, Denver, CO 80229 and assessor's schedule or parcel number: part of 0171935100014 with all its appurtenances.

Signed this 25th day of May, 2022.

Security Realty Company

By: Bowen McDongal

Its: Vice President

STATE OF COLORADO

CIT YAND COUNTY OF DENVER

The foregoing instrument was acknowledged before me this 25th day of May, 2022 by Bowen McDougal as Vice President of Security Realty Company.

Witness my hand and official seal.

My commission expires:

MICHELE A SPENCER
Notary Public
State of Colorado
Notary ID # 19984030370
My Commission Expires 11-02-

othison, PLS 29417, For and on Behalf of Petroleum Field Services, LLC, d.b.a Ascent Geomatics Solutions, 8620

Wolff Court, Westminster, CO 80031

Name and Address of Person Creating Newly Created Legal Description (§38-35-106.5, C.R.S.)

Electronically Recorded RECEPTION#: 2022000046793,

5/26/2022 at 8:57 AM, 2 OF 5,

TD Pgs: 0 Josh Zygielbaum, Adams County, CO.

# EXHIBIT "A" RIGHT-OF-WAY NUMBER: RW-202A PROJECT NUMBER: IMP-3056-1603 SECTION 35, TOWNSHIP 2 SOUTH, RANGE 68 WEST SIXTH PRINCIPAL MERIDIAN ADAMS COUNTY

#### **DESCRIPTION**

A tract or parcel of land No. RW-202A of Adams County Project Number IMP-3056-1603, containing 820 square feet, more or less, being a portion of that parcel of land described in Redemption Certificate No 18663 recorded on May 28, 1981, in Book 2557, Page 755, of the records of the Adams County Clerk and Recorders Office, situated in the Northeast Quarter of Section 35 Township 2 South, Range 68 West of the 6<sup>th</sup> Principal Meridian, County of Adams, State of Colorado, being more particularly described as follows:

**COMMENCING** at the Northeast corner of Section 35 whence the East Line of the Northeast quarter of Section 35 bears S00°12′25″W a distance of 2632.49 feet;

THENCE S09°52′55″W a distance of 1296.44 feet to the southeast corner of said parcel and the **POINT OF BEGINNING PARCEL RW-202A**;

Thence S89°44'41"W along the southerly boundary of said parcel, a distance of 82.10 feet to a point on the westerly boundary of said parcel;

Thence departing said southerly boundary N00°14'16"E along the westerly boundary of said parcel, a distance of 10.00 feet;

Thence departing said westerly boundary N89°44'41"E a distance of 81.98 feet to a point on the easterly boundary of said portion of parcel;

Thence S00°26'16"E along said easterly boundary, a distance of 10.00 feet to the **POINT OF BEGINNING PARCEL RW-202A**.

Containing 820 sq. ft. +/-

l, Jerry R. Johnson, Colorado Professional Surveyor in the State of Colorado, do hereby certify that this easement description and the field survey on the ground upon which it is based were performed by me or under my direct supervision.

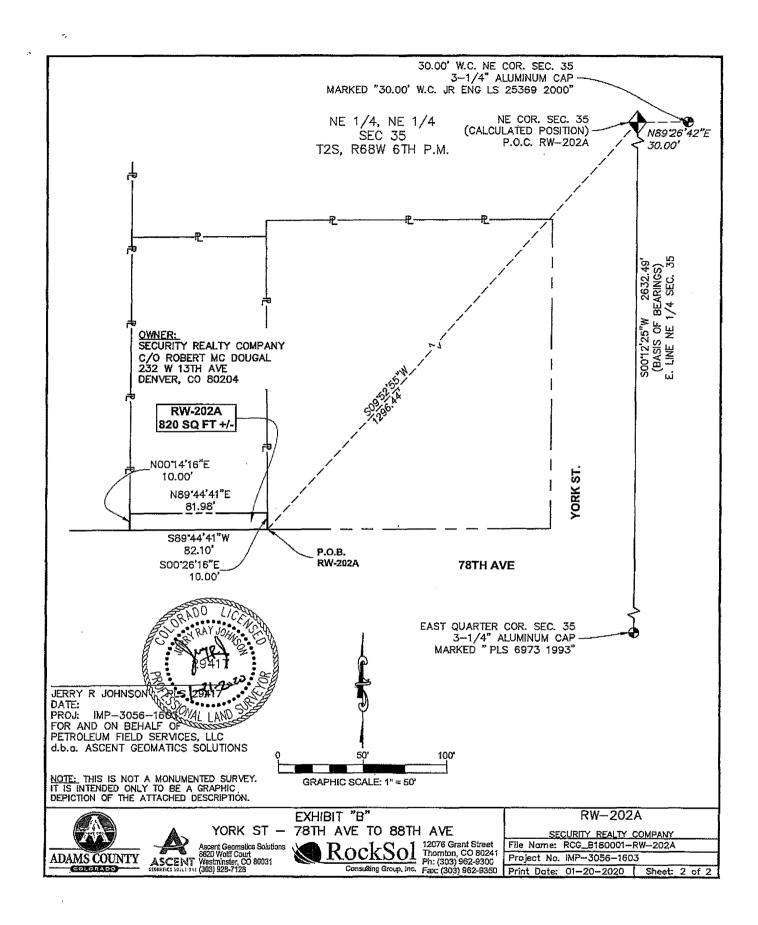
Jerry R. Johnson, PLS 29417 Date: For and on Behalf of Petroleum Field Services, LLC d.b.a. Ascent Geomatics Solutions



Sheet 1 of 2

Electronically Recorded RECEPTION#: 2022000046793, 5/26/2022 at 8:57 AM, 3 OF 5,

TD Pgs: 0 Josh Zygielbaum, Adams County, CO.



Electronically Recorded RECEPTION#: 2022000046793,

5/26/2022 at 8:57 AM, 4 OF 5,

TD Pgs: 0 Josh Zygielbaum, Adams County, CO.

# EXHIBIT "A" RIGHT-OF-WAY NUMBER: RW-202B PROJECT NUMBER: IMP-3056-1603 SECTION 35, TOWNSHIP 2 SOUTH, RANGE 68 WEST SIXTH PRINCIPAL MERIDIAN ADAMS COUNTY

#### **DESCRIPTION**

A tract or parcel of land No. RW-202B of Adams County Project Number IMP-3056-1603, containing 6,413 square feet, more or less, being a portion of that parcel of land described in Redemption Certificate No 18663 recorded on May 28, 1981, in Book 2557, Page 755, of the records of the Adams County Clerk and Recorders Office, situated in the Northeast Quarter of Section 35 Township 2 South, Range 68 West of the 6<sup>th</sup> Principal Meridian, County of Adams, State of Colorado, being more particularly described as follows:

**COMMENCING** at the Northeast corner of Section 35 whence the East Line of the Northeast quarter of Section 35 bears S00°12′25″W a distance of 2632.49 feet;

THENCE S02°27'00"W a distance of 1277.62 feet to the southeast corner of said parcel and the **POINT OF BEGINNING PARCEL RW-202B**;

Thence S89°44'41"W along the southerly boundary of said parcel, a distance of 167.88 feet to a point on the westerly boundary of said parcel;

Thence departing said southerly boundary N00°26'16"E along said westerly boundary, a distance of 10.00 feet;

Thence N89°44'41"E a distance of 120.83 feet;

Thence N47°32'37"E a distance of 29.06 feet;

Thence N00°45'37"E a distance of 160.76 feet to a point on the northerly boundary of said parcel; Thence N89°44'23"E along northerly boundary of said parcel a distance of 24.24 feet to a point on the easterly boundary of said parcel;

Thence S00°12'25"W along easterly boundary of said parcel, a distance of 190.26 feet to the **POINT OF BEGINNING PARCEL RW-202B**.

Containing 6,413 sq. ft. +/-

i, Jerry R. Johnson, Colorado Professional Surveyor in the State of Colorado, do hereby certify that this easement description and the field survey on the ground upon which it is based were performed by me or under my direct supervision.

Jerry R. Johnson, PLS 29417

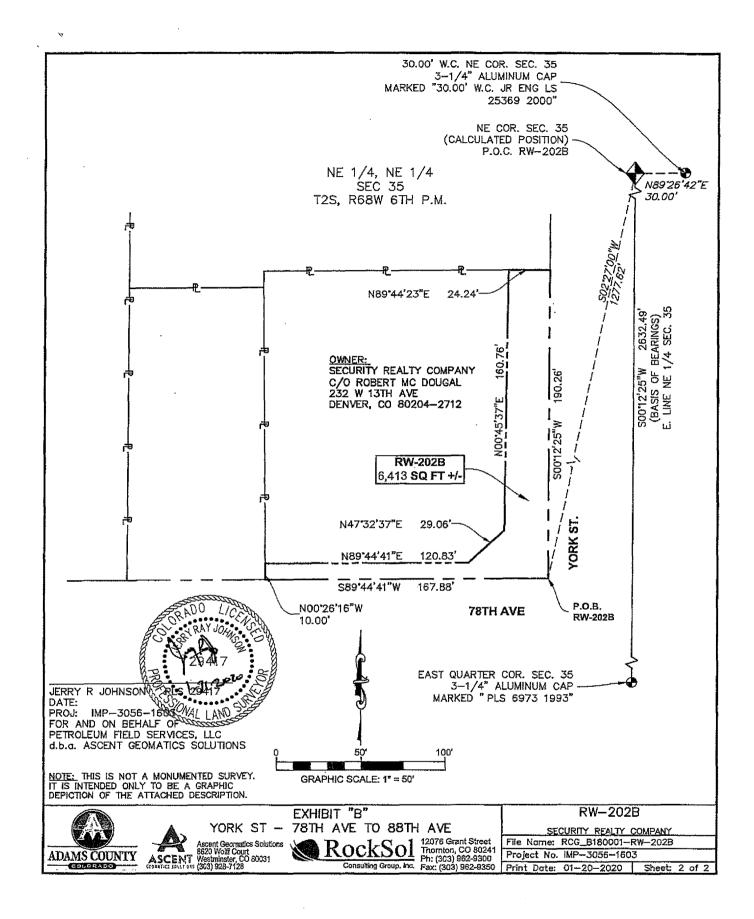
Date:
For and on Behalf of
Petroleum Field Services, LLC
d.b.a. Ascent Geomatics Solutions



Sheet 1 of 2

Electronically Recorded RECEPTION#: 2022000046793, 5/26/2022 at 8:57 AM, 5 OF 5,

TD Pgs: 0 Josh Zygielbaum, Adams County, CO.



### PLANNING COMMISSION FOR ADAMS COUNTY, STATE OF COLORADO

#### RESOLUTION RECOMMENDING ACCEPTANCE OF A BARGAIN AND SALE DEED FROM SECURITY REALTY COMPANY TO ADAMS COUNTY FOR RIGHT-OF-WAY PURPOSES

At the regular meeting for the Planning Commission for Adams County, Colorado, held at County Government Center in Brighton on Thursday the 23<sup>rd</sup> day of June 2022, the following proceedings and others were had and done, to wit:

WHEREAS, the Adams County Planning Commission has considered the advisability of acceptance by the Board of County Commissioners of a Bargain and Sale Deed from Security Realty Company for right-of-way purposes on the following described land to wit:

Legal description as set forth in Exhibit "A" attached hereto and incorporated herein by this reference.

WHEREAS, this Bargain and Sale Deed is in conjunction with the York Street Capital Improvement Program Project – York Street from 78<sup>th</sup> Avenue to 88<sup>th</sup> Avenue, for a portion of property with address of 7801 York Street, located in the Northeast Quarter of Section 35, Township 2 South, Range 68 West of the 6<sup>th</sup> Principal Meridian, County of Adams, State of Colorado.

NOW, THEREFORE, BE IT RESOLVED, that the Adams County Planning Commission recommends to the Board of County Commissioners that said Bargain and Sale Deed from Security Realty Company be accepted by the Board of County Commissioners.

Upon a motion duly made and seconded, the foregoing resolution was adopted.

1, Tohn F. Doriest, Chairperson/Acting Chairperson of the Adams County Planning Commission do hereby certify that the annexed foregoing resolution is a true and correct record of the proceedings of the Adams County Planning Commission.

Chairperson/Acting Chairperson Adams County Planning Commission



#### PUBLIC HEARING AGENDA ITEM

DATE OF PUBLIC HEARING: August 2, 2022
SUBJECT: Development Agreement with Trash Mahal Colorado, LLC
<b>FROM:</b> Jenni Grafton Hall, Director; Chase Evans, Deputy Director; Jen Rutter, Planning & Development Manager; Eden Steele, Civil Engineer II
AGENCY/DEPARTMENT: Community & Economic Development
HEARD AT STUDY SESSION ON: N/A
AUTHORIZATION TO MOVE FORWARD:  YES  NO
<b>RECOMMENDED ACTION:</b> That the Board of County Commissioners approve the Development Agreement from Trash Mahal Colorado, LLC for the completion of improvements described in the Development Agreement for the property located at 461 E 66th Avenue.

#### **BACKGROUND:**

In February 2021, the property located at 461 E 66th Avenue was rezoned to Industrial-2 under case number RCU2020-00023. The property was purchased by Trash Mahal Colorado, LLC ("Developer"), with the intention of constructing a warehouse/office building and large parking lot to serve their business operations. The Developer is requesting to enter into a Development Agreement with the County to construct public infrastructure to include full-depth improvements to the existing E 66th Avenue cross-section, as recommended by the off-site Geotechnical Report performed by Earth Engineering Consultants, Inc. The improvements to the E 66th Avenue right-of-way include a 24-foot asphalt road, extending from the site access point at the west end of E 66th Avenue to approximately 180 feet west of the Washington Street intersection. Private onsite improvements include an extended detention basin and water quality facility to mitigate development of the site. The subject Development Agreement is required to ensure that public improvements associated with the development are constructed, inspected, and accepted for future maintenance by the County in conformance with County Development Standards and Regulations.

As a requirement of the Development Agreement, the Developer has furnished to the County an acceptable form of surety, releasable only by the County, to guarantee compliance with the Development Agreement. Said collateral is in the amount of, \$229,096.71.

Revised 06/2016 Page 1 of 3

#### **AGENCIES, DEPARTMENTS OR OTHER OFFICES INVOLVED:**

Public Works Department (Adams County)
County Attorney's Office (Adams County)
Colorado Department of Transportation
Adams County Fire Protection District
North Washington Street Water and Sanitation District
Fisher Ditch Company

#### **ATTACHED DOCUMENTS**:

Resolution
Development Agreement

Revised 06/2016 Page 2 of 3

#### **FISCAL IMPACT:**

Please check if there is no fiscal section below.	impact ⊠. If	there is fisc	cal impact, pl	ease fully com	plete the
<b>Fund:</b> 13					
Cost Center: 13					
			Object Account	Subledger	Amount
Current Budgeted Revenue:					
Additional Revenue not included in	n Current Budge	et:			
<b>Total Revenues:</b>					
			Object	Subledger	Amount
			Account	Subleuger	Amount
Current Budgeted Operating Exper	nditure:		110000110		
Add'l Operating Expenditure not in		nt Budget:			
Current Budgeted Capital Expendi	ture:				
Add'l Capital Expenditure not inclu	ıded in Current l	Budget:			
Total Expenditures:		_			
New FTEs requested:	□YES	⊠ NO		•	
•					
Future Amendment Needed:	☐ YES	⊠ NO			
Additional Note:					

Revised 06/2016 Page 3 of 3

### BOARD OF COUNTY COMMISSIONERS FOR ADAMS COUNTY STATE OF COLORADO

## RESOLUTION APPROVING DEVELOPMENT AGREEMENT BETWEEN ADAMS COUNTY AND TRASH MAHAL COLORADO, LLC

Resolution 2022-XXX

WHEREAS, it is provided by resolution of the Board of County Commissioners, County of Adams, that Trash Mahal Colorado, LLC ("Developer") shall enter into a written agreement with the County prior to the installation of public and/or private improvements; and,

WHEREAS, Developer is the owner of certain real property located at 461 E 66<sup>th</sup> Avenue; and,

WHEREAS, the County and the Developer wish to enter into a Development Agreement for public improvements as required pursuant to Case Number EGR2021-00025 and more specifically described in the Development Agreement; and,

WHEREAS, the Adams County Community and Economic Development Department recommends approval of the attached Development Agreement with Trash Mahal Colorado, LLC for Case Number EGR2021-00025.

NOW, THEREFORE, BE IT RESOLVED, by the Board of County Commissioners, County of Adams, State of Colorado, that the Development Agreement between Adams County and Trash Mahal Colorado, LLC, a copy of which is attached hereto and incorporated herein by this reference, be approved.

BE IT FURTHER RESOLVED that the Chair of the Board of County Commissioners be authorized to execute said Development Agreement on behalf of the County of Adams, State of Colorado.

#### DEVELOPMENT AGREEMENT

THIS AGREEMENT is made and entered into this \_\_\_ day of \_\_\_ . 20\_\_, between Trash Mahal Colorado, LLC, a Limited Liability Corporation qualified to do business in Colorado ("Developer"), whose address is 461 E 66th Avenue and the Board of County Commissioners of the County of Adams, State of Colorado ("County"), whose address is 4430 S. Adams County Parkway, Brighton, CO 80601.

#### WITNESSETH:

WHEREAS, Developer is the owner of real property in the County of Adams, State of Colorado, as described in Exhibit "A" attached hereto, and by this reference made a part hereof.

WHEREAS, it is provided by resolution of the Board of County Commissioners, County of Adams, that where designated the Developer shall have entered into a written agreement with the County to install public and/or private improvements, and to deed land for public purposes or right-of-way.

NOW. THEREFORE, in consideration of the foregoing, the parties hereto promise, covenant, and agree as follows:

- Engineering Services. Developer shall furnish, at its own expense, all engineering and other services in connection with the design and construction of the improvements described and detailed on Exhibit "B" attached hereto, and by this reference made a part hereof ("Improvements").
- Drawings and Estimates. The Developer shall furnish drawings and cost estimates for all
  improvements described and detailed on Exhibit "B" for approval by the County. Upon
  request, the Developer shall furnish one set of reproducible "as built" drawings and a final
  statement of construction costs to the County.
- Construction. Developer shall furnish and construct, at its own expense and in accordance
  with drawings and materials approved by the County, the improvements described and
  detailed on Exhibit "B".
- 4. Time for Completion. Improvements shall be completed according to the terms of this agreement within "construction completion date" appearing in Exhibit "B". The Director of Community and Economic Development Department may for good cause grant extension of time for completion of any part or all of improvements appearing on said Exhibit "B". Any extension greater than 180 days may be approved only by the Board of County Commissioners. All extensions of time shall be in written form only.
- 5. Warranties of Developer. Developer warrants that the Improvements shall be installed in good workmanlike manner and in substantial compliance with the Plans and requirements of this Agreement and shall be substantially free of defects in materials and workmanship. These warranties of Developer shall remain in effect until Preliminary Acceptance of the improvements by the County.
- 6. Guarantee of Compliance. Developer shall furnish to the County a cash escrow deposit or other acceptable collateral, releasable only by the County, to guarantee compliance with this agreement. Said collateral shall be in the amount of \$229,096.71 including twenty percent (20%) to cover administration and five percent (5%) per year for the term of the Agreement to cover inflation. Upon approval of the final plat, completion of said improvements constructed according to the terms of this agreement, and preliminary acceptance by the Director of Public Works in accordance with section 5-02-05-01 of the County's Development Standards and Regulations, the collateral shall be released. Completion of said improvements shall be determined solely by the County, and a reasonable part of said collateral, up to 20%, may be retained to guarantee maintenance of public improvements for a period of one year from the date of preliminary acceptance.

Collateral shall be furnished in the amount required and in a form acceptable to the Board of County Commissioners prior to Building or Construction Permit issuance. No Certificate of

Occupancy shall be issued until the improvements described in Exhibit "B" have been preliminarily accepted by the Department of Public Works.

- 7. Acceptance and Maintenance of Public Improvements. All improvements designated "public" on Exhibit "B" shall be public facilities and become the property of the County or other public agencies upon acceptance. During the period of one year from and after the acceptance of public improvements, the Developer shall, at its own expense, make all needed repairs or replacement due to defective materials or workmanship which, in the opinion of the County, becomes necessary. If, within ten days of written notice to the Developer from the County requesting such repairs or replacements, the Developer has not undertaken with due diligence to make the same, the County may make such repairs or replacements at the Developer's expense. In the case of an emergency such written notice may be waived.
- 8. Successors and Assigns. This agreement shall be binding upon the heirs, executors, personal representatives, successors, and assigns of the Developer, and shall be deemed a covenant running with the real property as described in Exhibit "A" attached hereto.
- Improvements and Dedication. The undersigned Developer hereby agrees to provide the following improvements, and dedicate described property.

#### A. Improvements.

Public Improvements:

The public improvements include full-depth improvements for the existing E 66<sup>th</sup> Ave as recommended by the off-site Geotechnical Report performed by Earth Engineering Consultants, Inc. The improvement to the E 66th Ave right-of-way includes a 24-foot asphalt road, extending from the site access point at the west end of E 66<sup>th</sup> Ave to approximately 180 feet west of the Washington Street intersection.

See Exhibit "B" for description, estimated quantities and estimated construction costs.

Private Improvements:

The private improvements include the on-site detention pond and grass swale (Swale S). The detention pond improvements including the concrete rundowns, pond access road, forebays, trickle channel, outlet structure, spillway wall, and concrete spillway slope paving.

See Exhibit "B" for description, estimated quantities and estimated construction costs.

The improvements shall be constructed in accordance with all County requirements and specifications in accordance with the approved plans and time schedule as indicated in Exhibit "B".

B. Public dedication of land for right-of-way purposes or other public purpose. Upon approval of this agreement by the Board of County Commissioners, the Developer hereby agrees to convey by warranty deed to the County of Adams the following described land for right-of-way or other public purposes:

An access easement shall be dedicated to the County through the site to provide access to the on-site detention pond.

10. Default by Developer. A default by the Developer shall exist if (a) Developer fails to construct the Development Improvements in substantial compliance with the Plans and the other requirements of this Agreement; (b) Developer fails to complete construction of the Improvements by the Completion Date provided herein as the same may be extended; (c) Developer fails to cure any noncompliance specified in any written notice of noncompliance within a reasonable time after receipt of the notice of noncompliance; (d) Developer otherwise breaches or fails to comply with any obligation of Developer under this Agreement.

- A. Remedies of County. If the County, after notice, determines that a default by Developer exists, and if Developer fails to cure such default within the time specified by the County, the County shall be entitled to (a) make a draw on the collateral for the amount reasonably determined by the County to be necessary to cure the default in a manner consistent with the approved Plans up to the face amount of the Collateral; and (b) sue the Developer for recovery of any amount necessary to cure the default over and above the amount available in the Collateral provided.
- B. County Right to Completion of Development Improvements. The right of the County to complete or cause completion of the Improvements as herein provided shall include the following rights:
  - a. The County shall have the right to complete the Development Improvements, in substantial accordance with the plans, the estimated costs, and other requirements of this Agreement, either itself or by contract with a third party or by assignment of its rights to a successor developer who has acquired the Property by purchase, foreclosure, or otherwise. The County, any contractor under the County, or any such successor developer, their agents, subcontractors and employees shall have the non-exclusive right to enter upon the Property described in Exhibit "A" to complete said Improvements.
- C. Use of Funds by County. Any funds obtained by the County through Collateral, or recovered by the County from Developer by suit or otherwise, shall be used by the County to pay the costs of completion of the Improvements substantially in accordance with the Plans and the other Requirements of this Agreement and to pay the reasonable costs and expenses of the County in connection with the default by Developer, including reasonable attorneys' fees.

Developer Trash Mahal Colorado, LLC  By: Shaun Hollis, Majority Owner		
The foregoing instrument was acknowledged by 2022 by Shawn W Hells	perfore me this 15th day of July	
My commission expires: 8/27/2024  Address: 6/30 Huron 5t Denver Co 80221	Guerra L Coo	YVONNE L COOK NOTARY PUBLIC - STATE OF COLORA NOTARY ID 19964014653 MY COMMISSION EXPIRES AUG 27, 20
APPROVED BY resolution at the meeting of _		, 20
Collateral to guarantee compliance with this as shall be required in the amount of \$229,096.7 collateral is furnished in the amount required Commissioners.	71. No building permits shall be is	ssued until said
ATTEST:	BOARD OF COUNTY COM ADAMS COUNTY, COLOR	

Chair

Clerk of the Board

#### EXHIBIT A

#### **Legal Description:**

Lot 1, Mapleton Addition Amendment No. 6, County of Adams, State of Colorado

#### EXHIBIT B

#### BLUE BEAR WASTE

DEVELOPMENT AGREEMENT - EGR2021-00025 June 17, 2022

PUBLIC IMPROVEMENTS: E SETH AVENUE

DESCRIPTION	UNIT	QUANTITY	UNIT PRICE,\$		TOTAL COST, \$
Demo Existing Asphalt (E 66th Ave)	sf	10,462	\$ 2.00	8	20,923.60
Demo Existing Concrete (E 66th Ave)	sf	825	\$ 200	\$	1,650,34
Sawcut Existing Asphalt at E 66th Ave connection	lf lf	43	\$ 4.00	5	173.94
Surface to Surface Earthwork Cut to Fill (Assumed 10% shrink)	CY	46	\$ 5.00	\$	228.30
Surface to Surface Earthwork Cut and temp stockpile excess	cy	1,943	\$ 4.00	5	7,773.40
Scarify, Moisture Condition, & Re-compact (12")	97	1,142	\$ 3.00	\$	3,426.00
Aggregate Base Course (8")	39	1,142	5 10.00	\$	11,420,00
Roadway Fine Grading	97	1,142	\$ 1.00	\$	1,142.00
6° Depth Asphalt	sy	1,142	\$ 45.00	8	51,390.00
			SUBTOTAL:	4	98 127 59

DESCRIPTION	UNIT	QUANTITY	UNIT PRICE . \$		TOTAL COST, S
Demo Existing Asphalt (Drainage Easement)	sf	14,651	\$ 2.00	\$	29.301.75
Demo Existing Fence (Drainage Easement)	ls ls	.1	\$ 500.00	\$	500.00
Detention Pond Fine Grading	sy	1,628	\$ 1.00	\$	1,627.88
18" RCP	if .	15	\$ 110.00	\$	1,650,00
2' Cobble Pre-Treatment Trench	lf .	325	\$ 10.00	\$	3,250.00
2' Concrete Rundown Channel	If .	182	\$ 60.00	\$	10,920.00
1' Concrete Trickle Pan	lf .	163	\$ 10.00	\$	1,633,16
Pond Access Road	sf	1277	\$ 7.00	\$	8,942.42
Concrete Spillway Wall	су	- 5	\$ 600.00	\$	3,120.00
Spillway Concrete Slope Paving	sf	150	\$ 5.00	\$	750.00
Pond Concrete Forebay w/ 24" Thick Type M Soil Riprap	each	2	\$ 6,000.00	8	12,000.00
Pond Outlet Structure	each	1	\$ 10.000.00	\$	10,000.00
			SUBTOTAL:	\$	83,695,20

CONSTRUCTION COST ESTIMATE: \$ 181,822.79 20% ADMINISTRATION: \$ 36,364.56 5% INFLATION: \$ 10,909.37 TOTAL COLLATERAL: \$ 225,096.71

Estimated Construction Completion Date:

Initials or Signature of Developer:

Completion date: July 7, 2023



#### PUBLIC HEARING AGENDA ITEM

DATE OF PUBLIC HEARING: August 2, 2022
SUBJECT: Resolution approving right-of-way agreement between Adams County and Central 62
Acquisitions, LLC, for property necessary for the 62 <sup>nd</sup> Avenue Roadway and Drainage Improvements
Project from Pecos Street to Washington Street
FROM: Brian Staley, P.E., PTOE, RSP, Director of Public Works
Janet Lundquist, Deputy Director of Public Works
AGENCY/DEPARTMENT: Public Works
HEARD AT STUDY SESSION ON: N/A
AUTHORIZATION TO MOVE FORWARD:   YES   NO
<b>RECOMMENDED ACTION:</b> That the Board of County Commissioners approves the right-of-way agreement for acquisition of property interests needed for the 62 <sup>nd</sup> Avenue Improvements Project.

#### **BACKGROUND**:

Adams County is in the process of acquiring property interests along the  $62^{nd}$  Avenue corridor from Pecos Street to Washington Street for the  $62^{nd}$  Avenue Roadway Improvement Project. The intention of this Project is to identify and improve the overall roadway and drainage of  $62^{nd}$  Avenue. Attached is a copy of the right-of-way agreement between Adams County and Central 62 Acquisitions, LLC, for acquisition of property interests in the amount of \$36,920.00. The attached resolution allows the County to acquire ownership of the property interests needed for the use of the public and provide the necessary documents to close on the property.

#### **AGENCIES, DEPARTMENTS OR OTHER OFFICES INVOLVED:**

Adams County Public Works, Office of the County Attorney and Adams County Board of County Commissioners.

#### **ATTACHED DOCUMENTS:**

Draft resolution Right-of-way agreement

Revised 06/2016 Page 1 of 2

FISCAL IMPACT:				
Please check if there is no fiscal impact . If there section below.	is fisc	al impact, plo	ease fully com	plete the
Fund: 13				
Cost Center: 3056				
		Object Account	Subledger	Amount
Current Budgeted Revenue:				
Additional Revenue not included in Current Budget:				
Total Revenues:				
	ſ	Object	Subledger	Amount
Current Budgeted Operating Expenditure:		Account		
Add'l Operating Expenditure not included in Current Buc	loet.			
Current Budgeted Capital Expenditure:	agot.	9135	30562201	\$15,000,000
Add'l Capital Expenditure not included in Current Budge	et:	7100		412,000,000
Total Expenditures:				\$15,000,000
New FTEs requested:	NO			
Future Amendment Needed: YES	] NO			

**Additional Note:** 

Page 2 of 2 Revised 06/2016

## BOARD OF COUNTY COMMISSIONERS FOR ADAMS COUNTY, STATE OF COLORADO

RESOLUTION APPROVING RIGHT-OF-WAY AGREEMENT BETWEEN ADAMS COUNTY AND CENTRAL 62 ACQUISITIONS, LLC, FOR PROPERTY NECESSARY FOR THE 62<sup>ND</sup> AVENUE ROADWAY AND DRAINAGE IMPROVEMENTS PROJECT FROM PECOS STREET TO WASHINGTON STREET

WHEREAS, Adams County is in the process of acquiring right-of-way and easements along 62<sup>nd</sup> Avenue corridor from Pecos Street to Washington Street for the 62<sup>nd</sup> Avenue Roadway and Drainage Improvements Project ("Project"); and,

WHEREAS, the intention of this Project is to identify and improve the overall roadway and drainage ("Improvements"); and,

WHEREAS, this right-of-way acquisition is a portion of 495 East 62<sup>nd</sup> Avenue, located in the Northeast Quarter of Section 10, Township 3 South, Range 68 West of the 6<sup>th</sup> Principal Meridian, County of Adams, State of Colorado, and owned by Central 62 Acquisitions, LLC ("Parcels RW-29A and RW-29B"); and,

WHEREAS, Adams County requires ownership of Parcels RW-29A and RW-29B for construction of the Improvements; and,

WHEREAS, Central 62 Acquisitions, LLC is willing to sell Parcels RW-29A and RW-29B to Adams County under the terms and conditions of the attached Right-of-Way Agreement.

NOW, THEREFORE, BE IT RESOLVED by the Board of County Commissioners, County of Adams, State of Colorado, that the attached Right-of-Way Agreement between Adams County and Central 62 Acquisitions, LLC, a copy of which is attached hereto and incorporated herein by this reference, be and hereby is approved.

BE IT FURTHER RESOLVED that the Chair of the Board of County Commissioners is hereby authorized to execute said Right-of-Way Agreement on behalf of Adams County.

#### Right-of-Way Agreement

This Agreement is made and entered into by and between Central 62 Acquisitions, LLC, a Delaware Limited Liability Company whose address is 4221 Brighton BLVD, Denver, Colorado 80216 ("Owner"), and the County of Adams, State of Colorado, a body politic, who address is 4430 South Adams County Parkway, Brighton, Colorado, 80601 ("County") for the conveyance of rights-of-way on property located at 495 E. 62<sup>nd</sup> Avenue hereinafter (the "Property") for the 62nd Avenue Widening Project (the "Project"). The legal description and conveyance documents for the interests on said Property are set forth in Exhibit A attached hereto and incorporated herein by this reference.

The compensation agreed to by the Owner and the County for the acquisition of the Property interests described herein is **THIRTY-SIX THOUSAND NINE HUNDRED TWENTY AND NO/100 DOLLARS (\$36,920.00),** including the performance of the terms of this Agreement, the sufficiency of which is hereby acknowledged. The parties further agree that the consideration shall consist of \$21,000.00 for the conveyance of road right-of-way and \$15,920.00 for property improvements. This consideration has been agreed upon and between the parties as the total just compensation due to the Owner and the consideration shall be given and accepted in full satisfaction of this Agreement.

In consideration of the above premises and the mutual promise and covenants below, the Owner and the County agree to the following:

- The Owner hereby warrants that the Owner is the sole Owner of the Property, that the Owner owns the Property in fee simple subject only to matters of record and that the Owner has the power to enter into this Agreement.
- The Owner agrees to execute and deliver to the County the attached conveyance documents on the property upon tender by the County of a warrant (check) for the compensation agreed upon as soon as possible following the execution of this agreement.
- 3. The Owner hereby irrevocably grants to the County possession and use of the property interests on the Property upon execution of this Agreement by the Owner and the County. This grant of possession shall remain in effect with respect to the Property until such time as the County obtains from the Owner the attached conveyance documents.
  - The Owner agrees to pay all taxes due on the Property (pro-rated through the date the Property is conveyed to the County for the current tax year) prior to tender by the County.
  - The County through its contractor shall assure that reasonable access shall be maintained to the Owner's property at all times for ingress and egress. If necessary,

- any full closure of access shall be coordinated between the contractor and the Owner and/or its agent. In no event shall access to Owner's Property be completely closed.
- The County will remove 4,925 square feet of irrigated sod, 2,775 square feet of decorative rock, 400 square feet of spreading plants and 1 tree. The County has included compensation for all items.
- 7. The Owner has entered into this Agreement acknowledging that the County has the power of eminent domain and required the Property for a public purpose.
- 8. If the Owner fails to consummate this agreement for any reason, except the County's default, the County may at its option, enforce this agreement by bringing an action against the Owner for specific performance.
- 9. This Agreement contains all agreements, understandings and promises between the Owner and the County, relating to the Project and shall be deemed a contact binding upon the Owner and County and extending to the successors, heirs and assigns.
- 10. The Owner shall be responsible for reporting proceeds of the sale to taxing authorities, including the submittal of Form 1099-S with the Internal Revenue Service, if applicable.
- 11. This Agreement has been entered into in the State of Colorado and shall be governed according to the laws thereof.

Owner: CENTRAL 62 ACQUISITIONS, LLC, A DELAWARE LIMITED LIABILITY
COMPANY

By: First July
Title: Vice President

Date: 1/5/2022

Approved:

BOARD OF COUNTY COMMISSIONERS-COUNTY OF ADAMS, STATE OF COLORADO

Chair Date

Approved as to Form:

County Attorney

#### EXHIBIT A (1 OF 3) RW29A & RW29B

#### Adams County Project #IMP2020-00016 62nd Avenue-Pecos Street to Washington Street

#### RW29A

A parcel of land, being part of Lot 1, Mapleton Addition – Correction Plat No. 2, recorded August 26, 2015 as Reception No. 2015000071199 of the records of the Adams County Clerk and Recorder, located in the Northeast Quarter of the Northeast Quarter (NE1/4 NE1/4) of Section Ten (10), Township Three South (T.3S.), Range Sixtyeight West (R.68W.) of the Sixth Principal Meridian (6th P.M.), County of Adams, State of Colorado, and being more particularly described as follows:

COMMENCING at the Center-North Sixteenth (C-N1/16) corner of said Section 10 and assuming the South line of the North Half of the Northeast Quarter (N1/2 NE1/4) of said Section 10, being monumentalized by a 2 ½" pipe with a 3 ½" diameter aluminum cap stamped "LS25348" in a monument box at the West end and by a #6 rebar with a 3 ½" diameter aluminum cap stamped "LS25869, 1999" in a monument box at the East end, as bearing North 89°36'38" East, being a Grid Bearing of the Colorado State Plane Coordinate System, Central Zone, North American Datum 1983/2011, a distance of 2639,12 feet, with all other bearings contained herein relative thereto;

THENCE North 89°36'38" East along the South line of the North Half of the Northeast Quarter (N1/2 NE1/4) of said Section 10 a distance of 1979.29 feet to the intersection with the Southerly extension of the East line of said Lot 1; THENCE North 00°08'27" West along said Southerly extension a distance of 40.00 feet to the North Right-of-way line of East 62<sup>nd</sup> Avenue as established by that Special Warranty Deed and by that Resolution, both recorded July 22, 2016 as Reception No. 2016000058730 of the records of the Adams County Clerk and Recorder, said North Right-of-way line being Forty (40) feet, as measured at a right angle, North of and parallel with the South line of the Northeast Ouarter of the Northeast Quarter (NE1/4 NE1/4) of said Section 10;

THENCE South 89°36'38" West along said North Right-of-way line a distance of 47.56 feet to the **POINT OF BEGINNING**;

THENCE continuing South 89°36'38" West along said North Right-of-way line a distance of 80.00 feet; THENCE North 63°00'40" East a distance of 11.17 feet to a point being Five (5) feet, as measured at a right angle, North of said North Right-of-way line;

THENCE North 89°36'38" East along a line being Five (5) feet, as measured at a right angle, North of and parallel with said North Right-of-way line a distance of 60.00 feet;

THENCE South 63°51'32" East a distance of 11.19 feet to the POINT OF BEGINNING.

Said described parcel of land contains 350 sq. ft. or 0.008 acre, more or less (±), and may be subject to any rights-of-way or other easements of record or as now existing on said described parcel of land.

#### RW29B

A parcel of land, being part of Lot 1, Mapleton Addition – Correction Plat No. 2, recorded August 26, 2015 as Reception No. 2015000071199 of the records of the Adams County Clerk and Recorder, located in the Northeast Quarter of the Northeast Quarter (NE1/4 NE1/4) of Section Ten (10), Township Three South (T.3S.), Range Sixtyeight West (R.68W.) of the Sixth Principal Meridian (6th P.M.), County of Adams, State of Colorado, and being more particularly described as follows:

#### EXHIBIT A (2 OF 3) RW29A & RW29B

#### Adams County Project #IMP2020-00016 62nd Avenue-Pecos Street to Washington Street

COMMENCING at the Center-North Sixteenth (C-N1/16) corner of said Section 10 and assuming the South line of the North Half of the Northeast Quarter (N1/2 NE1/4) of said Section 10, being monumentalized by a 2 ½" pipe with a 3 ½" diameter aluminum cap stamped "LS25348" in a monument box at the West end and by a #6 rebar with a 3 ½" diameter aluminum cap stamped "LS25869, 1999" in a monument box at the East end, as bearing North 89°36'38" East, being a Grid Bearing of the Colorado State Plane Coordinate System, Central Zone, North American Datum 1983/2011, a distance of 2639.12 feet, with all other bearings contained herein relative thereto;

THENCE North 89°36'38" East along the South line of the North Half of the Northeast Quarter (N1/2 NE1/4) of said Section 10 a distance of 1979.29 feet to the intersection with the Southerly extension of the East line of said Lot 1; THENCE North 00°08'27" West along said Southerly extension a distance of 40.00 feet to the North Right-of-way line of East 62<sup>nd</sup> Avenue as established by that Special Warranty Deed and by that Resolution, both recorded July 22, 2016 as Reception No. 2016000058730 of the records of the Adams County Clerk and Recorder, said North Right-of-way line being Forty (40) feet, as measured at a right angle, North of and parallel with the South line of the Northeast Quarter of the Northeast Quarter (NE1/4 NE1/4) of said Section 10;

THENCE South 89°36'38" West along said North Right-of-way line a distance of 442.69 feet to the **POINT OF BEGINNING**;

THENCE continuing South 89°36'38" West along said North Right-of-way line a distance of 80.00 feet; THENCE North 44°47'28" East a distance of 14.19 feet to a point being Ten (10) feet, as measured at a right angle, North of said North Right-of-way line;

THENCE North 89°36'38" East along a line being Ten (10) feet, as measured at a right angle, North of and parallel with said North Right-of-way line a distance of 60.00 feet;

THENCE South 45°12'32" East a distance of 14.10 feet to the POINT OF BEGINNING.

Said described parcel of land contains 700 sq. ft. or 0.016 acre, more or less (±), and may be subject to any rights-ofway or other easements of record or as now existing on said described parcel of land.

#### SURVEYORS STATEMENT

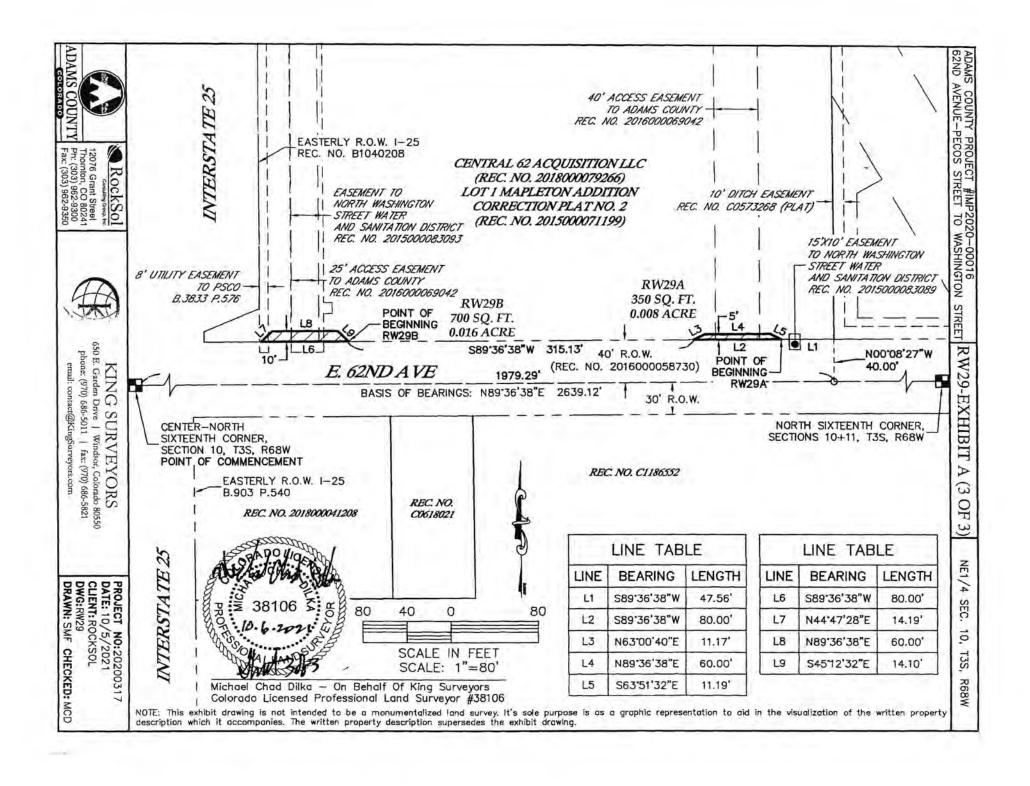
I, Michael Chad Dilka, a Colorado Licensed Professional Land Surveyor do hereby state that this Property Description was prepared under my personal supervision and checking and that it is true and correct to the best of my knowledge and belief

Michael Chad Dilka - on behalf of King Surveyors Colorado Licensed Professional Land Surveyor #38106

KING SURVEYORS 650 East Garden Drive Windsor, CO 80550

(970) 686-5011

JN: 20200317





#### PUBLIC HEARING AGENDA ITEM

DATE OF PUBLIC HEARING: August 2, 2022
SUBJECT: 2022 IGA with the City of Commerce City for Records Administrative Services
FROM: Sheriff, Richard Reigenborn
AGENCY/DEPARTMENT: Sheriff's Office
HEARD AT STUDY SESSION ON
AUTHORIZATION TO MOVE FORWARD:   YES   NO
<b>RECOMMENDED ACTION:</b> That the Board of County Commissioners Approves the Intergovernmental Agreements with Commerce City for Law Enforcement Records Administrative Services in 2022.

#### **BACKGROUND**:

The attached IGA is for the Sheriff's Office to provide Law Enforcement Records Administrative services to Northglenn. As is the case with Commerce City and Brighton, Northglenn will pay Adams County to offset all costs associated with providing the services.

#### **AGENCIES, DEPARTMENTS OR OTHER OFFICES INVOLVED:**

City of Commerce City

#### **ATTACHED DOCUMENTS:**

IGA with the City of Commerce City Resolution

Revised 06/2016 Page 1 of 2

#### **FISCAL IMPACT:**

Please check if there is no fiscal impact . If there is fiscal impact, please fully complete the section below.
Fund: 1
2018

	Object	Subledger	Amount
	Account		
Current Budgeted Revenue:	5885.4		\$145,624
Additional Revenue not included in Current Budget:	5885.4		\$15,017
Total Revenues:			\$160,641

	Object Account	Subledger	Amount
Current Budgeted Operating Expenditure:	7005		\$160,641
Add'l Operating Expenditure not included in Current Budget:			
Current Budgeted Capital Expenditure:			
Add'l Capital Expenditure not included in Current Budget:			
Total Expenditures:		_	\$160,641

New FTEs requested:	☐ YES	⊠ NO
Future Amendment Needed:	☐ YES	⊠ NO

#### **Additional Note:**

Budgeted Revenue and Expenditures is for the three separate agreements, broken out as follows:

Brighton	\$41,766.66
Commerce City	\$57,830.76
Northglenn	\$61,043.58

Revised 06/2016 Page 2 of 2

### RESOLUTION APPROVING AN INTERGOVERNMENTAL AGREEMENT FOR THE PROVISION OF LAW ENFORCEMENT AND ADMINISTRATIVE RECORDS SUPPORT SERVICES BETWEEN ADAMS COUNTY AND COMMERCE CITY COLORADO

#### Resolution

WHEREAS, the Commerce City Police Department has requested administrative services be provided by the Adams County Sheriff's Office; and,

WHEREAS, the Adams County Sheriff's Office employs a number of personnel who are qualified and able to assist Commerce City with the performance of administrative services; and,

WHEREAS, both parties wish to enter into the attached intergovernmental agreement for law enforcement related administrative records support.

NOW, THEREFORE, BE IT RESOLVED, by the Board of County Commissioners, County of Adams, State of Colorado, that the Intergovernmental Agreement regarding the provision of law enforcement and administrative records support services between Adams County and Commerce City, Colorado, a copy of which is attached hereto, is approved.

BE IT FURTHER RESOLVED, that the Chair is hereby authorized to execute said intergovernmental agreement on behalf of Adams County.

## INTERGOVERNMENTAL AGREEMENT BETWEEN THE CITY OF COMMERCE CITY AND THE ADAMS COUNTY SHERIFF'S OFFICE FOR THE PROVISION OF LAW ENFORCEMENT AND ADMINISTRATIVE PERSONNEL

THIS INTERGOVERNMENTAL AGREEMENT ("IGA") is made this 13th day of July 2022, the effective date, by and between the City of Commerce City, hereinafter referred to as "Commerce City," and the Adams County Sheriff's Office hereinafter referred to as "Adams County". Commerce City and Adams County may be referred to herein collectively as the "Parties" and individually as a "Party."

WHEREAS, Commerce City has requested administrative services be provided by Adams County on a continuous basis between the hours of 2200hrs and 0600hrs only, every day of the year; and

WHEREAS, Adams County employs a number of personnel who are qualified and able to assist Commerce City with the performance of said administrative services; and

WHEREAS, the Parties wish to enter into this IGA so that Commerce City may use the services of Adams County employees (herein referred to as "Assigned Employees") to render, as applicable, administrative services during the hours of 2200hrs and 0600hrs only, as specifically designated by Adams County throughout the term of this IGA; and

WHEREAS, the Parties are willing to enter into this IGA to provide law enforcement related administrative records support upon the terms and conditions contained in this IGA.

NOW, THEREFORE, in consideration of the foregoing recitals, the covenants, promises, terms and conditions set forth herein, and other good and valuable consideration, the receipt and adequacy of which is hereby acknowledged, the Parties hereby agree as follows:

- A. <u>Designated Coordinator</u>. Each Party will designate a representative to act as the point of contact for the administration of this IGA.
- B. <u>Allocation of Staff</u>. Adams County shall provide law enforcement administrative records services during the hours of 2200hrs and 0600hrs only, every day of the year, whether it is via telephone, police radios, facsimile or email. Adams County shall not be obligated to furnish law enforcement administrative tasks outside of the times listed herein.
- C. <u>Assigned Employee Responsibilities</u>. Assigned Employees who are titled Records Specialists shall be responsible for handling administrative support for and on behalf of Commerce City during the times listed herein. The administrative support responsibilities shall include, but are not limited to the following:
  - NCIC and CCIC terminal monitoring
  - Hit confirmations
  - Warrant, Person(s), Vehicle(s), Property and other entries & clearances as needed
  - Impounds and Private Tows
  - Notifications

- D. <u>Employment Status of Assigned Employees</u>. The Parties agree that the Assigned Employees shall remain employees of the Adams County Sheriff's Office and nothing herein shall be deemed to make an Assigned Employee an employee of Commerce City for any purpose. While performing within the course and scope of this IGA, an Assigned Employee shall be and remain an employee of the Adams County Sheriff's Office.
- E. <u>Rules of Conduct</u>. The Parties agree that Assigned Employees shall be bound by rules, regulations and policies of Adams County. Any inconsistency or conflicts between the Parties regarding rules, regulations, policies and all operational disputes will immediately be brought to the attention of the other party and will be fully and finally addressed and resolved by the Sheriff and/or Chief of Police, the senior executive, or his or her designee in accordance with his or her determination of the best practices under the circumstances. The Parties may delegate this responsibility to a specific command officer or manager.
- F. <u>Fees</u>. Assigned Employees. Commerce City shall pay Adams County for administrative services at the rate of \$57,830.76/year. Adams County may adjust said fee annually as necessary to reflect increased costs for providing administrative services to Commerce City. Adams County is entering into several similar intergovernmental agreements with other municipalities. No later than May 1<sup>st</sup> of each calendar year Adams County will provide an annual usage analysis of each of the municipalities with whom it has a similar intergovernmental agreement, along with the recommended associated fees for each jurisdiction for the following year. The recommended fees for service will be divided proportionally, based on the usage analysis, between all parties receiving said administrative law enforcement services. The Adams County Administrative Services staff will be required to track each supported agency's request for assistance using the following categories:
  - Phone/Email (including nature of request)
  - Locates/Cancel/Confirmations
  - Impounds/Repo/Private Tows
  - NCIC/CCIC Entries/Clearances
  - G. Term. The term of this agreement shall be from January 1, 2022 to December 31, 2022.
- H. <u>Payment</u>. By the 15<sup>th</sup> of each month, Adams County shall submit an invoice to Commerce City for 1/12 of the amount stated in Paragraph F for services provided the previous month. Commerce City shall pay Adams County within thirty (30) days of the invoice date. Non-payment constitutes a material breach of this agreement and unless corrected, this agreement shall automatically terminate, relieving Adams County of any and all obligations herein. Termination does not relieve Commerce City of its obligation to pay Adams County for costs of previously Assigned Employees under this agreement.
- I. <u>Indemnification</u>. To the extent permitted by law, Commerce City shall indemnify, defend, save and hold harmless Adams County, its departments, agencies, boards, commissions, officers, officials, agents, and employees ("Indemnitee") for, from and against any and all claims, actions, liabilities, damages, losses, or expenses (including court costs, attorneys' fees, and costs of claim processing, investigation and litigation) ("Claims") for bodily injury or personal injury (including death), or loss or damage to tangible or intangible property caused, or alleged to be caused, in whole or in part, by the negligent acts of the Assigned Employees. Nothing in this IGA is meant to waive the parties' protections pursuant to the Colorado Governmental Immunity Act.

- J. <u>Entire Agreement</u>. This IGA embodies the entire understanding of the parties and supersedes any other agreement or understanding between the parties relating to the subject matter of this IGA. No other oral or written representations made prior to the execution of this agreement shall constitute a part of the agreement. All amendments to this agreement shall be in writing and executed by both parties, and no amendment shall be binding or effective unless a written amendment is so executed.
- K. <u>Severability</u>. The provisions of this IGA are severable to the extent that any provision or application held to be invalid by a court of competent jurisdiction shall not affect any other provision or application of the IGA which may remain in effect without the invalid provision or application.
- L. <u>Governing Law</u>. This IGA shall be governed by and construed in accordance with the laws of the State of Colorado. Venue for any dispute shall be in Adams County, Colorado.
- M. <u>Termination</u>. Either Party may, at any time, terminate this IGA by giving the other Party not less than sixty (60) days prior written notice.
- N. <u>Headings</u>. Headings of this IGA are for convenience only and shall not affect the interpretation of this IGA.
- O. <u>Notices.</u> Other than requests for staffing, written notices required under this IGA and all other correspondence between the parties shall be directed to the following and shall be deemed received when hand-delivered or three (3) days after being sent by certified mail, return receipt requested:

Commerce City

Name: Clint Nichols

Title: Chief of Police

Address: 7887 E. 60<sup>th</sup> Avenue

Commerce City, CO 80022

Adams County

Name: Stephanie Brandt

Title: Operations Manager

Address: 4430 S Adams County Pkwy

1<sup>st</sup> Floor, Suite W5400 Brighton, Co 80601

IN WITNESS WHEREOF the Parties have executed this IGA on the date first written above.

	CITY OF COMMERCE CITY  Docusigned by:	
	Clint Mchols	
ATTEST:	Chief of Police	
Dylan Gbson		
City Clerk SEAL	Approved as to form:    Sully Latter	
OF COL	ADAMS COUNTY SHERIFF'S OFFIC	E
	Sheriff	
	Printed Name	
	ADAMS COUNTY, COLORADO BOARD OF COUNTY COMMISSION	ERS
ATTEST:	Chair Date	
Deputy Clerk	Approved as to form:	
	Adams County Attorney's Office	



#### PUBLIC HEARING AGENDA ITEM

DATE OF PUBLIC HEARING: August 2, 2022
SUBJECT: 2022 IGA with the City of Brighton for Records Administrative Services
FROM: Sheriff, Richard Reigenborn
AGENCY/DEPARTMENT: Sheriff's Office
HEARD AT STUDY SESSION ON
AUTHORIZATION TO MOVE FORWARD:   YES   NO
<b>RECOMMENDED ACTION:</b> That the Board of County Commissioners Approves the Intergovernmental Agreement with Brighton for Law Enforcement Records Administrative Services in 2022.

#### **BACKGROUND:**

The attached IGA is for the Sheriff's Office to provide Law Enforcement Records Administrative services to Brighton. As is the case with Commerce City and Northglenn, Brighton will pay Adams County to offset all costs associated with providing the services.

#### **AGENCIES, DEPARTMENTS OR OTHER OFFICES INVOLVED:**

City of Brighton

#### **ATTACHED DOCUMENTS:**

IGA with the City of Brighton Resolution with the City of Brighton

Revised 06/2016 Page 1 of 2

#### **FISCAL IMPACT:**

Please check if there is no fiscal impact .	If there is fiscal impact, please fully complete the
section below.	

Fund: 1	
Cost Center: 2018	

	Object	Subledger	Amount
	Account		
Current Budgeted Revenue:	5885.4		\$145,624.00
Additional Revenue not included in Current Budget:	5885.4		\$15,017.00
Total Revenues:			\$160,641

	Object Account	Subledger	Amount
Current Budgeted Operating Expenditure:	7005		\$160,641
Add'l Operating Expenditure not included in Current Budget:			
Current Budgeted Capital Expenditure:			
Add'l Capital Expenditure not included in Current Budget:			
Total Expenditures:		_	\$160,641

<b>New FTEs requested:</b>	<b>YES</b>	NO NO
Future Amendment Needed:	YES	⊠ NO

#### **Additional Note:**

Budgeted Revenue and Expenditures is for three separate agreements, broken out as follows:

Brighton	\$41,766.66
Commerce City	\$57,830.76
Northglenn	\$61,043.58

Revised 06/2016 Page 2 of 2

## RESOLUTION APPROVING AN INTERGOVERNMENTAL AGREEMENT FOR THE PROVISION OF LAW ENFORCEMENT AND ADMINISTRATIVE RECORDS SUPPORT SERVICES BETWEEN ADAMS COUNTY AND BRIGHTON, COLORADO

#### Resolution

WHEREAS, the Brighton Police Department has requested administrative services be provided by the Adams County Sheriff's Office; and,

WHEREAS, the Adams County Sheriff's Office employs a number of personnel who are qualified and able to assist Brighton with the performance of administrative services; and,

WHEREAS, both parties wish to enter into the attached intergovernmental agreement for law enforcement related administrative records support.

NOW, THEREFORE, BE IT RESOLVED, by the Board of County Commissioners, County of Adams, State of Colorado, that the Intergovernmental Agreement regarding the provision of law enforcement and administrative records support services between Adams County and Brighton, Colorado, a copy of which is attached hereto, is approved.

BE IT FURTHER RESOLVED, that the Chairman is hereby authorized to execute said intergovernmental agreement on behalf of Adams County.

### INTERGOVERNMENTAL AGREEMENT BETWEEN THE CITY OF BRIGHTON AND THE ADAMS COUNTY SHERIFF'S OFFICE FOR THE PROVISION OF LAW ENFORCEMENT AND ADMINISTRATIVE PERSONNEL

THIS INTERGOVERNMENTAL AGREEMENT ("IGA") is made this 15th day of February, 2022, the effective date, by and between the City of Brighton, hereinafter referred to as "Brighton," and the Adams County Sheriff's Office hereinafter referred to as "Adams County". Brighton and Adams County may be referred to herein collectively as the "Parties" and individually as a "Party."

WHEREAS, Brighton has requested administrative services be provided by Adams County on a continuous basis between the hours of 2200hrs and 0600hrs only, every day of the year; and

WHEREAS, Adams County employs a number of personnel who are qualified and able to assist Brighton with the performance of said administrative services; and

WHEREAS, the Parties wish to enter into this IGA so that Brighton may use the services of Adams County employees (herein referred to as "Assigned Employees") to render, as applicable, administrative services during the hours of 2200hrs and 0600hrs only, as specifically designated by Adams County throughout the term of this IGA; and

WHEREAS, the Parties are willing to enter into this IGA to provide law enforcement related administrative records support upon the terms and conditions contained in this IGA.

NOW, THEREFORE, in consideration of the foregoing recitals, the covenants, promises, terms and conditions set forth herein, and other good and valuable consideration, the receipt and adequacy of which is hereby acknowledged, the Parties hereby agree as follows:

- A. <u>Designated Coordinator</u>. Each Party will designate a representative to act as the point of contact for the administration of this IGA.
- B. <u>Allocation of Staff</u>. Adams County shall provide law enforcement administrative records services during the hours of 2200hrs and 0600hrs only, every day of the year, whether it is via telephone, police radios, facsimile or email. Adams County shall not be obligated to furnish law enforcement administrative tasks outside of the times listed herein.
- C. <u>Assigned Employee Responsibilities</u>. Assigned Employees who are titled Records Specialists shall be responsible for handling administrative support for and on behalf of Brighton during the times listed herein. The administrative support responsibilities shall include, but are not limited to the following:
  - NCIC and CCIC terminal monitoring
  - Hit confirmations
  - Warrant, Person(s), Vehicle(s), Property and other entries & clearances as needed
  - Impounds and Private Tows
  - Notifications

- D. <u>Employment Status of Assigned Employees</u>. The Parties agree that the Assigned Employees shall remain employees of the Adams County Sheriff's Office and nothing herein shall be deemed to make an Assigned Employee an employee of Brighton for any purpose. While performing within the course and scope of this IGA, an Assigned Employee shall be and remain an employee of the Adams County Sheriff's Office.
- E. Rules of Conduct. The Parties agree that Assigned Employees shall be bound by rules, regulations and policies of Adams County. Any inconsistency or conflicts between the Parties regarding rules, regulations, policies and all operational disputes will immediately be brought to the attention of the other party and will be fully and finally addressed and resolved by the Sheriff and/or Chief of Police, the senior executive, or his or her designee in accordance with his or her determination of the best practices under the circumstances. The Parties may delegate this responsibility to a specific command officer or manager.
- F. Fees. Assigned Employees. Brighton shall pay Adams County for administrative services at the rate of \$41,766.66/year. Adams County may adjust said fee annually as necessary to reflect increased costs for providing administrative services to Brighton. Adams County is entering into several similar intergovernmental agreements with other municipalities. No later than May 1<sup>st</sup> of each calendar year Adams County will provide an annual usage analysis of each of the municipalities with whom it has a similar intergovernmental agreement, along with the recommended associated fees for each jurisdiction for the following year. The recommended fees for service will be divided proportionally, based on the usage analysis, between all parties receiving said administrative law enforcement services. The Adams County Administrative Services staff will be required to track each supported agency's request for assistance using the following categories:
  - Phone/Email (including nature of request)
  - Locates/Cancel/Confirmations
  - Impounds/Repo/Private Tows
  - NCIC/CCIC Entries/Clearances
  - G. Term. The term of this agreement shall be from January 1, 2022 to December 31, 2022.
- H. Payment. By the 15<sup>th</sup> of each month, Adams County shall submit an invoice to Brighton for 1/12 of the amount stated in Paragraph F for services provided the previous month. Brighton shall pay Adams County within thirty (30) days of the invoice date. Non-payment constitutes a material breach of this agreement and unless corrected, this agreement shall automatically terminate, relieving Adams County of any and all obligations herein. Termination does not relieve Brighton of its obligation to pay Adams County for costs of previously Assigned Employees under this agreement.
- I. <u>Indemnification</u>. To the extent permitted by law, Brighton shall indemnify, defend, save and hold harmless Adams County, its departments, agencies, boards, commissions, officers, officials, agents, and employees ("Indemnitee") for, from and against any and all claims, actions, liabilities, damages, losses, or expenses (including court costs, attorneys' fees, and costs of claim processing, investigation and litigation) ("Claims") for bodily injury or personal injury (including death), or loss or damage to tangible or intangible property caused, or alleged to be caused, in whole or in part, by the negligent acts of the Assigned Employees. Nothing in this IGA is meant to waive the parties' protections pursuant to the Colorado Governmental Immunity Act.

- J. <u>Entire Agreement</u>. This IGA embodies the entire understanding of the parties and supersedes any other agreement or understanding between the parties relating to the subject matter of this IGA. No other oral or written representations made prior to the execution of this agreement shall constitute a part of the agreement. All amendments to this agreement shall be in writing and executed by both parties, and no amendment shall be binding or effective unless a written amendment is so executed.
- K. <u>Severability</u>. The provisions of this IGA are severable to the extent that any provision or application held to be invalid by a court of competent jurisdiction shall not affect any other provision or application of the IGA which may remain in effect without the invalid provision or application.
- L. <u>Governing Law</u>. This IGA shall be governed by and construed in accordance with the laws of the State of Colorado. Venue for any dispute shall be in Adams County, Colorado.
- M. <u>Termination</u>. Either Party may, at any time, terminate this IGA by giving the other Party not less than sixty (60) days prior written notice.
- N. <u>Headings</u>. Headings of this IGA are for convenience only and shall not affect the interpretation of this IGA.
- O. <u>Notices</u>. Other than requests for staffing, written notices required under this IGA and all other correspondence between the parties shall be directed to the following and shall be deemed received when hand-delivered or three (3) days after being sent by certified mail, return receipt requested:

Brighton Name: Monique Martinez

Title: Executive Assistant to Chief Southard

Address: 3401 E Bromley Lane Brighton, CO 80601

Adams County Name: Stephanie Brandt

Title: Operations Manager

Address: 4430 S Adams County Pkwy, Suite W5400,

Brighton, CO 80601

IN WITNESS WHEREOF the Parties have executed this IGA on the date first written above.

		Mul Man Michael Martinez, City Mana	ger
	1 1 1 1 1 1 1 1 1 1 1 1 1 1 1 1 1 1 1	ATTEST:  Natalie Hoel, City Clerk	Hoel
		Approved as to form:	
		Alicia Calderón, City Attorne	у
		ADAMS COUNTY SHERI	FF'S OFFICE
		Sheriff	
		Printed Name	
		ADAMS COUNTY, COLO BOARD OF COUNTY COL	RADO MMISSIONERS
ATTEST:		Chair	Date
Deputy Clerk		Approved as to form:	
		Adams County Attorney's Of	fice

CITY OF BRIGHTON

The state of the second section is a second second

A MARTINET

e typikki se sa kabik "



#### PUBLIC HEARING AGENDA ITEM

DATE OF PUBLIC HEARING: 8/2/22				
SUBJECT: IGA with E-470 & City of Brighton for the Sable Road interchange at E-470				
FROM: Byron Fanning & Doug Edelstein				
AGENCY/DEPARTMENT: County Manager's Office & County Attorney's Office				
HEARD AT STUDY SESSION ON: 5/24/22				
AUTHORIZATION TO MOVE FORWARD: x YES NO				
RECOMMENDED ACTION: Approval of this agreement				

#### **BACKGROUND:**

Staff presented this item to the BOCC on May 24<sup>th</sup> to determine the Board's interest in entering into an IGA with Brighton and E-470 to support the project to bring a new interchange on Sable Road. The Board asked that staff enter into this agreement with a few conditions. The first was that the County's ability to expand the Government Center buildings be protected under the agreement and the second was that the County's financial contribution would be capped at \$7 Million. Both of those requirements have been met and all parties have agreed to move the agreement forward.

<u>AGENCIES, DEPARTMENTS OR OTHER OFFICES INVOLVED</u>: City of Brighton, Colorado and The E-470 Public Highway Authority

#### **ATTACHED DOCUMENTS:**

Sable Blvd Interchange IGA Final.pdf DOCS-#6337348-v1-reso\_approving\_iga\_with\_e-470 and brighton for sable boulevard interchange.DOCX

Revised 06/2016 Page 1 of 2

FISCAL IMPACT:			
Please check if there is no fiscal impact . If there is fisc section below.	cal impact, pl	ease fully com	plete the
Fund: Road & Bridge (13)			
Cost Center: 3019			
	Object Account	Subledger	Amount
Current Budgeted Revenue:	recount		
Additional Revenue not included in Current Budget:			
Total Revenues:			
	Object	Cubledge	A 0
	Object Account	Subledger	Amoun
Current Budgeted Operating Expenditure:	8910	30192201	\$3,000,000
Add'l Operating Expenditure not included in Current Budget:	8910	20192201	\$4,000,000
Current Budgeted Capital Expenditure:			
Add'l Capital Expenditure not included in Current Budget:			\$7,000,000
Total Expenditures:			

#### **Additional Note:**

**New FTEs requested:** 

**Future Amendment Needed:** 

Expenditures will likely occur in 2023. If payment is completed during 2022, an additional amendment will be requested. If the payment does occur in 2023, it will be included in the 2023 Adams County Adopted Budget.

 $x \square NO$ 

 $x \square NO$ 

YES

 $\boxtimes$  YES

Revised 06/2016 Page 2 of 2

### BOARD OF COUNTY COMMISSIONERS FOR ADAMS COUNTY, STATE OF COLORADO

RESOLUTION APPROVING INTERGOVERNMENTAL AGREEMENT BETWEEN THE E-470 PUBLIC HIGHWAY AUTHORITY, CITY OF BRIGHTON, AND ADAMS COUNTY, COLORADO REGARDING E-470 AND SABLE BOULEVARD INTERCHANGE FUNDING AND CONSTRUCTION

WHEREAS, the E-470 Public Highway Authority ("Authority"), the City of Brighton ("Brighton"), and Adams County wish to construct an interchange between Sable Boulevard and E-470 in order to better serve the needs of residents; and,

WHEREAS, the project is currently estimated to cost thirty-three million dollars, with Adams County's share capped at seven million dollars; and,

WHEREAS, pursuant to the terms and conditions of the attached Intergovernmental Agreement the parties wish to allocate costs and allow the Authority to lead the project and manage construction.

NOW, THEREFORE, BE IT RESOLVED, by the Board of County Commissioners, County of Adams, State of Colorado that the Intergovernmental Agreement Between the E-470-Public Highway Authority, City of Brighton, and Adams County, Colorado Regarding E-470 and Sable Boulevard Interchange Funding and Construction, a copy of which is attached, is hereby approved.

BE IT FURTHER RESOLVED that the Chair is hereby authorized to sign said Intergovernmental Agreement on behalf of Adams County after approval to form by the County Attorney's Office.

#### INTERGOVERNMENTAL AGREEMENT BETWEEN

# THE E-470 PUBLIC HIGHWAY AUTHORITY, CITY OF BRIGHTON, AND ADAMS COUNTY, COLORADO REGARDING E-470 AND SABLE BOULEVARD INTERCHANGE FUNDING AND CONSTRUCTION

THIS INTERGOVERNMENTAL AGREEMENT BETWEEN THE E-470 PUBLIC HIGHWAY AUTHORITY, THE CITY OF BRIGHTON, AND ADAMS COUNTY COLORADO REGARDING E-470 AND SABLE BOULEVARD INTERCHANGE FUNDING AND CONSTRUCTION is made and entered into this \_\_\_\_ day of \_\_\_\_\_\_, 2022 (the "Effective Date"), by and between the E-470 PUBLIC HIGHWAY AUTHORITY, a body corporate and political subdivision of the State of Colorado; the CITY OF BRIGHTON, a Colorado home rule municipality; and ADAMS COUNTY, COLORADO, a body corporate and politic of the State of Colorado.

#### **RECITALS**

- A. The Parties, as Colorado governmental entities, are constitutionally and statutorily empowered pursuant to Colo. Const., Article XIV, §18, and Sections 29-1-201, *et seq.*, C.R.S., to cooperate or contract via intergovernmental agreement with one another to provide functions, services, or facilities authorized to each cooperating government.
- B. The Parties and their residents, customers, and general public will jointly benefit from the construction of an interchange and related equipment and appurtenances necessary thereto to be located at the intersection of the E-470 and Sable Boulevard.
- C. In connection with the Interchange construction, the City desires to widen the Sable Boulevard bridge over E-470 to accommodate additional lanes and pedestrian facilities.
- D. The Parties and their respective residents, constituents, and customers will jointly benefit from the accelerated construction of the Interchange, and the Parties therefore agree to cooperatively provide for the design and construction of the Interchange as provided herein.
- E. Following completion of the construction of the Interchange, and pursuant to the terms and conditions of later Maintenance IGA(s), it is anticipated that the Authority will assume the Authority Maintenance Obligations for the Interchange, excluding Sable Boulevard as widened, and the City shall have the full and sole obligation with respect to all the Connecting Facilities for ownership, operation, maintenance, repair, and replacement thereof.

**NOW THEREFORE**, in consideration of the mutual covenants and agreements contained herein, and other good and valuable consideration, the receipt and sufficiency of which are hereby acknowledged, the Parties hereto hereby covenant and agree as follows:

#### **AGREEMENT**

1. **RECITALS**. The foregoing recitals are hereby incorporated as though fully set

forth herein.

**2.** <u>**DEFINITIONS**</u>. In addition to the terms defined within the text of the Agreement, the below terms shall have the following meanings:

Adams County Trail	The existing trail at the Adams County Government complex, located at 4430 S. Adams County Parkway, Brighton, CO. The County will continue to own and maintain the trail after it is relocated to accommodate the new Interchange.			
Agreement	This Intergovernmental Agreement between the Authority, City, and County Regarding E-470 and Sable Boulevard Interchange Funding and Construction.			
Authority	E-470 Public Highway Authority.			
Authority Maintenance Obligations	Subject to completion of the Interchange, the Authority will own and be responsible for maintaining the following standard components of the Interchange as set forth in the Maintenance IGA(s): approach slabs, bridge railing, under deck lighting, abutment wall lighting, bridge substructure and superstructure, on and off ramp pavement, signage on the ramps, ramp pavement marking, fencing, Tolling System, and all other ramp lighting for E-470. The Authority shall NOT own nor be responsible for maintaining the two-inch (2") pavement surface on the deck of the Bridge (including any pavement markings and pedestrian facilities) or any enhanced aesthetic features of			
Bridge	the Bridge or any Connecting Facilities.  All Interchange infrastructure directly associated with the widened bridge conveying traffic (including pedestrian traffic) on Sable Boulevard over E-470, comprising, but not limited to, the following: all substructure, superstructure, abutments, approach slabs, safety approach slabs, safety approach slabs, safety approach rails, and any related infrastructure, the design and construction of which shall be the responsibility of the Authority as set forth in this Agreement.			
City	The City of Brighton, Colorado.			
Connecting Facilities	Any and all transportation infrastructure connected to, but not part of, the Interchange, including but not limited to local roads, frontage roads, Sable Boulevard to the north of the north intersection with E-470 and to the south of the south intersection with E-470 within the limits delineated by the end of the curb returns where they meet the cross street.			
Contribution	Individually, either the Authority Contribution, City Contribution, or County Contribution.			

County	Adams County, Colorado.				
E-470	The E-470 Public Highway.				
Effective Date	As defined in the introductory paragraph of the Agreement.				
Excluded Costs	The following costs shall not constitute Interchange Costs, shall not be paid by the Authority and, accordingly, shall NOT be eligible for payment from the Authority Contribution: (a) real property acquisition (other than Interchange Property Acquisition Costs); and (b) the Connecting Facilities (including any design, construction,				
	and maintenance thereof).				
Final Interchange Design	The design for the Interchange to be contracted for by the Authority with coordination from the City and County as set forth in this Agreement.				
Interchange	A full diamond interchange at E-470 and Sable Boulevard, excluding all Connecting Facilities, and comprising only the following elements of infrastructure: (a) ramps in all directions including the ramp intersections to the point to the curb returns where they meet the cross-street; (b) the length of Sable Boulevard between the outermost curb radii of the north and south ramp intersections; (c) the Bridge widened to accommodate the ultimate four lane arterial section and pedestrian facilities; (d) signals and lights at the intersection(s) with Sable Boulevard; (e) the Authority's Tolling System Installation; (f) connections to and relocations of the Adams County Trail; and (g) the relocation of existing utilities and irrigation facilities in connection therewith. The Interchange is depicted generally in <b>Exhibit A</b> attached to this Agreement.				
Interchange Costs	The actual costs incurred by the Parties to design and construct the Interchange based on the completed Final Interchange Design, which shall include the following: (a) costs incurred pursuant to the Relocation Contract and Construction Contract (as defined in Section 5(A)(i)), plus; (b) all costs paid, or to be paid, to third parties for design, engineering, construction management, quality assurance, surveying and identification of property rights, utility investigation, quality control, independent cost estimating, design support during construction, and geotechnical work, plus; (c) permitting and administrative review fees, including inspections and testing and any necessary environmental compliance, remediation, and related cost, plus; (d) the Interchange Property Acquisition Costs, Utility Relocation Costs, Irrigation System Relocation Costs, and Trail Relocation Costs, if any; and (e) Tolling System Installation costs; provided, however,				

	Interchange Costs shall not include any Excluded Costs.				
Interchange Funds Account	A segregated account of the Authority into which funding				
interchange I and s recount	of the City and County Contribution shall be deposited				
	following the transfer of such funds to the Authority by				
	the City and County and then held by the Authority and				
	used for the limited purposes of funding the Interchange				
	Costs.				
Interchange Property	Such real property rights or interests as are deemed				
3 1 2	necessary by the Authority to complete the Interchange				
	per the Final Interchange Design inclusive of (a) property				
	needed by the Authority in fee title for a 75-foot strip of				
	either side of E-470 right-of-way to provide locations for				
	slopes, drainage, detention and retention facilities, trails,				
	and utilities; and (b) property necessary to accommodate				
	stormwater facilities and improvements associated with				
	the Interchange, but excluding any and all real property				
	already owned by the Authority.				
Interchange Property Acquisition	The actual costs of acquiring Interchange Property from a				
Costs	third party.				
Irrigation System Relocation	The actual costs incurred in connection with relocating				
Costs	irrigation systems as necessary to complete the				
	Interchange in accordance with the Final Interchange				
	Design.  One or more intergovernmental agreements to be entered.				
Maintenance IGA(s)	One or more intergovernmental agreements to be entered				
	into between the Parties and other entities as appropriate				
	that address the terms and conditions of ownership and				
	maintenance of the Interchange as set forth in Section 8 hereof.				
Parties					
Party	Collectively, the Authority, City, and County.				
Trail Relocation Costs	Individually, either the Authority, City, or County.  The actual costs incurred in connection with the relocation				
Tran Relocation Costs	of the Adams County Trail as necessary to complete the				
	Interchange in accordance with the Final Interchange				
	Design.				
Tolling System	The entire tolling system within the Interchange, which				
	shall include, but is not limited to, fiber optic connections,				
	new antennae, cameras, traffic loops, tolling hardware,				
	and tolling software. The Authority shall be the sole owner				
	and operator of the Tolling System.				
Tolling System Installation	The installation and integration of the Tolling System.				
Utility Relocation Costs	The actual costs incurred in connection with relocating				
	utilities as necessary to complete the Interchange in				
	accordance with the Final Interchange Design, including,				
	but not limited to costs incurred by the Authority in				
	connection with the Relocation Contract (if any), costs				
	incurred by the City of Aurora for design and relocation				

of such utilities if the City of Aurora elects to undertake a							
relocation	itself,	and	costs	of	any	real	property
acquisitions necessary to effect the relocation.							

#### 3. <u>GENERAL INTERCHANGE PROJECT RESPONSIBILITIES.</u>

A. <u>General</u>. The Parties understand and agree that, subject to the City and County's transfer of funds equal to the City and County Contribution to the Authority, the Authority, with coordination and cooperation from the City and County, will contract for the design and construction of the Interchange.

#### B. <u>Interchange Costs Component Responsibilities.</u>

- (i) Interchange Property Acquisition Costs. In the event it is necessary to acquire Interchange Property to complete the Interchange, the City agrees it will (a) obtain or acquire the necessary property interests in the Interchange Property, which shall be deeded to the Authority; and (b) pay the Interchange Property Acquisition Costs, as applicable (which amounts may be credited to the City Contribution in accordance with Section 6(C)(ii)). If Interchange Property needs to be acquired through the use of eminent domain proceedings, the City and Authority agree to coordinate as necessary to institute and carry out such proceedings, with the City to fund the same.
- (ii) Utility Relocation Costs. In the event it is necessary for any utility facilities to be relocated in order to construct the Interchange in accordance with the Final Interchange Design (including, but not limited to, City of Aurora utility facilities as contemplated in Sections 5 and 6), all such Utility Relocation Costs shall be included within the Interchange Costs. The Authority will be responsible to pursue any necessary utility relocation permissions; however, the City agrees to aid and support the Authority in its discussions and negotiations with any applicable utility owners as necessary or appropriate.
- (iii) Irrigation System Relocation Costs. In the event it is necessary for any irrigation system facilities to be relocated in order to construct the Interchange in accordance with the Final Interchange Design, all such Irrigation System Relocation Costs shall be included within the Interchange Costs. The Authority will be responsible to pursue any necessary irrigation system relocation permissions; however, the City agrees to aid and support the Authority in its discussions and negotiations with any applicable irrigation system facility owners as necessary or appropriate.
- (iv) *Trail Relocation Costs*. In the event it is necessary for the Adams County Trail to be relocated in order to construct the Interchange in accordance with the Final Interchange Design, all such Trail Relocation Costs shall be included within the Interchange Costs.

- (v) *Identification of Interchange Costs*. The Interchange Property Acquisition Costs, Utility Relocation Costs, Irrigation System Relocation Costs, and Trail Relocation Costs, if any, shall be separately identified and accounted for, as appropriate, and the Parties shall be obligated to fund these Interchange Costs as set forth in Section 6(B).
- C. <u>Reasonable Efforts</u>. The Parties agree that they shall, in good faith, use commercially reasonable efforts in carrying out their obligations under this Agreement, including but not limited to in the design, construction, and negotiation with third parties necessary to complete the Interchange, and to minimize all Interchange Costs to be incurred by the Parties associated with the completion of the Interchange.
- D. Other Necessary Property. The City and Authority will, at no cost to the other Parties, obtain and make available for the Interchange such real property rights or interests owned by the City or Authority as are deemed necessary by the Authority to complete the Interchange per the Final Interchange Design. The County shall convey a portion of its adjacent Government Center property for the Interchange as set forth in the Final Interchange Design. The County will also grant the Authority a temporary construction easement for relocation of the Adams County Trail as set forth in the Final Interchange Design prior to construction beginning thereon, which trail will be constructed on County property for continued County ownership and maintenance. The Parties acknowledge that the County intends to further develop its Government Center property in the future, and the Parties will work to address the location of the Interchange in relation to the future Government Center construction during development of the Final Interchange Design to avoid interference therewith.
- E. <u>Fees</u>. The Parties agree to waive any and all fees associated with the Interchange that may be waived pursuant to applicable rules and regulations, including, but not limited to any Party's applicable review fees, and will not include any such fees in the Interchange Costs.
- F. <u>Coordination</u>. The City and County agree to coordinate and assist the Authority as desired with respect to the acquisition of permits and any public meetings or input related thereto as requested. The City and County also agree to coordinate with the Authority with respect to any utility, irrigation system facility, or trail relocations and any necessary approvals related thereto.

#### 4. <u>INTERCHANGE DESIGN</u>.

- A. <u>Completion of Final Interchange Design</u>. The Authority shall complete the Final Interchange Design in accordance the following terms and conditions:
  - (i) Design Review. The City and County shall each be afforded the opportunity to review the Interchange design during the Authority's development of the Final Interchange Design at the thirty percent (30%), sixty percent (60%), and ninety percent (90%) stages of completion and upon full completion of the

Final Interchange Design. The City and County shall have fifteen (15) days from the date the review is provided to them by the Authority to review the development of the Final Interchange Design and to offer comments. The Authority will give reasonable consideration and will in good faith attempt to accommodate all reasonable comments from the City and County but will retain full and final approval authority over the Final Interchange Design.

- (ii) Material Redesign. In the event material redesign of the Final Interchange Design becomes necessary after construction of the Interchange has begun, the Authority shall notify the City and County of the material redesign necessity, and the City and County shall be afforded a ten (10) day review and comment period. The Authority will give reasonable consideration and will in good faith attempt to accommodate all reasonable comments from the City and County but will retain full and final approval authority over material redesign of the Final Interchange Design. For the purposes of this provision, material redesign shall comprise significant changes in the approved Final Interchange Design which either: (a) change the Interchange footprint, or (b) change the Interchange configuration (including configuration of tolling points). Material redesign shall not include changes which merely accommodate field conditions, sub-surface soils, or topography.
- B. <u>Communication</u>. The Authority shall keep accurate records of the progress of the Interchange and shall provide status reports to the City and County, or their designees, on a regular basis (a minimum of every quarter after execution of this Agreement), including progress updates and notice of any problems related to the Interchange. Said status reports shall also include updates to the Interchange Costs expended and the remaining Interchange Costs projected to be expended through completion of the Interchange as well as any adjustments to the time schedule for Interchange completion.

#### 5. <u>INTERCHANGE CONSTRUCTION</u>.

- A. <u>Authority's Obligations</u>. The Authority agrees it shall contract to complete the Interchange construction, subject to the provisions set forth below:
  - (i) The Authority will solicit construction bids for (1) relocation of any Aurora water utility facilities necessary to carry out the Interchange construction if the City of Aurora requests the Authority perform such relocation in lieu of the City of Aurora undertaking utility relocation design and construction as described in Section 6(C)(i) (the "Relocation Contract"); and (2) construction of the Final Interchange Design (the "Construction Contract," and together with the Relocation Contract, the "Interchange Contracts"), which the Authority may conduct on a design-bid-build, design-build, or CM/GC basis as determined by the Authority. Once the Authority has, using the Authority's preferred contracting methodology, selected a contractor for the Relocation Contract (if applicable) and Construction Contract, respectively, the Authority will notify the City and County in writing of its intent to award the Relocation Contract or Interchange Contract, as applicable

(each a "Notice of Intent").

- (ii) The Authority will not award either the of the Interchange Contracts, nor commence construction of the Interchange, unless the City and County have transferred to the Authority funds in the amount of the Initial Contribution and Second Contribution in the timeframes set forth in Section 6(C)(i) below.
- The Authority shall have full authority to issue change orders to (iii) either the Relocation Contract or Interchange Contract without consulting the City or County up to a contingency amount of fifteen percent (15%) of the total Relocation Contract or Interchange Contract, as applicable. If the actual Interchange Costs will exceed this fifteen percent (15%) contingency for either of the Interchange Contracts issued by the Authority, then any such change orders shall be approved by the Authority, City, and County. Upon the issuance of any change order to either of the Interchange Contracts issued by the Authority, the Authority will provide notice and detail with respect to the change order to the City and County to allow the City and County to coordinate any requisite modifications to the Connecting Facilities. If the City of Aurora elects to undertake design and construction to relocate any of its own utility facilities (rather than having the Authority issue the Relocation Contract), all costs incurred by the Parties or otherwise due to the City of Aurora in connection with the City of Aurora's relocation constitute Utility Relocation Costs payable by the Parties in accordance with Section 6 hereof.
- (iv) The Authority shall oversee construction of the Interchange in compliance with all applicable local, state, and federal laws, rules, and regulations. The Authority shall have no responsibility for the design or construction of the Connecting Facilities.
- B. <u>Anticipated Completion of Interchange</u>. The Parties currently anticipate Interchange construction may be complete by approximately December 31, 2025; however, no failure by the Authority to complete the Interchange by the foregoing date shall constitute a breach of this Agreement.

#### 6. <u>INTERCHANGE FUNDING.</u>

A. General. As provided and allocated in this Section 6, the City, County, and Authority agree to pay the total amount of the Interchange Costs. The total Interchange Costs are currently estimated to be approximately Thirty-Three Million Dollars (\$33,000,000) as set forth in **Exhibit B** attached hereto, based on current estimates for consultants, materials, and contingency. The Parties understand and agree that due to the long-term nature and unpredictability of the Interchange project as well as recently inflationary trends, this is only an estimate and not intended to, and shall not, serve as a not-to-exceed amount. The Parties acknowledge that the Interchange Costs may increase depending on the timing of completion of the Interchange construction, including but not limited to inflation of costs of materials or real property and other factors related thereto. The Parties will share in the incurrence of any Interchange Costs overruns or savings as set

forth in Section 6(C)(iii) below.

#### B. Party Contributions.

- (i) City & County Contribution. The City and County collectively agree to contribute an amount equivalent to Thirty-Three and One-Third Percent (33.33%) of the total amount of the Interchange Costs (the "City and Country Contribution"). As between themselves, City and County shall each be responsible for one-half of their combined one-third share of the Interchange Costs (respectively, the "City Contribution" and "County Contribution"). However, County's total obligation under this Agreement shall not exceed seven million dollars. In the event the City and County Contribution exceeds fourteen million dollars, City shall be solely responsible for any City and County Contribution exceeding fourteen million dollars.
- (ii) Authority Contribution. The Authority agrees to contribute an amount equivalent to Sixty-Six and Two-Thirds Percent (66.67%) of the total amount of the Interchange Costs (the "Authority Contribution").

#### C. <u>Funding Process</u>.

#### (i) Phased Funding.

- (a) Initial Contribution. The City and County will make an initial contribution of funds to the Authority in the amount of Three Million Three Hundred Thousand Dollars (\$3,300,000) to be deposited into the Interchange Funds Account within thirty (30) days of the Authority's Notice of Intent to issue the Relocation Contract in accordance with Section 5(A)(i) (the "Initial Contribution"). In the event Aurora elects to relocate its own water facilities rather than have the Authority issue the Relocation Contract, the Initial Contribution shall become due to the Authority within thirty (30) days of the Authority providing notice of the same to the City and County (the "Aurora Construction Notice").
- (b) Second Contribution. The City and County will make a second contribution of funds to the Authority in the amount of Three Million Three Hundred Thousand Dollars (\$3,300,000) to be deposited into the Interchange Funds Account no later than one (1) year from the date of the Relocation Contract Notice of Intent or Aurora Construction Notice, as applicable (the "Second Contribution").

The funds may be transferred in any manner mutually agreeable to the Parties. Once the City and County have transferred to the Authority funds in the amount of the Initial Contribution and Second Contribution and the Authority has deposited such funds into the Interchange Funds Account, the Authority can then make disbursements to fund design and construction of the Interchange, Interchange Property Acquisition Costs, Utility Relocation Costs, Irrigation System

Relocation Costs, and Trail Relocation Costs, if any, from the Interchange Funds Account.

(c) Final Contribution. The City and County will make a third and final contribution of funds to the Authority in accordance with Section 6(C)(iii) below.

#### (ii) Interchange Property Credits.

- (a) If the City or Authority incur Interchange Property Acquisition Costs, the actual amount paid for such Interchange Property shall count toward the City Contribution or Authority Contribution, as applicable. By way of example, if the City incurs Interchange Property Acquisition Costs in the amount of \$25,000, the City may count that \$25,000 toward and included within the City Contribution and shall be deducted from the City's Final Contribution accordingly. To be eligible to apply Interchange Property Acquisition Costs toward the respective Party's Contribution, the Party funding the Interchange Property Acquisition Costs must provide the other Parties such evidence of the amount of the Interchange Property Acquisition Costs incurred and the payment thereof as the other Parties may reasonably request.
- (b) In the event Interchange Property is dedicated to the City or Authority at no cost or for a nominal value, the City or Authority may obtain an appraisal of such Interchange Property at its own cost and expense, and the appraised amount of the subject Interchange Property shall count toward (and be included within) the City's Contribution or Authority Contribution, as applicable, subject to Sections 6(C)(ii)(b)(1) & (2) below ("Interchange Dedication Credits") and shall be deducted from the Party's Final Contribution accordingly.
  - (1) In the event another Party disputes the appraised amount of any dedicated Interchange Property, any other Party may elect to obtain its own appraisal therefor at its cost and expense. If more than one appraisal is obtained, the average of the appraised amounts of the subject Interchange Property shall count toward the paying Party's Contribution.
  - (2) Copies of all appraisals to be utilized to determine the amount of Interchange Dedication Credits shall be provided to each Party hereto.
- (c) If Interchange Property needs to be obtained through the use of eminent domain proceedings, the City's actual cost for the payment of the Interchange Property shall qualify as an Interchange Property Acquisition Cost, which may be credited to the City Contribution.

- (iii) Final Accounting. Following the Authority's final acceptance of the Interchange in accordance with the Construction Contract, the Authority, City, and County will conduct a final accounting of all Interchange Costs (the "Final Interchange Costs"). The Final Interchange Costs shall be divided pro rata based on the City and County Contribution, subject to the County's seven million dollar cap, and Authority Contribution (including any credits thereto for Interchange Property Acquisition Costs and Interchange Dedication Credits).
  - (a) If the City's and County's portion of the Final Interchange Costs exceeds the amount paid to the Authority in the combined Initial Contribution and Second Contribution, the City and County shall be responsible to pay the Authority their pro rata share, subject to the County's seven million dollar cap, of any additional Interchange Costs within thirty (30) days of receipt of the Final Interchange Costs invoice (the "Final Contribution"). By way of example, if the Final Interchange Costs amount to \$33,000,000, the Parties' responsibilities shall be as follows:

Authority Contribution: \$22,001,100 (66.67% of Interchange Costs)

<u>City & County Contribution</u>: \$10,998,900 (33.33% of Interchange Costs) as follows:

Initial Contribution:\$3,300,000Second Contribution:\$3,300,000Final Contribution:\$4,398,900

#### D. <u>Use of Funds and Accounting</u>.

- (i) The Authority agrees all funds transferred to the Authority by the City and County pursuant to this Agreement shall only be used for the limited purpose of funding Interchange Costs.
- The Authority shall, as requested by the City or County, on a (ii) quarterly basis, provide to the City and County a detailed accounting of expenditures made by the Authority within the previous three (3) month period, which accounting shall include: (1) invoices or other documentation of the costs incurred, including limited to documentation of requests and invoices consultants/contractors or subcontractors related to the design and construction of the Interchange; (2) a current accounting of the total amount of the Interchange Costs expended to date; (3) an estimate of the remaining Interchange Costs expected to be incurred; (4) costs associated with the Interchange Property Acquisition Costs, Utility Relocation Costs, Irrigation System Relocation Costs, and Trail Relocation Costs, if any; and (5) such other documentation reasonably requested by the City or County.

#### 7. **CONNECTING FACILITIES.**

- A. The Parties acknowledge and agree that the completion of the Interchange will create the need for Connecting Facilities and the Authority shall not be obligated to design, fund, construct, own, nor maintain any Connecting Facilities.
- B. The Authority shall be entitled to review and approve in writing such portions of the designs for the Connecting Facilities that impact E-470 to ensure the Connecting Facilities do not impede the Authority's ability to operate and maintain E-470 and the Interchange. The Authority shall have a period of fifteen (15) days from receipt of the designs for those portions of the Connecting Facilities that impact E-470 to provide comment for incorporation into the specific designs.
- C. The City agrees that it will assume or otherwise ensure, at its sole cost and expense, all maintenance of the Connecting Facilities.

### 8. <u>COMPLETION OF IMPROVEMENTS; OWNERSHIP AND MAINTENANCE.</u>

- A. The Parties will enter into Maintenance IGA(s) that more specifically outline the Parties' respective Interchange maintenance obligations as follows: (1) the Authority's responsibility to carry out the Authority Maintenance Obligations (including the Authority's infrastructure ownership); (2) the City's ownership and maintenance of traffic signalization devices, lighting and signage not otherwise owned by the Authority, and related equipment for the Interchange not otherwise owned by the Authority; (3) the City's ownership and maintenance of (a) the two inch (2") pavement surface and any pedestrian facilities on the deck of the Bridge (including responsibility for snow removal thereon), and (b) any enhanced aesthetic features of the Bridge; and (4) the City's ownership and maintenance of all Connecting Facilities.
- B. The Parties understand and acknowledge the public safety need to delineate maintenance responsibilities for the Interchange as set forth in Section 8(A) prior to the Authority granting final acceptance therefor and the Interchange opening to the public. The Parties therefore agree to negotiate the Maintenance IGA(s) upon completion of the Final Interchange Design and execute the same no later than the Authority's award of the Construction Contract, which shall be a condition to the Authority's execution of the Construction Contract.
- C. Nothing herein shall be construed as granting any of the Parties or any other entities any rights in property the Parties' respectively own or have any real property interests in, including, but not limited to property that is within or adjacent to the Interchange, except as otherwise granted herein.
- D. To the extent not already owned by the County, the real property underlying the relocated Adams County Trail will be conveyed to the County as the owner and operator of the Adams County Trail. The County will continue to maintain the Adams County Trail in accordance with such standards as the County adopts for similar recreational trails in the County's trail system.

- 9. <u>INSURANCE</u>. The Authority shall require that contractor(s) performing work for the Interchange obtain and maintain insurance in customary industry amounts satisfactory to the Authority. City and County shall be named as additional insureds on said policy(ies). Contractor(s) shall indemnify City and County for any claims made by third parties against City and/or County as a result of the negligent acts or omissions of contractor, its employees, agents, or subcontractors. The foregoing insurance and indemnification requirements shall be set forth in any agreements between the Authority and contractor(s) performing work on the Interchange.
- 10. CHARACTER OF CITY & COUNTY ROLES. The City and County shall not be liable to the Authority for any claims, demands, losses, damages, expenses, injuries, or liabilities arising from the death or injury of any person or persons, including any claims of the Authority or other funding entities, or from any damage to or destruction of property caused by the negligent acts or omissions of the Authority, its employees, agents, or contractors pursuant to this Agreement including but not limited to the Authority's planning, design, and construction of the Interchange. This provision does not in any way exculpate the City or County, respectively, from claims, demands, losses, damages, expenses, injuries, liability, or damage or destruction of property caused by the negligent act or omission of the City or County, their employees or agents, pursuant to this Agreement.
- 11. <u>BREACH AND ENFORCEMENT</u>. It is specifically understood that, by executing this Agreement, each Party commits itself to perform pursuant to the terms and conditions contained herein and that the failure of any Party to fulfill any obligation set forth herein shall constitute a breach of this Agreement. The Parties agree that this Agreement may be enforced in law or in equity for specific performance, injunctive, or other appropriate relief, as may be available according to the laws and statutes of the State of Colorado.
- 12. TERM OF AGREEMENT AND TERMINATION. This Agreement shall be effective as of the Effective Date identified above and shall terminate upon the final completion of the Interchange and payment by the City and County of the Final Contribution in accordance with Section 6(C)(iii).

#### 13. MISCELLANEOUS.

- A. <u>Assignment</u>. None of the Parties hereto may assign this Agreement or parts hereof or its rights hereunder without the express written consent of the other Parties. Any attempt to assign this Agreement in the absence of such written consent shall be null and void *ab initio*.
- B. <u>Time is of the Essence</u>. The Parties acknowledge that time is of the essence in the performance of this Agreement.
- C. <u>No Partnership or Agency</u>. Notwithstanding any language in this Agreement or any representation or warranty to the contrary, the Parties shall not be deemed or constitute partners, joint venture participants, or agents of the other. Any actions taken by the Parties pursuant to this Agreement shall be deemed actions as an independent contractor of the others.

- D. <u>No Third-Party Beneficiaries</u>. It is expressly understood and agreed that enforcement of the terms and conditions of this Agreement and all rights of action relating to such enforcement shall be strictly reserved to the Parties. It is the express intention of the Parties that any person or entity other than the Parties shall be deemed to be only an incidental beneficiary under this Agreement.
- E. <u>Governmental Immunity</u>. Nothing in this Agreement or in any actions taken by the Parties or their respective elected officials, directors, officers, agents, and employees pursuant to this Agreement shall be construed or interpreted as a waiver, express or implied, of any of the immunities, rights, benefits, protections, or other provisions of the Colorado Governmental Immunity Act, Sections 24-10-101, *et seq.*, C.R.S.
- F. <u>No Personal Liability</u>. No elected official, director, officer, agent, or employee of the Parties shall be charged personally or held contractually liable under any term or provision of this Agreement, or because of any breach thereof or because of its or their execution, approval, or attempted execution of this Agreement.
- G. <u>Annual Appropriations</u>. The Parties are political subdivisions of the State of Colorado and, as such, any and all financial obligations described hereunder are subject to annual budget and appropriations requirements of applicable law.
- H. <u>Notices</u>. Any notices or other communications required or permitted by this Agreement or by law to be served on, given to, or delivered to any Party hereto, by another Party shall be in writing and shall be deemed duly served, given, or delivered when:
  - (a) personally delivered to the Party to whom it is addressed;
  - (b) sent by electronic mail to the individual designated to receive notice at the e-mail address below, provided that (1) the message includes a cross-reference to this Section of the Agreement and states that it serves as notice pursuant to this Agreement, and (2) notice is also provided in a timely manner by another method of physical delivery provided for in this Section;
  - (c) sent by United States certified mail, postage prepaid, return receipt requested ("US Mail"); or
  - (d) placed in the custody of a nationally recognized overnight carrier for next day delivery ("Carrier").

Such notice will be deemed given (i) when received, if delivered personally; (ii) if sent by electronic mail and physical delivery in accordance with (b) above, when the sender receives a "delivery receipt" or other response confirming delivery of such electronic mail; (iii) 4 days after deposit, if sent by US Mail; or (iv) the next business day after deposited with a Carrier during business hours on a business day.

All notices shall be delivered to the following addresses, or such other address as is provided by one party to the other in accordance with this Section:

#### If to the City:

City of Brighton Attn: City Manager 500 S. 4<sup>th</sup> Avenue Brighton, CO 80601

With a copy to: City of Brighton Attn: City Attorney 500 S. 4<sup>th</sup> Avenue Brighton, CO 80601

#### If to the County:

Adams County Manager 4430 S. Adams County Parkway Brighton, CO 80601

Adams County Attorney's Office 4430 S. Adams County Parkway Brighton, CO 80601 dedelstein@adcogov.org

#### If to the Authority:

E-470 Public Highway Authority Attention: Executive Director Administrative Headquarters Facility 22470 E. 6th Parkway Aurora, CO 80018 bmemory@e-470.com

With a copy to: E-470 Public Highway Authority c/o Icenogle Seaver Pogue Attn: Tamara Seaver 4725 South Monaco Street, Suite 360 Denver, CO 80237 tseaver@isp-law.com

A Party may change its address for the purpose of this Section by giving written notice of such change to the other Parties in the manner provided in this Section.

I. <u>Rules of Construction</u>. For purposes of this Agreement, except as otherwise expressly provided or unless the context clearly requires otherwise (i) the terms defined herein include the plural as well as the singular and include any words based upon the root

of such defined terms; (ii) words importing gender include all genders; (iii) the words "include," "includes," and "including" mean inclusion without limitation; (iv) the word "or" is not exclusive; (v) the words "herein," "hereof," and "hereunder," and other words of similar import, refer to this Agreement as a whole and not to any particular Section or other subdivision; and (vi) the headings in the Agreement are for convenience only and shall not affect the interpretation of this Agreement. Unless the context otherwise requires, reference herein to: (A) Sections and orders refer to the Sections of this Agreement and orders made pursuant to this Agreement, as applicable; (B) an agreement, instrument, or other document means such agreement, instrument, or other document as amended, supplemented, and modified from time to time to the extent permitted by the provisions thereof; and (C) a statute means such statute as amended from time to time and includes any successor legislation thereto and any regulation promulgated thereunder. This Agreement shall be construed without regard to any presumption or rule requiring construction or interpretation against the party drafting an instrument or causing any instrument to be drafted.

- J. <u>Choice of Law</u>. This Agreement, and all claims or causes of action (whether in contract, tort or statute) that may be based upon, arise out of or relate to this Agreement, shall be governed by, and enforced in accordance with, the substantive and procedural laws of the State of Colorado, including its statutes of limitations, without giving effect to any choice of law or conflict of laws rules or provisions (whether of the State of Colorado or any other jurisdiction) that would cause the application of the laws of any jurisdiction other than the State of Colorado.
- K. <u>Venue and Jurisdiction</u>. Each party irrevocably and unconditionally agrees that it will not commence any action, litigation, or proceeding of any kind whatsoever against any other party in any way arising from or relating to this Agreement and all contemplated transactions, in any forum other than the District Court in and for Adams County, Colorado, which forum shall have sole and exclusive jurisdiction over any matters related to this Agreement.
- L. <u>No Waiver</u>. No waiver of any of the provisions of this Agreement shall be deemed to constitute a waiver of any other of the provisions of this Agreement, nor shall such waiver constitute a continuing waiver unless otherwise expressly provided herein, nor shall the waiver of any default hereunder be deemed a waiver of any subsequent default hereunder.
- M. <u>Binding Contract</u>. This Agreement shall inure to and be binding on the successors and permitted assigns of the Parties.
- N. <u>Contract Modification</u>. This Agreement may not be amended, altered, or otherwise changed except by a written agreement signed by authorized representatives of the Parties.
- O. <u>Severability</u>. If any term or provision of this Agreement is determined by the District Court in and for Adams County, Colorado or any appellate court with competent jurisdiction to be invalid, illegal, or unenforceable under the laws governing this Agreement,

such invalidity, illegality, or unenforceability shall not affect any other term or provision of this Agreement; provided, however, that if any term or provision of this Agreement which is material to allowing the parties to achieve the benefit of the bargain originally negotiated between the parties is determined by the District Court in and for Adams County, Colorado or any appellate court with competent jurisdiction to be invalid, illegal, or unenforceable, the remainder of this Agreement shall be unenforceable.

- P. <u>Covenant of Good Faith and Fair Dealing</u>. The Parties agree to act in good faith in dealing with one another, carrying out their responsibilities, and performing their obligations pursuant to this Agreement. Each Party hereby covenants to the other that it shall not undermine the rights or obligations of the other Party hereto with respect to the Agreement, and it will cooperate with the other in achieving the purposes of this Agreement.
- Q. <u>Counterpart Execution</u>. This Agreement may be executed in multiple counterparts; all counterparts so executed shall constitute one agreement binding upon all Parties, notwithstanding that all Parties are not signatories to the original or the same counterpart. Documents executed, scanned and transmitted electronically and electronic signatures shall be deemed original signatures for purposes of this Agreement and all matters related thereto, with such scanned and electronic signatures having the same legal effect as original signatures.

[remainder of page intentionally left blank]

IN WITNESS WHEREOF, the Parties hereto have executed this Agreement on the date first above written. By the signature of its representative below, each Party affirms that it has taken all necessary action to authorize said representative to execute this Agreement.

#### E-470 PUBLIC HIGHWAY AUTHORITY

	By:	Beau Memory
	Its:	Executive Director
STATE OF	)	
COUNTY OF	)	SS.
		knowledged before me this day of ecutive Director of the E-470 Public Highway
WITNESS my hand and	official sea	al.
My commission expires	:	
DEPARTMENT APPROVAL:		Notary Public
Director of Engineering and Roadway M	 Iaintenance	
FINANCE APPROVAL:		
Director of Finance		
APPROVED AS TO FORM: ICENOGLE SEAVER POGUE A Professional Corporation		
General Counsel		
DATE APPROVED BY THE BOARD	OF DIRE	CTORS:

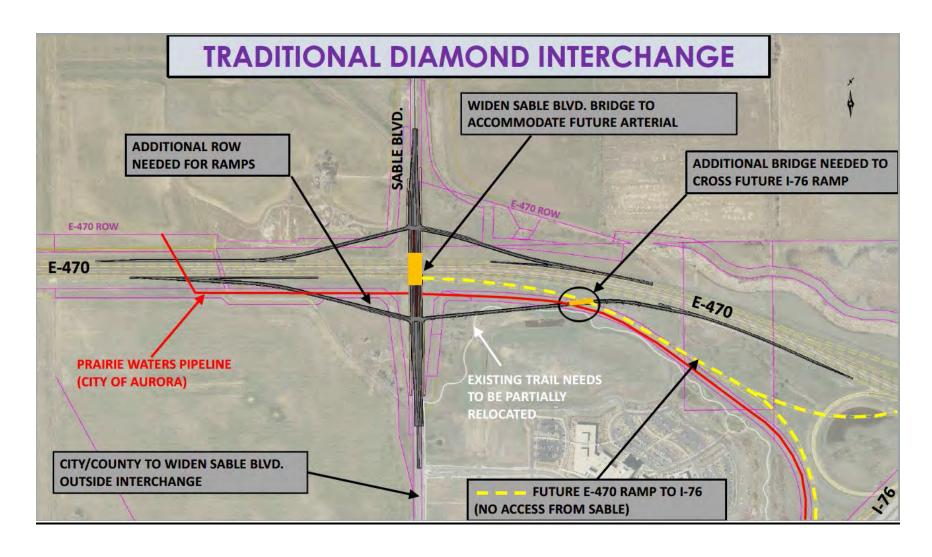
#### CITY OF BRIGHTON, COLORADO

	<u>/s/</u>		
	By:		
	Title:		
STATE OF COLORADO	)		
COUNTY OF	)	SS.	
The foregoing instrument was acknowledge 2022, by	ged befo	ore me this day of _	
City of Brighton, Colorado.		as	oi the
WITNESS my hand and official seal.			
My commission expires:			
		Notary Public	
APPROVED AS TO FORM:			
		_	

#### ADAMS COUNTY, COLORADO

	<u>/s/</u>		
	By:		
	Title:		
STATE OF COLORADO	)		
COUNTY OF	)	SS.	
The foregoing instrument was acknowled 2022, by	dged befo	ore me this day of	of
Adams County, Colorado.		as	01
WITNESS my hand and official seal.			
My commission expires:			
		Notary Public	
APPROVED AS TO FORM:			
		_	

## EXHIBIT A INTERCHANGE



#### EXHIBIT B E-470/SABLE BOULEVARD INTERCHANGE ESTIMATE (DEC. 2020)

	TOTAL =	\$33,000,000
5.	Contingency	\$5,000,000
4.	Construction Management	\$1,600,000
3.	Construction	\$22,500,000
2.	Property Acquisition	\$2,200,000
1.	Design Consultant	\$1,700,000

# ORDER TERMINATING A DECLARATION OF A DISASTER IN AND FOR ADAMS COUNTY, COLORADO

WHEREAS, the Colorado Disaster Emergency Act, Colorado Revised Statutes (C.R.S.) § 24-33.5-701, *et seq.*, provides procedures for statewide and local prevention of, preparation for, response to, and recovery from disasters; and,

WHEREAS, pursuant to C.R.S. § 24-33.5-709, a local disaster may be declared "only by the principal executive officer of a political subdivision;" and,

WHEREAS, pursuant to §§ 30-10-307 and 308, C.R.S., as amended, the chair of the Board of County Commissioners (BoCC) is the principal executive officer of Adams County and, in the absence of the chair, the vice-chair is statutorily authorized to act as the principal executive officer; and,

WHEREAS, pursuant to C.R.S. § 24-33.5-709(1), any order declaring, continuing, or terminating a local disaster "shall be given prompt and general publicity and shall be filed promptly with the county clerk and recorder;" and,

WHEREAS, pursuant to the Adams County Disaster Policies, the County Manager may continue or renew the declared disaster for a period in excess of seven days upon submission of the request and the approval of the BoCC. (C.R.S. § 24-33.5-709); and,

WHEREAS, pursuant to C.R.S. § 24-33.5-709(2), the effect of declaring a local disaster "is to activate the response and recovery aspects of any and all applicable local and interjurisdictional disaster emergency plans and to authorize the furnishing of aid and assistance under such plans"; and by declaring a local disaster, the Adams County Disaster Policies are in effect; and,

WHEREAS, because of the coronavirus (COVID19) pandemic which occurred or began to occur on March 5, 2020, the Chair of the Adams County BoCC declared a disaster in Adams County, Colorado beginning March 11, 2020 and ending March 18, 2020, unless further extended by the consent of the BoCC; and,

WHEREAS, on March 13, 2020 the Governor of the State of Colorado declared that Colorado was in a state of emergency over the coronavirus and the President of the United States declared a national emergency concerning the coronavirus; and,

WHEREAS, on March 18, 2020, March 25, 2020, April 15, 2020, and May 6, 2020 the Adams County Manager, with the consent of the BoCC, continued the disaster emergency in the County of Adams, State of Colorado, with the May 6, 2020 Order remaining effective until such time as it is officially concluded by or with the consent of the BoCC; and,

WHEREAS, the national emergency concerning the coronavirus has been repeatedly continued and remains active, however the Governor of the State of Colorado previously rescinded the statewide disaster declaration and has been focusing coronavirus related Executive Orders on recovery efforts; and,

WHEREAS, the BoCC has determined that Adams County, Colorado is currently in the recovery stage of the coronavirus pandemic and that an active disaster declaration is no longer necessary.

NOW, THEREFORE, IT IS HEREBY ORDERED, by the Board of County Commissioners of Adams County, Colorado, that the disaster emergency in the County of Adams, State of Colorado declared by the Chair of the Board of County Commissioners on March 11, 2020, and continued by the County Manager on March 18, 2020, March 25, 2020, April 15, 2020, and May 6, 2020 is hereby officially terminated.

BOARD OF COUNTY COMMISSIONERS ADAMS COUNTY, COLORADO	
Chair	Date
ATTEST: JOSH ZYGIELBAUM CLERK AND RECORDER	Approved as to form:
Deputy Clerk	



#### PUBLIC HEARING AGENDA ITEM

DATE OF PUBLIC HEARING: August 2, 2022
SUBJECT: Project Funding Agreement for Globeville Improvements
FROM: Jenni Hall, Director
AGENCY/DEPARTMENT: Community and Economic Development
HEARD AT STUDY SESSION ON: July 26, 2022
AUTHORIZATION TO MOVE FORWARD:  YES  NO
<b>RECOMMENDED ACTION:</b> That the Board of County Commissioners approves the Agreement as presented and authorizes the Chair to execute it on behalf of the County.

#### **BACKGROUND:**

The Globeville Commercial Urban Redevelopment Plan was adopted in 2011 for the purpose of remediating and preparing the 77+ acre site, formerly known as the ASARCO Globe Plant Site, for redevelopment. This occurred under C.R.S. §31-25-112.5 of the Urban Renewal Act, which describes cooperation between cities, counties, and urban renewal authorities, and a Cooperation Agreement was executed in May 2011 for this purpose. The "Initial Project" is now defined as completed, and subsequent projects have been proposed as contemplated in the Redevelopment Plan.

C.R.S. §29-1-201 authorizes the three parties to enter into Intergovernmental Agreements (IGAs) regarding reimbursement from increment revenues and to set forth the process by which projects may be considered. An Intergovernmental Agreement, dated February 19, 2020, was executed to identify activities beyond the initial project and actions to be taken by the parties. The proposed Project Funding Agreement addresses four projects that address vehicular, pedestrian, and bicycle mobility, along with wayfinding signage.

#### AGENCIES, DEPARTMENTS OR OTHER OFFICES INVOLVED:

Budget & Finance County Attorney's Office Public Works City & County of Denver Denver Urban Renewal Authority

Revised 06/2016 Page 1 of 2

#### **ATTACHED DOCUMENTS:**

Resolution Project Funding Agreement

#### **FISCAL IMPACT:**

Please check if there is no fiscal impact $\boxtimes$ . If there is fisc section below.	cal impact, pl	ease fully comp	plete the
Fund: 13			
Cost Center: 13			
	Object	Subledger	Amount
	Account	Subleager	Amount
Current Budgeted Revenue:			
Additional Revenue not included in Current Budget:			
<b>Total Revenues:</b>		_	
		-	
	Object Account	Subledger	Amount
Current Budgeted Operating Expenditure:			
Add'l Operating Expenditure not included in Current Budget:			
Current Budgeted Capital Expenditure:			
Add'l Capital Expenditure not included in Current Budget:			
Total Expenditures:		=	
New FTEs requested: YES NO			
Future Amendment Needed: YES NO			

#### **Additional Note:**

Funding is limited to Tax Increment Revenues under the provisions of Urban Renewal Law. Any additional project funding must be submitted, reviewed, and approved pursuant to standard Adams County budgeting processes.

Revised 06/2016 Page 2 of 2

### BOARD OF COUNTY COMMISSIONERS FOR ADAMS COUNTY, STATE OF COLORADO

# RESOLUTION APPROVING THE PROJECT FUNDING AGREEMENT FOR GLOBEVILLE IMPROVEMENTS BETWEEN ADAMS COUNTY, THE CITY AND COUNTY OF DENVER, AND THE DENVER URBAN RENEWAL AUTHORITY

#### Resolution 2022-

WHEREAS, the Denver City Council (the "City") approved by ordinance and the Board of County Commissioners of Adams County (the "County") approved by resolution an urban redevelopment plan known as the Globeville Commercial Urban Redevelopment Plan (the "Urban Redevelopment Plan"), in accordance with Section 31-25-112.5 of the Urban Renewal Act (the "Act"); and,

WHEREAS, the City, County, and the Denver Urban Renewal Authority ("DURA") entered into an Amended and Restated Globeville Commercial Urban Redevelopment Agreement dated May 26, 2021; and,

WHEREAS, in accordance with that Agreement, the parties now wish to make revenues from the tax increment approved in the Urban Redevelopment Plan available for projects that will further the Urban Redevelopment Plan as more specifically described in the attached Project Funding Agreement.

NOW, THEREFORE, BE IT RESOLVED, by the Board of County Commissioners, County of Adams, State of Colorado, that the Project Funding Agreement for Globeville Improvements between the County, the City and County of Denver, and the Denver Urban Renewal Authority, be approved.

BE IT FURTHER RESOLVED, that the Chair is authorized to execute said Project Funding Agreement on behalf of the County of Adams, State of Colorado.

# PROJECT FUNDING AGREEMENT FOR GLOBEVILLE IMPROVEMENTS

#### **AMONG**

# ADAMS COUNTY, COLORADO CITY AND COUNTY OF DENVER, COLORADO AND DENVER URBAN RENEWAL AUTHORITY

Dated as of	, 2022
Dateu as or	 , 202.

THIS PROJECT FUNDING AGREEMENT FOR GLOBEVILLE IMPROVEMENTS, dated as of the Effective Date (defined below) (this "Agreement") is made by and among ADAMS COUNTY, COLORADO (the "County"), the CITY AND COUNTY OF DENVER, COLORADO (the "City"), a home-rule city and municipal corporation of the State of Colorado, and the DENVER URBAN RENEWAL AUTHORITY ("DURA"), a body corporate duly organized and existing as an urban renewal authority under the laws of the State of Colorado, each a "Party" and collectively, the "Parties."

#### WITNESSETH:

WHEREAS, the City is a home-rule city and municipal corporation duly organized and existing under and pursuant to Article XX, of the Colorado Constitution and the Charter of the City; and

WHEREAS, the County is a county of the State of Colorado; and

WHEREAS, DURA is a body corporate and has been duly created, organized, established and authorized to transact business and exercise its powers as an urban renewal authority within the City, all under and pursuant to the Colorado Urban Renewal Law, constituting Sections 31-25-101, et seq., C.R.S., as amended (the "Act"); and

WHEREAS, the Act, Section 18, Article VIX of the Colorado Constitution and the City Charter authorize the City, the County and DURA to enter into cooperative agreements, such as this Agreement; and

WHEREAS, pursuant to Section 31-25-112.5 of the Act, the County and the City are authorized to cooperate with DURA for the development of the area located adjacent to the City; and

WHEREAS, the Denver City Council ("City Council") approved by ordinance (the "Ordinance") and the Board of County Commissioners of Adams County (the "Board of County Commissioners") approved by resolution (the "Resolution") an urban redevelopment plan known as the Globeville Commercial Urban Redevelopment Plan (as it may be amended or restated from time to time, the "Urban Redevelopment Plan"), in accordance with Section 31-25-112.5 of the Act which created the Globeville Commercial Urban Redevelopment Area (the "Urban Redevelopment Area"); and

WHEREAS, the City, the County and DURA entered into the Amended and Restated Globeville Commercial Urban Redevelopment Area Cooperation Agreement dated as of May 26, 2021 (as it may be amended or restated from time to time, the "Cooperation Agreement"); and

WHEREAS, the Parties wish to make revenues from the tax increment approved in the Urban Redevelopment Plan available for projects that will further the Urban Redevelopment Plan; and

WHEREAS, the projects to further the Urban Redevelopment Plan include projects to be proposed by the City, agreed to by the County and approved by DURA pursuant to this Agreement (the "City Projects"), which include: (1) roadway reconstruction of 54<sup>th</sup> Avenue from

Washington Street to Franklin Street; (2) multi-use pedestrian and bicycle improvements to 51<sup>st</sup> Avenue between the South Platte Trail and Washington Street; (3) intersection improvements at the intersection of 51<sup>st</sup> Avenue and Washington Street; and (4) wayfinding along Washington Street between I-70 Interchange and 58<sup>th</sup> Avenue; and

WHEREAS, the City is willing to advance funds for certain costs related to the City Projects in and near the Urban Redevelopment Area, and once approved by DURA to be reimbursed in whole or in part, for eligible costs, by DURA from tax increment revenues which are available to DURA as provided in the Cooperation Agreement as limited and modified by various other agreements entered into by DURA; and

WHEREAS, DURA agrees to make available for the approved City Projects, amounts from tax increment revenues as described above.

#### AGREEMENT

NOW, THEREFORE, in consideration of the premises herein, and other good and valuable consideration, the receipt and sufficiency of which are hereby acknowledged, the parties hereto agree as follows:

#### Section 1. **DEFINITIONS**

The defined terms set forth in the recitals or elsewhere in this Agreement, shall have the meaning set forth therein whenever used in this Agreement. Capitalized terms used in this Agreement that are not defined herein shall have the meaning set forth in the Cooperation Agreement. The following terms shall have the following meanings:

"Available Tax Increment" means City Property Tax Increment, City Sales Tax Increment, County Property Tax Increment and County Sales Tax Increment (each as defined in the Cooperation Agreement) as limited by and subject to the terms of the Taxing Authority Agreements.

"City Project" or "City Projects" means projects to be proposed by the City and as agreed to by the County, consisting of: (1) roadway reconstruction of 54th Avenue from Washington Street to Franklin Street; (2) multi-use pedestrian and bicycle improvements to 51st Avenue between the South Platte Trail and Washington Street; (3) intersection improvements at the intersection of 51st Avenue and Washington Street; and (4) wayfinding along Washington Street between I-70 Interchange and 58th Avenue; and approved pursuant to the process described in Section 3 below.

"City Project Contract" means an agreement by and between the City and an outside party or contractor for work on a City Project.

"City Project Costs" means the commercially reasonable costs and expenses actually incurred by City pursuant to a City Project Contract and reflected on an Expenditure Certification, including any design and planning costs for a City Project; any costs related to the acquisition of real property, easements, licenses or permits necessary for the implementation of the City Project; any project management costs of the City Projects as a whole; any change

orders to a City Project Contract as may be reflected on the Expenditure Certification from time-to-time; and any other documented and capitalizable costs of a City Project, to be reimbursed to the City by DURA from Available Tax Increment.

"Cross-Jurisdictional City Project" means a City Project located in whole or in part within the County's jurisdiction.

"Expenditure Certification" means the certificate the City delivers to DURA in the form attached hereto as **Exhibit 1**, and relating to City Project Costs incurred by City for construction and delivery of a City Project.

"Taxing Authority Agreements" means (1) the letter agreement between DURA and Urban Drainage and Flood Control District dated January 21, 2021; (2) the Intergovernmental Agreement between DURA and Rangeview Library District dated June 15, 2021; (3) the Intergovernmental Agreement for Property Tax Increment Sharing between DURA and Adams County Fire Protection District dated May 26, 2021; (4) the Intergovernmental Agreement between DURA and Mapleton Public Schools dated May 26, 2021; and (5) the Intergovernmental Agreement between DURA and School District No. 1 in the City and County of Denver dated May 26, 2021, as each may be amended from time to time.

"Termination Date" has the meaning set forth in Section 2.3 hereof.

#### Section 2. IMPLEMENTATION AND FUNDING OF CITY PROJECTS

#### Section 2.1 <u>Implementation and Delivery of the City Projects.</u>

(a) The Parties acknowledge that the City Project Costs incurred in connection with the City Projects cannot be currently determined but are anticipated to be in accordance with **Schedule 1**<sup>1</sup>, as described below:

City Project	Projected City Project Costs	10% Allowed Contingency	Proposed Budget Maximum
54 <sup>th</sup> Avenue Improvements	\$ 9,950,000	\$ 995,000	\$10,945,000
51st Avenue Multi-use	1,700,000	170,000	1,870,000
Improvements			
51st Avenue & Washington	4,500,000	450,000	4,950,000
Intersection Right of Way			
Wayfinding	500,000	50,000	550,000
Total	\$16,650,000	\$1,665,000	\$18,315,000

<sup>&</sup>lt;sup>1</sup> Note: Construction Employment Opportunities (CEO) fees as described in Section 2.6(b) are not reflected in these amounts and will be paid to DURA from Available Tax Increment upon the approval by DURA of City Project(s) pursuant to Section 3.3

The City shall have the right, in its sole discretion, not to make any expenditures on a specific City Project. As the aggregate City Project Costs cannot be determined, DURA's reimbursement obligation shall be limited as set forth in Section 2.3.

- (b) The City agrees to complete the design for, and undertake the construction of, or implementation of and take all other actions necessary to implement the City Projects and to pursue the same with appropriate care and diligence or to cause its contracting parties to do the same. All activities by the City or its contracting parties, including design and construction and other implementation activities with respect to the City Projects shall be undertaken and completed in accordance with all applicable laws and regulations, including but not limited to the Urban Redevelopment Plan, as it may be amended, the Cooperation Agreement, the Taxing Authority Agreements, other related agreements and this Agreement. DURA shall have no responsibility to undertake any design, implementation or construction with respect to any City Project.
- Payment Procedures for City Project Costs. In connection with all Section 2.2 payments of City Project Costs, the City shall deliver to DURA an Expenditure Certification signed by an authorized representative of City, provided that such Expenditure Certifications shall be delivered no more frequently than once per month for so long as any City Projects remain outstanding. DURA shall review each Expenditure Certification promptly upon receipt and notify the City of any issues concerning the applicable Expenditure Certification within ten (10) business days of its receipt. If DURA does not notify the City of any such issues within ten (10) business days of receipt of the Expenditure Certification, the Expenditure Certification shall be deemed approved for payment by DURA. DURA's approval of any Expenditure Certification shall be made upon the form of Certification of Costs set forth in Exhibit 2 of this Agreement ("Certification of Costs"). All payments made to the City hereunder shall be used solely for payment of City Project Costs. The City agrees to provide, at the time it submits each Expenditure Certification, an update on the status of the City Project, including information regarding its compliance with the requirements of Section 2.7 hereof, its budget, and if the current budget to complete exceeds, is within, or is below the budget for the City Project as approved by DURA pursuant to Section 3.3 hereof. DURA's reimbursement obligations under this Agreement shall be limited to the Available Tax Increment.
- Section 2.3 Reimbursement by DURA to the City for City Project Costs. As more fully set forth in the Cooperation Agreement and the Taxing Authority Agreements, DURA shall reimburse the City only from Available Tax Increment. DURA shall authorize such reimbursement concurrently with approving any Expenditure Certification under Section 2.2 utilizing the Certification of Costs. DURA's obligation to reimburse the City shall cease on May 8, 2036 (the "Termination Date"). To the extent that the cost of a City Project exceeds the amount of Available Tax Increment available for such City Project, the additional costs shall be paid in accordance with the provisions of Section 2.7, below.
- Section 2.4 <u>Priority Fee</u>. Commencing upon the approval of this Agreement by all Parties, and continuing each year thereafter until the Termination Date, DURA will charge an annual priority administrative fee in the amount equal to the greater of (i) \$160,000 or (ii) one percent (1%) of all approved City Project Budgets (as calculated, the "Priority Fee"). DURA shall deduct the Priority Fee each year prior to any payment to the City during that particular

year. In addition, DURA shall deduct from the Available Tax Increment, all out-of-pocket expenses (including reasonable attorneys' fees and reasonable expenses incurred by DURA for other necessary consultants) incurred by DURA in connection with the City Projects or this Agreement. The Priority Fee and reimbursement for out-of-pocket expenses shall be first and prior in right and payment to any reimbursements to the City and shall not be subordinated in any manner to any right or claim of the City or the County.

#### Section 2.5 Access by the City, the County and DURA.

- (a) To the extent the City or the County has rights, respectively, the City or the County hereby grants to DURA authority to enter any location where a City Project is being implemented for the purpose of carrying out or determining compliance with the Urban Redevelopment Plan, this Agreement, the Cooperation Agreement, and any other agreements related to the City Project; provided that, except in the event of an emergency, DURA shall provide reasonable advance notice to the City or the County, respectively and as applicable, of their intention to so inspect.
- (b) To the extent the City has rights, the City hereby grants to the County authority to enter any location where a City Project is being implemented for the purpose of determining compliance with the Urban Redevelopment Plan, this Agreement, the Cooperation Agreement, and any other agreements related to the City Project; provided that, except in the event of an emergency, the County shall provide reasonable advance notice to the City of their intention to so inspect.
- (c) To the extent the County has rights, the County hereby grants to the City authority to enter any location where a City Project is being implemented for the purpose of carrying out City Projects, including the design, construction and implementation of the City Projects, or determining compliance with the Urban Redevelopment Plan, this Agreement, the Cooperation Agreement, and any other agreements related to the City Project; provided that, except in the event of an emergency, the City shall provide reasonable advance notice to the County of their intention to so inspect.

#### Section 2.6 Compliance with Certain DURA Contracting Policies.

- (a) *Project Art.* Compliance with the City's Public Art Ordinance (Sections 20-85, *et seq.*, D.R.M.C., as amended) shall be deemed to satisfy the obligation to comply with DURA's Project Art Policy. To the extent that any City Projects include funding from City and/or County sources aside from the Available Tax Increment, such additional funding shall be included in the calculation of City Project Costs for purposes of compliance with the City's Public Art Ordinance.
- (b) Construction Employment Opportunities Program. The City agrees that, with respect to the City Projects, it shall comply with DURA's Construction Employment Opportunities Program, a copy of which is attached as **Exhibit 3** (the "CEO Program"). DURA and the City agree that the amount of funding that must be provided for construction employment opportunities under the policy in connection with all the City Projects is one percent

(1%) of the total funding approved by DURA for the City Projects and the corresponding amount for each City Project shall be deducted from Available Tax Increment upon approval of the City Project by DURA pursuant to Section 3.3.

- First Source Program. With respect to any City Project, DURA and the City shall carry out the DURA First Source Hiring Program designed to provide employment opportunities to City residents (the "First Source Hiring Program"), a copy of which is attached as Exhibit 4, and, for Cross-Jurisdictional City Projects, DURA and the City shall work with the Adams County Workforce Business Center, or its successor, to carry out the First Source Hiring Program to provide employment opportunities to County residents, as applicable. The First Source Hiring Program includes, among other things, recruitment, training, and similar activities, in conjunction with the City Projects and, if applicable Cross-Jurisdictional City Projects, in furtherance of the Urban Redevelopment Plan. The City shall designate a job placement coordinator who shall be responsible for implementing the First Source Hiring Program and coordinating with the County and DURA regarding the City's and the County's respective efforts in connection therewith. In addition, the City may apply any City workforce development programs, such as WorkNOW or any successor programs or City ordinances, for City residents, as applicable, to the City Projects, and the County may apply any County workforce development programs for County residents, as applicable, to the Cross-Jurisdictional City Projects. The City and the County shall coordinate and cooperate in good faith to implement any respective and applicable workforce development programs for Cross-Jurisdictional City Projects in accordance with the then-applicable and respective City and County workforce development policies, procedures and ordinances. The City and the County shall be responsible for the costs of administering the First Source Hiring Program and shall not submit expenses and costs as a City Project Cost.
- (d) Small Business Enterprises Utilization Program. The City shall implement and utilize the small business enterprises program set forth in Sections 28-201, et seq., D.R.M.C., as the same may be amended from time to time, unless the City, with DURA's approval, consents to the use of another governmental agency's policy regarding small business enterprise utilization if such other governmental agency is completing the construction-related work subject to such a small business enterprise utilization program.
- (e) Prevailing Wage Program. The City shall implement and utilize the City's prevailing wage program set forth in Sections 20-76, et seq., D.R.M.C., as the same may be amended from time to time.

#### Section 2.7 Cost Overruns.

(a) In the event that the City Project Costs associated with any particular City Project exceeds the Available Tax Increment related to that City Project, for any reason whatsoever (as identified, "Cost Overruns"), but excluding any Upgrade addressed in Section 2.7(c) below, the City and the County shall each share equally in paying for the Cost Overruns. Upon request by the City, and upon the City providing documentation as to the cause for the Cost Overruns, the County shall pay to the City its equal share of the Cost Overruns from time-to-time as they have been incurred or as they are projected to be incurred.

- (b) The City and the County shall cooperate in good faith, but neither legally binds itself by this Agreement, to appropriate and make available their proportionate share of the funds needed for any Cost Overruns that exceed the Available Tax Increment. If funds are not made available as needed to cover said Cost Overruns, for whatever reason whatsoever, by either the City or the County, then the City reserves the right, at the City's sole discretion, to suspend performance of the City Project subject to such Cost Overruns unless and until such funds are made available. Notwithstanding the foregoing, the City and the County shall cooperate in good faith to develop a joint plan to address all potential and realized Cost Overruns (as developed and amended from time to time, a "Joint Plan"). A Joint Plan may include elements, without limitation, that: 1) provide for changes to aspects of the City Project to avoid or reduce City Project Costs and expected Cost Overruns; and/or 2) provide for the contribution of additional funding from the City and the County. Notwithstanding the foregoing, nothing contained herein shall constitute a legally binding obligation or commitment from either the City or the County to fund any amount in excess of the Available Tax Increment with respect to any particular City Project.
- (c) If either the City or the County (for purposes of this Section 2.7(c), an "Upgrade Requesting Party") should desire to have additional improvements not identified in the original scope, as described in **Exhibit 6**, of any City Project to be included in the design and made a part of a City Project and, if the cost of the revised design and these additional improvements should cause such City Project to exceed the Available Tax Increment available for such City Project (an "Upgrade"), then the Upgrading Requesting Party desiring the Upgrade shall be responsible for obtaining the prior approval of the non-Upgrade Requesting Party for the Upgrade. If the non-Upgrade Requesting Party agrees to the proposed Upgrade but does not agree to share in the costs of the proposed Upgrade, then the Upgrade Requesting Party shall be solely responsible for paying all costs associated with the Upgrade. The City shall have no obligation to prepare designs based on an Upgrade or undertake construction of any Upgrade until all funds for such Upgrade are delivered to and/or appropriated by, as applicable, the City.

#### Section 3. APPROVAL OF CITY PROJECTS

Section 3.1 <u>City Projects</u>. The Available Tax Increment is to be allocated for City Projects. The City Projects and the projected amount of City Project Costs are as set forth on Schedule 1 described in Section 2.1(a). If the proposed budget for a City Project, including a 10% contingency, is not more than 10% greater than the amount set forth on Schedule 1 under the Proposed Budget Maximum, the City may submit the City Project Information Packet to DURA pursuant to Section 3.3 without any further County approval. If the City desires to revise the Proposed Budget Maximum (as shown on Schedule 1) to an amount more than 10% greater than the corresponding amount set forth in Schedule 1 for the City Project, the City shall obtain the County's consent prior to submitting the City Information Packet to DURA pursuant to Section 3.3.

Section 3.2 Review and Approval of City Project(s) by the County. The City shall obtain approval of the design of City Projects located in whole or in part within the County's jurisdiction ("Cross-Jurisdictional City Projects"), by the review and approval steps outlined below:

- (a) The City shall submit design plans for the Cross-Jurisdictional City Projects to the County through the following notice procedures:
  - (i) Design plans for the Cross-Jurisdictional City Projects shall be submitted to the County throughout the review phase. At a minimum, the City shall submit plans to the County at thirty percent (30%), sixty percent (60%), and ninety (90%) completion into the design phase for the County's review.
  - (ii) In order to proceed with construction of a Cross-Jurisdictional City Project, the City shall receive prior written approval of the plans for the Cross-Jurisdictional City Project from the County.
  - (iii) Within thirty (30) days after receipt of the plans for Cross-Jurisdictional City Projects at each of the design phases set forth in this Section 3.2, the County shall provide written approval or disapproval to the City; if written disapproval is provided by the County, then the County shall also include comments to enable the City to expeditiously prepare and resubmit revised plans for eventual County plan approval. Written approval from the County of the sixty percent (60%) plans and estimated construction costs shall be required prior to proceeding on a Cross-Jurisdictional City Project.
- (b) The City and the County shall coordinate with one another, as periodically as may be reasonably necessary under the circumstances, in good faith to review and approve all design, construction, warranty and approval/dedication phases of Cross-Jurisdictional City Projects. For the purposes of the foregoing as well as the remainder of this Section 3.2, such coordination may include, without limitation, attendance and/or participation in Cross-Jurisdictional City Project management meetings, collaboration to ensure appropriate design and construction milestones are satisfied, and satisfactory management of any applicable County inspection/dedication/approval processes to ensure that all applicable Cross-Jurisdictional City Project improvements that are located within the County's jurisdiction are designed and constructed in accordance with applicable County standards and specifications.
- Section 3.3 <u>Approval of City Project(s) by DURA</u>. In order for a City Project to be eligible for reimbursement of its City Project Costs from the Available Tax Increment, the City must receive approval of such City Project and its applicable City Project Cost by DURA pursuant to the following procedure.
- (a) The City will submit to DURA the information required in the City Project Information Packet attached as **Exhibit 5** and any other information DURA deems to be necessary to review and approve the proposed project. If required pursuant to Section 3.1, the City shall only submit to DURA the information required in the City Project Information Pack described in this Section 3.3(a) after the County provides its consent to such submission.
- (b) DURA staff will review the City Project Information Packet and will recommend to its Board of Commissioners approval or denial of the proposed City Project. DURA staff may recommend denial of the proposed City Project if DURA staff finds, in its reasonable discretion, that there is not enough projected Available Tax Increment to pay the

applicable costs of the proposed City Project or if the proposed City Project does not contain costs eligible to be reimbursed by the Available Tax Increment.

- (c) The Board of Commissioners of DURA shall approve or deny such proposed City Project and its budget ("City Project Budget") at the Board of Commissioners meeting following the receipt of the recommendation of its staff.
- Section 3.4 <u>Modifications to City Project Budget</u>. Prior to approval by the DURA Board of Commissioners, the City may, without further DURA or County approval, increase or decrease a City Project Budget by up to ten percent (10%) of the Proposed Budget Maximum set forth on Schedule 1 described in Section 2.1(a). A Proposed Budget Maximum for a City Project Budget increase or decrease of greater than ten percent (10%) shall require approval of the DURA Board of Commissioners. In addition, the City may, without further DURA or County approval, increase or decrease a line item contained within a previously-approved City Project Budget by up to fifteen percent (15%) provided that there is no change to the Proposed Budget Maximum. A change to a line item within such previously-approved City Project Budget of greater than fifteen percent (15%) requires the prior approval of DURA staff before it may become effective. Modifications to a City Project Budget as described pursuant to this Section 3.4 may be submitted by the City's Manager of Finance, or the Manager of Finance's designee, to DURA.
- Section 3.5 <u>Modifications to Scope of City Project</u>. Changes to the scope of a City Project shall be submitted by the City, after obtaining County approval, to DURA for approval by the DURA Board of Commissioners.

#### Section 4. **GENERAL COVENANTS**

#### Section 4.1 Insurance.

- (a) If a City Project requires construction, within ten (10) days after the commencement of the construction of a City Project and until completion of construction the City shall provide DURA with certificates of insurance from the City's contractor(s) as follows:
  - (i) Commercial general liability insurance with XC&U exclusions deleted (including completed operations, operations of subcontractors, blanket contractual liability insurance, owned, non-owned and hired motor vehicle liability, personal injury liability) with limits against bodily injury and property damage of not less than \$1,000,000 for each occurrence, \$1,000,000 for each personal and advertising injury claim, \$2,000,000 products and completed operations aggregate, and \$2,000,000 policy aggregate; and
    - (ii) Worker's compensation insurance, with statutory coverage.
- (b) The policies of insurance required under subsection (a) above, shall be reasonably satisfactory to DURA, shall, for commercial general liability, list DURA and the County as an additional insured, shall be placed with financially sound and reputable insurers licensed to transact business in the State of Colorado, and shall require the insurer to give at least thirty (30) days' advance written notice to the City and DURA and the County prior to

cancellation or change in coverage. The City shall provide certified copies of all policies of insurance required under subsection (a) above, to DURA and the County upon request. For all insurance required to be carried by the City's contractors under this Section 4.1, the City shall require its insurer(s) to provide the City, the County and DURA and their respective commissioners, directors, officers, employees and agents with waivers of subrogation. The City shall not allow any party to obtain any insurance that prohibits the insured from waiving subrogation. To the extent available in the insurance industry at a commercially reasonable price, the City shall require all policies obtained to be written as "occurrence" policies and not as "claims-made" policies.

- (c) In agreeing to the foregoing insurance requirements, none of the City, the County or DURA intend to waive any provision of the Colorado Governmental Immunity Act, §§ 24-10-101, et seq., C.R.S.
- Section 4.2 <u>Cooperation</u>. The Parties agree to execute such additional documents, including, without limitation, any estoppel certificates and take any such actions as may be reasonably requested by the other Parties in order to fulfill the purposes of this Agreement.

#### Section 5. **INDEMNITY**

The City shall require its contractor(s) performing the work contemplated pursuant to this Agreement to indemnify DURA and the County, to the same extent that the City is indemnified in such contracts, in each City Project Contract for which the City will seek reimbursement under this Agreement.

#### Section 6. **EVENTS OF DEFAULT; REMEDIES**

- Section 6.1 <u>Event of Default by City</u>. A "Default" by the City under this Agreement shall mean one or more of the following events:
  - (a) The City transfers or assigns its interest in this Agreement, without the consent of DURA;
  - (b) The City commences a voluntary case under any applicable federal or state bankruptcy, insolvency or other similar law now or hereafter in effect, or is the subject of an involuntary case of such nature not dismissed within sixty (60) days after it is filed, or consents to the appointment of or taking possession by a receiver, liquidator, assignee, custodian, trustee or sequestrator (or other similar official) of the City or of any substantial part of its property, or the City makes any general assignment for the benefit of creditors or generally fails to pay its debts as they become due or takes any action in furtherance of such action:
  - (c) The City fails to use good faith efforts to comply with Section 2.6 of this Agreement;
    - (d) The City breaches any provision of this Agreement.

and if such Defaults are not cured by the City within the time provided in Section 6.5, then an "Event of Default" shall have occurred and DURA may exercise any remedy available under this Agreement.

- Section 6.2 <u>Events of Default by DURA</u>. "Default" by DURA under this Agreement shall be limited solely to the failure of DURA to reimburse the City for payment of City Project Costs as provided in Section 2. If such Default is not cured within the time provided in Section 6.5, then an Event of Default shall be deemed to have occurred, and the City may exercise the remedy available under this Agreement.
- Section 6.3 Events of Default by the County. "Default" by the County under this Agreement shall be limited to solely to the failure of the County to follow its requirements detailed in Section 3.2. If such Default is not cured within the time provided in Section 6.5, then an Event of Default shall be deemed to have occurred, and the City may exercise any remedy available under this Agreement.
- Section 6.4 <u>Remedies</u>. If any Event of Default by the City occurs and is continuing hereunder, DURA may seek enforcement of the City's obligations hereunder by specific performance. DURA expressly waives all other remedies available in law or equity. If any Event of Default by DURA occurs and is continuing hereunder, the City may seek enforcement of DURA's obligations in Section 2 and Section 3 hereof. If any Event of Default by the County occurs and is continuing hereunder, the City may seek enforcement of the County's obligations in Section 3 hereof by specific performance.

In no event shall DURA, the County or the City be liable to the other Parties hereto for damages, including special, consequential or punitive damages, and each Party hereby waives any claims or actions for damages against the other Parties hereto.

Section 6.5 Notice of Defaults; Opportunity to Cure Such Defaults. Anything hereunder to the contrary notwithstanding, no Default under Sections 6.1, 6.2 or 6.3 hereof shall constitute an Event of Default until: (a) actual notice of such Default shall be given to the Party in Default by one of the other Parties hereto, (b) and the Party in Default shall have had thirty (30) days after receipt of such notice to correct said Default or cause said Default to be corrected and shall not have corrected said Default or caused said Default to be corrected within the applicable period, and (c) provided, however, if said Default be such that it cannot be corrected within the applicable period, it shall not constitute an Event of Default if corrective action is instituted within the applicable period and diligently pursued until the Default is corrected; so long as that corrective action is completed no later than one hundred eighty (180) days after receipt of notice unless otherwise extended upon written agreement by the non-Defaulting Parties.

#### Section 7. **MISCELLANEOUS**

Section 7.1 <u>Limitation of Rights</u>. With the exception of rights herein expressly conferred, nothing expressed or to be implied by this Agreement is intended or shall be construed to give to any person other than the Parties hereto any legal or equitable right, remedy or claim under or in respect to this Agreement or any covenants, conditions and provisions hereof.

Section 7.2 <u>Notices</u>. All notices, certificates or other communications hereunder shall be sufficiently given and shall be deemed given when given by hand delivery, overnight delivery, mailed by certified or registered mail, postage prepaid, or dispatched by telegram or telecopy (if confirmed promptly telephonically), addressed to the following persons and addresses or at such other address or addresses as any Party hereto shall designate in writing to the other Parties hereto:

#### TO DURA:

Denver Urban Renewal Authority 1555 California Street Suite 200 Denver, Colorado 80202 Attention: Executive Director

#### TO THE CITY:

Manager of Finance Webb Municipal Office Building 201 W. Colfax Ave., Dept. 1010 Denver, CO 80202

Executive Director of the Department of Transportation and Infrastructure
Webb Municipal Office Building
201 W. Colfax Ave, Dept 608
Denver, CO 80202

City Attorney Denver City and County Building 1435 Bannock St., Room 353 Denver, CO 80202

#### TO THE COUNTY:

Board of County Commissioners Adams County Government Center 4430 South Adams County Parkway Brighton, CO 80601

Adams County Attorney Adams County Government Center 4430 South Adams County Parkway Brighton, CO 80601

Section 7.3 <u>Waiver</u>. No failure by any Party hereto to insist upon the strict performance of any covenant, duty, agreement or condition of this Agreement, or to exercise any

right or remedy consequent upon a breach of this Agreement, shall constitute a waiver of any such breach or of such or any other covenant, agreement, term or condition. Any Party, by giving notice to the other Parties may, but shall not be required to, waive any of its rights or any conditions to any of its obligations hereunder. No waiver shall affect or alter the remainder of this Agreement, but each and every covenant, agreement, term and condition of this Agreement shall continue in full force and effect with respect to any other then existing or subsequent breach.

- Section 7.4 <u>Attorneys' Fees</u>. In any proceeding brought to enforce the provisions of this Agreement, each Party shall be responsible for its own attorneys' fees, actual court costs and other expenses incurred.
- Section 7.5 <u>Conflicts of Interest.</u> DURA, the County and the City shall not allow any of the following persons to have any interest, direct or indirect, in this Agreement: A member of the governing body of DURA, the County or of the City or an employee of DURA, the County or of the City who exercises responsibility concerning the Project. DURA, the County and the City shall not allow any of the above persons or entities to participate in any decision relating to this Agreement that affects his or her personal interest or the interest of any corporation, partnership or association in which he or she is directly or indirectly interested.
- Section 7.6 <u>Titles of Sections</u>. Any titles of the several parts and Sections of this Agreement are inserted for convenience of reference only and shall be disregarded in construing or interpreting any of its provisions.
- Section 7.7 <u>Applicable Law</u>. This Agreement shall be governed by and construed in accordance with, the laws of the State of Colorado and shall be subject to the limitations, if any, that are applicable under the City Charter or ordinances of the City and the resolutions of the County.
- Section 7.8 <u>Binding Effect</u>. This Agreement shall be binding on and inure to the benefit of the Parties hereto, and their successors and assigns.
- Section 7.9 <u>Further Assurances</u>. The Parties hereto agree to execute such documents, and take such action, as shall be reasonably requested by the other Parties hereto to confirm or clarify the intent of the provisions hereof and to effectuate the agreements herein contained and the intent hereof.
- Section 7.10 <u>Time of Essence</u>. Time is of the essence of this Agreement. The Parties will make every reasonable effort to expedite the subject matters hereof and acknowledge that the successful performance of this Agreement requires their continued cooperation.
- Section 7.11 <u>Severability</u>. If any provision, covenant, agreement or portion of this Agreement, or its application to any person, entity or property, is held invalid, such invalidity shall not affect the application or validity of any other provisions, covenants or portions of this Agreement and, to that end, any provisions, covenants, agreements or portions of this Agreement are declared to be severable.

Section 7.12 Good Faith; Consent or Approval. Except as specifically set forth herein to the contrary, in performance of this Agreement, the Parties agree that each will act in good faith and will not act unreasonably, arbitrarily, capriciously or unreasonably withhold or delay any approval required by this Agreement. Except as otherwise provided in this Agreement, whenever consent or approval of a Party is required, such consent or approval shall not be unreasonably withheld, conditioned or delayed. The City and the County agree and acknowledge that in each instance in this Agreement or elsewhere where DURA is required or has the right to review or give its approval or consent, no such review, approval or consent shall imply or be deemed to constitute an opinion by DURA, nor impose upon DURA any responsibility for the design construction or implementation of the City Projects, including but not limited to the structural integrity or life/safety requirements or adequacy of budgets or financing or compliance with any applicable federal or state law, or local ordinance or regulation, including all environmental laws. All reviews, approval and consents by DURA under the terms of this Agreement are for the sole and exclusive benefit of the City and the County and no other person or party shall have the right to rely thereon. Notwithstanding anything in the Agreement to the contrary, nothing herein shall limit or impair the City's police powers, including its regulatory powers.

Section 7.13 <u>Nonliability of DURA, County or City Officials and Employees</u>. No elected official, commissioner, board member, director, officer, agent or employee, of the County, the City or DURA shall be charged personally, or held contractually liable by or to the other Party under any term or provision of this Agreement or because of any breach thereof or because of its or their execution, approval or attempted execution of this Agreement, in the event of a breach or Event of Default by DURA, the County, or the City or for any amount that may become due under the terms of this Agreement.

- Section 7.14 <u>Incorporation of Exhibits</u>. All exhibits attached to this Agreement are incorporated into and made a part of this Agreement.
- Section 7.15 <u>Survival</u>. The obligations of the City under Section 5 to seek indemnification of DURA and the County by the City's contractors shall survive any termination of this Agreement until the latest expiry of all applicable statutes of limitation.
- Section 7.16 No Third Party Beneficiaries. The Parties intend that this Agreement shall create no third party beneficiary interests. The Parties are not presently aware of any actions by them or any of their authorized representatives which would form the basis for interpretation constituting a different interest, and, in any event, expressly disclaim any such acts or actions.

Section 7.17 <u>Examination of Records</u>. Each Party to this Agreement agrees that any duly authorized representative of either of the other Parties, including, in the case of the City, the City Auditor and his or her representatives, shall have access to and the right to examine, copy and retain, in paper or electronic form, during normal business hours and upon reasonable notice, any directly pertinent books, documents, papers, and records of the requested party relating to this Agreement subject to applicable laws, including maintaining the confidentiality of documents in accordance with the Colorado Open Records Act, (Sections 24-72-201, *et seq.*, C.R.S., as amended). The Parties shall cooperate with one another and representatives shall be granted access to the foregoing documents and information until the later of three (3) years after the expiration of

the term of this Agreement or expiration of the applicable statute of limitations. When conducting an audit of this Agreement, the auditing Party shall be subject to government auditing standards issued by the United States Government Accountability Office by the Comptroller General of the United States, including with respect to disclosure of information acquired during the course of an audit. No examination of records and audits pursuant to this Section 7.17 shall require the Parties to make disclosures in violation of state or federal privacy laws.

Section 7.18 <u>Modification</u>. This Agreement may be modified, amended, changed or terminated, in whole or in part, without City Council approval unless City Council approval is required by City Charter or the Denver Revised Municipal Code, as amended, in the case of the City, or applicable state law, in the case of the County. Any modification, amendment, change or termination shall be in writing executed by the Parties.

Section 7.19 <u>Venue</u>. Venue shall be exclusively to the District Court in and for the City and County of Denver.

Section 7.20 <u>Nondiscrimination</u>. In connection with the performance of work under this Agreement, the parties agree not to refuse to hire, discharge, promote or demote, or to discriminate in matters of compensation against any person otherwise qualified, solely because of race, color, religion, national origin, ethnicity, gender, age, sexual orientation, gender identity, gender expression, marital status, source of income, military status, protective hairstyle or disability; and the City further agrees to insert the foregoing provision in all subcontracts hereunder.

Section 7.21 <u>Effective Date and Term</u>. The Effective Date of this Agreement shall be the date set forth on the City signature page below. This Agreement shall automatically terminate upon the earlier of (i) completion of all obligations hereunder or (ii) the Termination Date.

Section 7.22 <u>Counterparts</u>; <u>Electronic Signatures and Electronic Records</u>. This Agreement may be executed in counterparts, each of which shall be deemed to be an original, but all of which shall together constitute one and the same document. Facsimile signatures shall be accepted as originals. The Parties consent to the use of electronic signatures by the City. The Agreement and any other documents requiring a signature may be signed electronically by the City in the manner specified by the City. The Parties agree not to deny the legal effect or enforceability of this Agreement solely because it is in electronic form or because an electronic record was used in its formation. The Parties agree not to object to the admissibility of this Agreement in the form of an electronic record, a paper copy of an electronic document, or a paper copy of a document bearing an electronic signature, on the grounds that it is an electronic record or an electronic signature or that it is not in its original form or is not an original.

Section 7.23 <u>Appropriation</u>. The obligations of the City under this Agreement are subject to prior appropriations of monies expressly made by the City Council for the purposes of this Agreement and paid into the Treasury of the City. All obligations of the County under this Agreement are subject to prior appropriations of monies expressly made by the Board of County Commissioners for the purposes of this Agreement and paid into the Treasury of the County.

Exhibit 1: Expenditure Certification

Exhibit 2: Certification of Costs

Exhibit 3: Description of CEO Program

Exhibit 4: First Source Program

Exhibit 5: City Project Information Packet

Exhibit 6: City Project Original Scope

[SIGNATURE PAGE FOLLOWS]

# BOARD OF COUNTY Chair Date ATTEST: JOSH ZYGIELBAUM CLERK AND RECORDER Approved as to form: Chair Approved as to form: Adams County Attorney's Office

#### **EXHIBIT 1**

#### **EXPENDITURE CERTIFICATION**

	City P	roject:				
	Payme	ent Request No	o.:			
	Amou	nt Requested:				
The fo	llowing	documents ar	e attached to this	certification	ı are;	
	1.	Project Scheo	dule of Total Cos	ts for Expend	diture Certification.	
	2.		or statement of Total Costs for Pa		or each itemized cost as list	ted on the
	3.	Contractor as expenditure	nd/or Sub-Contra	actor invoice wing payme	nd County of Denver processes or portion of invoice for the ents made per the previously	e previous
f,of the	(1	name) date)	_, as(t _ certify the follo	citle) owing:	of the City and County of	Denver, as
with, a	nd are r	easonably attr	ibutable to, the ab	ove referenc	(i) are or were necessary in coced City Project and (ii) have a g payment as described herein	not formed
County 'Proje	y of Der ct Fund	nver, as define ing Agreemen	d in the Project Fi	unding Agre	tes an Event of Default of the ement for Globeville Improve event of Default but for the re	ements (the
		ect Costs certi Improvement		incurred pur	suant to the Project Funding A	Agreement
Dated:		, 202	_	CITY A	AND COUNTY OF DENVER	-
				Name:		

Date:

#### **Schedule A to Exhibit 1**

City Project:	
<b>Project of Total Costs</b>	for Expenditure Certification

Payme	ent Req	uest No.		
Date:				
			_	

#### **Schedule of Total Costs**

Cost Categories	TIF Eligible Cost	Budgeted TIF Cost	Amount Requested for Reimbursement This Draw	Prior Amount Requested for Reimbursement	Amount Remaining to be Spent (per line item)
Eligible					
Costs					
Non Eligible Costs					

#### **EXHIBIT 2**

#### CERTIFICATION OF COSTS ELIGIBLE FOR PAYMENT

Date:	
City Project:	
Payment Request No.:	
Amount of Eligible Improvements Approved for Reimbursement to City:	<u> </u>
By signing below, the City and DURA hereby as Eligible to be reimbursed by DURA to the Confor Globeville Improvements.	
Dated:	
CITY AND COUNTY OF DENVER	DENVER URBAN RENEWAL AUTHORITY
By: Name:	By:Name:
Title:	Title:

# DENVER URBAN RENEWAL AUTHORITY CONSTRUCTION EMPLOYMENT OPPORTUNITIES POLICY December 2016

#### **Policy Statement**

The Denver Urban Renewal Authority (the "Authority") believes that promoting employment and advancement within the construction trades is consistent with the strategic goals of the Authority. As such, the funding of construction employment opportunities ("CEO") is required of all projects funded in whole or in part by tax increment financing. The funding amount is the greater of one percent of a project's maximum reimbursable project cost, as defined in an approved redevelopment agreement, or one percent of the gross bond proceeds issued by the Authority in connection with the project. Funding for CEO will be made by the developer of a project, proceeds from an Authority-issued bond, or a combination thereof. This CEO Policy supersedes the Enhanced Training Opportunities Policy that was previously adopted by the Authority and shall govern the use of funds generated under the Enhanced Training Opportunities Policy.

CEO funds are intended to increase the availability of, access to, or quality of construction training opportunities in Denver. CEO funds are not intended to fund training that employers are required to provide. The required CEO funding is an eligible tax increment expenditure. Deployment of the CEO funds will be directed by the Authority to training providers through a competitive process.

#### **Goals & Outcomes**

The goal of the Authority's CEO Policy is to improve access to training within the construction trades and increase individuals' opportunity for advancement within Denver's construction industry.

The CEO Policy is intended to primarily benefit the Denver construction industry. However, recognizing that construction firms and workers are not restricted to the Denver geographic area, individuals and construction firms benefitting from CEO programs may operate outside of the City and County of Denver. Where possible, CEO funds will serve to enhance outcomes under the Authority's Small Business Enterprise ("SBE") and First Source Hiring Program Policies.

The goals and outcomes of the CEO Policy have been focused into three categories: (1) building individuals new to construction, (2) building individuals employed in construction, and (3) building construction-related businesses. Goals for building individuals new to construction focus on recruiting and employing construction workers entering the industry. Building individuals employed in construction focuses on building the skills and knowledge of employees working in construction to increase earning potential and/or mobility within the construction industry. Building construction-related businesses goals focus on growing smaller firms in size and/or skill set through business and technical training.

Desired program outcomes may include, but are not limited to:

#### **Building Individuals New to Construction**

- Train unemployed or underemployed individuals in the construction trades.
- Identify and understand career paths for employees within the construction industry, allowing for greater worker retention.
- Improve access to and recruitment of workers, including underrepresented populations interested in entering the construction industry.

#### **Building Individuals Employed in Construction**

- Improve access to training for existing construction workers.
- Continue to identify career opportunities for individual success in desired career paths.
- Improve the skills and knowledge of existing workers within the construction industry with a focus on training that enhances a worker's earning potential and mobility

#### **Building Construction-Related Businesses**

- Improve the ability for small businesses to participate in a competitive bidding process with governmental or quasi-governmental entities.
- Improve the ability for small businesses to compete for projects that require specialized skills.
- Improve the professional capacity of Denver-based small or emerging business enterprises as defined in the Authority's Guidelines for Utilization of Small Business Enterprises in Urban Redevelopment Projects (the "SBE Policy").

#### **CEO Funds Deployment Process**

The Authority intends to issue periodic notices of funding availability ("NOFA") to attract proposals to address policy goals and outcomes. Stakeholder meetings may be held in advance of any NOFA to help direct the Authority's funding where it will be most impactful. Additionally, at the Authority's discretion, the Authority may develop internal programs to meet construction industry needs.

#### **Funding Award Guidelines**

Funding for training programs may be awarded to providers with programs that have the greatest impact on the Denver construction industry and meet some or all of the following outcomes:

- 1. Attracts and trains people new to the Denver construction industry.
- 2. Provides training opportunities to improve the skills and career path of existing construction workers for the benefit of the Denver construction industry.
- 3. Assists small construction businesses working in Denver to grow in size and/or skill set.
- 4. Has meaningful and measurable outcomes for both short and long term impacts.
- 5. Provides detailed, timely, and comprehensive reporting for the Authority to report progress to the Board of Commissioners.
- 6. Proposes multi-year funding awards contingent on defined deliverables or performance based funding triggers.
- 7. Further leverages CEO funding from federal, state, local or other funding sources.
- 8. Serves to enhance outcomes under the Authority's SBE and First Source Hiring Program Policies.
- 9. Increases construction industry capacity.
- 10. Partners with other agencies to combine services and resources.
- 11. Leverages other programs to receive special pricing for goods or services to be provided in connection with funded program.
- 12. Effectively and efficiently utilizes program funding to serve the greatest number of construction-industry workers, while minimizing the administrative costs of the program.



#### DURA FIRST SOURCE HIRING AND OUTREACH PROGRAM FOR LOW INCOME DENVER RESIDENTS FOR URBAN RENEWAL PROJECTS

#### BACKGROUND

- I. <u>Purpose of the First Source Program</u> In connection with DURA's primary goal of undertaking urban renewal projects to revitalize the City and foster sound growth and development, DURA has developed a program, in cooperation with the appropriate agencies of the City and County of Denver or other governmental agencies chosen by DURA, that is intended to provide preferential opportunities for employment and training of low-income Denver residents and require developers with Redevelopment Agreements approved by DURA to participate in the First Source program.
  - II. <u>Development and Implementation of the First Source Program; Division of Responsibility.</u>
- (a) DURA will require developers to participate in the First Source Program as a condition to receiving tax increment financing or similar assistance from DURA for urban renewal projects.
- (b) Developers will require their tenants to participate by including a requirement in their tenant's leases or other documents. The term of the developer commitment will be the lesser of the (10) years or the term of repayment of DURA's financial assistance for the project commencing upon execution of the Redevelopment Agreement. This obligation will be set forth in the Redevelopment Agreement between DURA and the developer. Developers are encouraged to participate in the program beyond the 10 year repayment term. If the developer chooses to participate beyond the 10 year term, DURA and the First Source Program will continue to provide hiring services.
- (c) DURA's Administrative Services Director will be responsible for coordination of First Source Program activities with the developer and the First Source Program Coordinator. DURA may choose partner agencies, such as Denver Housing Authority (DHA), to act as the First Source Program Coordinator to engage in activities which include job seeker outreach, employment coordination and other services such as training which compliment the First Source Program. The Developer's Job Placement Coordinator, a staff member of the developer, will be responsible for implementing the First Source Program and reporting on the Developer's efforts.
- (d) The Developer will agree to include in any land sales contracts requirements that purchasers of the property will need to include a provision requiring participation in the First Source Program by any future commercial owners, tenants and managers that occupy the purchased property. The landowner must utilize the First Source Program on a continuous basis for so long as the First Source Program applies.

1

i. The developer must provide evidence of the requirement at DURA's request.

The specific steps of the First Source Program are discussed below.

# FIRST SOURCE PROGRAM FOR LOW INCOME DENVER RESIDENTS

#### A. Pre-Hiring Training Outreach

- 1. The First Source Program applies to both the construction period and post construction period long-term jobs.
  - i. For the construction period jobs, the Developer's Job Placement Coordinator and the First Source Program Coordinator (will meet as early as feasible, but prior to the pre-bidding process for construction contracts, to determine employee skill needs and number of employees needed by the Developer and its construction contractors for the project.
  - ii. For the post construction long-term jobs, the Developer's Job Placement Coordinator and the First Source Program Coordinator will meet, in concert with employers in the project, as early as possible but no later than the middle of the construction period, to determine employee skill needs and number of employees needed by the employers in the Project.
  - iii. Upon execution of newly signed leases, the Developer's Job Placement Coordinator will be responsible for reporting regularly to the First Source Program Coordinator of tenant changes and will educate new tenants on the First Source Program participation requirements.
- 2. The First Source Program Coordinator shall contact eligible Community Based Organizations (CBOs) to notify them of job opportunities. Eligible CBOs are understood to be organizations interested in participating in the First Source Program and organizations with the capacity to perform employment outreach notification, as determined by the First Source Program Coordinator. The First Source Program Coordinator may cosponsor with CBOs workshop(s) to explain the types of development projects, the list of employers, and the anticipated job position requirements. At future meeting(s), information will be supplied about the nature of employment (full or part-time), the employee benefits offered, the employee's promotion policy, the possibility of advancement, the employee's expected hours, and other employer policies.
- 3. The Developer's Job Placement Coordinator and First Source Program Coordinator work together to determine general training needs for specific project employers. Interested job applicants are directed to the First Source Program Coordinator or other appropriate existing community training programs relevant to employment training for the project. The First Source Program Coordinator, in consultation with the Developer's Job Placement Coordinator, will determine the need for additional prehiring training, such as job application preparation, interview preparation,

general work or construction readiness, and arrange referrals for interested applicants. Depending upon the employment needs determined the by the Developer's Job Placement Coordinator, the First Source Program Coordinator is available to provide job fairs at no cost to the project employer or Developer.

#### B. Interview Outreach and Preferential Hiring Period

- Developer's Job Placement Coordinator provides employer job listings to
  First Source Program Coordinator within a time frame which allows for an
  interview at least five (5) calendar days in advance of interviewing for an
  applicable position for low-income Denver residents. The First Source
  Program Coordinator will notify CBO's, by a method mutually agreeable
  to the CBO's and the First Source Program Coordinator, such as by email,
  facsimile or community meeting, of job listings and the proposed
  interview schedule.
- 2. Within the original five days, as referenced above, applications are provided by the First Source Program Coordinator to the employers or the Developer for interview when the employer is ready to hire.
- 3. The employer interviews only people referred by the First Source Program Coordinator who meet the employment qualifications as proposed by the employer for positions covered by the First Source Program first, for a period of five (5) calendar days preceding the employer's opening general interview date. The First Source Program Coordinator consults with the Developer and employer(s) to determine which staff positions or staffing situations, by their nature to the daily operation of the employer's business, will be considered exempt from inclusion in the First Source Program.
- 4. Employers may exempt management employees, licensed professionals, and those hired on a temporary or emergency basis. The First Source Program will consider management hires filled by an employer's current employee, on a transfer basis or as a promotion in manager development process, as positions which may be excluded from the First Source Program, at the sole discretion of the Employer.
- 5. At the expiration of the five (5) day period the employer will be free to follow its standard recruitment and selection procedures to fill vacant positions, so long as the same full and fair consideration is given to applicants referred by the First Source Program Coordinator. As employment vacancies continue to occur, the employer will continue to contact the First Source Program Coordinator as a first step in filling the vacancy. The First Source Program Coordinator will allow the employer some flexibility in the five-day preference period when the number of vacancies is small, after start-up, so long as the same full and fair consideration is given to applicant(s) referred by the First Source Program

Coordinator first. The employer retains, at all time, full choice of whom to hire and, except as otherwise applicable, such employees will be employed at the will of the employers.

6. To the extent that the Developer determines in good faith, that the First Source Program creates an unworkable burden upon the employers hiring process, DURA will work with the Developer's Job Placement Coordinator to help them meet the objectives of the First Source Program.

#### C. Reporting and Monitoring

The First Source Program Coordinator will develop monthly reports relating to the First Source Program. The Developer's Job Placement Coordinator and the Developer will cooperate with the First Source Program Coordinator to accumulate performance data. These reports are intended to allow the First Source Program Coordinator to monitor and evaluate First Source Program performance, as well as Developer and tenant performance. The Developer's First Source Program's performance will be measured, after the first year, by the percentage of Denver residents employed, and the percentage of First Source Program job placements made to the respective project.

The Developer's Job Placement Coordinator and the Developer will be responsible for maintaining data and developing a tracking mechanism in order to respond to requests for reporting made by DURA. DURA's staff and board of commissioners will periodically evaluate the performance of the First Source Program and recommend appropriate future modifications. DURA will also solicit suggestions from the Developer and employers for additional input into the review and evaluation process.

#### D. Non Compliance

Non Compliance with the terms of the First Source Program policy shall be enforced through provisions of the Redevelopment Agreement.

4

#### Exhibit 5

#### **City Project Information Packet**

Per section 3.3(a) of the Project Funding Agreement for Globeville Improvements, the City will submit to DURA the information required in the City Project Information Packet and any other information DURA deems to be necessary to review and approve the proposed Project.

Information included within the City Project Information Packet shall include at a minimum:

- Detailed description of Project
- Project Development Team:
  - o The responsibilities, names, addresses, telephone and fax numbers of the Project lead and key team members
  - o The member(s) of the team who will be making decisions and with whom the Authority will negotiate. It is desirable to have a single contact point and this person should be identified.
  - o Identification of consultants and/or other parties who will be involved in the Project
  - o Description of the role the City will play and the County's role if any.
- Detailed budget broken out between hard and soft costs and eligible and non-eligible costs. This information will be used to complete Schedule A which will be an exhibit to the Expenditure Certification.
- Proposed schedule, including critical dates, construction timeline, and anticipation of drawdown of funds.
- Is the Project a continuation of a previously funded Project or implementation of a previously funded study?
- If the Project is one phase of a larger Project a detailed description of how this phase fits into the larger Project both in terms of function and budget.
- Renderings or other illustrated documents showing the proposed Project at completion.

#### Exhibit 6

#### **City Project Original Scope**

#### 54th Avenue Improvements:

General Description: Design and reconstruction of 54<sup>th</sup> Avenue between Washington and Franklin, including intersection improvements at 54<sup>th</sup> and Washington

Original Scope: Roadway reconstruction and intersection safety, capacity and operational improvements, including drainage improvements, curb, gutter, and sidewalk. In addition, due to the close proximity of the improvements, a traffic study will be performed for the 55<sup>th</sup> Avenue intersection.

#### **Wayfinding:**

General Description: Wayfinding signage to promote industrial, commercial and retail uses and historic interpretive signage, all along Washington Street corridor including within the urban redevelopment plan area.

Original Scope: Design and installation of wayfinding and placemaking signage to denote important landmarks and historical places in both Adams County and Denver, and highlight connections to the South Platte River Trail, the N Line Transit Station and other nearby amenities such as Heron Pond/Heller/Carpio-Sanguinette Park.

#### 51st Avenue Multi-modal Improvements

General Description: Multimodal connection from 51<sup>st</sup> Avenue bridge over the South Platte the Washington and 51<sup>st</sup> Avenue intersection.

Original Scope: Construction of a new mobility improvements, which may include a wide multiuse path, sidewalks and/or bike lanes, from the National Western Center bridge landings to Washington Street along 51<sup>st</sup> Avenue.

#### 51st Avenue & Washington Intersection Right of Way

General Description: Acquisition of necessary right-of-way to realign the intersection of Washington and 51<sup>st</sup> Avenue.

Original Scope: The intersection at 51<sup>st</sup> Avenue and Washington will be realigned and a new traffic signal will be installed to meet new standards to enhance safety and operations. This project will include the acquisition of right-of-way to achieve the scope of the project.



#### PUBLIC HEARING AGENDA ITEM

DATE OF PUBLIC HEARING: August 2, 2022		
SUBJECT: 2022 Gravel Chip Seal		
FROM:	Alisha Reis, Interim County Manager Byron Fanning, Interim Deputy County Manager Nancy Duncan, Budget & Finance Director Jennifer Tierney Hammer, Procurement & Contracts Manager	
AGENCY/DEPARTMENT: Public Works Department		
HEARD AT STUDY SESSION ON: N/A		
AUTHORIZATION TO MOVE FORWARD:  YES NO		
<b>RECOMMENDED ACTION:</b> That the Board of County Commissioners approves Amendment One to the Agreement with A-1 Chipseal Co. for gravel chip seal.		

#### **BACKGROUND:**

In 2021, the Operations team began a chip seal pilot program testing chip seal surface change on selected gravel roads with varying traffic patterns, volume and existing conditions. This pilot program was intended to test the viability of changing the surface treatment of selected gravel roads to reduce the frequency of maintenance that is required to maintain the current condition. In 2021, Operations completed surface changes on three roads. These changes showed different levels of success and some areas of opportunity for improvement.

In 2022, the Operations team would like to continue this pilot program focusing on not only different surface treatment options but also expanding the selected roads to include rural residential roads that primarily service local light duty traffic. Operations is proposing the change of 15.52 lane miles of gravel surface.

A formal invitation for bid (IFB) for gravel chip seal was solicited utilizing BidNet Direct on March 31, 2021. A-1 Chipseal Co. was awarded an Agreement to provide gravel chip seal. This will be the first (1) of 3 renewal options. A-1 Chipseal Co. has proposed a 10 percent increase from 2021, due to the increased cost of raw materials and services. Public Works Operations department feels that the increases are in line with other price increases industry wide.

The Agreement breaks down as follows:

#5600946 1/22/2020 Page 1 of 2

Original Contract Amount	Approved 9/14/2021	\$ 237,300.00
Amendment One		\$ 1,277,481.25
New Total Contract Value		\$ 1,514,781.25

It is recommended that Amendment One to the Agreement with A-1 Chipseal Co. be approved in the amount of \$1,277,481.25, for a total not to exceed agreement amount of \$1,514,781.25.

#### **AGENCIES, DEPARTMENTS OR OTHER OFFICES INVOLVED:**

Public Works Department			
ATTACHED DOCUMENTS:			
Resolution			
FISCAL IMPACT:			
Please check if there is no fiscal impact . If there is fiscal impact, please fully complete the section below.			
<b>Fund:</b> 13			
Cost Center: 3031			
	Object Account	Subledger	Amount
Current Budgeted Revenue:			
Additional Revenue not included in Current Budget:			
<b>Total Revenues:</b>			
	•		
	Object Account	Subledger	Amount
Current Budgeted Operating Expenditure:	7822		\$1,277,481.25
Add'l Operating Expenditure not included in Current Budget:			
Current Budgeted Capital Expenditure:			
Add'l Capital Expenditure not included in Current Budget:			
Total Expenditures:			\$1,277,481.25
New FTEs requested: ☐ YES ☐ NO			
Future Amendment Needed: ☐ YES ☐ NO			

### **Additional Note:**

#5600946 1/22/2020 Page 2 of 2

# BOARD OF COUNTY COMMISSIONERS FOR ADAMS COUNTY, STATE OF COLORADO

RESOLUTION APPROVING AMENDMENT ONE TO THE AGREEMENT BETWEEN ADAMS COUNTY AND A-1 CHIPSEAL CO., IN THE AMOUNT OF \$1,277,481.25, FOR 2022 GRAVEL CHIP SEAL

WHEREAS, A-1 Chipseal Co. was awarded an Agreement on September 14, 2021, to provide gravel chip seal; and,

WHEREAS, A-1 Chipseal Co. agrees to extend the current Agreement and provide 2022 gravel chip seal, in the amount of \$1,277,481.25, for a new total not to exceed Agreement amount of \$1,514,781.25.

NOW, THEREFORE, BE IT RESOLVED, by the Board of County Commissioners, County of Adams, State of Colorado, that Amendment One to the Agreement between Adams County and A-1 Chipseal Co., in the amount of \$1,277,481.25, to provide 2022 gravel chip seal; is hereby approved.

BE IT FURTHER RESOLVED, that the Chair is hereby authorized to sign Amendment One to the Agreement with A-1 Chipseal Co. on behalf of Adams County, after negotiation and approval as to form is completed by the County Attorney's Office.

Community & Economic Development Department www.adcogov.org



4430 South Adams County Parkway 1st Floor, Suite W2000B Brighton, CO 80601-8218

PHONE 720.523.6880 FAX 720.523.6967 EMAIL: epermitcenter@adcogov.org.

To: Adams County Board of County Commissioners

From: Lia Campbell, Planner I

Subject: RCU2022-00015 (Gutierrez Rezone)

Date: July 22, 2022

An application for rezoning for 2121 Highway 7 (RCU2022-00015) is scheduled for public hearing before the Board of County Commissioners on August 2nd, 2022. Staff has requested a continuance of the Board of County Commissioners hearing to the August 9th, 2022 agenda. Planning Commission heard this case at the July 14th, 2022 hearing.

# Gutierrez Rezone RCU2022-00015

2121 Highway 7

Community & Economic Development Department

August 2, 2022

Board of County Commissioners Public Hearing Presented by: Lia Campbell, Planner I



# Request

# Rezoning:

- Current Zoning: Agricultural-3 (A-3)
- Proposed Zoning: Agricultural-1 (A-1)



# Staff Recommendation

RCU2022-00015: Gutierrez Rezone

## Staff Recommendation:

Staff recommends CONTINUANCE of this request (RCU2022-00015)
 to the August 9<sup>th</sup>, 2022 BoCC Hearing at 9:30 a.m.





# COMMUNITY AND ECONOMIC DEVELOPMENT DEPARTMENT

CASE NO.: PLT2021-00012
CASE NAME: Lefor Major Subdivision Preliminary Plat

#### TABLE OF CONTENTS

#### **EXHIBIT 1 – BoCC Staff Report**

#### **EXHIBIT 2- Maps**

- 2.1 Aerial Map
- 2.2 Zoning Map
- 2.3 Future Land Use Map
- 2.4 Simple Map

#### **EXHIBIT 3- Applicant Information**

- 3.1 Applicant Written Explanation
- 3.2 Applicant Preliminary Plat

#### **EXHIBIT 4- Referral Comments**

- 4.1 Referral Comments (Adams County Development Review Team)
- 4.2 Referral Comments (ADCO Treasurer)
- 4.3 Referral Comments (Colorado Geological Survey)
- 4.4 Referral Comments (CDNR-Division of Water Resources)
- 4.5 Referral Comments (Tri-County Health)
- 4.6 Referral Comments (Xcel Energy)

#### **EXHIBIT 5- Public Comments**

N/A

#### **EXHIBIT 6- Associated Case Materials**

- 6.1 Request for Comments
- 6.2 Public Hearing Notice
- 6.3 Newspaper Publication
- 6.4 Referral Agency Labels
- 6.5 Property Owner Labels
- 6.6 Certificate of Posting



#### COMMUNITY AND ECONOMIC DEVELOPMENT DEPARTMENT STAFF REPORT

## **Board of County Commissioners**

August 2, 2022

CASE No.: PLT2021-00012	CASE NAME: Lefor Major Subdivision Preliminary Plat	
Owners' Names:	Denise and Christopher Lefor	
Applicant's Name:	Ben Binkley	
Applicant's Address:	206 Quari Street Arvada, Colorado 80011	
Parcel Number:	0156500000086	
Nature of Requests:	Major Subdivision Preliminary Plat to create three lots on approximately 65 acres.	
Current Zone Districts:	Agriculture-2 (A-2)	
Future Land Use:	Estate Residential	
Total Site Area:	Approximately 65.6 acres	
Hearing Date(s):	PC: July 14, 2022 / 6:00 pm	
	BoCC: August 2, 2022 / 9:30 am	
Report Date:	July 24, 2022	
Case Manager:	Layla Bajelan, Senior Long-Range Planner	
PC Recommendation: APPROVAL with 9 findings-of-fact and 4 notes		

#### **SUMMARY OF PAST APPLICATIONS**

In February of 2021, the Board of County Commissioners approved a rezone to change the zoning on the property from Agriculture-3 (A-3) to Agriculture-2 (A-2) and a Comprehensive Plan amendment to change the future land use from Agriculture to Estate Residential. The approval of these applications allows for the subdivision of the property in the future.

#### **SUMMARY OF APPLICATIONS**

#### **Background:**

The applicant, Ben Binkley, on behalf of the Lefor family, is requesting a Major Subdivision Preliminary Plat to create 3 lots from the existing 65.6 acre parcel.

The preliminary plat request consists of one parcel totaling 65.6 acres. The proposed preliminary plat would reconfigure the site into 3 lots that are intended to be used for the Lefors and their two children. The lots will allow for one single-family home to be constructed on each lot, and the preliminary plat proposes that the lots be accessed by E. 128<sup>th</sup> Avenue to the south. Upon approval of the preliminary plat, the applicant will be expected to submit an application for the final plat and associated subdivision improvements agreement, if deemed required.

#### **Zone District Regulations:**

The current zone district for this parcel is A-2. Per Section 3-09-01 of the County's Development Standards and Regulations, the purpose of the A-2 zone district is to provide a district for rural subdivisions of at least ten (10) acres in size, where adequate provisions are made for internal and external roads and access, water and sewer facilities, fire protection and other emergency services, and other public services and utilities.

#### **Major Subdivision (Preliminary Plat):**

Per Section 2-02-17 of the County's Development Standards and Regulations, the applicant is requesting a Major Subdivision (Preliminary Plat) for the proposed residential development. Currently, the site consists of a single parcel. The applicant's proposal will create 3 total lots.

The dimensional requirements for the A-2 zone district include a minimum of a 10-acre lot size and a minimum lot width of 425 feet. Lot one is proposed to be roughly 35 acres in size with 1,165 feet in lot width. Lots two and three are proposed to be roughly 13.5 acres in size with 450 feet in lot width. All lots are conforming to the minimum dimensional standards of the underlying zone district.

The Preliminary Subdivision Plat conforms to the Development Standards and Regulations and the goals of the Comprehensive Plan. The proposed subdivision has adequate water and sewer services that will be provided by well and septic.

#### **Subdivision Design and Improvements**

The proposed preliminary plat has been reviewed by County staff for consistency with the County's Subdivision Design Standards (Section 5-03). The proposed plat has been designed to be appropriate for development, and the lot configuration is suitable for access and emergency services. The proposed subdivision has been determined by the Colorado Division of Water Resources to have adequate water supply. All documentation has been provided to ensure conformance with the County's water supply requirements.

Per Section 5-02-05 of the County's Development Standards and Regulations, a subdivision improvements agreement (SIA) will be required with a final plat. The SIA allows for construction of infrastructure, such as streets, curbs, gutters, sidewalks, and storm sewers to be constructed on the property, if required. In addition, for residential subdivisions, public land dedication is required to support schools, neighborhood parks, and regional parks. Section 5-05-05-04 of the County's Development Standards and Regulations allows for cash-in-lieu of land dedication. These cash-in-lieu fees will be expected to be paid prior to scheduling the final plat application for public hearings.

#### **Future Land Use Designation:**

The Adams County Comprehensive Plan designates this area as Estate Residential. Per Chapter 5 of the Adams County Comprehensive Plan, the purpose of the Estate Residential future land use designation is to provide limited opportunities for ex-urban or rural lifestyles in the County. Estate Residential areas are designated for single-family housing at lower densities, typically no greater than 1 unit per acre, and compatible uses such as schools and parks.

The proposed preliminary plat is compatible with the future land use designation as the applicant is intending to develop the lots with a single-family home.

#### **Site Characteristics:**

The subject property has street frontage along both E. 128<sup>th</sup> Avenue and Imboden Road. Currently, the parcel is undeveloped with some oil and gas equipment located on the northern edge of the parcel.

#### **Surrounding Zoning Designations and Existing Use Activity:**

Northwest	North	Northeast
A-1	A-1	A-3
Undeveloped	Undeveloped	Undeveloped
West	Subject Property	East
A-3	A-2	A-3
Undeveloped	Undeveloped	Single-family dwelling
Southwest A-3 Single-Family Dwelling	South A-3 Undeveloped	Southeast A-3 Undeveloped

#### **Compatibility with the Surrounding Area:**

The surrounding properties are primarily zoned A-3 or PUD (Preliminary), with A-1 properties being located directly to the north. The properties are either undeveloped or developed with single-family dwellings and associated accessory structures. As shown on the aerial map, the parcel is within very close proximity to several higher density residential Planned Unit Development areas to the north and northwest. Several of the A-3 zoned properties in this area are considered legal nonconforming as they are not 35 acres in size.

This application is compatible with the overall area and is not detrimental to public health and safety. Approval of this request will be consistent with the character of development activities in the area.

#### **Staff Recommendation:**

Based upon the application, the criteria for approval, and a recent site visit, staff recommends approval of the request preliminary plat with 9 findings-of-fact and 4 notes:

#### **Recommended Findings-of-Fact**

- 1. The preliminary plat is consistent with the Adams County Comprehensive Plan and any available area plan.
- 2. The preliminary plat is consistent with the purposes of these standards and regulations.
- 3. The preliminary plat is in conformance with the subdivision design standards and any approved sketch plan.

- 4. The applicant has provided evidence that a sufficient water supply has been acquired in terms of quantity, quality, and dependability for the type of subdivision proposed, as determined in accordance with the standards set forth in the water supply standards.
- 5. The applicant has provided evidence that a public sewage disposal system has been established and, if other methods of sewage disposal are proposed, adequate evidence indicating that such system complies with state and local laws and regulations.
- 6. The applicant has provided evidence to show all areas of the proposed subdivision, which may involve soil or topographical conditions presenting hazards or requiring special precautions, have been identified by the applicant and the proposed uses of these areas are compatible with such conditions.
- 7. The applicant has provided evidence that adequate drainage improvements comply with these standards and regulations.
- 8. The overall density of development within the proposed subdivision conforms to the zone district density allowances.
- 9. The proposed subdivision is compatible with the surrounding area, harmonious with the character of the neighborhood, not detrimental to the immediate area, not detrimental to the future development of the area, and not detrimental to the health, safety, or welfare of the inhabitants of the area and the County. The proposed subdivision has established an adequate level of compatibility by:
  - a. Incorporating natural physical features into the development design and providing sufficient open spaces considering the type and intensity of use;
  - b. Incorporating site planning techniques to foster the implementation of the County's plans, and encourage a land use pattern to support a balanced transportation system, including auto, bike, and pedestrian traffic, public or mass transit, and the cost-effective delivery of other services consistent with adopted plans, policies and regulations of the County;
  - c. Incorporating physical design features in the subdivision to provide a transition between the project and adjacent land uses through the provision of an attractive entryway, edges along public streets, architectural design, and appropriate height and bulk restrictions on structures;
  - d. Incorporating identified environmentally sensitive areas, including but not limited to, wetlands and wildlife corridors, into the project design; and
  - e. Incorporating public facilities or infrastructure, or cash-in-lieu, reasonably related to the proposed subdivision so the proposed subdivision will not negatively impact the levels of service of the County services and facilities.

#### **Recommended Notes to the Applicant:**

- 1. The applicant shall comply with all building, zoning, fire, engineering, and health codes and regulations during the development of the subject site.
- 2. The preliminary plat approval shall expire on August 2, 2024, if a final plat application is not submitted to the Adams County Community and Economic Development Department.
- 3. A public land dedication fee for parks and schools shall be paid to Adams County prior to or with the final plat submittal. This fee shall be determined by the fee structure specified in Section 5-05 of the Adams County Development Standards and Regulations.

4. All utilities shall be located underground pursuant to the Adams County Development Standards and Regulations.

#### **PC UPDATE**

This case was heard at the Planning Commission (PC) on June 14, 2022, and the PC forwarded a recommendation of approval (5-0) with 9 findings-of-fact and 4 notes to the applicant. The PC had questions on the oil wells on the property and staff was able to respond confirming that the wells are plugged and abandoned. There were no members of the public to testify in support or opposition to this request.

#### **CITIZEN COMMENTS**

Notifications Sent	<b>Comments Received</b>
9	0

All property owners and occupants within 1,000 feet of the subject property were notified of the request. As of writing this report, staff has not received any public comment on this case.

#### REFERRAL AGENCY COMMENTS

Initially, the Division of Water Resources (DWR) had concern over the available water supply/ water rights on the property. The applicant has since applied for underground water rights and has a State-approved Water Augmentation Plan that demonstrates they have adequate water rights to meet the 300-year water supply requirement. The DWR has signed off on the applicant's water supply plan.

#### **Responding with Initial Concerns:**

CDNR-Division of Water Resources

#### **Responding without Concerns:**

Adams County Treasurer Colorado Geological Survey Tri-County Health Department Xcel Energy

#### Notified but not Responding / Considered a Favorable Response:

Adams 12 Five Star Schools
Adams County Assessor
Adams County Sheriff
Arvada Fire Department
Berkley Neighborhood Association
Berkeley Sanitation District
Century Link
CDNR-Division of Mining & Reclamation Safety
CDNR-Division of Parks & Wildlife
City of Arvada

City of Federal Heights

Comcast

Crestview Water & Sanitation District

Fisher Ditch Company

Goat Hill

Mapleton School District #1

Metro Wastewater Recovery

Mobile Gardens

North Lincoln Water & Sanitations District

North Washington Water & Sanitation District

Northridge Estates at Gold Run

Pecos Logistics Park Metro District

Perl Mack Neighborhood Group

Pomponio Terrace Metro District

Shaw Heights Water District

The TOD Group

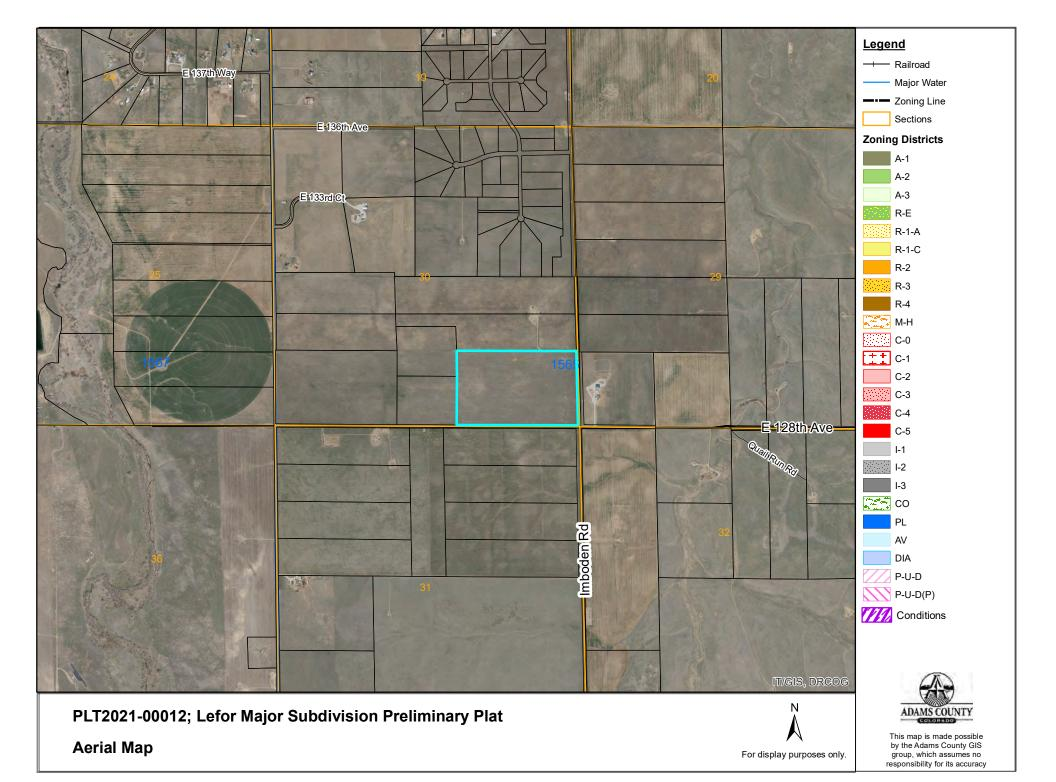
Union Pacific Railroad

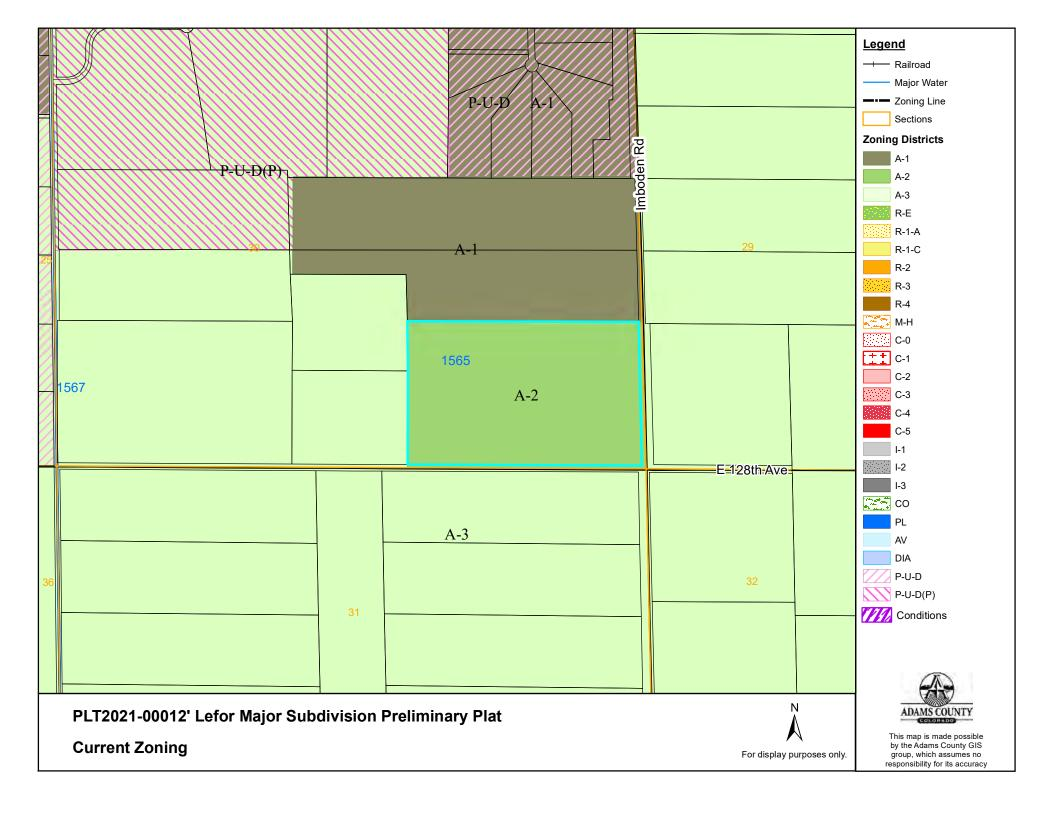
U.S. Environmental Protection Agency

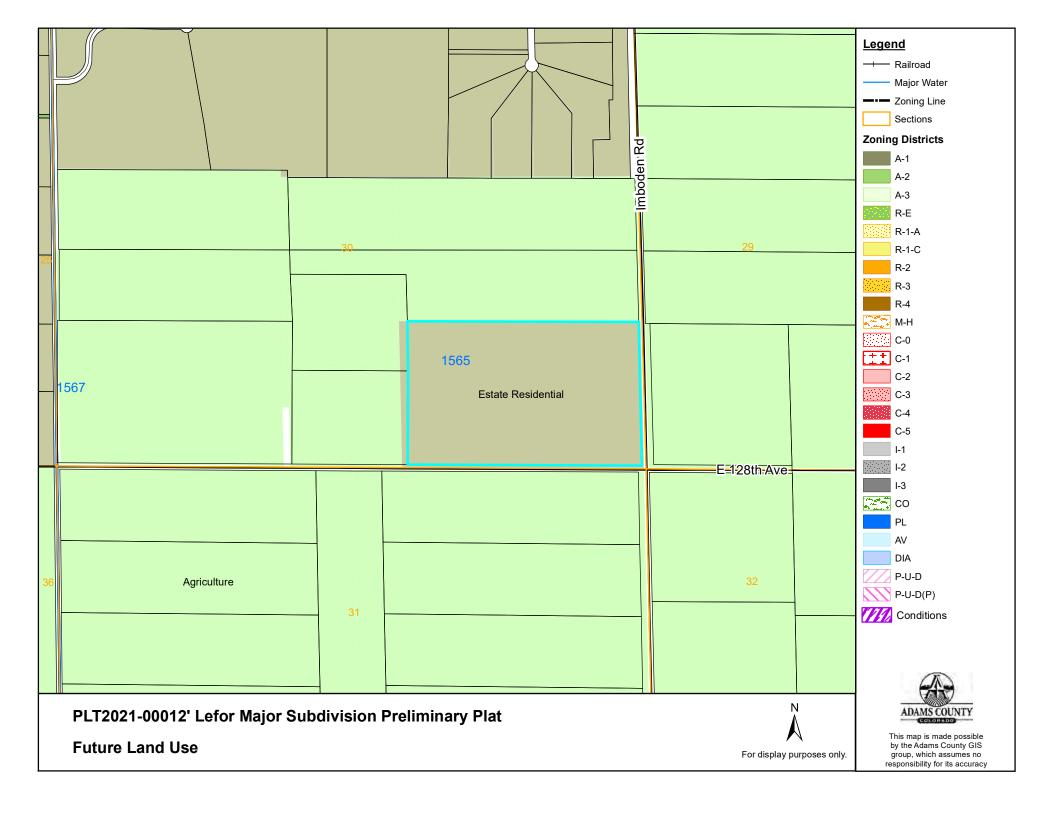
U.S. Post Office

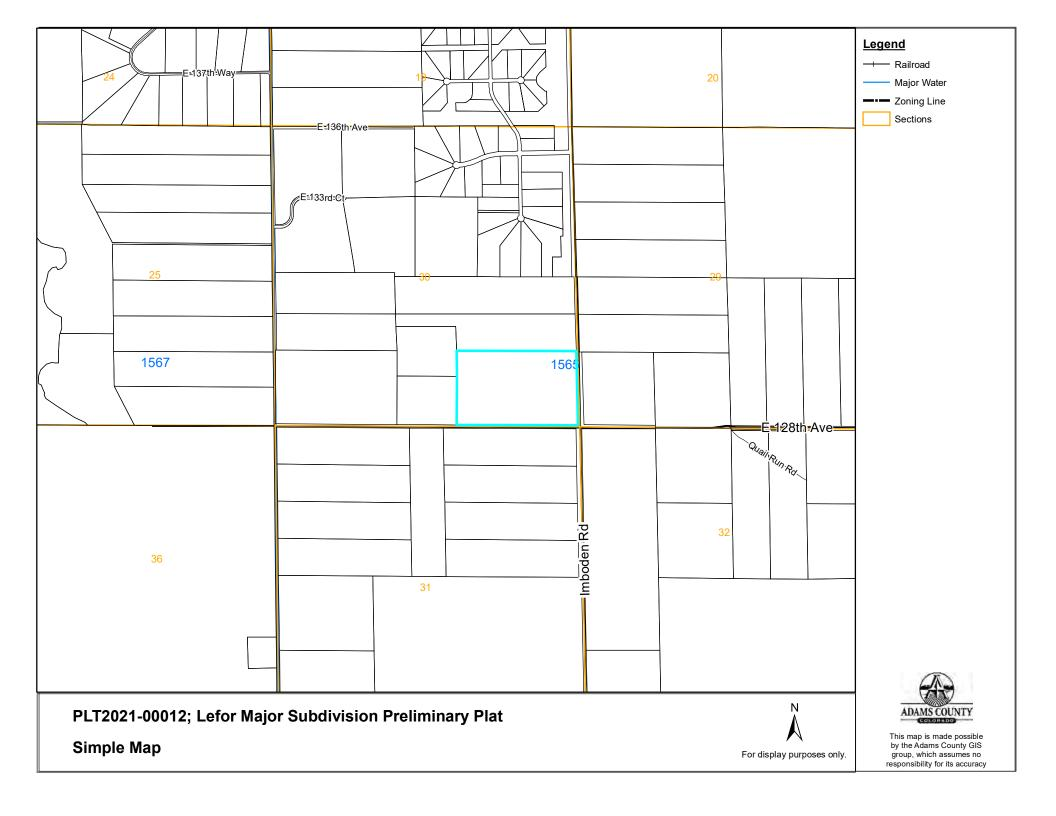
Welby Citizen Group

Westminster School District #50









Project Explanation (#3 Major Subdivision):

The goal is to subdivide a sixty-five acre parcel, owned by Christopher and Denise Lefor, into three separate parcels or lots. The three lots are to be for family members Amber, her mother and father (Christopher and Denise), and her brother Ben Lefor. Each member would ultimately like to have the opportunity to build a single family home to keep the family close. The family would like to subdivide the 65 acre parcel into one A3 lot at 35 acres for Dad/Mom, and the other two lots rezoned to A2 just 13.5 acres, all for residential single family home construction. Potentially totaling three homes.

Amber is has taken the lead on pursuing this subdivision for her family. Due to the rising cost of land and housing in Colorado, the opportunity her parents offered was one she can afford. She plans to build herself a ranch style home approximately 1800 square feet with attached two car garage. Her house will be on an approved septic system once approved for construction. The home will also have a well for water and propane to heat. The intent is to leave natural vegetation and keep her horses on the land.

Amber intends to start necessary testing for septic and well as soon as approval is met for subdividing the property. Engineering and final home plans will begin once approved for subdivision.

We have spoken with Tri-county for well and septic. Tri-County does no longer issues "will-serve" letters until property meets approval for home construction.

# LEFOR SUBDIVISION

# BEING A PART OF THE SOUTHEAST QUARTER OF SECTION 30, TOWNSHIP 1 SOUTH, RANGE 64 WEST OF THE 6TH PRINCIPAL MERIDIAN, COUNTY OF ADAMS, STATE OF COLORADO SHEET 1 OF 2

#### DEDICATION AND OWNERSHIP STATEMENT:

OWNER:

KNOW ALL PEOPLE BY THESE PRESENTS THAT THE UNDERSIGNED WARRANT IT IS THE OWNER OF A PARCEL OF LAND AS DESCRIBED IN VESTING DEED AS RECORDED AT RECEPTION NO.2017000075854, BEING SITUATED IN THAT PART OF THE SE 1/4 OF SECTION 30, T1S, R64W OF THE 6TH P.M., COUNTY OF ADAMS, STATE OF COLORADO, MORE PARTICULARLY DESCRIBED AS FOLLOWS:

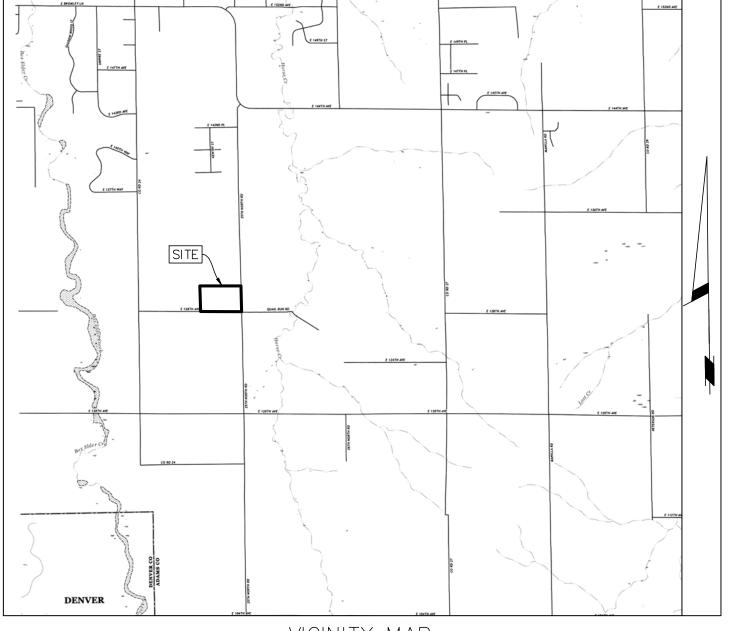
A PORTION OF LAND LOCATED IN THE SOUTH 1/2 OF SECTION 30, TOWNSHIP 1 SOUTH, RANGE 64 WEST OF THE 6TH P.M., COUNTY OF ADAMS, STATE OF COLORADO, MORE PARTICULARLY DESCRIBED AS FOLLOWS: COMMENCING AT THE EAST QUARTER CORNER OF SAID SECTION 30; THENCE RUNNING SOUTH ALONG THE EAST LINE OF SAID SECTION 30 A DISTANCE OF 1304.83 FEET TO THE TRUE POINT OF BEGINNING; THENCE RUNNING SOUTH ALONG SAID EAST LINE OF SAID SECTION 30, 1339.53 FEET TO THE SOUTHEAST CORNER OF SAID SECTION 30; THENCE RUNNING WEST ALONG THE SOUTH LINE OF SAID SECTION 30, 2136.51 FEET TO A POINT ON THE SOUTH LINE OF SAID SECTION 30; THENCE RUNNING NORTH AND PARALLEL TO THE EAST LINE OF SAID SECTION 30, 1340.70 FEET TO A POINT; THENCE RUNNING EAST AND PARALLEL TO THE DIVIDING LINE BETWEEN THE NORTH 1/2 AND THE SOUTH 1/2 OF SAID SECTION 30. A DISTANCE OF 2136.54 FEET TO A POINT OF BEGINNING. COUNTY OF ADAMS. STATE OF COLORADO.

HAVE LAID OUT, PLATTED, AND SUBDIVIDED THE SAME INTO LOTS AS SHOWN ON THIS PLAT UNDER THE NAME AND STYLE OF LEFOR SUBDIVISION, AND BY THESE PRESENTS DO HEREBY DEDICATE TO THE COUNTY OF ADAMS, STATE OF COLORADO, FOR THE PERPETUAL USE OF THE PUBLIC, THE STREETS AND EASEMENTS AS SHOWN HEREON AND NOT PREVIOUSLY DEDICATED TO THE PUBLIC.

ALL PUBLIC STREETS ARE HEREBY DEDICATED TO ADAMS COUNTY FOR PUBLIC USE.

THE UNDERSIGNED DOES HEREBY DEDICATE, GRANT AND CONVEY TO ADAMS COUNTY THOSE PUBLIC EASEMENTS (AND TRACTS) AS SHOWN ON THE PLAT; AND FURTHER RESTRICTS THE USE OF ALL PUBLIC EASEMENT TO ADAMS COUNTY AND/OR ITS ASSIGNS, PROVIDED HOWEVER, THAT THE SOLE RIGHT AND AUTHORITY TO RELEASE OR QUITCLAIM ALL OR ANY SUCH PUBLIC EASEMENTS SHALL REMAIN EXCLUSIVELY VESTED IN ADAMS COUNTY

SIGNATURE — CHRISTOPHER LEFOR
SIGNATURE — DENISE LEFOR
NOTORIAL: STATE OF COLORADO ) )SS
COUNTY OF)
THE FOREGOING INSTRUMENT WAS ACKNOWLEDGED BEFORE ME THIS DAY OF, 20, BY CHRISTOPHER LEFOR AND DENISE LEFOR AS JOINT TENAN WITH RIGHTS OF SURVIVORSHIP.
WITNESS MY HAND AND OFFICIAL SEAL:
NOTARY PUBLIC
MY COMMISSION EXPIRES :



VICINITY MAP SCALE 1"=5000'

### NOTES:

- 1. NOTICE: ACCORDING TO COLORADO LAW YOU MUST COMMENCE ANY LEGAL ACTION BASED UPON ANY DEFECT IN THIS SURVEY WITHIN THREE YEARS AFTER YOU FIRST DISCOVER SUCH DEFECT. IN NO EVENT MAY ANY ACTION BASED UPON ANY DEFECT IN THIS SURVEY BE COMMENCED MORE THAN TEN YEARS FROM THE DATE OF THE CERTIFICATION SHOWN HEREON.
- 2. ANY PERSON WHO KNOWINGLY REMOVES, ALTERS OR DEFACES ANY PUBLIC LAND SURVEY MONUMENT OR ACCESSORY COMMITS A CLASS TWO (2) MISDEMEANOR PURSUANT TO STATE STATUTE 18-4-508, C.R.S.
- 3. BASIS OF BEARINGS: BEARINGS ARE BASED ON GRID BEARINGS OF THE COLORADO STATE PLANE COORDINATE SYSTEM, CENTRAL ZONE, NORTH AMERICAN DATUM 1983. THE BEARING OF THE EAST LINE OF THE SOUTHEAST 1/4 OF SECTION 30, T1S, R64W OF THE 6TH P.M, BETWEEN MONUMENTS AS SHOWN HEREON IS S1°35'26"E WITH ALL BEARINGS CONTAINED HEREON RELATIVE THERETO.
- 4. ALL DISTANCES ARE GROUND MEASUREMENTS IN U.S. SURVEY FEET. DEFINED AS EXACTLY 1200/3937 METERS.
- 5. SIX-FOOT (6') WIDE UTILITY EASEMENTS ARE HEREBY DEDICATED ON PRIVATE PROPERTY ADJACENT TO THE FRONT LOT LINES OF EACH LOT IN THE SUBDIVISION. IN ADDITION, EIGHT-FOOT (8') WIDE DRY UTILITY EASEMENTS ARE HEREBY DEDICATED AROUND THE PERIMETER OF TRACTS, PARCELS AND/OR OPEN SPACE AREAS. THESE EASEMENTS ARE DEDICATED TO ADAMS COUNTY FOR THE BENEFIT OF THE APPLICABLE UTILITY PROVIDERS FOR THE INSTALLATION, MAINTENANCE, AND REPLACEMENT OF UTILITIES.
- 7. UTILITY EASEMENTS SHALL ALSO BE GRANTED WITHIN ANY ACCESS EASEMENTS AND PRIVATE STREETS IN THE SUBDIVISION. PERMANENT STRUCTURES, IMPROVEMENTS, OBJECTS, BUILDINGS, WELLS, WATER METERS AND OTHER OBJECTS THAT MAY INTERFERE WITH THE UTILITY FACILITIES OR USE THEREOF.

(INTERFERING OBJECTS) SHALL NOT BE PERMITTED WITHIN SAID UTILITY EASEMENTS AND THE UTILITY PROVIDERS, AS GRANTEES, MAY REMOVE ANY INTERFERING OBJECTS AT NO COST TO SUCH GRANTEES, INCLUDING, WITHOUT LIMITATION, VEGETATION.

8. THIS SURVEY WAS PREPARED WITHOUT A TITLE COMMITMENT. A TITLE SEARCH WAS NOT PERFORMED TO DETERMINE OWNERSHIP, EASEMENTS OR OTHER MATTERS OF PUBLIC RECORD. INFORMATION CONTAINED HEREON IS BASED ON THE DEED AT RECEPTION NO.2017000075845, RECORDED AT THE ADAMS COUNTY CLERK AND RECORDER.

#### SURVEYOR'S CERTIFICATE:

I HEREBY CERTIFY THAT I WAS IN RESPONSIBLE CHARGE OF THE SURVEY WORK USED IN THE PREPARATION OF THIS PLAT: THE POSITIONS OF THE PLATTED POINTS SHOWN HEREON HAVE AN ACCURACY OF NOT LESS THAN ONE (1) FOOT IN TEN THOUSAND (10,000) FEET PRIOR TO ADJUSTMENTS, AND ALL BOUNDARY MONUMENTS AND CONTROL CORNERS SHOWN HEREON WERE IN PLACE AS DESCRIBED ON 4/6/2022.

DAVID L. SWANSON PROFESSIONAL LS. NO.36070

### PLANNING COMMISSION APPROVAL:

APPROVED BY THE ADAMS COUNTY PLANNING COMMISSION THIS \_\_\_\_\_ DAY OF \_\_\_\_\_ A.D. 2022.

#### BOARD OF COUNTY COMMISSIONERS:

APPROVED BY THE ADAMS COUNTY BOARD OF COUNTY COMMISSIONERS THIS \_\_\_\_\_ DAY OF \_\_\_\_\_ A.D. 2022.

### COUNTY ATTORNEY APPROVAL:

APPROVED BY THE ADAMS COUNTY ATTORNEY THIS \_\_\_\_\_ DAY OF \_\_\_\_\_ A.D. 2022.

COUNTY ATTORNEY

### RECORDER'S CERTIFICATE:

INSTRUMENT NO.: \_\_\_\_\_

ACCEPTED FOR FILING IN THE OFFICE OF THE CLERK AND RECORDER OF ADAMS COUNTY, COLORADO, AT \_\_\_\_O' CLOCK \_\_\_\_ .M. THIS \_\_\_\_\_ DAY OF \_\_\_\_\_, 20\_\_\_ A.D.

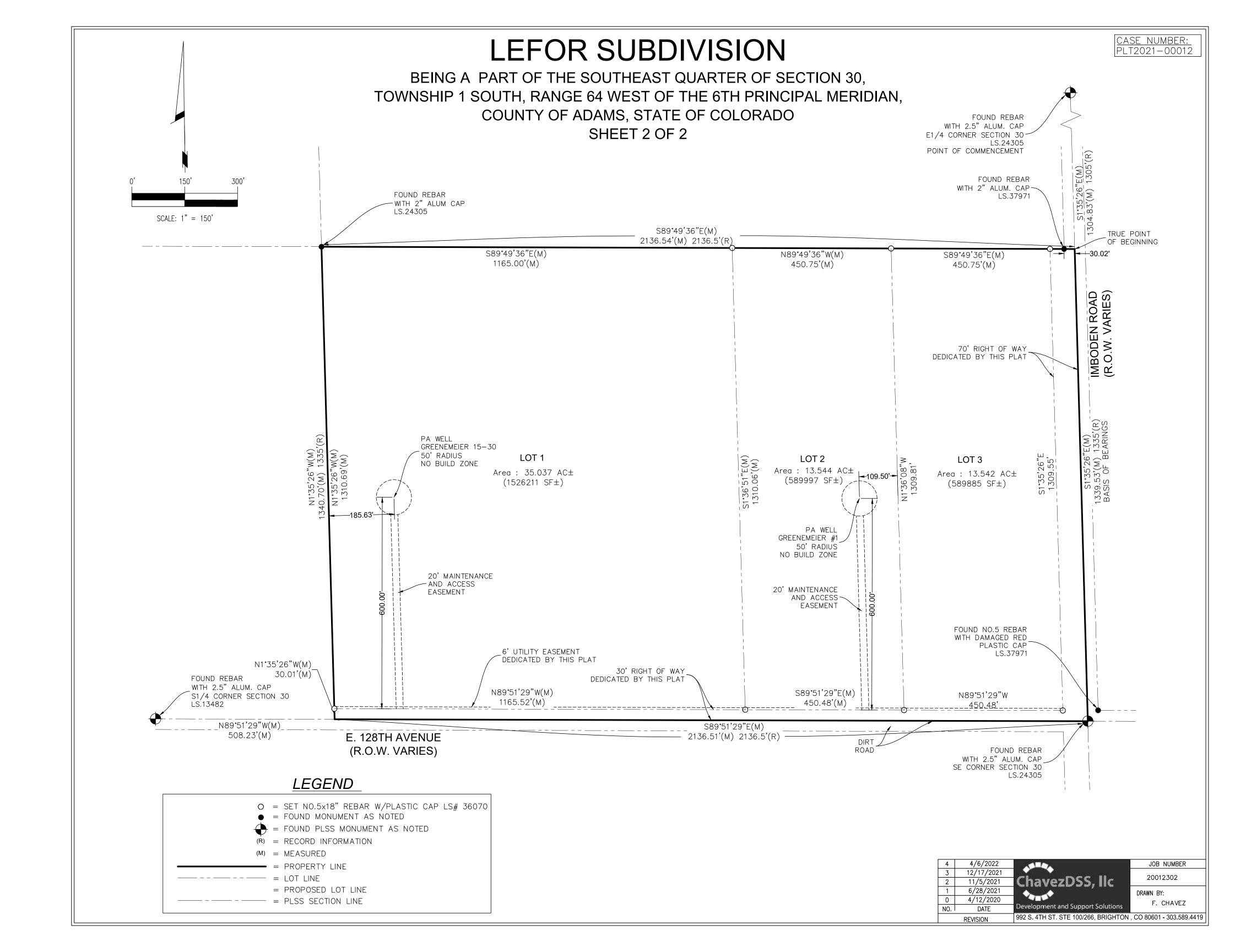
CLERK AND RECORDER DEPUTY

### NOTES (CONT.):

9. THE OWNER SHALL DISCLOSE TO PROSPECTIVE PURCHASERS OF LOTS WITHIN A RADIUS OF 200 FEET OF THE PLUGGED AND ABANDONED WELL OF (1) THE LOCATION OF THE PLUGGED AND ABANDONED WELL. (2) THE LOCATION OF THE MAINTENANCE AND WORKOVER SETBACK, AND (3) THE PURPOSE FOR THE WELL MAINTENANCE AND WORKOVER SETBACK.

10. THE SUBJECT PROPERTY IS LOCATED WITHIN FLOOD HAZARD AREAS HAVING ZONE DESIGNATION "X" BY THE FEDERAL EMERGENCY MANAGEMENT AGENCY (FEMA), AREAS DETERMINED TO BE OUTSIDE THE 0.2% ANNUAL CHANCE FLOODPLAIN, ON FLOOD INSURANCE RATE MAP (FIRM) PANEL 08001C0390J, EFFECTIVE NOVEMBER 28, 2018.

4	4/6/2022		JOB NUMBER
3	12/17/2021	Addition to the second	20012302
2	11/5/2021	ChavezDSS. IIc	20012302
1	6/28/2021		DRAWN BY:
0	4/12/2020		F. CHAVEZ
NO.	DATE	Development and Support Solutions	1. OHAVEZ
	PEVISION	992 S. 4TH ST. STE 100/266, BRIGHTON	, CO 80601 - 303.589.4419



#### Community & Economic Development Department Development Services Division

www.adcogov.org



4430 South Adams County Parkway 1st Floor, Suite W2000B Brighton, CO 80601-8218 PHONE 720.523.6800 FAX 720.523.6967

#### **Development Review Team Comments- 1st Review**

Date: June 24, 2021

Project Number: PLT2021-00012

Project Name: Lefor Major Subdivision Preliminary Plat

#### Note to Applicant:

The following review comments and information from the Development Review Team is based on the information you submitted for the Major Subdivision Preliminary Plat Application. The Development Review Team review comments may change if you provide different information during a land use submittal/ building permit. Please contact the case manager if you have any questions.

Also, please note where "Section" is referenced, it is referring to the appropriate section of the Adams County Development Standards and Regulations.

Your RCC meeting will be held on Tuesday, June 29th 2021 from 2:00 p.m. to 2:45 p.m.

Commenting Division: Development Services, Planning

Name of Reviewer: Layla Bajelan, Planner II- Long Range Planning

Email: LBajelan@adcogov.org / 720-523-6863

Resubmittal Required

#### PLN01: Request

Major Subdivision Preliminary Plat to create three lots on approximately 65 acres.

#### **PLN02: Site Characteristics**

Recent rezone and comp plan amendment changed the zoning to A-2 and the future land use to Estate Residential.

Parcel Size: 65.6 acres

#### PLN03: A-2 Zone District

Minimum lot size: 10 acres
Minimum lot width: 425 feet

- In this review, all three proposed lots appear to meet the minimum requirements for A-2.

#### **PLN04: Referral Comments**

 The Department of Water Resources is requesting a Water Supply Plan to document that water supply is sufficient for three parcels. The County will require that the DWR state there is sufficient water supply before approval. 2. It does appear that taxes may be late. If already paid, please disregard. All taxes must be paid prior to public hearing.

#### **PLN05: Criteria of Approval**

2-02-19-03-05 CRITERIA FOR APPROVAL

The Planning Commission, in making their recommendation, and the Board of County Commissioners, in approving a preliminary plat, shall find:

- 1. The preliminary plat is consistent with the Adams County Comprehensive Plan and any available area plan.
- 2. The preliminary plat is consistent with the purposes of these standards and regulations.
- 3. The preliminary plat is in conformance with the subdivision design standards and any approved sketch plan.
- 4. The applicant has provided evidence that a sufficient water supply has been acquired in terms of quantity, quality, and dependability for the type of subdivision proposed, as determined in accordance with the standards set forth in the water supply standards.
- 5. The applicant has provided evidence that a public sewage disposal system has been established and, if other methods of sewage disposal are proposed, adequate evidence indicating that such system complies with state and local laws and regulations.
- 6. The applicant has provided evidence to show all areas of the proposed subdivision, which may involve soil or topographical conditions presenting hazards or requiring special precautions, have been identified by the applicant and the proposed uses of these areas are compatible with such conditions.
- 7. The applicant has provided evidence that adequate drainage improvements comply with these standards and regulations.
- 8. The overall density of development within the proposed subdivision conforms to the zone district density allowances.
- 9. The proposed subdivision is compatible with the surrounding area, harmonious with the character of the neighborhood, not detrimental to the immediate area, not detrimental to the future development of the area, and not detrimental to the health, safety, or welfare of the inhabitants of the area and the County. The proposed subdivision has established an adequate level of compatibility by:
  - a. Incorporating natural physical features into the development design and providing sufficient open spaces considering the type and intensity of use;
  - Incorporating site planning techniques to foster the implementation of the County's
    plans, and encourage a land use pattern to support a balanced transportation system,
    including auto, bike and pedestrian traffic, public or mass transit, and the cost effective
    delivery of other services consistent with adopted plans, policies and regulations of the
    County;
  - Incorporating physical design features in the subdivision to provide a transition between
    the project and adjacent land uses through the provision of an attractive entryway,
    edges along public streets, architectural design, and appropriate height and bulk
    restrictions on structures;
  - d. Incorporating identified environmentally sensitive areas, including but not limited to, wetlands and wildlife corridors, into the project design; and

e. Incorporating public facilities or infrastructure, or cash-in-lieu, reasonably related to the proposed subdivision so the proposed subdivision will not negatively impact the levels of service of the County services and facilities.

Commenting Division: Development Services, Right-of-Way Agent

Name of Review: David Dittmer Email: DDittmer@adcogov.org / 720-523-6811 **Resubmittal Required** ROW1: Add "Dedication and Ownership Statement" header ROW2: Need to provide ownership information by deed reference in the ownership statement ROW3: Vicinity Map to be within a 2 or 3 mile radius ROW4: Add Case number to the top right-hand corner of all sheets ROW5: Need to revise the acknowledgement for the owners: THE FOREGOING INSTRUMENT WAS ACKNOWLEDGED BEFORE ME THIS \_\_\_\_\_ DAY OF \_\_\_\_\_, BY CHRISTOPHER LEFOR AND DENISE LEFOR AS JOINT TENANTS WITH RIGHTS OF SURVIVORSHIP ROW6: Need to add the signature blocks for the Adams County Planning Commission and Board of **County Commissioners:** PLANNING COMMISSION APPROVAL APPROVED BY THE ADAMS COUNTY PLANNING COMMISSION THIS DAY OF A.D. 2021. CHAIR **BOARD OF COUNTY COMMISSIONERS** APPROVED BY THE ADAMS COUNTY BOARD OF COUNTY COMMISSIONERS THIS \_\_\_\_\_ DAY OF A.D. 2021. CHAIR ROW7: Remove note concerning Storm Water Drainage Facilities as there won't be any. **ROW8: Number the notes** ROW9: Need to add Notice to Perspective Buyers as to the existence of plugged and abandoned oil and gas wells affecting the lots

ROW10: Provide illustration of location of public utility easements as provided in notes on sheet 2

ROW11: If the 30' shown along the section line is to be dedicated to Adams County, need to note as such on Sheet 2: Right-of-Way dedicated by this plat. It needs to be delineated from the dedication along Imboden Road.

ROW12: Need to verify by surveyor the necessary half right-of-way width of 70' from the centerline of Imboden Road, and any difference between the 70' and existing will need to be dedicated to Adams County by previous example.

ROW13: If intent is to use the 30' of dedicated right-of-way along the north side of the section line shown as E. 128th, and don't want to build it out to County Standards, the Fire Department construction guidelines must be used. However, a Private Road Maintenance Agreement will need to entered into with the County, as the County will not maintain or plow the road.

ROW14: Remove "PRELIMINARY" from the Plat sheets.

ROW15: Due to the plugged and abandoned oil and gas wells on the subject lands, need to comply with Adams County requirements in Chapter 4: 4-11-02-03-03-5 and provide the following on the plat:

- 1) Location of well head and dimensions to same from property lines
- 2) A 50' x 100' workover setback with the well centered in, or a 50' Radius provided as a "NO BUILD" area
- 3) A 20' access easement to the setback must be shown
- 4) Verify plaque has been set according to the Colorado Oil and Gas Conservation Commission (COGCC) has been set.
- 5) The plugging and abandonment document from the COGCC number needs to be provided on Sheet 2, along with recording the same and providing the recording information on Sheet 2 for both.

ROW16: Correct 128th Ave on Sheet 2 to E. 128th Ave.

ROW17: The owners signature block should be after the Dedication and Ownership Statement. The surveyor's Certificate should be followed by the Planning Commission and Board of County Commissioners, and then Clerk and Recorder's information, signature blocks.

ROW18: Need to provide signature acceptance of Road Maintenance on Plat; Who owns it, and how is to be maintained, and by whom.

ROW19: Need to add note as to title commitment by surveyor since one has been provided in the application packet, and is a necessary part of the whole.

ROW20: Review all redline comments provided on plat.

**Commenting Division: Development Services, Engineering:** 

Name of Review: Greg Labrie, Senior Engineer <a href="mailto:Email:GLabrie@adcogov.org">Email: GLabrie@adcogov.org</a> / 720-523-6824

**Resubmittal Required** 

ENG1: Final construction plans and reports for the required site improvements are due at time of final plat and they are required to be signed and stamped by a professional engineer. The design plans for the building and the building permit can be completed and submitted to Adams County staff after the subdivision and site improvements have been approved.

ENG2: The site improvements will include the installation and/or grading of road base material along 128th Avenue and the construction and/or repair of the roadside ditch along 128th Avenue.

**Commenting Division: Environmental Programs Manager** 

Name of Review: Katie Keefe

Email. KKeefe@adcogov.org / 720-523-6986

**Resubmittal Required** 

ENV1. There are two (2) plugged and abandoned oil and gas wells located on the subject parcel. Prior to submittal of a final plat or site-specific development plan, each plugged and abandoned well shall be located and surveyed. The plugged and abandoned well shall be permanently marked by a brass plaque set in concrete similar to a permanent benchmark to monument its existence and location. Such plaque shall contain all information required on a dry hole marker by the Colorado Oil and Gas Conservation Commission and the County.

ENV2.On every final plat or site specific development plan which contains a plugged and abandoned well, there shall be dedicated a well maintenance and workover setback depicted on the plat, the dimensions of which shall be not less than fifty feet in width and 100 feet in length. No structures shall be located within this setback. The plugged and abandoned well shall be located in the center of the setback. There shall be public access for ingress and egress to the setback of a width of not less than twenty feet. 4-11-02-03-03-05.2.c

ENV3. The Final Plat shall include the following notice to prospective buyers of the location of the oil and gas well and associated easements: "The owner shall disclose to prospective purchasers of lots within a radius of 200 feet of the plugged and abandoned well of (1) the location of the plugged and abandoned well, (2) the location of the maintenance and workover setback, and (3) the purpose for the well maintenance and workover setback."

ENV4. All known oil and gas well flow lines and/or easements shall be graphically depicted on the Final Plat.

**Commenting Division: Building Safety Division, Chief Building Official** 

Name of Review: Justin Blair

Email. JBlair@adcogov.org / 720-523-6843

No Comment

#### Community & Economic Development Department Development Services Division

www.adcogov.org



4430 South Adams County Parkway 1st Floor, Suite W2000B Brighton, CO 80601-8218 PHONE 720.523.6800 FAX 720.523.6967

#### **Development Review Team Comments- 2nd Review**

Date: October 8, 2021

Project Number: PLT2021-00012

Project Name: Lefor Major Subdivision Preliminary Plat

#### Note to Applicant:

The following review comments and information from the Development Review Team is based on the information you submitted for the Major Subdivision Preliminary Plat Application. The Development Review Team review comments may change if you provide different information during a land use submittal/ building permit. Please contact the case manager if you have any questions.

Also, please note where "Section" is referenced, it is referring to the appropriate section of the Adams County Development Standards and Regulations.

Commenting Division: Development Services, Planning

Name of Reviewer: Layla Bajelan, Planner II- Long Range Planning

Email: LBajelan@adcogov.org / 720-523-6863

#### No Comment

**Commenting Division: Development Services, Engineering:** 

Name of Review: Greg Labrie, Senior Engineer <a href="mailto:Email:GLabrie@adcogov.org">Email: GLabrie@adcogov.org</a> / 720-523-6824

#### **No Comment**

**Commenting Division: Environmental Programs Manager** 

Name of Review: Katie Keefe

Email. KKeefe@adcogov.org / 720-523-6986

#### **Resubmittal Required**

ENV1. The plugged and abandoned well buffer of 50-ft radius as delineated on the plat does not comply with the County's development standards and regulations as clearly stated and provided to the applicant within staff's first submittal comments.

ENV2. In accordance with ACDSR section 4-11-02-03-03-5-2.c there shall be dedicated a well maintenance and workover setback depicted on the plat, the dimensions of which shall be not less than fifty feet in width and 100 feet in length. No structures shall be located within this setback. The plugged and abandoned well shall be located in the center of the setback.

ENV3. The Final Plat shall include the following notice to prospective buyers of the location of the oil and gas well and associated easements: "The owner shall disclose to prospective purchasers of lots within a radius of 200 feet of the plugged and abandoned well of (1) the location of the plugged and abandoned well, (2) the location of the maintenance and workover setback, and (3) the purpose for the well maintenance and workover setback."

Commenting Division: Development Services, Right-of-Way Agent

Name of Review: David Dittmer

Email: <a href="mailto:DDittmer@adcogov.org">DDittmer@adcogov.org</a> / 720-523-6811

#### **Resubmittal Required**

ROW1: Need to add year to Notary Affirmation

ROW2: Cannot record Final Plat with blanks. Have surveyor complete their statement.

ROW3: Need Flood Plain or MS4 note

ROW4: Notice to Prospective Buyers note due to plugged and abandoned oil and gas wells. See plat note

Community & Economic Development Department www.adcogov.org



4430 South Adams County Parkway 1st Floor, Suite W2000B Brighton, CO 80601-8218 PHONE 720.523.6880

FAX 720.523.6967 EMAIL: epermitcenter@adcogov.org

### **Development Review Team Comments**

**Date:** 12/10/2021

Project Number: PLT2021-00012

Project Name: Lefor Major Subdivision Preliminary Plat

**Commenting Division:** Plan Coordination 3rd Review

Name of Reviewer: Layla Bajelan

**Date:** 12/10/2021

**Email:** 

**Resubmittal Required** 

**Commenting Division:** Planner Review 3rd Review

Name of Reviewer: Layla Bajelan

**Date:** 12/10/2021

Email: Complete

PLN01: No further planning comments.

PLN02: Further information is needed from the Division of Water Resources to determine water rights.

**Commenting Division:** Environmental Analyst Review 3rd Review

Name of Reviewer: Katie Keefe

**Date:** 12/09/2021

**Email:** 

#### **Resubmittal Required**

ENV1. The applicant has still not correctly delineated the required oil and gas well setback on the residential plat, which Staff clearly provided in both the first and second submittal review comments. The applicant has neither responded to such comments nor amended the preliminary plat documents to properly comply with those regulations

ENV2. The plugged and abandoned well buffer of 50-ft radius as delineated on the plat still does not comply with the County's regulations for residential development as Staff noted in the first submittal comments.

ENV3. In accordance with ACDSR section 4-11-02-03-03-5-2.c there shall be dedicated a well maintenance and workover setback depicted on the plat, the dimensions of which shall be not less than fifty feet in width and 100 feet in length. No structures shall be located within this setback. The plugged and abandoned well shall be located in the center of the setback.

ENV4. The plat shall include the following notice to prospective buyers of the location of the oil and gas well and associated easements: "The owner shall disclose to prospective purchasers of lots within a radius of 200 feet of the plugged and abandoned well of (1) the location of the plugged and abandoned well, (2) the location of the maintenance and workover setback, and (3) the purpose for the well maintenance and workover setback."

**Commenting Division:** ROW Review 3rd Review

Name of Reviewer: David Dittmer

**Date:** 12/01/2021

**Email:** 

#### **Resubmittal Required**

ROW1: Need to use boundary line/property line weight on Sheet two as currently owned and should include area of right-of-way dedications.

ROW2: Need to correct plat to match legal call and distance for west property/lot line of Lot 1.

ROW3: Need to provide year in Notary Affirmation

ROW4: Sheet 1 needs to include Flood Plain Note and note to prospective buyers of the existence of the plugged and abandoned wells affecting the lands.

ROW5: Use Lot Line line weight designation for interior lots and not the property boundary line.

ROW6: Lift survey calls and distances on Sheet 2 to allow the easements to continue across

ROW7: Need to provide a 20' wide access easement to the 50' radius workover rig setback locations.

ROW8: See comments on sheets uploaded to case file.

Community & Economic Development Department www.adcogov.org



4430 South Adams County Parkway 1st Floor, Suite W2000B Brighton, CO 80601-8218

PHONE 720.523.6880 FAX 720.523.6967 EMAIL: epermitcenter@adcogov.org

## **Development Review Team Comments**

**Date:** 1/11/2022

Project Number: PLT2021-00012

Project Name: Lefor Major Subdivision Preliminary Plat

**Commenting Division:** ROW Review 4th Review

Name of Reviewer: David Dittmer

**Date:** 01/07/2022

**Email:** 

**Resubmittal Required** 

ROW1: Revise all year dating on Acceptance Blocks and Notary Affirmation

ROW2: Should the legal description state that the Southern boundary line is the Section Line?

ROW3: There are no BLOCKS provided on the plat and need to remove this statement

ROW4: Need to add Acceptance Block for the County Attorney's office.

ROW5: Title should not contain any abbreviations as to Section/Quarter Section (Southeast Quarter of ....)

**Commenting Division:** Planner Review 4th Review

Name of Reviewer: Layla Bajelan

**Date:** 01/06/2022

**Email:** 

**Resubmittal Required** 

PLN01: No further planning comments.

PLN02: Further information is needed from the Division of Water Resources to determine water rights.

From: <u>Lisa Culpepper</u>
To: <u>Layla Bajelan</u>

Subject: RE: Request for Comments- PLT2021-00012; Lefor Major Subdivision Preliminary Plat

**Date:** Thursday, May 27, 2021 6:38:36 PM

Attachments: image002.png image003.png

Unfortunately, on this one, the taxes for the identified parcel are late – they were due 04/30/2021, but remain outstanding.

Very truly yours,

Lisa L. Culpepper, JD Treasurer & Public Trustee

"Doing only that which the law requires is barely doing the minimum. Do more."

PLEASE NOTE: I'm not at my desk for much of the day due to operational requirements in other areas of the office and building. IF I DO NOT RESPOND WITHIN TWO (2) HOURS, PLEASE CALL THE OFFICE. THANK YOU!

Adams County Treasurer & Public Trustee 4430 S. Adams County Pkwy.
Brighton, CO 80601

Direct: 720.523.6162 | Office: 720-523-6160

<u>www.adcotax.com</u> Mon. – Fri. 7am-5pm



Adams County Mission

To responsibly serve the Adams County Community with integrity and innovation.

From: Layla Bajelan <LBajelan@adcogov.org> Sent: Thursday, May 27, 2021 3:38 PM To: Layla Bajelan <LBajelan@adcogov.org>

Subject: Request for Comments- PLT2021-00012; Lefor Major Subdivision Preliminary Plat

## **Request for Comments**

Case Name: Lefor Major Subdivision Preliminary Plat
Case Number: PLT2021-00012

May 27th, 2021

The Adams County Planning Commission is requesting comments on the following application: Major Subdivision Preliminary Plat to create three lots on approximately 65 acres. This request is located at the northwest corner of Imboden and E. 128th Avenue. The Assessor's Parcel Number is

## COLORADO GEOLOGICAL SURVEY

1801 Moly Road Golden, Colorado 80401

June 17, 2021



Karen Berry State Geologist

Layla Bajelan Adams County Community & Economic Development LBajelan@adcogov.org

**Location:** SE Section 30, T1S, R64W, 6<sup>th</sup> P.M. 39.9298, -104.5873

Subject: Lefor Major Subdivision Preliminary Plat PLT2021-00012

Adams County, CO; CGS Unique No. AD-21-0007-2

Dear Ms. Bajelan:

Colorado Geological Survey has reviewed the Lefor Major Subdivision Preliminary Plat (PLT2021-00012) referral, for three residential/ag lots on 65 acres located immediately northwest of Imboden Road and 128<sup>th</sup> Ave.

CGS reviewed this project on 11/24/2020 at comprehensive plan amendment and rezone (PRC2020-00011). The currently proposed plat is consistent with the comp plan amendment and rezoning plans. Our previous comments therefore remain valid.

The site does not contain steep slopes, is not undermined, is located within an "Area of Minimal Flood Hazard," and no geologic hazards or unusual geotechnical constraints are known to be present that would preclude the proposed residential use and density. **CGS therefore has no objection to approval of PLT2021-00012.** 

**Mineral resource potential.** According to the Atlas of Sand, Gravel, and Quarry Aggregate Resources, Colorado Front Range Counties (Schwochow et al, Colorado Geological Survey Special Publications 5-A, Plate 2, and 5-B, Horse Creek Quadrangle, 1974), the subject property does not contain a mapped aggregate resource.

Collapsible and expansive soils. The site is underlain by relatively low density, low strength, wind-deposited silt, clay and fine sand. Some of the soils are calcareous. Wind deposits, especially those containing soluble calcareous minerals, tend to be loose, fine-grained, and hydrocompactive, meaning they can lose strength, settle, compress, or collapse when water infiltrates the soils. Thick columns of compressible or collapsible soils can result in significant settlement and structural damage. Alternatively, clay minerals and clayey pockets within the surficial soils may exhibit volume changes (shrink-swell) in response to changes in water content. Claystone, carbonaceous shale and lignite of the Dawson arkose are present at unknown depth beneath the surficial soils. If claystone or shale layers capable of producing high swell pressures are present within a few feet of foundation bearing depths, they can cause significant structural damage if not properly characterized and mitigated. Lignite is a relatively soft, low-strength material present as layers and discontinuous lenses within the Dawson, and is unsuitable as a foundation bearing material.

Lot-specific geotechnical investigations consisting of drilling, sampling, lab testing and analysis will be needed, once building locations have been identified, to: determine the thickness and extent to which the soils beneath proposed structures are subject to collapse under loading and/or wetting; characterize soil and bedrock engineering properties such as density, strength, water content, swell/consolidation potential and corrosivity; determine depths to groundwater, bedrock, and any impermeable layers that might lead to development of a perched water condition; verify the feasibility of full-depth basements, if planned; and

Layla Bajelan June 17, 2021 Page 2 of 2

> provide earthwork, foundation, floor system, subsurface drainage, and pavement recommendations for design. It is imperative that grading, surface drainage, and subsurface drainage are correctly designed, constructed and maintained to prevent wetting of potentially collapsible and expansive soils in the immediate vicinity of foundation elements.

Thank you for the opportunity to review and comment on this project. If you have questions or require further review, please call me at (303) 384-2643, or e-mail carlson@mines.edu.

Sincerely,

Jill Carlson, C.E.G.
Engineering Geologist



June 15, 2021

Layla Bajelan
Adams County Community & Economic Development Department
Transmitted via email:
LBajelan@adcogov.org

RE: Lefor Subdivision
Case no. PLT2021-00012
Part of the SE ¼ of Sec. 30, T1S, R64W, 6<sup>th</sup> P.M.
Water Division 1, Water District 1

Dear Lelay Bajelan,

We have reviewed the information submitted on May 27, 2021 for the referral concerning the above referenced proposal to subdivide 65 acres into three lots. This office previously responded to the proposed subdivision in a letter dated November 30, 2020, this letter supersedes the previous letter.

#### Water Supply Demand

A Water Supply Information Summary Sheet was not submitted; therefore, the water supply demand for this subdivision is unknown.

#### Source of Water Supply

The proposed water source for the property is water wells. The application did not specify the aquifer into which the proposed wells will be constructed or show that there is adequate water in that source to satisfy the demands of the lots.

#### State Engineer's Office Opinion

Pursuant to Section 30-28-136(1)(h)(l), C.R.S., the State Engineer's Office has not received enough information to render an opinion regarding the adequacy of the proposed water supply. Prior to further review of the subdivision water supply plan the following information is required:

1. A water supply plan that clearly defines the proposed subdivision's water demand and proposed source of water supply for each lot in the subdivision. See the attached March 16, 2005 memorandum for additional information regarding the information that needs to be included in the subdivision water supply plan.

Should you, or the Applicant, have any questions please contact Ailis Thyne in this office at 303-866-3581 x8216.



Lefor Subdivision June 15, 2021 Page 2 of 2

Sincerely,

Joanna Williams, P.E. Water Resource Engineer

Ec: File for subdivision no. 27432



October 12, 2021

Layla Bajelan
Adams County Community & Economic Development Department
Transmitted via email:
LBajelan@adcogov.org

RE: Lefor Subdivision

Case no. PLT2021-00012

Part of the SE ¼ of Sec. 30, T1S, R64W, 6<sup>th</sup> P.M.

Water Division 1, Water District 1

Dear Lelay Bajelan,

We have reviewed the additional information submitted on September 17, 2021 for the referral concerning the above referenced proposal to subdivide 65 acres into three lots, one approximately 35.037 acre lot and two approximately 13 acre lots. This office previously responded to the proposed subdivision in a letter dated November 30, 2020 and June 15, 2021, this letter supersedes the previous letters.

#### Water Supply Demand

According to the letter dated August 31, 2021 by Eric Trout ("Water Supply Letter"), the proposed water demand for the two 13 acre lots is 0.65 acre-feet/year per lot for a 200 year pumping period, for a total demand of 1.3 acre-feet/year 260 acre-feet total. The proposed water demand for the 35.037 acre lot is unknown.

### Source of Water Supply

The proposed water source for the property are wells to be constructed in the not-nontributary Denver Aquifer. The proposed water source for the 35.037 acre lot is a future well to be constructed in the Denver aquifer and operate pursuant to section 37-92-602(3)(b)(II)(A). Section 37-92-602(3)(b)(III), C.R.S., requires that the cumulative effect of all wells in a subdivision be considered when evaluating material injury to decreed water rights. Therefore, a proposed exempt well cannot be used within the subdivision. The proposed uses of the proposed well must be specified and the applicant must demonstrate that a court approved augmentation plan has been obtained for the proposed well.

The proposed water source for the two 13 acre lots are on lot wells to be constructed in the not-nontributary Denver aquifer and operate pursuant to the pending augmentation plan in Division 1 Water Court Case no. 21CW3157 for the withdrawal of 0.65 acre-feet/year per lot for 200 years to be used for in-house use, irrigation of 6,000 square-feet of home lawn and garden and the watering of four domestic animals.

In the Adams *County Development Standards and Regulations*, Effective April 15, 2002, Section 5-04-05-06-04 states:



"Prior to platting, the developer shall demonstrate that...the water supply is dependable in quantity and quality based on a minimum useful life of three-hundred (300) years. A minimum 300-year useful life means the water supply from both a static and dynamic basis will be viable for a minimum 300-year period. The static analysis shall include evaluation of the volume of water that is appropriable for the proposed subdivision. The dynamic analysis shall evaluate whether the appropriable water supply is sustainable for three-hundred (300) years, giving consideration to the location and extent of the aquifer, as well as impacts caused by both current and future pumping by others from the aquifer."

The Applicant's water supply plan does not state how they will satisfy the county's 300 year allocation approach.

### State Engineer's Office Opinion

Pursuant to Section 30-28-136(1)(h)(l), C.R.S., the State Engineer's Office has not received enough information to render an opinion regarding the adequacy of the proposed water supply. Prior to further review of the subdivision water supply plan the following information is required:

- 1. A water supply plan that clearly defines the proposed water demand and legal source of water supply for the 35.037 acre lot. Should the proposed water supply be a well in to be constructed into the not-nontributary Denver aquifer in the future a court approved augmentation plan must be obtained for the proposed well.
- 2. A water supply plan that satisfies the County's 300 year allocation approach.
- 3. Evidence that the pending augmentation plan in Division 1 Water Court case no. 21CW3157 has been approved by the water court.

Should you, or the Applicant, have any questions please contact Ailis Thyne in this office at 303-866-3581 x8216.

Sincerely,

Joanna Williams, P.E. Water Resource Engineer

Ec: File for subdivision no. 27432

From: Williams - DNR, Joanna

To: <u>Layla Bajelan</u>

Subject: Re: FW: PLT2021-00012; Lefor Major Subdivision Preliminary Plat-2nd Submittal

**Date:** Monday, December 6, 2021 5:26:43 AM

Attachments: <u>image007.png</u>

#### Please be cautious: This email was sent from outside Adams County

#### Good Morning Layla,

In order to properly evaluate the submitted information the decree in pending case no. 21CW3157 would need to be approved by the water court. According to the court records the application was originally filed on August 31, 2021 and the application is still pending. Therefore we request that this water supply plan be re-referred to our office for comments once that decree has been approved. Please contact me if you have questions. Regards,

### Joanna Williams, P.E. Water Resource Engineer



P 303.866.3581 x 8265

1313 Sherman Street, Room 821, Denver, CO 80203

<u>Joanna.Williams@state.co.us</u> | <u>www.colorado.gov/water</u>

On Fri, Dec 3, 2021 at 5:10 PM Layla Bajelan < LBajelan@adcogov.org > wrote:

Hi Joanna,

I received a bounce back from Ailis. Would you be able to help pass this to the correct person?

Thanks,



Layla Bajelan

Long Range Planner II, Community and Economic Development

ADAMS COUNTY, COLORADO



May 12, 2022

Layla Bajelan
Adams County Community & Economic Development Department
Transmitted via email:
LBajelan@adcogov.org

RE: Lefor Subdivision

Case no. PLT2021-00012

Part of the SE ¼ of Sec. 30, T1S, R64W, 6<sup>th</sup> P.M.

Water Division 1, Water District 1

Dear Lelay Bajelan,

We have reviewed the additional information submitted on April 21, 2022 and May 5, 2022 for the referral concerning the above referenced proposal to subdivide 65 acres into three lots, one approximately 35.037 acre lot and two approximately 13 acre lots. This office previously responded to the proposed subdivision in a letter dated November 30, 2020, June 15, 2021 and October 11, 2021, this letter supersedes the previous letters.

#### Water Supply Demand

According to the correspondence dated May 5, 2022 with the county and applicant, the proposed water demand and uses are the same as allowed by the approved augmentation plan in Division 1 Water Court case no. 2021CW3157.

#### Source of Water Supply

The proposed source of water is individual on-lot wells producing from the not-nontributary Denver aquifer that will operate pursuant to the decree and plan for augmentation in case no. 2021CW3157. The plan for augmentation decreed in case no. 2021CW3157 allows for an average diversion of 1.5 acre-feet annually for a maximum of 300 years. The augmentation allows the groundwater to be used to serve three (3) individual wells, each to serve one (1) single-family residence, irrigation, including lawn, garden and trees of up to 3,000 square-feet and the watering of up to 4 large domestic animals.

The proposed source of water for this subdivision is a bedrock aquifer in the Denver Basin. The State Engineer's Office does not have evidence regarding the length of time for which this source will be a physically and economically viable source of water. According to 37-90-137(4)(b)(l), C.R.S., "Permits issued pursuant to this subsection (4) shall allow withdrawals on the basis of an aquifer life of one hundred years." Based on this <u>allocation</u> approach, the annual amounts of water decreed in 2021CW3157 are equal to one percent of the total amount, as determined by rules 8.A and 8.B of the Statewide Nontributary Ground Water Rules, 2 CCR 402-7. Therefore, the water may be withdrawn in those annual amounts for a maximum of 100 years.

The Adams *County Development Standards and Regulations*, Effective April 15, 2002, Section 5-04-05-06-04 states:



"Prior to platting, the developer shall demonstrate that...the water supply is dependable in quantity and quality based on a minimum useful life of three-hundred (300) years. A minimum 300-year useful life means the water supply from both a static and dynamic basis will be viable for a minimum 300-year period. The static analysis shall include evaluation of the volume of water that is appropriable for the proposed subdivision. The dynamic analysis shall evaluate whether the appropriable water supply is sustainable for three-hundred (300) years, giving consideration to the location and extent of the aquifer, as well as impacts caused by both current and future pumping by others from the aquifer."

The State Engineer's Office does not have evidence regarding the length of time for which this source will be "dependable in quantity and quality." However, treating Adams County's requirement as an <u>allocation</u> approach based on three hundred years, the augmentation plan allows an average annual amount of withdrawal of 1.5 acre-feet/year for 300 years, which is the same as the annual demand for this subdivision. As a result, the water may be withdrawn in that annual amount for a maximum of 300 years. The State Engineer's Office has no comment on the quality of the water supply or the required 'dynamic analysis' to evaluate whether the appropriable water supply is sustainable for three hundred years.

Applications for on lot well permits, submitted by an entity other than the current water right holder (Christopher and Denise Lefor), must include evidence that the applicant has acquired the right to the portion of water being requested on the application.

### State Engineer's Office Opinion

Based upon the above and pursuant to Section 30-28-136(1)(h)(l), C.R.S., it is our opinion that the proposed water supply is adequate and can be provided without causing injury to decreed water rights.

Our opinion that the water supply is adequate is based on our determination that the amount of water required annually to serve the subdivision is currently physically available, based on current estimated aquifer conditions.

Our opinion that the water supply can be provided without causing injury is based on our determination that the amount of water that is legally available on an annual basis, according to the statutory <u>allocation</u> approach, for the proposed uses is the same as the annual amount of water required to supply existing water commitments and the demands of the proposed subdivision.

Our opinion is qualified by the following:

The Division 1 Water Court has retained jurisdiction over the final amount of water available pursuant to the above-referenced decree, pending actual geophysical data from the aguifer.

The amounts of water in the Denver Basin aquifer, and identified in this letter, are calculated based on estimated current aquifer conditions. The source of water is from a non-renewable aquifer, the allocations of which are based on a 100 year aquifer life. The county should be aware that the economic life of a water supply based on wells in a given Denver Basin aquifer may be less than the 300 years used for allocation due to anticipated water level declines. We recommend that the county determine whether it is appropriate to require development of renewable water resources for this subdivision to provide for a long-term water supply.

Should you, or the Applicant, have any questions please contact Ailis Thyne in this office at 303-866-3581 x8216.

Sincerely,

Joanna Williams, P.E. Water Resource Engineer

Ec: File for subdivision no. 27432



June 10, 2021

Layla Bajelan Adams County Community and Economic Development 4430 South Adams County Parkway, Suite W2000A Brighton, CO 80601

RE: Lefor Major Subdivision Preliminary Plat, PLT2021-00012

TCHD Case No. 7014

Dear Ms. Bajelan,

Thank you for the opportunity to review and comment on the Preliminary Plat to create 3 lots, 13.5, 13.5, and 35 acres for the construction of 3 homes, located at located at the northwest corner of Imboden Road and 128<sup>th</sup> Avenue. Tri-County Health Department (TCHD) staff previously reviewed the application for the rezoning and, in a letter dated November 12, 2020 responded with the comments included below. TCHD has no further comments.

### On-Site Wastewater Treatment System (OWTS) – New or Expanded

Proper wastewater management promotes effective and responsible water use, protects potable water from contaminants, and provides appropriate collection, treatment, and disposal of waste, which protects public health and the environment. TCHD has no objection to the properties being served by an OWTS provided that the system is permitted, inspected and operated in accordance with TCHD's current OWTS Regulation. Based on the applicant's description, a permit for the installation and final approval of the OWTS is required. In order to start the process, the applicant may contact our Commerce City office by phone at 303-288-6816 or in-person at 4201 E 72<sup>nd</sup> Avenue. More information is available at <a href="http://www.tchd.org/269/Septic-Systems">http://www.tchd.org/269/Septic-Systems</a>.

#### **Domestic Well**

Drinking water contaminated with pathogens can cause a variety of illnesses in humans. It is important to protect source water from contamination, and to treat drinking water to eliminate pathogens before it is provided for human consumption. Individual well owners have primary responsibility for the safety of the water drawn from their own wells. Well owners with questions about wells or well water can call the Wellcare® Hotline operated by the Water Systems Council, a national organization focused on well systems not regulated under the Safe Drinking Water Act., at 888-395-1033 or online at <a href="https://www.wellcarehotline.org">www.wellcarehotline.org</a>. Well owners may also contact Jennifer Charles, Water Quality Specialist, at (720) 200-1583 with water quality questions.

Lefor Subdivision June 10, 2021 Page 2 of 2

The applicant may want to consider having the well water analyzed for a number of contaminants as a baseline of the water quality. A baseline water quality analysis is valuable for future reference in the case of possible contamination. Certain parameters such as coliform bacteria and nitrate, pH and Total Dissolved Solids (TDS) are recommended to be analyzed annually as these can indicate possible breaches in the well. The Colorado Department of Public Health and Environment (CDPHE), Laboratory Services Division can assist you with water analyses. The CDPHE offers individual water tests as well as testing packages to choose from depending on your needs. The CDPHE laboratory web site is located at: <a href="https://www.colorado.gov/pacific/cdphe/water-testing">https://www.colorado.gov/pacific/cdphe/water-testing</a>.

Please feel free to contact me at 720-200-1575 or <a href="kboyer@tchd.org">kboyer@tchd.org</a> if you have any questions on TCHD's comments.

Sincerely,

Kathy Boyer, REHS

KB9

Land Use and Built Environment Specialist III

cc: Sheila Lynch, Monte Deatrich, TCHD



#### Right of Way & Permits

1123 West 3<sup>rd</sup> Avenue Denver, Colorado 80223 Telephone: **303.571.3306** Facsimile: 303. 571. 3284 donna.l.george@xcelenergy.com

June 16, 2021

Adams County Community and Economic Development Department 4430 South Adams County Parkway, 3<sup>rd</sup> Floor, Suite W3000 Brighton, CO 80601

Attn: Layla Bajelan

Re: Lefor Major Subdivision Preliminary Plat, Case # PLT2021-00012

Public Service Company of Colorado's Right of Way & Permits Referral Desk has reviewed the documentation for **Lefor Major Subdivision Preliminary Plat**. Should the project require any natural gas service, and PSCo is the provider, the property owner/developer/contractor must complete the application process via xcelenergy.com/InstallAndConnect.

Donna George
Right of Way and Permits
Public Service Company of Colorado dba Xcel Energy

Office: 303-571-3306 – Email: donna.l.george@xcelenergy.com

Community & Economic Development Department www.adcogov.org



4430 South Adams County Parkway 1st Floor, Suite W2000B Brighton, CO 80601-8218

PHONE 720.523,6880 FAX 720.523,6967 EMAIL: epermitcenter@adcogov.org

## **Request for Comments**

Case Name: Lefor Major Subdivision Preliminary Plat

Case Number: PLT2021-00012

May 26, 2021

The Adams County Planning Commission is requesting comments on the following application: **Major Subdivision Preliminary Plat to create three lots on approximately 65 acres.** This request is located at . The Assessor's Parcel Number is 0156500000086.

Applicant Information:

BEN BINKLEY 206 QUARI ST ARVADA, CO 80011

Please forward any written comments on this application to the Community and Economic Development Department at 4430 South Adams County Parkway, Suite W2000A Brighton, CO 80601-8216 or call (720) 523-6800 by 06/16/2021 in order that your comments may be taken into consideration in the review of this case. If you would like your comments included verbatim please send your response by way of e-mail to LBajelan@adcogov.org.

Once comments have been received and the staff report written, the staff report and notice of public hearing dates may be forwarded to you upon request. The full text of the proposed request and additional colored maps can be obtained by contacting this office or by accessing the Adams County web site at www.adcogov.org/planning/currentcases.

Thank you for your review of this case.

Layla Bajelan Planner II Community & Economic Development Department www.adcogov.org



4430 South Adams County Parkway 1st Floor, Suite W2000B Brighton, CO 80601-8218

PHONE 720.523.6880 FAX 720.523.6967 EMAIL: epermitcenter@adcogov.org

## **Public Hearing Notification**

Case Name: Lefor Major Subdivision Preliminary Plat

Case Number: PLT2021-00012

Planning Commission Hearing Date: 07/14/2022 at 6:00 p.m. Board of County Commissioners Hearing Date: 08/02/2022 at 9:30 a.m.

June 22, 2022

A public hearing has been set by the Adams County Planning Commission and the Board of County Commissioners to consider the following request:

Major Subdivision Preliminary Plat to create three lots on approximately 65 acres.

The Assessor's Parcel Number(s) 0156500000086

Applicant Information: BEN BINKLEY

206 QUARI ST ARVADA, CO 80011

The hearing will be held in the Adams County Hearing Room located at 4430 South Adams County Parkway, Brighton CO 80601-8216. This will be a public hearing and any interested parties may attend and be heard. The Applicant and Representative's presence at these hearings is requested. If you require any special accommodations (e.g., wheelchair accessibility, an interpreter for the hearing impaired, etc.) please contact the Adams County Community and Economic Development Department at (720) 523-6800 (or if this is a long distance call, please use the County's toll free telephone number at 1-800-824-7842) prior to the meeting date.

For further information regarding this case, please contact the Department of Community and Economic Development, 4430 S Adams County Parkway, Brighton, CO 80601, 720-523-6800. This is also the location where maps and/or text certified by the Planning Commission may be viewed.

The full text of the proposed request and additional colored maps can be obtained by contacting this office or by accessing the Adams County web site at www.adcogov.org/planning/currentcases.

Thank you for your review of this case.

fayla Bajelan

Layla Bajelan, Senior Long Range Planner

Case Manager

BOARD OF COUNTY COMMISSIONERS

### **PUBLICATION REQUEST**

Case Name: Lefor Major Subdivision Preliminary Plat

Case Number: PLT2021-00012

Planning Commission Hearing Date: 07/14/2022 at 6:00 p.m.

**Board of County Commissioners Hearing Date:** 08/02/2022 at 9:30 a.m.

Case Manager: Layla Bajelan, Senior Long-Range Planner, <a href="mailto:LBajelan@adcogov.org">LBajelan@adcogov.org</a> 720.523.6863

**Request:** Major Subdivision Preliminary Plat to create three lots on approximately 65 acres.

Parcel Number (s): 0156500000086

**Legal Description:** SECT,TWN,RNG:30-1-64 DESC: BEG AT NE COR OF S2 SEC 30 TH S 1305 FT TO TRUE POB TH S 1335 FT TH W 2136/5 FT TH N 1335 FT TH E 2136/5 FT TO POB 65/60A

Applicant: Ben Binkley 206 Quari Street Arvada, Colorado 80011

**Public Hearings Location:** 4430 S. Adams County Pkwy., Brighton, CO 80601 Please visit <a href="http://www.adcogov.org/bocc">http://www.adcogov.org/bocc</a> for up to date information. The full text of the proposed request and additional colored maps can be obtained by accessing the Adams County Community and Economic Development Department website at <a href="https://www.adcogov.org/planning/currentcases">www.adcogov.org/planning/currentcases</a>.



# Referral Listing Case Number PLT2021-00012 Lefor Major Subdivision Preliminary Plat

Agency	Contact Information
Adams County Assessor	Margaret Grondalsky 4430 S Adams County Pkwy C2100 Brighton CO 80601 720.523.6712 MGrondalski@adcogov.org
Adams County Attorney	Christine Fitch 4430 S Adams County Pkwy Brighton CO 80601 720-523-6352 CFitch@adcogov.org
Adams County CEDD Addressing	Kevin Mills 4430 S Adams County Pkwy Brighton CO 80601 720.523.6800 kmills@adcogov.org
Adams County CEDD Administrative	Gina Maldonado 4430 S Adams County Pkwy Brighton CO 80601 720-523-6823 gmaldonado@adcogov.org
Adams County CEDD Building Safety	Justin Blair 4430 S Adams County Pkwy Brighton CO 80601 720-523-6825 JBlair@adcogov.org
Adams County CEDD Engineer	Devt. Services Engineering 4430 S Adams County Pkwy Brighton CO 80601 720-523-6800 Contact Person May Vary Depending on Case
Adams County CEDD Right-of-Way	David Dittmer 4430 S Adams County Pkwy. Brighton CO 80601 720-523-6837 ddittmer@adcogov.org
Adams County CSWB Neighborhood Services Division	Gail Moon 4430 S Adams County Pkwy Brighton CO 80601 720-523-6856 gmoon@adcogov.org

**Contact Information** Agency Adams County POSCA Deputy Director Marc Pedrucci 9755 Henderson Rd Brighton CO 80601 303-637-8014 mpedrucci@adcogov.org Adams County POSCA Director Byron Fanning 9755 Henderson Rd Brighton CO 80601 303-637-8000 bfanning@adcogov.org Adams County POSCA Natural Resource Specialist Aaron Clark 9755 Henderson Rd Brighton CO 80601 (303) 637-8005 aclark@adcogov.org Adams County Public Works Construction Inspection Gordon Stevens 4430 S Adams County Pkwy Brighton CO 80601 720-523-6965 gstevens@adcogov.org Adams County Sheriff **Community Connections** 4430 S Adams County Pkwy Brighton CO 80601 303-655-3283 CommunityConnections@adcogov.org Adams County Sheriff Rick Reigenborn 4430 S Adams County Pkwy Brighton CO 80601 (303) 654-1850 rreigenborn@adcogov.org Adams County Treasurer Lisa Culpepper 4430 S Adams County Pkwy Brighton CO 80601 720.523-6166 lculpepper@adcogov.org Century Link Joseph Osbourne 303.518.3360 RCUs only: joseph.osborne@centurylink.com Century Link Network Real Estate Team 303.518.3360 VSPs ONLY: relocations@centurylink.com Century Link NRE Easement 303.518.3360 PLTs ONLY: nre.easement@centurylink.com Century Link, Inc Ken Miller 5325 Zuni St, Rm 728 Denver CO 80221 303.518.3360

RCUs ONLY: kenneth.r.miller@lumen.com

**Contact Information** Agency Colorado Division of Water Resources Joanna Williams Office of State Engineer 1313 Sherman St, Room 818 Denver CO 80203 303-866-3581 joanna.williams@state.co.us Colorado Division of Wildlife Hannah Posey 6060 Broadway St. Denver CO 80216-1000 303-947-1798 hannah.posey@state.co.us Colorado Geological Survey Jill Carlson 1500 Illinois Street Golden CO 80401 303-384-2643 303-384-2655 CGS\_LUR@mines.edu Colorado Geological Survey: CGS\_LUR@mines.edu Jill Carlson Mail CHECK to Jill Carlson 303-384-2643 303-384-2655 CGS LUR@mines.edu **COMCAST** JOE LOWE 8490 N UMATILLA ST FEDERAL HEIGHTS CO 80260 303-603-5039 Public Service Company of Colorado (PSCo) dba Xcel Energy Donna George 1123 W 3rd Ave DENVER CO 80223 303-571-3306 Donna.L.George@xcelenergy.com Public Service Company of Colorado (PSCo) dba Xcel Energy 1123 W 3rd Ave Denver CO 80223 303.571.3306 bdrco@xcelenergy.com

United States Postal Service

Jason Eddleman 303-853-6025

Jason.G.Eddleman@usps.gov

CHASE THOMAS L AND CHASE VENESSA L 11602 OAKLAND DR COMMERCE CITY CO 80640-7626

GREENEMEIER WALTER KIRK 7074 E WARREN DR DENVER CO 80224-2529

HOULIHAN JOHN J IV 29 HUNTWICK LN ENGLEWOOD CO 80113-7112

IMBODEN 128 LLC 7979 E TUFTS AVE APT 1125 DENVER CO 80237-2843

LEFOR CHRISTOPHER AND LEFOR DENISE 32651 E 137TH WAY BRIGHTON CO 80603-8308

MCCORMICK CINDY AND MCCORMICK RONALD 33400 E 133RD CT HUDSON CO 80642-7655

MILLER NORMA LOUISE 13096 ALCOTT PL BROOMFIELD CO 80020-0811

R CHAVEZ CUSTOM HOMES INC PO BOX 201750 DENVER CO 80220-7750

LAUBENSTEIN SHEILA AND LAUBERSTEIN ALLEN L JR OR CURRENT RESIDENT 34575 E 128TH AVE HUDSON CO 80642-7622

## **CERTIFICATE OF POSTING**



I, Layla Bajelan, do hereby certify that I had the property posted at

Parcel No.:0156500000086

on June 29, 2022

In accordance with the requirements of the Adams County Zoning Regulations

Layla Bajelan

fayla Bajelan

# Lefor Major Subdivision Preliminary Plat

PLT2021-00012

NW Corner of E. 128<sup>th</sup> Ave and Imboden Rd.

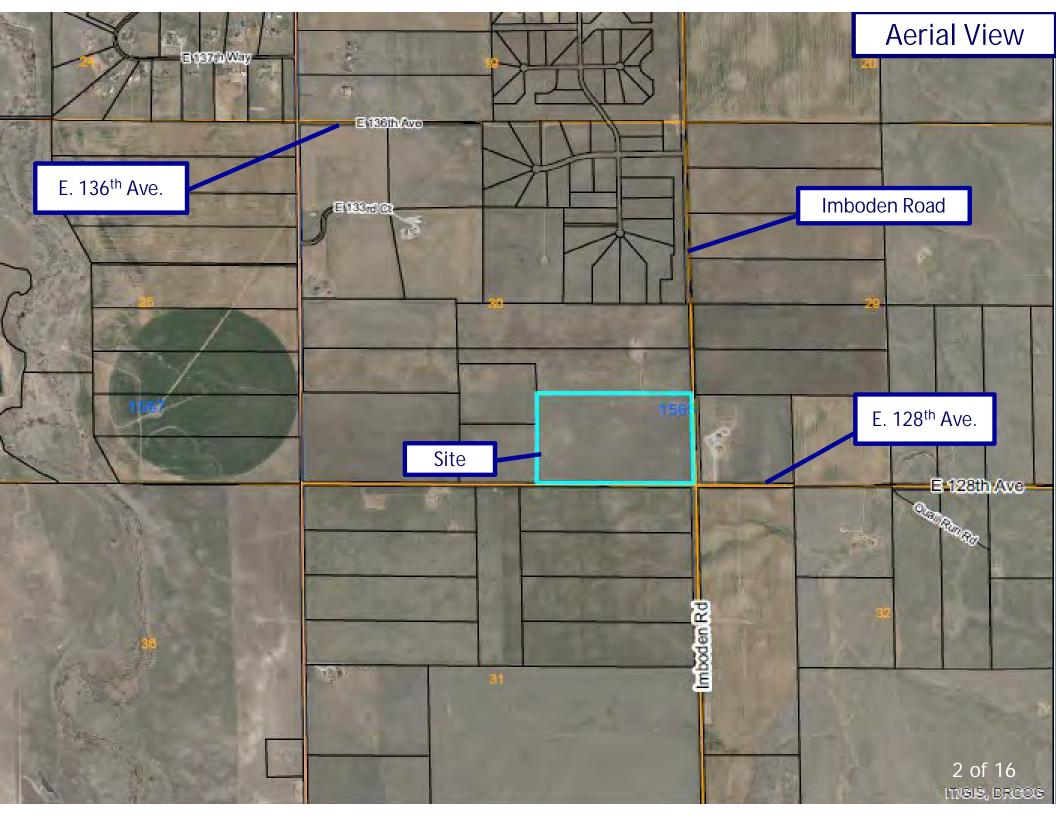
August 2, 2022

Board of County Commissioners Public Hearing
Community and Economic Development Department
Case Manager: Layla Bajelan

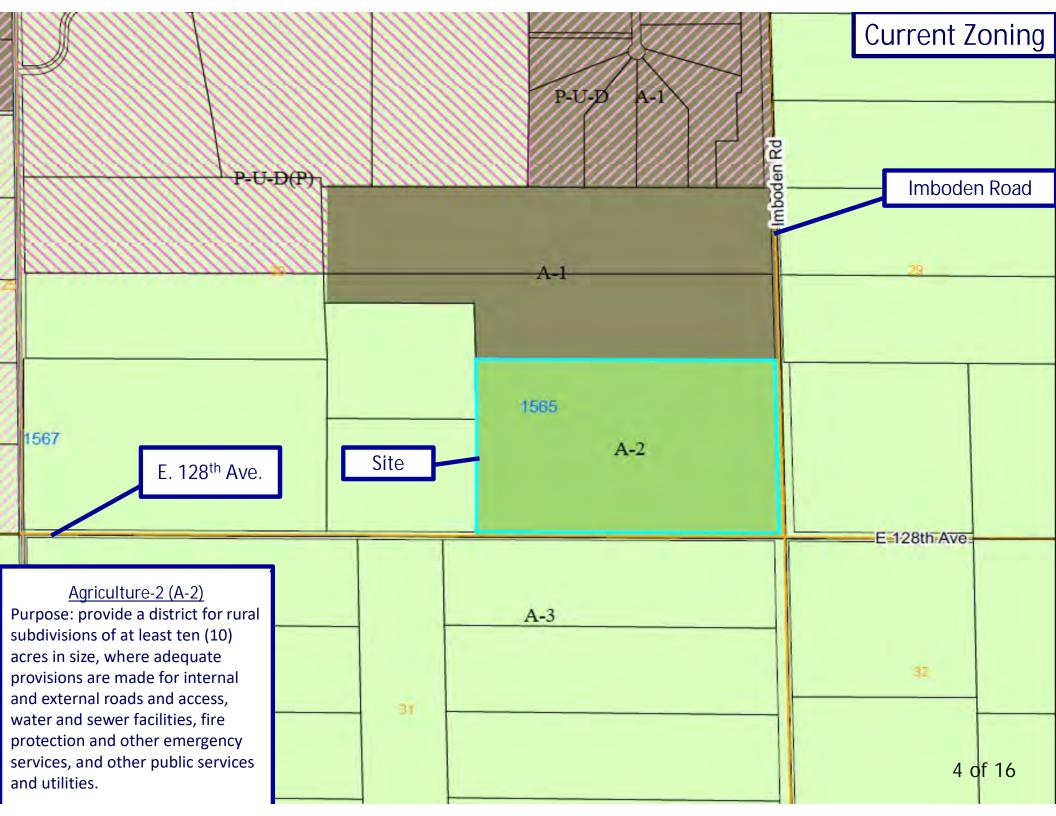
## Request

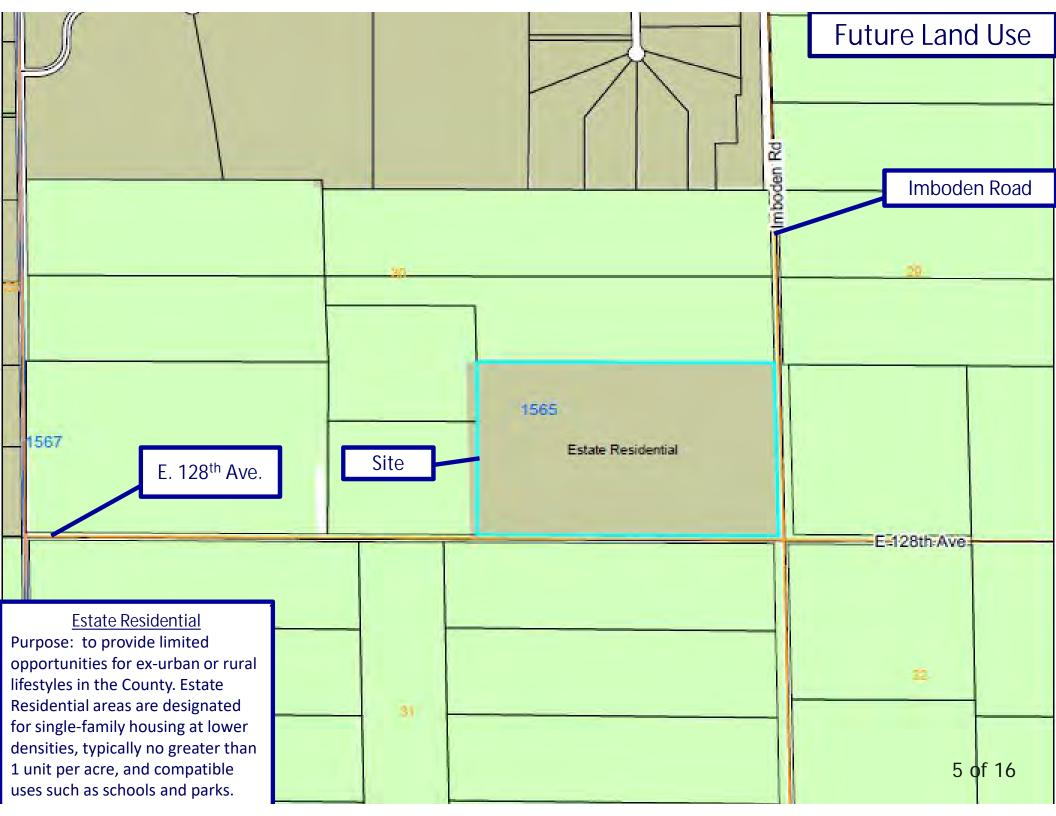
- Major Subdivision Preliminary Plat
  - 3 lots
  - 65 acres









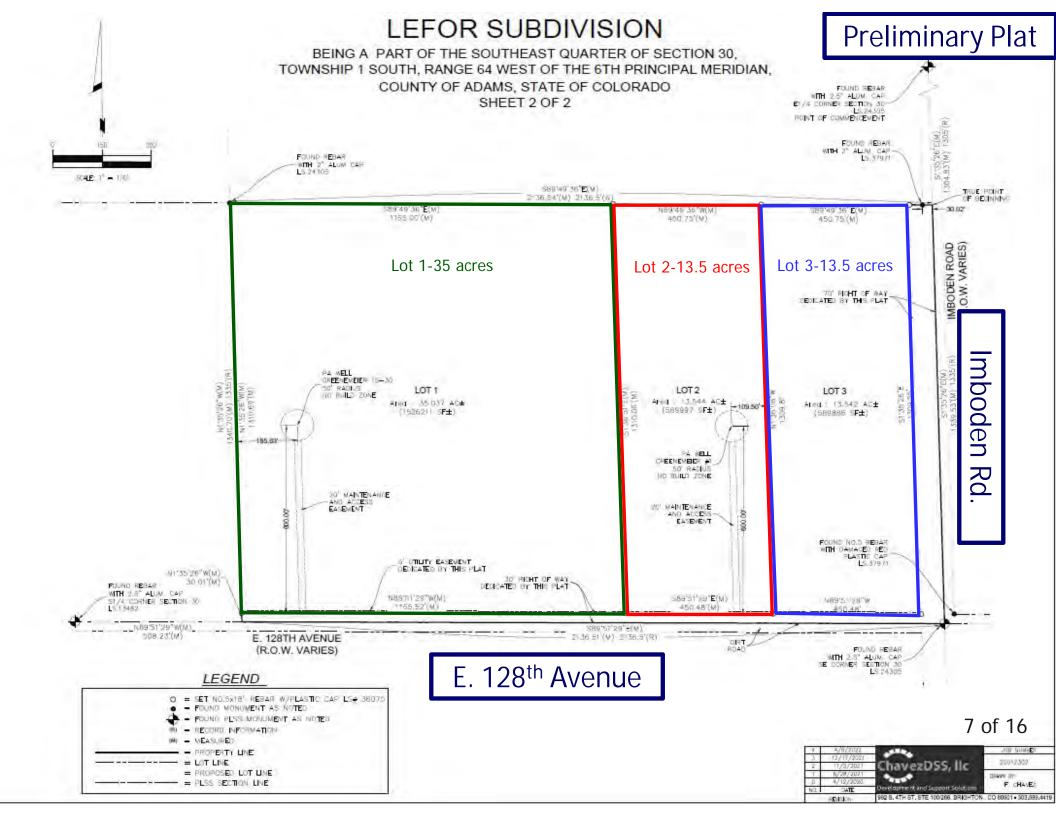


## Criteria for Major Subdivision Preliminary Plat

Section 2-02-20-03-05

- 1. Conforms with subdivision design standards
- 2. Adequate water supply
- 3. Adequate sewer service
- 4. Any soil or topographical conditions have been identified
- 5. Adequate drainage infrastructure
- 6. Public infrastructure (curb, gutter, sidewalk)
- 7. Consistent with Comprehensive Plan and applicable subarea plans
- 8. Consistent with development standards
- 9. Compatible with surrounding area





## Agricultural-2 (A-2) Dimensional Standards

## Minimum Lot Size:

Required: 10 acres

Proposed: 12.5 acres

## Minimum Lot Width:

Required: 425 ft.


Proposed: 450 ft.

## • Other Considerations:

- Well and Septic (DWR confirmed)
- Setbacks for Oil and Gas







## **Referral Comments**

Notifications Sent*	#Comments Received
9	0

\*Property owners and occupants within 1,000 ft.

Public Comment: N/A

## **Referral Agency Comment:**

Responding with initial concern: Division of Water Resources-Water Supply

Responding without Concern: ADCO Treasurer, CGS, TCHD, Xcel Energy



## PC Update/Staff Recommendation

(PLT2021-00012; Lefor Major Subdivision Preliminary Plat)

## PC Update:

- PC Hearing: July 14, 2022
- Approval (5-0) with 9 Findings-of-Fact and 4 Notes to the Applicant

## **Summary:**

- Consistent with the ADCO Comprehensive Plan
- Harmonious and Compatible
- Adequate Services

## Staff Recommendation:

Staff recommends APPROVAL of the subject request (PLT2021-00012) with 9 Findings-of-Fact and 4 Notes to the Applicant



# Recommended Findings-of-Fact

- 1. The preliminary plat is consistent with the Adams County Comprehensive Plan and any available area plan.
- 2. The preliminary plat is consistent with the purposes of these standards and regulations.
- 3. The preliminary plat is in conformance with the subdivision design standards and any approved sketch plan.
- 4. The applicant has provided evidence that a sufficient water supply has been acquired in terms of quantity, quality, and dependability for the type of subdivision proposed, as determined in accordance with the standards set forth in the water supply standards.
- 5. The applicant has provided evidence that a public sewage disposal system has been established and, if other methods of sewage disposal are proposed, adequate evidence indicating that such system complies with state and local laws and regulations.
- 6. The applicant has provided evidence to show all areas of the proposed subdivision, which may involve soil or topographical conditions presenting hazards or requiring special precautions, have been identified by the applicant and the proposed uses of these areas are compatible with such conditions.
- 7. The applicant has provided evidence that adequate drainage improvements comply with these standards and regulations.



# Recommended Findings-of-Fact

- 8. The overall density of development within the proposed subdivision conforms to the zone district density allowances.
- 9. The proposed subdivision is compatible with the surrounding area, harmonious with the character of the neighborhood, not detrimental to the immediate area, not detrimental to the future development of the area, and not detrimental to the health, safety, or welfare of the inhabitants of the area and the County. The proposed subdivision has established an adequate level of compatibility by:
  - a. Incorporating natural physical features into the development design and providing sufficient open spaces considering the type and intensity of use;
  - b. Incorporating site planning techniques to foster the implementation of the County's plans, and encourage a land use pattern to support a balanced transportation system, including auto, bike, and pedestrian traffic, public or mass transit, and the cost-effective delivery of other services consistent with adopted plans, policies and regulations of the County;
  - c. Incorporating physical design features in the subdivision to provide a transition between the project and adjacent land uses through the provision of an attractive entryway, edges along public streets, architectural design, and appropriate height and bulk restrictions on structures;



# Recommended Findings-of-Fact

- d. Incorporating identified environmentally sensitive areas, including but not limited to, wetlands and wildlife corridors, into the project design; and
- e. Incorporating public facilities or infrastructure, or cash-in-lieu, reasonably related to the proposed subdivision so the proposed subdivision will not negatively impact the levels of service of the County services and facilities.



# Recommended Notes

- 1. The applicant shall comply with all building, zoning, fire, engineering, and health codes and regulations during the development of the subject site.
- 2. The preliminary plat approval shall expire on August 2, 2024, if a final plat application is not submitted to the Adams County Community and Economic Development Department.
- 3. A public land dedication fee for parks and schools shall be paid to Adams County prior to or with the final plat submittal. This fee shall be determined by the fee structure specified in Section 5-05 of the Adams County Development Standards and Regulations.
- 4. All utilities shall be located underground pursuant to the Adams County Development Standards and Regulations.





# COMMUNITY AND ECONOMIC DEVELOPMENT DEPARTMENT

CASE NO.: RCU2021-00023 CASE NAME: GCSA Event Center

# TABLE OF CONTENTS

# **EXHIBIT 1 – PC Staff Report**

# **EXHIBIT 2- Maps**

- 2.1 Aerial Map
- 2.2 Zoning Map
- 2.3 Future Land Use Map
- 2.4 Simple Map

# **EXHIBIT 3- Applicant Information**

- 3.1 Applicant Written Explanation
- 3.2 Applicant Site Plan

# **EXHIBIT 4- Referral Comments**

- 4.1 Referral Comments (Adams County Development Review Team)
- 4.2 Referral Comments (Tri-County Health Department (TCHD))
- 4.3 Referral Comments (Colorado Department of Public Health and Environment (CDPHE))
- 4.4 Referral Comments (Lumen)
- 4.5 Referral Comments (Regional Transportation District (RTD))
- 4.6 Referral Comments (Denver International Airport (DIA))

# **EXHIBIT 5- Public Comments**

- 5.1 Public Comment (Wood)
- 5.2 Public Comment (Davis)

# **EXHIBIT 6- Associated Case Materials**

- 6.1 Request for Comments
- 6.2 Public Hearing Notice
- 6.3 Newspaper Publication
- 6.4 Referral Agency Labels
- 6.5 Property Owner Labels
- 6.6 Certificate of Posting



# COMMUNITY AND ECONOMIC DEVELOPMENT DEPARTMENT STAFF REPORT

# **Board of County Commissioners**

**July 14, 2022** 

Case No.: <b>RCU2021-00023</b>	CASE NAME: GCSA Event Center
Owner's Name:	Llaricxe Aldana
Applicant's Name:	GCSA LLC
Applicant's Address:	6657 Imboden Rd, Watkins, CO 80137
Location of Request:	6539 Imboden Rd, Watkins, CO 80137
Nature of Request:	Conditional Use Permit to allow for the use of an Event Center in an Agricultural zone district.
Zone Districts:	Agriculture-3 (A-3)
Comprehensive Plan:	Mixed Use Industrial
Site Size:	Approximately 6 acres
Proposed Uses:	Indoor Commercial
Existing Use:	Residential
Hearing Date(s):	PC: July 14, 2022 / 6:00 p.m.
	BOCC: August 2, 2022 / 9:30 a.m.
Report Date:	July 26, 2022
Case Manager:	David DeBoskey and they
PC Recommendation:	APPROVAL with 8 Findings-of-Fact, 6 Conditions
	Precedent, 6 Conditions, and 9 Notes

# **SUMMARY OF APPLICATION**

# **Background**

The applicant, GCSA LLC, is requesting a Conditional Use Permit to allow for an Event Center, classified under an Indoor Commercial use, to be established on the subject property. The subject site is currently improved with a barn, which if this Conditional Use Permit is approved, would be where the Event Center would be located. No new buildings are proposed with this permit and the barn is the only existing structure on the property.

The applicant is applying for this Conditional Use Permit because they have received a code violation, and continue to receive violations, for operating an event center within the barn without a Conditional Use Permit and without a change in occupancy for the structure. Code Compliance has an on-going case with the applicant.

The proposed site plan includes the location of the existing barn, a landscape plan, and a proposed parking lot for eventgoers. As shown in the submitted site plan, the use will take place along the western portion of the lot where the barn is already located. While the entire lot is approximately 39.87 acres, this permit will only impact approximately six (6) acres. The remainder of the property will remain vacant but for an access road connecting the event center to Imboden Rd.

As part of the Conditional Use Permit application, the applicant submitted a landscape plan that demonstrates that buffering from the adjacent single-family homes and agricultural uses will be installed. Due to the adjacent uses and zones, according to Section 4-19-06-01 of the County's Development Standards and Regulations, the appropriate required landscape bufferyard (bufferyard C), requires a fifteen (15) foot minimum bufferyard width with two (2) trees per eighty (80) linear feet of lot line and a six (6) foot high sight obscuring fence or wall located on the interior line of the bufferyard. The applicant's landscape plan meets these bufferyard C standards.

The submitted landscape plan also details a parking plan. Section 4-13-04-03 of the County's Development Standards and Regulations necessitates there be one (1) parking space for each 40 square feet of gross floor area available for the accommodation of movable seats. The applicant has determined that 4,470 sq ft of the barn will accommodate movable seats, thus requiring 112 parking spaces. The applicant anticipates that the maximum number of event participants that the building will house will be 298 participants. However, that number is subject to change as building safety, when they evaluate the barn during the change of occupancy, will determine the maximum number of participants that could safely occupy the barn at one time. Additionally, the applicants have submitted a photometric lighting design plan to illustrate that the outdoor lighting will not permeate into neighboring lots or cause disturbances to neighboring uses. To mitigate dust spreading throughout neighboring properties, the applicant shall utilize recycled asphalt for the on-site driveway and all parking surfaces. The applicants have obtained a commercial well permit for water from the state and are working with Tri-County Health Department (TCHD) to obtain a Use Permit, as TCHD has no previous record of their on-site wastewater system.

Despite the applicant's demonstration of meeting certain aspects of the permit criteria, staff does have concerns. A critical consideration within staff's evaluation and a key component of the ongoing violations is that the barn is being, and has been, used for something it was not permitted for. The barn was explicitly permitted for agricultural use and not for commercial use. Staff does not know exactly when after the barn was built that the barn began being used commercially, but the history of violations document that they started prior to this Conditional Use Permit application. This change of use occurred without county review or inspection, which means no review took place to ensure that this commercial use adheres to county standards. Because this permit is solely for the permission of the use, a detailed building plan is not a criterion of

approval. However, if this permit is approved, county regulations require the application and approval of a change in occupancy; this change in occupancy will occur via a new building permit.

# **Site Characteristics:**

The subject property is located along Imboden Road, between E. 56<sup>th</sup> Avenue and E 72<sup>nd</sup> Avenue. It is approximately 39 acres and has had no history of use prior to the construction of the barn. The barn was permitted in 2020 and there are no other structures on the property. Adjacent properties to the north and south have existing single-family homes, and across the street to the east, the only structure is a farm utility building. The property to the west is vacant.

# **Development Standards and Regulations Requirements:**

The property is designated Agricultural-3 (A-3), which is intended to provide landholdings of 35 acres or greater for agriculture and pasturage. Per Section 3-07-01 of the Adams County Development Standards and Regulations, Event Center uses shall require a Conditional Use Permit in the A-3 zone district. Section 2-02-09-06 of the County's Development Standards and Regulations outlines the criteria for approval of a Conditional Use Permit. These include compliance with the County's Development Standards and Regulations, compatibility with the surrounding area, the request must be permitted in the zone district, and must address all off-site impacts. In addition, the proposed use is required to be harmonious with the character of the neighborhood, and must not be detrimental to the immediate area, or to the health, safety, or welfare of the inhabitants of the area and the County. The existing structure and fencing conform to all setback and height regulations within the A-3 zone district, as specified in Section 3-10-06 of the Development Standards and Regulations.

Additional performance standards exist for Indoor Commercial Recreation/Entertainment and Event Center as required by Section 4-09-02-12 and Section 4-09-02-12-03 of the County's Development Standards and Regulations. The applicant has agreed to conform to these standards through application submittals and addressed many of the off-site considerations within the proposed site plan and landscape plan.

# Future Land Use Designation and Goals of the Comprehensive Plan for the Area

The future land use (FLU) designation on the property is Mixed-Use Industrial Per Chapter 5 of the Adams County Colorado Air & Spaceport Subarea (CASP) plan. The purpose of the Mixed-Use Industrial FLU designation is to accommodate a range of employment-focused land uses, including light industrial, light- manufacturing, logistical, and civic uses. These areas also should accommodate heavier intensity employment areas, like industry hub and aerospace and innovation character areas. Typical lot characteristics of Mixed-Use Industrial include accessible transit infrastructure, a higher level of pedestrian-oriented street patterns, multimodal infrastructure, and active street levels. Such zoning intentions and designation characteristics signify that Mixed-Use Industrial is designed for industrial use with high levels of transportation accessibility for employees. While an Event Center is a commercial use that has employees, the use does not necessitate a high enough number of employees to satisfy the FLU designation criteria.

However, in the interim, this proposed use will not have long-term consequences or negative impacts on the realization of the FLU. According to Policy 19.3 of the Comprehensive Plan, new industrial, commercial, or governmental uses and facilities are discouraged until the requisite infrastructure to support those developments is built. Therefore, until this area of the county begins to develop as designated by the CASP sub area plan, this proposed use is compatible.

**Surrounding Zoning Designations and Existing Use Activity:** 

	<u> </u>	
Northwest	North	Northeast
A-3	A-3	A-3
Agricultural	Single-Family Residential	Agricultural
West	Subject Property	East
A-3	A-3	<b>A-3</b>
Agricultural	Agricultural	Agricultural
Southwest	South	Southeast
A-3	A-3	A-3
Agricultural	Single-Family Residential	Agricultural

# **Compatibility with the Surrounding Land Uses:**

The surrounding properties to the site are all zoned as A-3. The surrounding properties are all within unincorporated Adams County and are either vacant, used for agriculture, or developed with very low density single-family residential uses. The City of Aurora is within the larger vicinity, predominately west and south of the subject property. Both Denver International Airport and Colorado Air & Spaceport are within the larger vicinity, northwest and southwest, respectively. Provided the conditions of approval are met, the subject request can be compatible with the surrounding area. In addition, based upon the newness of the use and the history of violations, staff is recommending a two-year approval period to allow the applicant to demonstrate compliance with the permit conditions and County regulations.

# **Planning Commission Update:**

This case was heard at the Planning Commission (PC) hearing on July 14, 2022. The PC voted to recommend Approval (5-0) with 8 Findings-of-Fact, 6 Conditions Precedent, 6 Conditions, and 9 Notes to the applicant. The applicant was present at the hearing and had concerns with staff's recommendation of the length of the permit and the recommended condition that the permitted hours of operation be 7 am - 10 pm. The applicant desired the length of the permit to be for 3 years instead of 2 and the hours of operation to be 3 pm - 12 am instead of 7 am – 10 pm. PC disagreed with the applicant's request regarding the length of the permit. However, they did agree with the applicant's request regarding the condition concerning the hours of operation and changed that condition to reflect the newly recommended hours of operation: 3 pm - 12 am. One member of the public was in attendance and spoke at the meeting in opposition to the subject request citing concerns of road safety and littering. The PC expressed concerns about the applicant's code compliance history. Officer Moon, the Code Compliance officer assigned to the applicant's violations, spoke in depth about the applicant's compliance record. The PC also inquired about the letters of concern from Tri-County Health Department and Colorado Department of Public Health and Environment regarding the permitted water usage.

# **Staff Recommendation:**

Based upon the application submittals, the criteria for approval of a Conditional Use Permit, and a recent site visit, staff recommends approval of the request with 8 Findings-of-Fact, 6 Conditions Precedent, 6 Conditions, and 9 Notes.

# **RECOMMENDED FINDINGS-OF-FACT:**

- 1. The conditional use is permitted in the applicable zone district.
- 2. The conditional use is consistent with the purposes of these standards and regulations.
- 3. The conditional use will comply with the requirements of these standards and regulations, including but not limited to, all applicable performance standards.
- 4. The conditional use is compatible with the surrounding area, harmonious with the character of the neighborhood, not detrimental to the immediate area, not detrimental to the future development of the area, and not detrimental to the health, safety, or welfare of the inhabitants of the area and the County.
- 5. The conditional use permit has addressed all off-site impacts.
- 6. The site is suitable for the proposed conditional use including adequate usable space, adequate access, and absence of environmental constraints.
- 7. The site plan for the proposed conditional use will provide the most convenient and functional use of the lot including the parking scheme, traffic circulation, open space, fencing, screening, landscaping, signage, and lighting.
- 8. Sewer, water, storm water drainage, fire protection, police protection, and roads are to be available and adequate to serve the needs of the conditional use as designed and proposed.

# **Recommended Conditions Precedent:**

- 1. The applicant shall obtain a Use Permit from the Tri-County Health Department (TCHD) or other applicable health department to change the use on the property from residential to commercial as it applies to the on-site wastewater treatment system. All written requirements within an October 12, 2021 letter from TCHD shall be met.
- 2. The applicant shall obtain a change in occupancy for the barn prior to operating the event center.
- 3. The applicant shall obtain a letter of approval from the Bennett Fire Protection District as part of the building permit and change in occupancy permitting processes.
- 4. The applicant shall install all required landscaping and parking per the approved plans and receive a passing inspection or bond for the landscaping.
- 5. The applicant shall submit an engineering review application to receive formal approval of engineering reports and Civil Site Construction documents. All onsite and offsite civil improvements must be permitted, inspected, and approved by the Adams County Public Works Department prior to Certificate of Occupancy.
- 6. A "Notice to Proceed" will be issued upon the County receiving documentation from the applicant demonstrating that all Conditions Precedent have been met. Only when the applicant has received this notice, is the proposed use allowed conditionally.

# **Recommended Conditions of Approval:**

- 1. The Conditional Use Permit shall expire on August 2, 2024 (2 years).
- 2. All parking for participants shall be located on the subject property. All vehicle parking and drive lanes shall be on an approved surface, such as recycled asphalt.
- 3. Per the February 28, 2022 Colorado Department of Public Health and Environment (CDPHE) letter, the applicant shall track indoor water usage and event population at every event for a minimum of two years and provide a report of such data to the local health department on an annual basis. Should the data show that the wastewater flows exceed 2,000 GPD on the maximum monthly average flow, the TCHD permit terminates, and the OWTS becomes subject to review from the CDPHE.
- 4. The hours of operation are only permitted to be from 3 p.m -12 a.m.
- 5. Occupant load of the barn shall be determined at the time of building safety review and shall not be exceeded at any time.
- 6. The Conditional Use Permit shall only permit the subject use to occur within the 4,470 sq ft of the barn identified on the floor plan and within the roughly six acres shown the site plan. Any extension of space of the subject use within the larger lot and within the existing barn, which is approximately 39 acres and 13, 200 sq ft respectively, shall require an amendment to the conditional use permit.

# **Recommended Notes to the applicant:**

- 1. The Conditional Use Permit will expire on August 2, 2023, if the applicants do not apply for and receive a change in occupancy through a building permit issued by the County.
- 2. All applicable building, zoning, health, engineering, and fire codes shall be adhered to with this request.
- 3. Permanent roadway improvements related to traffic impacts generated by the use will need to be reevaluated with subsequent conditional use permits.
- 4. Additional drainage information may be required prior to building permit issuance.
- 5. All operations shall conform to the Indoor Commercial Recreation/Entertainment and Event Center performance standards, as required by Section 4-09-02-12 and Section 4-09-02-12-03 of the County's Development Standards.
- 6. The applicant shall not exceed the maximum sound pressure level allowed in A-3 zoning. Sound pressure levels are measured in decibels (db). The maximum allowed sound pressure levels in the A-3 zone district are the following: Daytime (7 am 10pm: 80db) and Nighttime (10pm 7am: 75db).
- 7. Any noise complaints received by the county shall be considered upon reevaluation of subsequent conditional use permits.
- 8. Per the February 28, 2022 CDPHE letter, if the event center includes a kitchen other than a warming kitchen, CDPHE will require an additional review of the OWTS capacity.
- 9. Per the February 28, 2022 CDPHE letter, if the event center includes a dishwasher, CDPHE will require an additional review of the OWTS capacity.

# **PUBLIC COMMENTS**

Notices Sent	Number of Responses
30	2

All property owners and addresses within one (1) mile of this request were notified of this application. As of writing this report, two (2) comments were received. One comment was concerned about road safety, noise, and trespassing from another site at another location. The other comment was in support of this permit.

# REFERRAL AGENCY COMMENTS

Staff sent the request to referral agencies and Tri-County Health Department (TCHD) and Colorado Department of Public Health and Environment (CDPHE) expressed concerns. Tri-County Health Department requires the applicant file for a Use Permit. A Use Permit is required because TCHD has no previous record of an On-Site Wastewater System (OWTS) on the site. Demonstration of a Use Permit is a Condition Precedent. Moreover, CDPHE has no large issues with the use and the current OWTS design capacity; but they are concerned about the OWTS design capacity should the applicants add additional kitchen equipment. They also require the applicant report indoor water usage and event population annually. Both organizations have expressed these concerns in letters to the applicant and staff has included both letters in this packet. Staff also has conditioned and made notes of each of these organizations' concerns within this permit. TCHD's concern is addressed in the first Condition Precedent and CDPHE's concerns are addressed and noted in Condition 3 and Notes 8 and 9 respectively.

Bennett Fire Protection District, while notified for comments, has not commented on this application. If the permit is approved, they will be notified again to review the structure during the building permit and change in occupancy process. Their input and approval must be obtained by the applicant prior to the use being established on the site.

The City of Aurora, which is located south of this property, did not respond to our request for comments, but the subject property is within the Future Growth Boundaries for the City. Staff is recommending a two-year approval on this application given the applicant's history of code violations, the future land use designation, the need for a change in occupancy, and the lack of commercial activity in the surrounding area.

# **Responding with Concerns:**

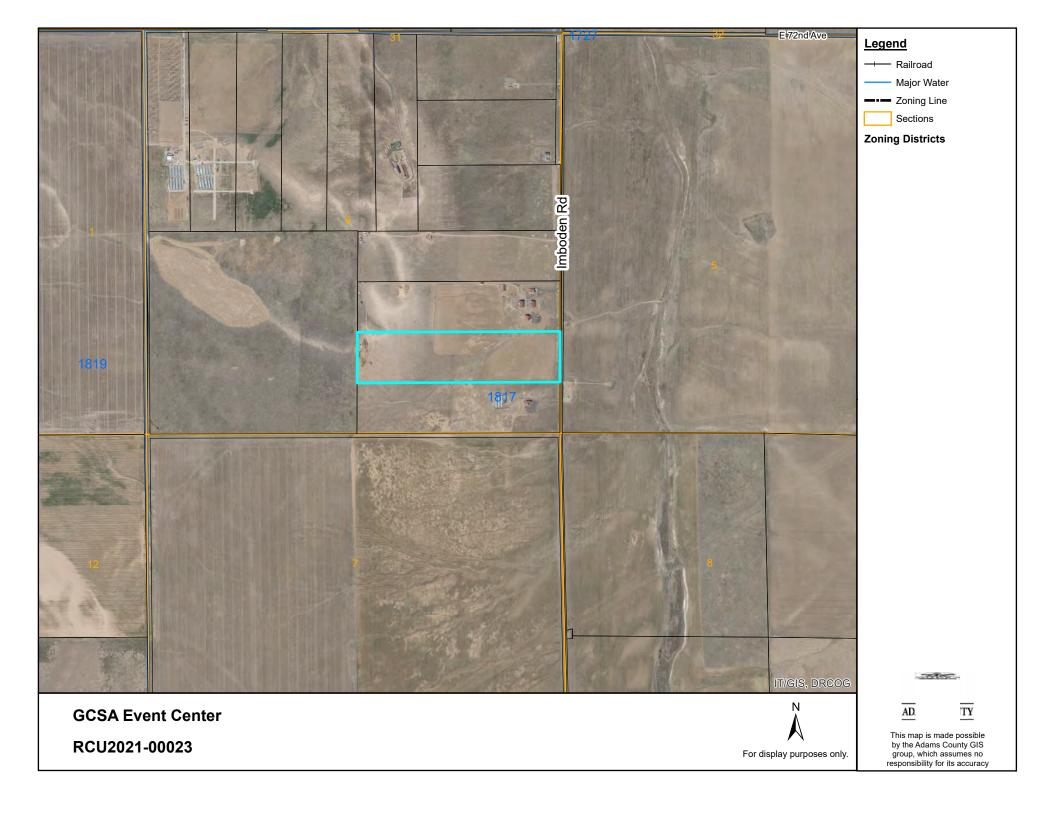
Tri-County Health Department Colorado Department of Public Health & Environment Adams County Code Compliance

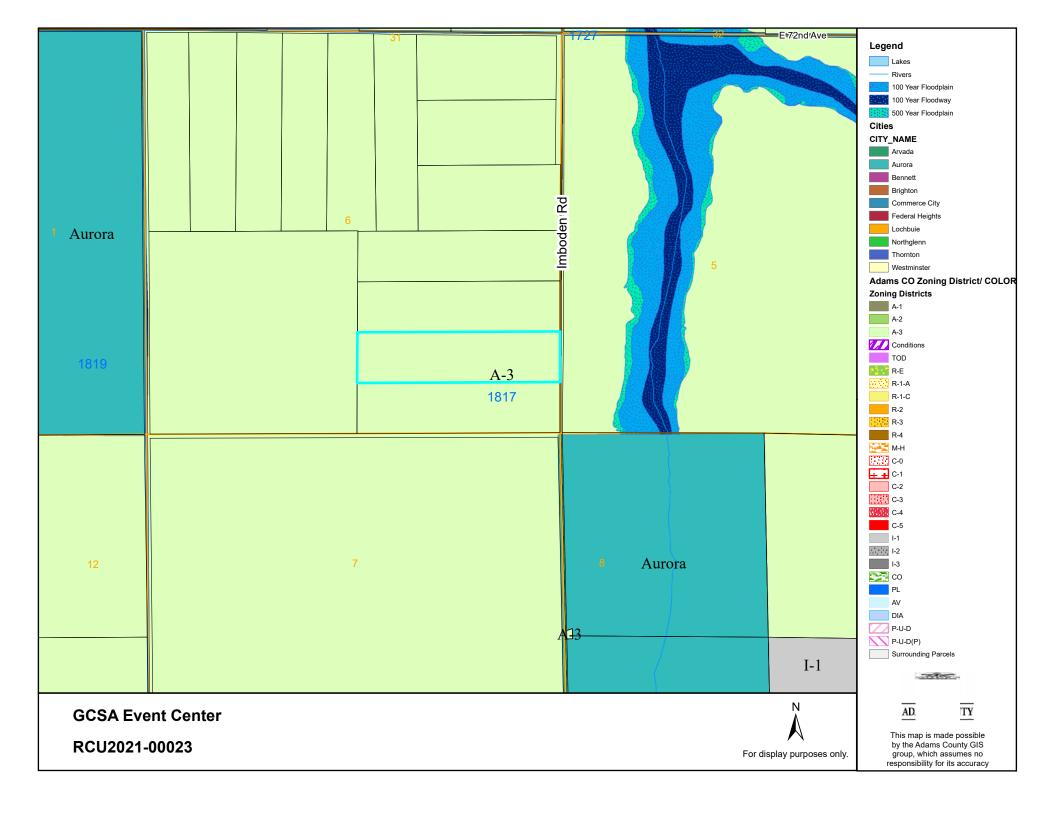
# **Responding without Concerns:**

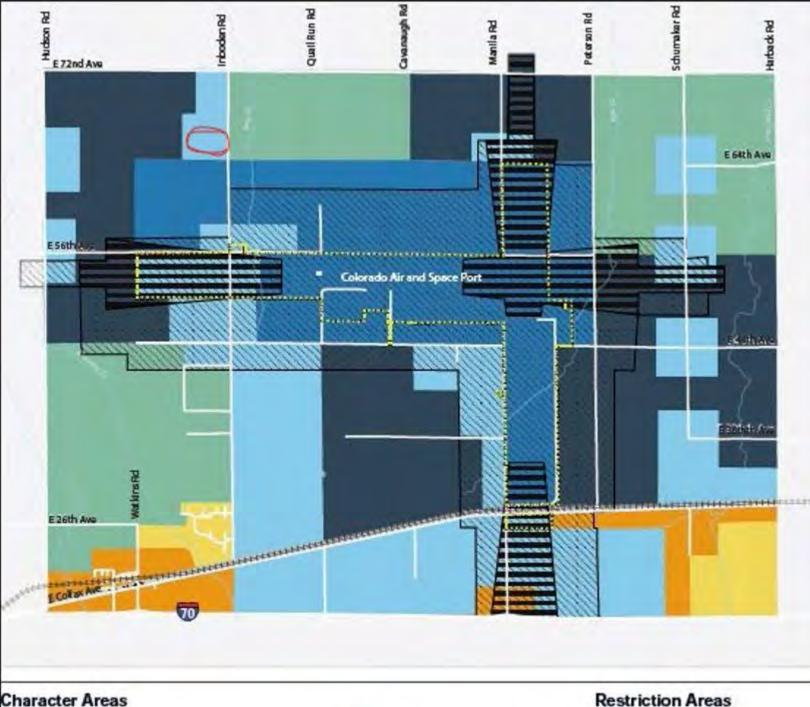
Adams County Sheriff
Colorado Department of Transportation Denver
International Airport Regional Transportation District
LUMEN

# Notified but not Responding / Considered a Favorable Response:

Bennet Fire Protection District
Century Link
City of Aurora
Colorado Division of Wildlife
Federal Aviation Administration
Public Service Company of Colorado - DBA Xcel Energy







# Industry Hub Aerospace and Innovation

Green Energy and Sustainable Agriculture

Mixed-Use Industrial Community Hub Neighborhood Residential

Restriction Area 2

Restriction Area 1



Adams County Community & Economic Development Department

# **Explanation of Request**

GCSA LLC (applicant/property owner) hereby files an application for a conditional use permit at the address of 6539 Imboden Rd Watkins CO 80137 which consists of 39.8780 acres to be used as 4470 sq ft Indoor Commercial and considered an Event Center. I do not plan to add any additional buildings' instead, I plan to use the existing barn for holding our events. The barn will be updated to code to serve its purpose.

# PROPOSAL:

The purpose of this application is to allow Indoor Commercial and considered an Event Center. The specific site uses include:

Electricity is currently powered by generators which have caused no problems. If the Adams County requires, I get permanent power, I have attached a letter that Xcel Energy that will provided service to the address.

The heat is provided by propane which is served by Roggen Elevator. See attached bills.

Once trash service is required it will be provided by Swims Disposal. As they service my home of 6657 Imboden Rd, Watkins CO 80137.

The preliminary driveway design was approved by the fire department on May 1, 2020.

The building permit was approved on July 8, 2020, with building permit number BDP20-1030.

The water is serviced by a well. See attached permit.

The sewer is maintained by septic system.

I would operate this year-round. There are peak and off-peak seasons. It will operate from 4p.m.-1 a.m. The capacity will be 299. I would host approximately 4 events per month. Also, note, I live South of the property and will be always able to surveillance the site. I have surveillance cameras on the property.

According to Adams County Development Standards and Regulations section 2-02-09-06: Item 1 per the Use Table in A-3 it is permitted with a Condition use permit, Item 2 and Item 3 falls under the future mixed-use development. Item 4 it is considered an accessory outbuilding barn that is found in the A3 zoning, and it is not detrimental to the future development of the area, and not detriment to the health, safety, or welfare of the inhabitants of the area and County. We will not be producing any kind of pollutants that will harm the harvest.

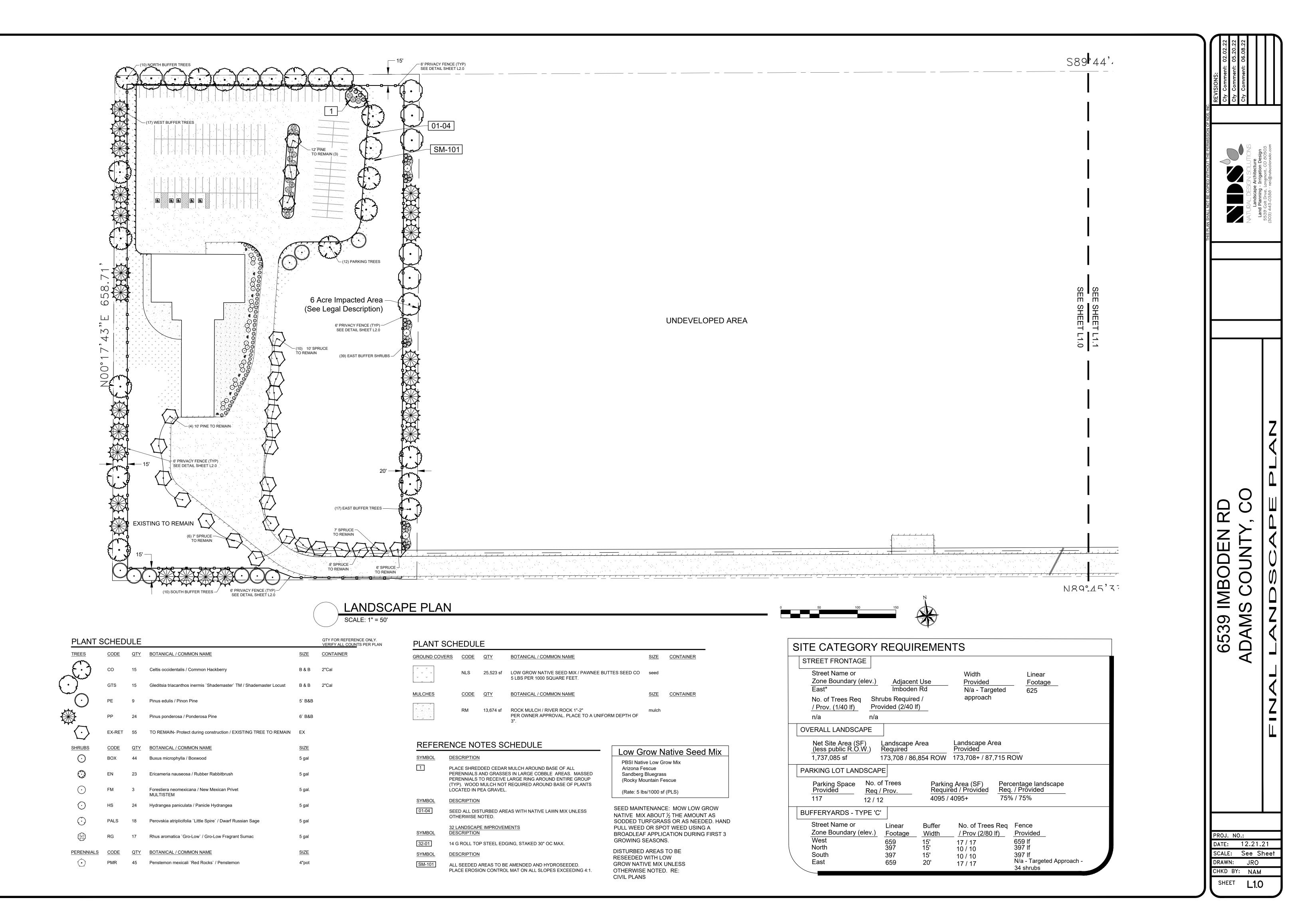
Item 5 all off-site impacts have been addressed.

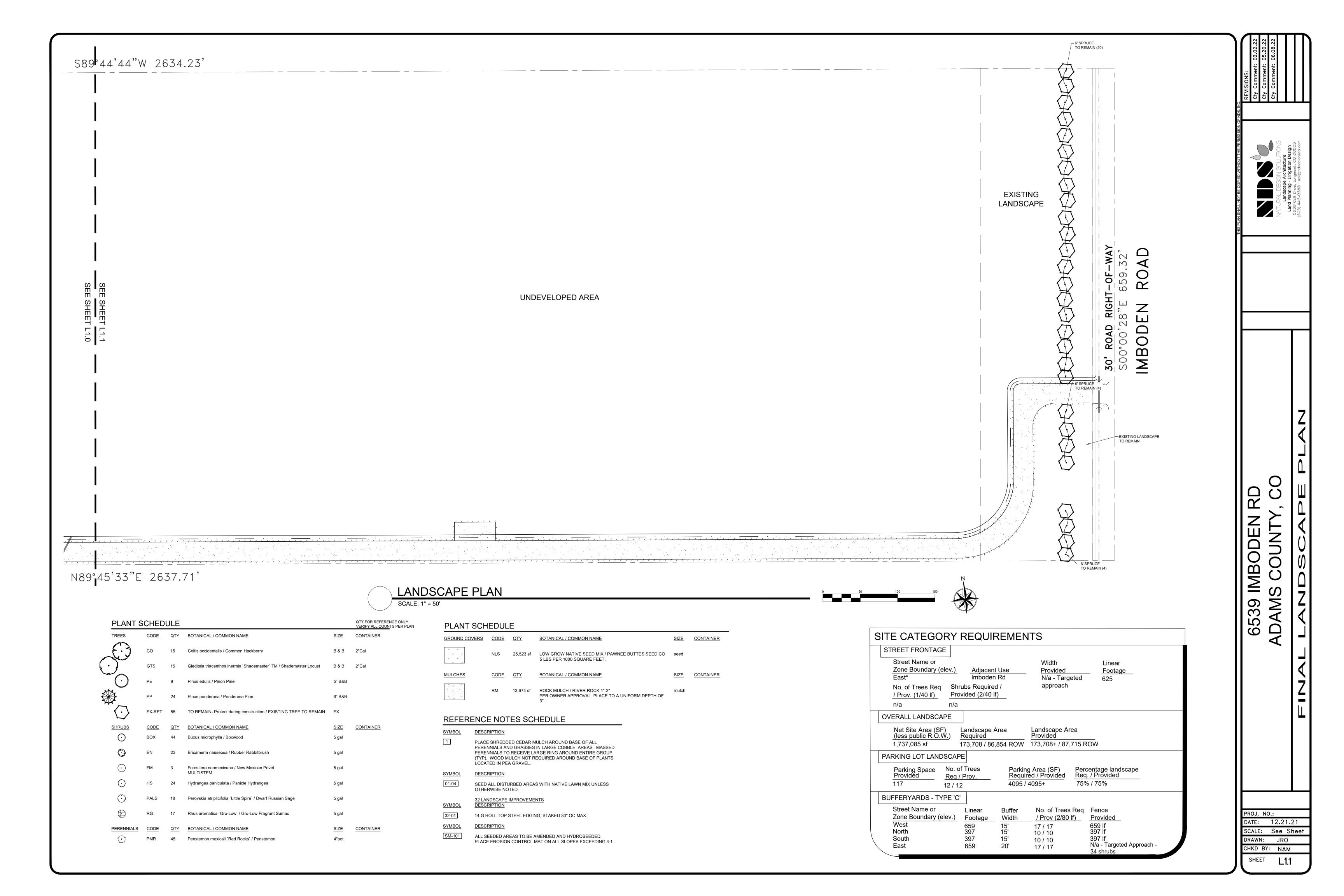
Item 6 the site is suitable for the conditional use including adequate usable space, adequate access, and absence of environmental constraints. It is 40 acres; the access is of Imboden Road, and it is about 4500 square feet from Imboden Rd which sits on top of the hill.

Item 7 the site plan for the proposed conditional use will provide the most convenient and functional use of the lot including the parkin scheme, traffic circulation, open space, fencing, screening, landscaping, signage, and lighting.

Item 8 Sewer, water, storm water drainage, fire protection, police protection, and roads are to be available and adequate to serve the needs of the conditional use as designed and proposed.

According to Adams County Development Standards and Regulations section 4-09-02-12, item 1 is not applicable as I am not near a school property. Item 2 I will abide by and have no outdoor storage. Item 3 I will abide and have the garbage area screened by 6-foot-high fence made of wood. Item 4 all our activities will be held indoor nothing outside. Item 5 I will abide by maintain an adult manager during the hours of operation. Item 6 I understand that if I become a nuisance, I will get a ticket, but I pledge to not cause any nuisance. All our surrounding neighbors our vacant land except for an occupied single family dwelling South of us. Who is in favor of our Conditional Use Permit but was unable to make the neighborhood meeting.





# **GENERAL NOTES**

- (Note: All references to "Contractor" are specific to "Landscape Contractor" unless notified as "General or other type of Contractor")
- CONTRACTOR IS RESPONSIBLE FOR VERIFYING QUANTITIES OF MATERIALS NEEDED TO COMPLETE THIS PLAN IN THE FIELD. NOTIFY LANDSCAPE ARCHITECT OF ANY DISCREPANCIES BETWEEN THE DRAWINGS AND CONDITIONS IN THE FIELD. SUBSTITUTIONS OF PLANT MATERIAL ARE NOT ALLOWED WITHOUT APPROVAL FROM LANDSCAPE ARCHITECT GIVEN PRIOR TO INSTALLATION. GRAPHIC QTY'S. PREVAIL OVER WRITTEN QTY'S. PRIOR TO COMMENCEMENT OF WORK THE LANDSCAPE CONTRACTOR SHALL CONTACT OWNERS REPRESENTATIVE FOR SPECIFIC INSTRUCTIONS RELEVANT TO THE SEQUENCING AND SCOPE OF WORK
- 2. CONTRACTOR IS RESPONSIBLE FOR INSTALLING ALL LANDSCAPE SHOWN ON THIS PLAN. ANY DEFICIENCIES OR DEVIATIONS FROM THIS PLAN ARE TO BE APPROVED BY OWNER'S REPRESENTATIVE OR LANDSCAPE ARCHITECT. ANY CHANGES FROM THE APPROVED PLANS MAY REQUIRE APPROVAL FROM THE CITY OR COUNTY PLANNING DEPARTMENTS. LANDSCAPE CONTRACTOR TO PROVIDE ALL LABOR AND MATERIALS NECESSARY TO FURNISH SCOPE OF WORK AS SHOWN PER PLAN.
- 3. EXISTING TOPSOIL IS TO BE STOCKPILED AND USED TO ESTABLISH FINAL GRADES WITHIN LANDSCAPE AREAS. ALL STOCKPILED SOIL MUST BE CLEAR OF WEEDS, ROCKS AND DEBRIS BEFORE REUSE. ALL BERMED PLANTING BEDS TO BE CREATED WITH IMPORTED TOPSOIL.
- GENERAL CONTRACTOR TO RE-SPREAD STOCKPILED SOIL AND ESTABLISH ROUGH GRADE CONDITIONS TO THE FOLLOWING SPECIFICATIONS:
- A. 1" BELOW CURB FOR ALL SEEDED AREAS.
- B. 2.5" BELOW CURB FOR ALL SODDED AREAS. C. 4" BELOW CURB FOR ALL PLANTING, ROCK AND MULCH BEDS.
- CONTRACTOR TO TILL PARKING LOT ISLANDS TO A DEPTH OF 30".
- 6. AMEND ALL PLANTING BEDS WITH CLASS 1 COMPOST. APPLY AT RATE OF 3 CYDS. PER 1000 SQUARE FEET TO ALL PLANTING BEDS AND MANICURED LAWN AREAS, AND 2 CYDS. PER 1000 SQUARE FEET FOR SEEDED AREAS. TILL, MIXING THOROUGHLY, INTO THE UPPER 8" OF SOIL.
- FINE GRADE TO BE ESTABLISHED BY LANDSCAPE CONTRACTOR. FINE GRADE SHALL BE FREE OF ROCKS AND DEBRIS. FINE GRADE IN SEED AREAS SHALL BE FREE FROM ROCKS AND DEBRIS 5" AND GREATER. FINE GRADE IN SODDED AREAS SHALL BE FREE FROM ROCKS AND DEBRIS 1/4"AND GREATER. CONTRACTOR TO REPORT ANY POOR DRAINAGE CONDITIONS PRIOR TO CONSTRUCTION.
- CONTRACTOR IS TO PROVIDE VERIFICATION THAT ALL SOD AND SEED IS OF THE SPECIES SHOWN ON THIS PLAN. NO SUBSTITUTIONS WILL BE ALLOWED. SOD TO BE LAID WITH TIGHT STAGGERED EDGES AND BE ROLLED AFTER INSTALLATION. SEEDED AREAS CANNOT BE SUBSTITUTED WITH SOD.
- MULCHS: ALL PLANTING BEDS THAT CALL FOR WOOD MULCH TO RECEIVE 4" ORGANIC SHREDDED BARK MULCH. SHREDDED MULCH IS TO BE OF FIBROUS MATERIAL, NOT CHIPS OR CHUNKS. NO FABRIC IS TO BE PLACED UNDER WOOD/ORGANIC MULCH. ALL MULCHED BEDS ARE TO BE SPRAYED WITH WATER AFTER INSTALLATION TO HELP MULCH TO MAT

ALL AREAS THAT CALL FOR COBBLE/ROCK MULCH TO RECEIVE MIN. 3" DEPTH, UNLESS NOTED OTHERWISE.

TREES IN COBBLE/ROCK MULCH, SOD AND SEEDED AREAS TO RECEIVE 4' DIAMETER OF WOOD MULCH RING, 3" DEEP, SHRUBS AND GROUNDCOVERS IN COBBLE/ROCK MULCH SOD AND SEEDED AREAS TO RECEIVE A WOOD MULCH RING AT 2X DIAMETER OF ROOT BALL, 3" DEPTH. NO FABRIC UNDERLAYMENT TO BE PLACED UNDER ROCK OR WOOD

19. CONTRACTOR IS TO PROVIDE A ONE YEAR WARRANTY ON ALL PLANT MATERIAL, TURF, IRRIGATION COMPONENTS, AND WORKMANSHIP. REPLACEMENT PLANT MATERIALS SHALL BE OF THE SAME SPECIES AND SIZE AS THE DECAYED OR DEAD PLANT MATERIAL. WARRANTY IS VOID IF PLANT MATERIAL ARE UNDER OR OVER-WATERED/FERTILIZED, DAMAGED BY VANDALISM OR NEGLECTED BY OWNER AFTER FINAL MAINTENANCE PERIOD AND FINAL ACCEPTANCE IS PROVIDED.

REMOVE ALL TREE STAKING MATERIALS AT END OF WARRANTY, PRIOR TO FINAL ACCEPTANCE

- 10. SEED MIX INSTALLATION: CONTRACTOR TO DRILL SEED WITH BRILLION TYPE APPLICATOR AND APPLY 'SOIL GUARD' BONDED FIBER MATRIX (BFM), WHERE INDICATED PER PLAN AND SCHEDULES. APPLY SEED IN TWO DIRECTIONS (PERPENDICULAR OF THE OTHER) ADD SOIL GUARD BFM FOR DRILL SEEDING WHERE NOTED PER PLAN AND ON ALL SLOPES 5:1 TO 3:1. FOR AREAS WITH 3:1 SLOPES OR GREATER CONTRACTOR TO USE SOIL GUARD APPLICATION ONLY (IN LIEU OF HYDROMULCH) CONTRACTOR TO SPOT SEED NON-GERMINATING AREAS (3) MONTHS AFTER INITIAL SEED APPLICATION. CONTRACTOR TO RE-SEED ALL BARE AREAS (6"x6") AND GREATER AFTER (6) MONTHS FROM SEED GERMINATION OR AT THE BEGINNING OF THE FOLLOWING GROWING SEASON. PRIOR TO THE 11-MONTH WARRANTY INSPECTION RE-APPLY SOIL GUARD AND SEED MIX TO ALL BARE AREAS (6"x6" OR GREATER) AND TO ALL BARE AREAS (4"x4" OR GREATER) ON ALL SLOPES 3:1 AND
- GREATER REMOVED DEAD TWIGS AND BRANCHES FROM ALL NEW AND EXISTING PLANT MATERIAL IN A MANNER THAT DOES NOT CHANGE THE NATURAL HABIT OF THE PLANT MATERIAL. SCARES OF 1" OR MORE SHALL BE PAINTED WITH ORGANIC TREE PAINT. CENTRAL LEADERS SHALL NOT BE REMOVED AT ANY TIME. NEWLY PLANTED TREES WITHOUT CENTRAL LEADERS WILL BE REJECTED.
- 12. CONTRACTOR TO APPLY FERTILIZER IN SPRING & LATE SEPTEMBER. WATER THOROUGHLY AFTER APPLICATION OF FERTILIZERS.
- ALL SEEDED AND SODDED AREAS TO HAVE RECOMMEND FERTILIZER APPLICATIONS ADDED ONCE IN MID TO LATE JUNE AND ONCE IN LATE SEPTEMBER. WATER THOROUGHLY AFTER APPLICATION OF
- 13. ALL PLANT MATERIALS AND UTILITIES ARE SHOWN AT AN APPROXIMATE LOCATIONS. THE CONTRACTOR MAY NEED TO ADJUST LOCATIONS OF PLANT MATERIAL TO ADHERE TO SPECIFIC ON-SITE CONDITIONS AND CODE REQUIREMENTS. ALL TREES AND SHRUBS TO BE PLACES AT 2' MINIMUM BACK OF CURB. CONTRACTOR TO CALL FOR UTILITY LOCATES BEFORE PLANTING (TYP.) 1-800-922-1987, OR CALL 811 BEFORE YOU DIG!
- 14. STEEL EDGING TO BE USED TO SEPARATE ALL TURF AND/OR SEEDED AREAS FROM PLANTING BEDS. USE PERFORATED EDGING SEGMENTS TO OBTAIN POSITIVE DRAINAGE FOR ALL DRAINAGE SWALES OR AREAS OF STANDING WATER.
- 15. CONTRACTOR TO PROVIDE COBBLE & UNDERLAYMENT FOR BUILDING DRAINS AND SWALES THROUGH LANDSCAPED AREAS.
- 16. ALL REQUIRED LANDSCAPING TO BE INSTALLED PRIOR TO ISSUANCE OF THE CERTIFICATE OF OCCUPANCY.
- 17. ALL NURSERY STOCK TO CONFORM TO THE AMERICAN STANDARD FOR NURSERY STOCK (ANSI z60.1) AND THE COLORADO NURSERY ACT.
- 18. CONTRACTOR IS RESPONSIBLE FOR CONTACTING LANDSCAPE ARCHITECT FOR ALL REQUIRED INSPECTIONS. PROVIDE AT LEAST 48 HOURS NOTICE TO SCHEDULE AN INSPECTION. REQUIRED INSPECTIONS INCLUDE A LANDSCAPE LAYOUT AND PLANT MATERIAL VERIFICATION AND PLACEMENT INSPECTION, IRRIGATION MAIN LINE INSPECTION, LANDSCAPE AND IRRIGATION PUNCH LIST INSPECTION, AND A LANDSCAPE AND IRRIGATION FINAL INSPECTION.
- 20. MAINTENANCE: THE OWNER OF THIS PROPERTY AND ANY FUTURE OWNERS SHALL BE RESPONSIBLE FOR THE PROPER LANDSCAPE AND IRRIGATION MAINTENANCE OF THIS SITE AND ANY RIGHT OF WAY AREAS BETWEEN THE CURB AND PROPERTY LINES OF THIS SITE. MAINTENANCE OF THIS SITE INCLUDES, BUT IS NOT LIMITED TO, IRRIGATION INSPECTIONS AND ADJUSTMENTS. IRRIGATION SYSTEM SHUT DOWN AND START UP, IRRIGATION LEAK REPAIR, LANDSCAPE WEEDING, MOWING, SEEDING, FERTILIZATION, WOOD MULCH AND ROCK COVER REPLACEMENT, PRUNING, AND PLANT MATERIAL REPLACEMENT (INCLUDING ANNUAL BEDS). ALL MAINTENANCE SHOULD BE IN ACCORDANCE WITH STANDARDS SPECIFIED WITHIN THE "ALCC SPECIFICATIONS HANDBOOK" REVISED EDITION- 1996. OWNER SHOULD CONTACT LANDSCAPE CONTRACTOR OR LANDSCAPE ARCHITECT REGARDING ANY QUESTIONS RELATING TO THE LANDSCAPE OR IRRIGATION MAINTENANCE OF THIS SITE.

4. KEEP PLANTS MOIST AND SHADED UNTIL PLANTING.

9. DEEP WATER ALL PLANTS AT TIME OF PLANTING.

5. DO NOT FERTILIZE FOR AT LEAST ONE GROWING SEASON.

6. AMENDED BACKFILL SHALL BE AS STATED ON THIS SHEET.

WHENEVER POSSIBLE

# **PLAN NOTES:**

- DEVELOPER WILL INSTALL ALL PRIVACY FENCING, TREES AND IRRIGATION IN THE LANDSCAPE BUFFERS. LANDSCAPE BUFFERS WILL BE OWNED AND MAINTAINED BY A COMMON OWNERS ASSOCIATION. FENCING, LANDSCAPING AND IRRIGATION ON THE INDIVIDUAL LOTS WILL BE THE RESPONSIBILITY EACH LAND OWNER AS THE LOTS ARE **DEVELOPED**.
- NO SUBSTITUTIONS WITHOUT PREVIOUS APPROVAL OF LANDSCAPE ARCHITECT. UNAPPROVED DEVIATIONS FROM THIS PLAN WILL BE RECTIFIED AT CONTRACTORS EXPENSE. THIS INCLUDES DEVIATIONS OF CULTIVARS FROM THOSE PROPOSED. SEE NOTE #11 FOR ID TAG RETENTION REQUIREMENTS.
- 3. CONTRACTOR TO PROVIDE ANALYSIS OF ANY AMENDMENTS PROPOSED FOR PLANTING AREAS PRIOR TO INSTALLATION OF SUCH MATERIALS.
- 4. CONTRACTOR TO PROVIDE RECEIPTS TO LANDSCAPE ARCHITECT FOR ALL SEEDING PROPOSED ON SITE, PRIOR TO INSTALLATION OF SEEDING MATERIALS.
- 5. NO FABRIC UNDER WOOD MULCH IN ANY AREAS. ALL PLANTS IN ROCK MULCH AREAS TO RECEIVE SHREDDED CEDAR MULCH RINGS. MASSING SHALL HAVE CONTINUOUS
- 6. ALL EMITTERS TO BE PLACED AT THE APPROPRIATE LOCATIONS. ALL EMITTERS TO USE MICRO TUBING, STAKES, AND BUG CAPS.
- SEE LANDSCAPE DETAILS SHEET FOR ADDITIONAL NOTES AND DETAILS.

SHREDDED MULCH BANDS. SEE DETAILS SHEET L2.0.

8. RETAIN 10% OF ALL PLANT TAGS PER SPECIES FOR DURATION OF WARRANTY PERIOD.

ALL TURF AREAS TO BE IRRIGATED WITH AN AUTOMATIC POP-UP SPRINKLER SYSTEM. ALL SHRUBS BEDS TO BE IRRIGATED WITH AUTOMATIC DRIP IRRIGATION SYSTEM. THE IRRIGATION SYSTEM IS TO BE ADJUSTED TO MEET THE NEEDS OF INDIVIDUAL PLANT MATERIAL.

IRRIGATION SYSTEM TO BE ADJUSTED AS NEEDED FOR PLANT ESTABLISHMENT FOR A PERIOD OF AT LEAST ONE (1) YEAR.

ADJUSTMENTS TO BE MADE AFTER ESTABLISHMENT BASED ON SPECIFIC PLANT REQUIREMENTS. SEE SUGGESTED RUN TIMES PROVIDED WITHIN THESE

DESIGN OF IRRIGATION SYSTEMS TO MEET OR EXCEED LOCAL REQUIREMENTS AND INDUSTRY STANDARDS. CONSTRUCTION DOCUMENTS SUITABLE FOR DEVELOPMENT COORDINATION TO BE PROVIDED.

IRRIGATION SYSTEM TO BE DESIGNED USING APPROPRIATE COMPONENTS FOR PLANT MATERIAL, AND WILL INCLUDE A SMART ET CONTROLLER AND RAIN SENSOR.

# EXISTING VEGETATION (all ex. vegetation to remain unless noted to be removed) CLEAR OF DEBRIS AND AND FILL - CONSTRUCTION FENCING - WOOD LATH ALL PRUNING AND/OR ROOT DISTURBANCE TO BE SUPERVISED AND/OR PERFORMED BY A SERVICE LICENSED BY THE CITY FORESTER. - CRZ - CRITICAL ROOT ZONE

- NO DISTURBANCE IN CRZ

STREET OR NEIGHBOR SIDE

1X8 SOLID SHEAVING.

— (3) 2x6 RAILS

CENTER 1X8

AT POST.

FINISHED GRADE

Use trees spade to relocate trees. Preserve the rootball and existing roots. Deep water for three months, provide drip irrigation thereafter

# **EXISTING TREE PROTECTION DIRECTIONS:**

# PROTECTIVE FENCING:

FOUR FEET HEIGHT PROTECTIVE FENCING IS TO BE INSTALLED AROUND THE EXISTING TREES TO REMAIN PRIOR TO CONSTRUCTION ON THIS SITE. CONTRACTOR IS TO TAKE PRECAUTIONS TO ENSURE THAT EXISTING ROOTS AND LIMBS ARE NOT DAMAGED DURING EXCAVATION ADJACENT TO TREES. FENCING IS TO BE INSTALLED BELOW THE EDGE OF THE CANOPY OF THE EXISTING TREES TO REMAIN. FENCING IS TO REMAIN IN PLACE FOR THE DURATION OF CONSTRUCTION.

IF ROOT PRUNING IS NECESSARY FOR GRADING, EXCAVATING, OR INSTALLATION OF IRRIGATION SYSTEM, ALL ROOT PRUNING IS TO TAKE PLACE OUTSIDE OF THE PROTECTIVE FENCING AROUND EACH TREE. CONTRACTOR IS TO TRENCH 12" AWAY FROM PROTECTIVE FENCING. ANY ROOTS LARGER THAN 2" ARE TO BE SAW CUT. CONTRACTOR IS TO HAND DIG ANY TRENCHES AND SAW CUT ANY INTERFERING ROOTS INSIDE THE PROTECTIVE FENCE AREAS.

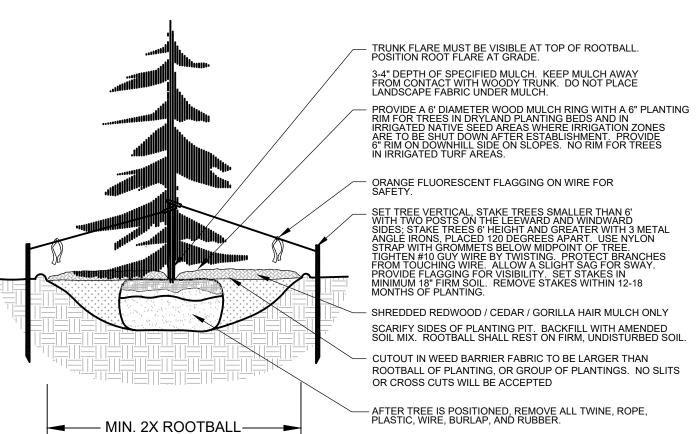
# WATERING, MULCHING, AND FERTILIZATION:

PRIOR TO CONSTRUCTION CONTRACTOR IS TO PLACE A 4" DEPTH OF WOOD CHIPS OR MULCH INSIDE THE PROTECTIVE FENCING OF EXISTING TREES TO REMAIN. CONTRACTOR IS TO PROVIDE REGULAR DEEP WATERING TO ALL EXISTING TREES TO REMAIN THROUGHOUT CONSTRUCTION. DURING CONSTRUCTION A SLOW-RELEASE NITROGREN FERTILIZER IS TO BE APPLIED AROUND THE BASE OF EACH TREE AT A RATE OF 2 LBS. PER 1000 S.F. (USE DRIP LINE OF TREE TO CALCULATE SQUARE FOOTAGE).



EXISTING TREE PROTECTION DETAIL

- 1. DO NOT REMOVE OR CUT LEADER.
- 2 PRUNE ONLY DEAD OR BROKEN BRANCHES IMMEDIATELY PRIOR TO PLANTING. 3. DO NOT REMOVE ANY DOUBLE LEADER, UNLESS OTHERWISE DIRECTED BY OWNERS REPRESENTATIVE.
- 4. KEEP PLANTS MOIST AND SHADED UNTIL PLANTING.
- 5. AMENDED BACKFILL SHALL BE AS STATED ON THIS SHEET 6. MARK THE NORTH SIDE OF TREE IN THE NURSERY, AND ROTATE TREE TO FACE NORTH AT THE SITE
- 7. PINE AND SPRUCE TREES TO BE SPRAYED FOR IPS BARK BEETLE PRIOR TO PLANTING. COORDINATE WITH
- FOR CURRENT INSECT AND DISEASE RECOMMENDATIONS PRIOR TO PLANTING.
- 8. ALL TREES TO BE DEEP WATERED AT TIME OF PLANTING.



**EVERGREEN TREE PLANTING DETAIL** NOT TO SCALE

REMOVE TWINE FROM BRANCHES ON TREES TIED UP FOR SHIPPING. SPRAY WITH WILT PRUF OR EQUAL (IF LEAFED OUT). ORANGE FLUORESCENT FLAGGING ON WIRE FOR SAFETY. SET TREE VERTICAL, STAKE UP TO 3" CALIPER TREES WITH TWO POSTS ON THE LEEWARD AND WINDWARD SIDES; STAKE TREES OVER 3" CALIPER WITH 3 EVENLY SPACED POSTS. USE NYLON STRAP WITH GROMMETS BELOW MIDPOINT OF TREE. TIGHTEN #10 GUY WIRE BY TWISTING. PROTECT BRANCHES FROM TOUCHING WIRE. ALLOW A SLIGHT SAG FOR SWAY. PROVIDE FLAGGING TAPE WITH MINIMUM 6" DANGLING. SET STAKES IN MINIMUM 18" FIRM SOIL. REMOVE STAKES WITHIN 12-18 MONTHS OF PLANTING.

1. MARK THE NORTH SIDE OF TREE IN THE NURSERY, AND ROTATE TREE TO FACE NORTH AT THE SITE

2. AT TIME OF PLANTING, DO NOT REMOVE OR CUT LEADER AND PRUNE ONLY DEAD OR BROKEN BRANCHES, CROSS

3. STRUCTURAL PRUNING SHOULD NOT BEGIN UNTIL AFTER ESTABLISHMENT PERIOD, USUALLY TWO GROWING

7. WRAP TRUNK ON EXPOSED SITES AND SPECIES WITH THIN BARK. USE ELECTRICAL OR DUCT TAPE, NOT TWINE.

8. COORDINATE WITH CITY FORESTRY FOR CURRENT INSECT AND DISEASE RECOMMENDATIONS PRIOR TO

OVER BRANCHES, AND WEAK OR NARROW CROTCHES. SOME INTERIOR TWIGS AND LATERAL BRANCHES MAY BE PRUNED. HOWEVER, DO NOT REMOVE THE TERMINAL BUDS OF BRANCHES THAT EXTEND TO THE EDGE OF THE

TRUNK FLARE MUST BE VISIBLE AT TOP OF ROOTBALL. POSITION ROOT FLARE AT GRADE. SHREDDED REDWOOD / CEDAR / GORILLA HAIR MULCH ONLY SPECIFIED WOOD MULCH. PROVIDE A 6' DIAMETER

3-4" DEPTH OF SPECIFIED WOOD MULCH. PROVIDE A 6 DIAME WOOD MULCH RING AND 6" PLANTING RIM FOR TREES IN DRYLAND PLANTING BEDS AND IN IRRIGATED NATIVE SEED AREAS WHERE IRRIGATION ZONES ARE TO BE SHUT DOWN AFTER ESTABLISHMENT. PROVIDE SAUCER ON DOWNHILL SIDE ON SLOPES. KEEP MULCH AWAY FROM CONTACT WITH WOODY TRUNK. DO NOT PLACE FABRIC UNDER MULCH. NO RIM FOR TREES LOCATED IN TURF AREAS. CUTOUT IN WEED BARRIER FABRIC TO BE LARGER THAN ROOTBALL OF PLANTING, OR GROUP OF PLANTINGS. NO SLITS OR CROSS CUTS WILL BE ACCEPTED SCARIFY SIDES OF PLANTING PIT. BACKFILL WITH AMENDED SOIL MIX. ROOTBALL SHALL REST ON FIRM, UNDISTURBED SOIL. AFTER TREE IS POSITIONED, REMOVE ALL TWINE, ROPE, PLASTIC, WIRE, BURLAP, AND RUBBER.

> DECIDUOUS TREE PLANTING DETAIL L2.0

MIN. 2X ROOTBALL

SET SHRUBS VERTICAL. SHRUB SPACING AS PER PLANS. LAYOUT VARIES. FINISHED GRADE OF SHRUB BED TO BE 2" BELOW ADJACENT FINISH GRADE AT EDGE TO HOLD MULCH. PLANT TOP OF ROOTBALL AT GRADE. SHREDDED REDWOOD / CEDAR / GORILLA HAIR MULCH ONLY 3-4" SPECIFIED ORGANIC MULCH. PROVIDE 6" PLANTING RIM FOR SHRUBS NOT IN PLANTING BED. PROVIDE SAUCER ON DOWNHILL SIDE ON SLOPES. NO PLANTING RIM FOR SHRUBS IN PLANTING BED. KEEP MULCH AWAY FROM CONTACT WITH WOODY TRUNK. CUTOUT IN WEED BARRIER FABRIC TO BE LARGER THAN ROOTBALL OF PLANTING, OR GROUP OF PLANTINGS. NO SLITS OR CROSS CUTS WILL BE ACCEPTED SCARIFY SIDES OF PLANTING PIT. BACKFILL WITH AMENDED SOIL MIX. ROOTBALL SHALL REST ON FIRM, UNDISTURBED SOIL. REMOVE ALL PACKAGING MATERIAL. FOR POT BOUND PLANTS ONLY: MAKE 4-5 VERTICAL CUTS IN ROOTBALL 1" DEEP. PLANT IMMEDIATELY. FOR ROOT BIND AT BOTTOM OF BALL: SPLIT ROOTBALL VERTICALLY FROM BOTTOM HALFWAY TO TOP. SPREAD THE TWO HALVES OVER A MOUND OF SOIL IN THE PLANTING HOLE.

SHRUB PLANTING DETAIL NOT TO SCALE

14" O.C. 14" O.C. 6X6 POST BEYOND. (Max. 8' O.C.) 2X6 TOP RAIL. 1X8 SOLID SHEAVING BEYOND.

\_\_\_\_ 1X8 SHEAVING

**HOUSE SIDE** 

TYPICAL 1/8 SPACED SHEAVING.

TYPICAL 2X2 SPACED

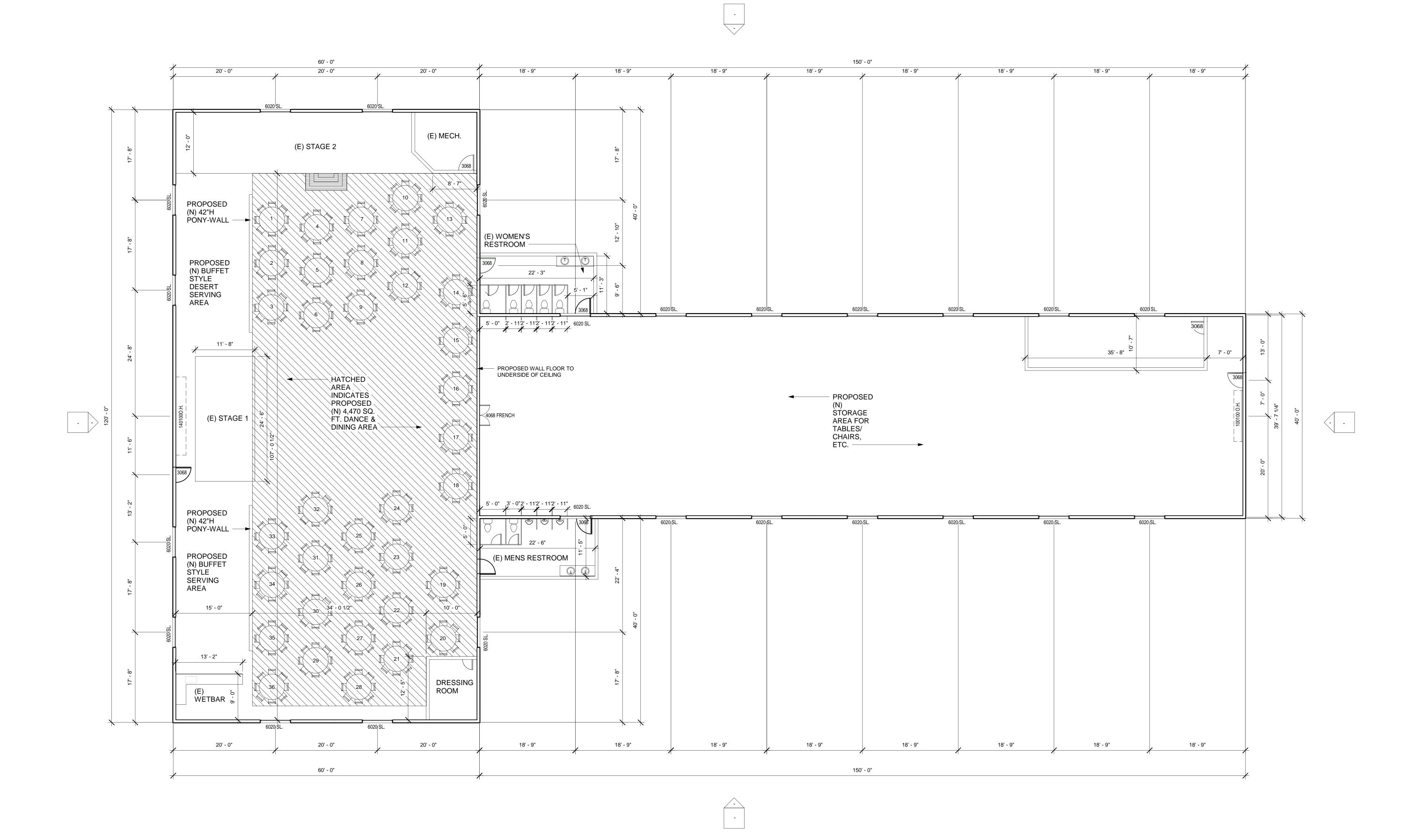
\_\_\_ 2X2 SPACED TRIM.

6' SHADOWBOX FENCE DETAIL NOT TO SCALE

SCALE: See Sheet DRAWN: JRO

CHKD BY: NAM SHEET

PROJ. NO.: DATE: 12.21.21



1/8" = 1'-0"



# Proposed New Building Use 6539 MBODEN ROAD TOWN OF WATKINS CO, 80022



Description	n Date
	right 2020
	an instrument of servic
	ns the property of Mar
	mes. and shall not be
	r disclosed in any forn
	consent, Mar y Cielo
Custom	Homes. 2020
Project number	Project Number
Date	3/14/202
•	sed New ayout
	Δ2

Community & Economic Development Department www.adcogov.org



4430 South Adams County Parkway 1st Floor, Suite W2000B Brighton, CO 80601-8218 PHONE 720.523,6880

FAX 720.523.6967 EMAIL: epermitcenter@adcogov.org

# **Development Review Team Comments**

**Date:** 6/24/2022

Project Number: RCU2021-00023

Project Name: GCSA Event Center

**Commenting Division:** Plan Coordination 5th Review

Name of Reviewer: David DeBoskey

**Date:** 06/21/2022

Email:

**Pending Public Hearing** 

**Commenting Division:** Planner Review 5th Review

Name of Reviewer: David DeBoskey

**Date:** 06/21/2022

Email: Complete

**Commenting Division:** Building Safety Review 5th Review

Name of Reviewer: Chris Bertrand

**Date:** 06/16/2022

Email: Complete

BSD1- Building permits would be required for each structure. Engineered plans will be required to obtain permits. BSD2- Applicant should refer to commercial and industrial submittal requirements. Here is a link for your r e f e r e n c e

https://epermits.adcogov.org/sites/default/files/Commercial\_Industrial%20Submittal%20Requirements\_20\_0.pdf BSD3- Current adopted codes are the 2018 International Building Codes and the 2017 National Electrical Code. BSD4- Applicant should contact Fire Department for their requirements. This is a separate permit, review, and inspection with your local fire department.

**Commenting Division:** Application Intake 5th Review

Name of Reviewer: Amanda Buesgens

**Date:** 06/09/2022

Email: Complete

**Commenting Division:** Plan Coordination 4th Review

Name of Reviewer: David DeBoskey

**Date:** 06/07/2022

**Email:** 

**Resubmittal Required** 

**Commenting Division:** Planner Review 4th Review

Name of Reviewer: David DeBoskey

**Date:** 06/07/2022

Email:

# **Resubmittal Required**

PLN01: Please understand that the water permit you submitted for this property is for a residential well not commercial. The permit must be for a commercial well if you plan on having a commercial use. I realize that this should have been addressed earlier in the process, but this was recently brought to my attention.

PLN02: The submitted well permit is expired as well. If you have not constructed the residential well yet, you are not allowed to because the permit is expired. And for this commercial use, you should not get a residential well permit. You must get a new commercial well permit instead.

PLN03: The landscape plan still needs things to work on:

- 1. Throughout the entire southwest corner of the site, where there is space between the fence and the property line, there needs be the same ratio of trees per feet as the other project site edges.
- 2. The eastern border of this abbreviated project site area shall have a fence like the other bufferyards. Since the adjacent use to this is agriculture (the rest of the site), the bufferyard must be the same as other site bufferyards.

**Commenting Division:** Application Intake 4th Review

Name of Reviewer: Kevin Mills

**Date:** 05/23/2022

Email: Complete

**Commenting Division:** Plan Coordination 3rd Review

Name of Reviewer: David DeBoskey

**Date:** 05/10/2022

**Email:** 

**Resubmittal Required** 

**Commenting Division:** Planner Review 3rd Review

Name of Reviewer: David DeBoskey

**Date:** 05/10/2022

**Email:** 

# **Resubmittal Required**

Please refer to accompanying PDF as my comments could not fit in this text box.

**Commenting Division:** Development Engineering Review 3rd Review

Name of Reviewer: Eden Steele

**Date:** 05/09/2022

Email: Complete

ENG1: The submitted traffic impact study indicated a northbound left turn deceleration lane will be required on Imboden Road at the site access intersection. Traffic impact study recommendations will need to be constructed prior to Certificate of Occupancy on the event center.

ENG2: Construction documents and drainage improvements will need to be permitted, constructed, and inspected prior to Certificate of Occupancy on the event center. Submitted drainage report adequately addressed drainage concerns for the conditional use permit application, but additional information may be required prior to building permit issuance. The applicant should submit an engineering review application after land use entitlements have been granted for the event center. The engineering review application must include the traffic impact study, onsite and public roadway construction documents, and the submitted drainage report/analysis.

**Commenting Division:** ROW Review 3rd Review

Name of Reviewer: David Dittmer

**Date:** 04/28/2022

Email: Complete

**Commenting Division:** Application Intake 3rd Review

Name of Reviewer: Kevin Mills

**Date:** 04/22/2022

Email: Complete

**Commenting Division:** Plan Coordination 2nd Review

Name of Reviewer: David DeBoskey

**Date:** 01/28/2022

Email:

**Resubmittal Required** 

**Commenting Division:** Planner Review 2nd Review

Name of Reviewer: David DeBoskey

**Date:** 01/28/2022

**Email:** 

**Resubmittal Required** 

Please see the attached Word Document for my comments. I could not fit them into this comment area.

**Commenting Division:** Development Engineering Review 2nd Review

Name of Reviewer: Eden Steele

**Date:** 01/27/2022

**Email:** 

**Resubmittal Required** 

ENG1: The Traffic Impact Study is still outstanding.

ENG2: Review comments related to the drainage letter will be provided separately. The submitted drainage narrative sufficiently analyses drainage impacts of the proposed development for the conditional use application.

**Commenting Division:** ROW Review 2nd Review

Name of Reviewer: David Dittmer

**Date:** 01/11/2022

**Email:** 

# **Resubmittal Required**

ROW1: Site Plan must include:

- 1. location of OWTS (septic and leach field location with setbacks to structures)
- 2. Dimensions to structure from the front and a side lot line

ROW3: Pending engineering review, any storm water detention areas and outfall will need to be granted to the county by separate instrument and owned and maintained by the property owners.

**Commenting Division:** Application Intake 2nd Review

Name of Reviewer: Amanda Buesgens

**Date:** 01/05/2022

Email: Complete **Commenting Division:** Planner Review

Name of Reviewer: David DeBoskey

**Date:** 10/22/2021

**Email:** 

**Resubmittal Required** 

PLN01: The subject property is zoned Agricultural-3 (A-3). A-3 zoning is intended for to provide land primarily in holdings of at least thirty-five (35) acres for dryland or irrigated farming, pasturage, or other related food production uses. The proposed use requires a conditional use permit in the A-3 zone district.

# PLN02: 4-09-02-12-03 EVENT CENTERS, MOVIE THEATERS

- 1. Minimum Parcel Area: one-half (1/2) acre
- 2. Security: The owner shall maintain one (1) full-time security guard for every ten thousand (10,000) square feet of event center or movie theater. Since the square footage is more than 10,000, you must maintain two guards.

# PLN03: 4-13-04-03 Parking Space Required

1 space for each 4 seats or 1 space for each 40 sq. ft. of gross

floor area available for the accommodation of movable seats in

the event center, whichever is greater.

Building Sq ft. 13,200. 13,200/40 = 330 parking spaces. Please submit a parking plan that reflects the appropriate amount (330) parking spaces.

PLN04: To establish the use on the property applicant must apply for a change-in-use permit. (4.02.01) The applicant can apply for the change-in-use permit through our e-permit center.

PLN05: A landscape plan is required within a change-in-use permit. Section 4-16 of the Development Standards and Regulations discusses landscaping requirements. A minimum of 10% of the site shall be landscaped. A landscape maintenance plan is also required. The plan should also include fencing details.

PLN06: The Adams County Comprehensive Plan has designated a future land use of Mixed Use Employment on this property. This designation indicates that the County envisions this area to be used for industrial purposes in the future. Our definition of Mixed Use Employment can be translated to C4-C5-I1 zones.

# PLN05: 3-34 AIRPORT INFLUENCE ZONE (AIZ)

Structure is in AIZ but is NOT subject to Restriction Area One, which restricts full or part-time occupation for residential, commercial, institutional, or industrial uses.

PLN06: How many people does the applicant expect this event center hold?

In neighborhood summary, applicant states they told a participant that the building will hold up to 500 people, yet in their explanation of request and trip generation estimate they claim capacity will be 299. Why is there a difference?

PLN07: 2-09-06 (Criteria 4)"the Planning Commission and the Board of County Commissioners shall find, at a minimum, that the

conditional use will not result in excessive traffic generation, noise, vibration, dust, glare, heat, smoke, fumes, gas, odors, or inappropriate hours of operation"

How can the applicant ensure that there will not be excessive noise, vibration, dust, glare, odors and inappropriate hours of operation? Moreover, how can they ensure that there will be no trespassing of neighbors' property?

PLN08: Please resubmit with a more detailed landscape and parking plan.

PLN09: Colorado Department of Public Health and Environment has concerns and questions, please address those

concerns in a written statement. Their comments are to be included with the staff comments.

**Commenting Division:** Development Engineering Review

Name of Reviewer: Eden Steele

**Date:** 10/19/2021

**Email:** 

# **Resubmittal Required**

ENG1: The peak hour traffic identified in the submitted trip generation analysis will likely result in traffic operational impacts associated with the access and left turn movements/deceleration lanes, presuming the majority of traffic will originate from I-70. An enhanced traffic analysis is required with the conditional use permit application. The analysis should evaluate turn movements and County auxiliary lane requirements described in Chapter 8, Section 8-01-08-02 of Adams County Development Standards and Regulations (ACDSR). The letter should address feasibility of required roadway improvements, and right-of-way constraints if applicable. Ensure the traffic analysis is signed and sealed by the design engineer.

ENG2: After land use entitlements have been granted by the BoCC, the applicant would be required to submit a full traffic impact study (TIS) and design plans of roadway improvements prior to building/change-in-use permit issuance. See Section 8-02 of the ACDSR for TIS guidelines. The TIS must be reviewed and approved by County staff, and TIS recommendations must be implemented before the use can commence on the site. A Development Agreement will likely be required.

ENG3: The applicant must submit a drainage letter with the conditional use application quantifying the impacts to onsite imperviousness with the proposed site plan/development.

ENG4: If the applicant increases on-site imperviousness by 3,000 SF or more, a drainage report and drainage plans prepared in accordance with Chapter 9 of the ACDSR may be required prior to building/change-in-use permit issuance. The level of Storm Drainage Study would be dictated by the total increase in imperviousness proposed by the developer, including the redevelopment of existing impervious areas. See Table 9.1 in Chapter 9 of the ACDSR for percent imperviousness thresholds, and Section 9-01-11 for County detention design requirements. The County may grant administrative relief from the criteria if the impervious area is less than 5% of the overall development and if the nature of the work applied for meets the intent of these standards and specifications. Such relief shall be based upon technical justification, sealed by a Colorado Registered Professional Engineer, submitted with the SDS. Low impact development (LID) standards shall be applied.

ENG5: Drainage reports, Traffic Impact Studies, and the associated civil site development construction documents are reviewed and approved through the "Engineering Review" (EGR) process as a condition precedent to the use. The applicant would be required to submit an "Onsite Grading and Drainage" EGR Application to epermitcenter@adcogov.org, along with all required transmittal items. Applications and further instructions can be found at https://www.adcogov.org/current-planning-application-packets.

**Commenting Division:** Environmental Analyst Review

Name of Reviewer: Charlotte Hampson

**Date:** 10/19/2021

Email:

# Complete

ENV1. This parcel is located within the Airport Influence Zone. The intent of this district is to provide areas within the county suite for the economical development and safe operation of air carrier activities upon surrounding properties. The zone is also intended provide for notice and disclosure of the airport location to the owners of residential and non-residential properties in areas which may be subjected to aircraft activities of such duration and frequency which would constitute a nuisance to residential and other use.

ENV2. As to not interfere with aviation, no uses are allowed that would produce steam, smoke or otherwise pose a hazard to aviators (3-34-05-05-01).

ENV3. As to not interfere with aviation, uses must not emit glaring light or employ highly reflective surfaces which may impair the visibility of aviators, or shall the use create interference with the electronic communication among aviators and ground control (3-34-05-02).

ENV4. As to not interfere with aviation, uses must lack the potential of attracting birds and other wildlife species which may pose a hazard to flight operations (3-34-05-05-03).

ENV5. This parcel is located within the Airport Height Overlay. The purpose of this overlay is to protect residential and non-residential land uses in areas which may be subjected to frequent overflights by aircraft flying low to the ground upon an approach to landing, upon takeoff, or operating in a traffic pattern at an aviation facility. Within this area, the hazards of natural and man-made objects may create severe hazards to aviation and must be regulated accordingly.

ENV6. Applicants requesting conditional uses, temporary and special uses, must complete an FAA aeronautical study on obstructions to determine if the proposal could be a hazard to air navigation. More detailed information on what is required upon findings of an FAA aeronautical study can be found in section 3-33-04-01 of the Adams County Development Standards and Regulations.

**Commenting Division:** Neighborhood Services Review

Name of Reviewer: Gail Moon

**Date:** 10/11/2021

Email: gmoon@adcogov.org

# **Complete**

Code Compliance has an OPEN VIOLATION at this location. The case VIO2021-01017 is currently at a "Courtesy Notice Sent" status. I believe this notice triggered this application. We haven't issued an official violation notice due to the fact that the owner's applied for the CUP and we haven't seen any evidence that any further events have been taking place during this process. If we receive information about events occurring at the location during this application process, we will move forward with the OFFICIAL violation notice.

**Commenting Division:** Planner Review

Name of Reviewer: David Deboskey

**Date:** 10/08/2021

Email: Complete

**Commenting Division:** Planner Review

Name of Reviewer: Nick Eagleson

**Date:** 10/07/2021

**Email:** 

**External Agencies Selected** 

**Commenting Division:** ROW Review

Name of Reviewer: David Dittmer

**Date:** 09/29/2021

Email:

# **Resubmittal Required**

ROW1: A detailed Site Plan to scale will need to be provided with all information as provided in hand drawn plan. The entire lot boundary with setbacks from lot lines to structure, location and setbacks to septic system and leach field, drawn parking stalls with Handicap locations, all easements affecting the property, driveway location and width, approval letter from the fire department for the drive, location of water well, and all other criteria required for review and approval. The services of a state licensed surveyor will be necessary to provide this information. ROW2: Per Engineering review and traffic impact study, additional right-of-way may be required and dedicated to Adams County. Imboden is classified as a Section Line Arterial and should have a half width of 60'. At a minimum, 30' of right-of-way shall be required and dedicated to Adams County for the prescriptive right of way that has not been previously dedicated. A state licensed surveyor will need to provide existing and the required dedication verification. The traffic impact study will determine the remaining 30' of right-of-way, should it be required.

ROW3: An access permit is required for this lot associated with building permit BDP20-1030 for the existing structure as none pulled for this building and is required to tie driveway into county right-of-way.

**Commenting Division:** Addressing Review

Name of Reviewer: David Dittmer

**Date:** 09/29/2021

Email: Complete

ROW1: Address will be provided upon approval of the CUP.

**Commenting Division:** Planner Review

Name of Reviewer: David Deboskey

**Date:** 09/28/2021

**Email:** 

**External Agencies Selected** 

**Commenting Division:** Planner Review

Name of Reviewer: David Deboskey

**Date:** 09/28/2021

**Email:** 

**External Agencies Selected** 

**Commenting Division:** Planner Review

Name of Reviewer: David Deboskey

**Date:** 09/22/2021

**Email:** 

**External Agencies Selected** 



October 12, 2021

David Debosky Adams County Community and Economic Development 4430 South Adams County Parkway, Suite W2000A Brighton, CO 80601

RE: GCSA Event Center, RCU2021-00023

TCHD Case No. 7276

Dear Mr. Debosky,

Thank you for the opportunity to review and comment on the Conditional Use Permit application for an event center located at 6539 Imboden Road. Four events per month with up to 299 people are proposed. Tri-County Health Department (TCHD) staff has reviewed the application for compliance with applicable environmental and public health regulations and principles of healthy community design. After reviewing the application, TCHD has the following comments.

# On-Site Wastewater Treatment System (OWTS) – Use Permit

Proper wastewater management promotes effective and responsible water use, protects potable water from contaminants, and provides appropriate collection, treatment, and disposal of waste, which protects public health and the environment. Tri-County Health Department Regulation Number O-17, Section 4.2 requires a Use Permit be obtained when the property changes use or when TCHD does not have record of the system. TCHD does not have record of an OWTS on the subject property. TCHD recommends that Adams County require that the applicant obtain a Use Permit through TCHD prior to approval of the conditional use permit.

To obtain a Use Permit, the OWTS will need to be inspected by a National Association of Wastewater Technicians (NAWT) Certified Use Permit Inspector. A list of Certified Inspectors is available here <a href="http://www.nawt.org/search.html">http://www.nawt.org/search.html</a>. If it is determined by the inspector that the system has deficiencies that require repair, these repairs must be completed prior to TCHD issuing a Use Permit.

In order to obtain a Use Permit, the applicant may contact TCHD Aurora East Office, 15400 E. 14th Place - Suite 115, Aurora, CO 80011, 303-341-9370. More information is available at <a href="http://www.tchd.org/269/Septic-Systems">http://www.tchd.org/269/Septic-Systems</a> under the Use Permit tab.

# On-Site Wastewater Treatment System (OWTS) - Engineer Evaluation

In addition to the Use Permit, the applicant shall provide proof that the existing system is sized appropriately for the proposed use and that the resulting design flow for the OWTS does not exceed 2000 gallons per day, provided by a qualified professional such

GCSA Event Center October 12, 2021 Page 2 of 3

as a wastewater engineer. TCHD recommends that Adams County require review and approval by TCHD prior to issuance of the Conditional Use Permit.

The site plan indicates parking for the event will be located on the north and south sides of the building. It is not clear how attendees will access the north parking lot. Based on the site plan included with the case referral materials, the OWTS is located east of the building, and attendees may drive over the sewer line to access the north lot. The grade of pipe used for the sewer line shall be evaluated to determine if it can accommodate car traffic; or traffic shall be directed so as not to cross the sewer line.

The applicant may contact Michael Weakley at (720) 200-1593 or <a href="mweakley@tchd.org">mweakley@tchd.org</a> with questions or for more information.

# **Well Permitting**

Drinking water contaminated with pathogens can cause a variety of illnesses in humans. It is important to protect source water from contamination, and to treat drinking water to eliminate pathogens before it is provided for human consumption. The Colorado Division of Water Resources (DWR) is the agency that regulates well permitting. There does not appear to be a commercial well on the property. The applicant shall contact The DWR to update the well designation for commercial use. More information can be found here <a href="https://dwr.colorado.gov/">https://dwr.colorado.gov/</a>.

# **Domestic Well**

Individual well owners have primary responsibility for the safety of the water drawn from their own wells. Well owners with questions about wells or well water can call the Wellcare® Hotline operated by the Water Systems Council, a national organization focused on well systems not regulated under the Safe Drinking Water Act., at 888-395-1033 or online at <a href="www.wellcarehotline.org">www.wellcarehotline.org</a>. Well owners may also contact Jennifer Charles, Water Quality Specialist, at (720) 200-1583 with water quality questions.

The applicant may want to consider having the well water analyzed for a number of contaminants as a baseline of the water quality. A baseline water quality analysis is valuable for future reference in the case of possible contamination. Certain parameters such as coliform bacteria and nitrate, pH and Total Dissolved Solids (TDS) are recommended to be analyzed annually as these can indicate possible breaches in the well. The Colorado Department of Public Health and Environment (CDPHE), Laboratory Services Division can assist you with water analyses. The CDPHE offers individual water tests as well as testing packages to choose from depending on your needs. The CDPHE laboratory web site is located at: <a href="https://www.colorado.gov/pacific/cdphe/water-testing">https://www.colorado.gov/pacific/cdphe/water-testing</a>.

# **Public Water System (PWS)**

Systems serving 25 or more persons on average, a minimum of 60 days per year are subject to regulation by the Colorado Department of Public Health and Environment

GCSA Event Center October 12, 2021 Page 3 of 3

(CDPHE) as a non-community drinking water system. If the water system is not approved by CDPHE, or if it will need to be expanded, or to determine if the system meets the definition of a PWS, the applicant shall contact the CDPHE Drinking Water Section at (303) 692-3500 or <a href="https://www.colorado.gov/pacific/cdphe/drinking-water">https://www.colorado.gov/pacific/cdphe/drinking-water</a> to determine requirements for the drinking water system.

## **Fugitive Dust on Unpaved Parking Lots and Roads**

Unpaved roads and parking lots in traffic and parking areas may contribute to increased fugitive dust emissions which can have negative impacts on health. The applicant should develop a plan for fugitive dust control including the application of water on unpaved areas when needed based on dry conditions. Control measures or procedures that may be employed include, but are not limited to, watering, chemical stabilization, carpeting roads with aggregate, paving, suggested speed restrictions or other techniques. Non-potable water used for dust suppression or any other non-potable uses should be labeled appropriately. The case referral materials indicate that the driveway and parking areas are recycled asphalt. This should address dust sufficiently.

### Noise - Loud Use

Regular exposure to elevated sound levels can have a negative impact on both physical and mental health by increasing the risk of stress, hearing impairment, hypertension, ischemic heart disease, and sleep disturbance. Colorado's noise abatement statute (CRS 25-12-103) sets maximum permissible noise levels for various land uses at different time periods. Noises that exceed these levels are considered to be a public nuisance. Noise levels from commercial uses are considered a public nuisance if they exceed 60 db(A) beyond 25 feet of the property boundary during the day (7 a.m. – 7 p.m.). At night (7 p.m. - 7 a.m.), the nuisance level is 55 db(A). A noise analysis should be conducted to evaluate the potential impact of noise from the proposed use to surrounding areas. TCHD recommends that the applicant consider how noise mitigation measures could aid in the mitigation of nuisance noises. These measures could include setbacks, sound walls, vegetative barriers, construction design, operational practices, or similar measures.

Please feel free to contact me at 720-200-1575 or <a href="kboyer@tchd.org">kboyer@tchd.org</a> if you have any questions about TCHD's comments.

Sincerely,

CC:

Kathy Boyer, REHS

KBG\_

Land Use and Built Environment Specialist III

Sheila Lynch, Dylan Garrison, Michael Weakley, TCHD



February 22, 2022

Kurt Rollin, P.E. CES Consultants, LLC 721 4<sup>th</sup> Street, Suite I Ft. Lupton, Colorado, 80621

RE: GCSA Event Center Wastewater, RCU2021-00023

TCHD Case No. 7276

Dear Mr. Rollin,

Thank you for the opportunity to review and comment on the wastewater design flows for an event center located at 6539 Imboden Road. Tri-County Health Department (TCHD) staff previously reviewed the application for the Conditional Use Permit and responded in a letter dated October 12, 2021.

The applicant has provided calculations by CES Consultants, LLC for on-site wastewater design flows, in accordance with our October 12, 2021 letter to Adams County. Daily flows are estimated to be 1490 Gallons per Day (GPD), which is below the 2000 GPD threshold for State approval and regulation. The wastewater system may therefore be permitted as an Onsite Wastewater Treatment System (OWTS) through TCHD. TCHD is satisfied with the calculations, and the plan to build or expand on the existing On-Site Wastewater Treatment System (OWTS) to meet the proposed daily flows.

Tri-County Health Department Regulation Number O-17, Section 4.2 requires a Use Permit be obtained when the property changes use or when TCHD does not have record of the system. TCHD did not have record of an OWTS on the subject property. In accordance with our October 12, 2021 letter, the applicant has applied for a Use Permit. However, the existing OWTS is not appropriately sized for the projected flows. Therefore, it will be necessary for the system to be expanded and permitted by TCHD prior to approval of the Conditional Use Permit for the event center.

The site plan included with the case referral materials indicates parking for the event will be located on the north and south sides of the building. It is not clear how attendees will access the north parking lot. Based on the site plan, the OWTS is located east of the building, and attendees may drive over the sewer line to access the north lot. The grade of pipe used for the sewer line shall be evaluated to determine if it can accommodate car traffic; or traffic shall be directed so as not to cross the sewer line.

The applicant may contact Michael Weakley at (720) 200-1593 or <a href="mweakley@tchd.org">mweakley@tchd.org</a> with questions or for more information; and may continue the Use Permit process with

GCSA Event Center Wastewater Date Page 2 of 2

Brian Mead at the TCHD Aurora East Office, 15400 E. 14th Place - Suite 115, Aurora, CO 80011, 303-341-9370, <a href="mailto:bmead@tchd.org">bmead@tchd.org</a>. More information on obtaining a permit to expand is available at <a href="http://www.tchd.org/269/Septic-Systems">http://www.tchd.org/269/Septic-Systems</a> under the Use Permit tab.

This letter is meant to address provision of wastewater services only, and does not address TCHD's previous comments regarding noise, dust, or provision of drinking water.

Please feel free to contact me at 720-200-1575 or <a href="kboyer@tchd.org">kboyer@tchd.org</a> if you have any questions about TCHD's comments.

Sincerely,

Kathy Boyer, REHS

KBG

Land Use and Built Environment Specialist III

cc: Sheila Lynch, Keith Homersham, Michael Weakley, Brian Mead, TCHD

Charles Cousino, CDPHE

David Deboskey, Adams County



February 28, 2022

David DeBoskey, Planner I Adams County Community and Economic Development Department 4430 South Adams County Parkway; Suite W2000A Brighton, CO 80601-8216

Subject GCSA Event Center (RCU2021-00023) - Conditional Acceptance as 2,000 gpd or less

6539 Imboden Rd. Adams County, CO

Dear Mr. DeBoskey:

The Water Quality Control Division (division) received the request to review the proposed conditional use permit request for the GCSA Event Center from Adams County Community and Economic Development Department on September 23, 2021. On February 14, 2022 the division received additional information relative to the proposed use and wastewater flows for this facility. This information was used to accurately evaluate if the GCSA Event Center meets the definition of a domestic wastewater treatment works or if it is an OWTS accepting less than or equal to 2,000 gpd.

Subsequent to the review of this information, the division is amenable to the GCSA Event Center site to be permitted by the Tri-County Health Department as an OWTS with a design capacity of 2,000 gpd or less. The Division's acceptance of this proposal is based on the following:

- The event center will only include a warming kitchen; no major food service. Subsequently, all meal preparation will be conducted off-site and catered to the facility.
- The event center will not provide a dishwasher, thus all plate, pan and utensil washing will be conducted off-site.
- The event center will be required to track indoor water usage and event population for a minimum of two years and provide a report of such data to the Tri-County Health Department on an annual basis.
- Should the data indicate that flows from the facility exceed 2,000 GPD based on the maximum monthly average flow, the local permit terminates, the OWTS becomes subject to the Water Quality Control Act, and GCSA Event Center must modify or construct a domestic wastewater treatment works following the applicable State of Colorado statues, regulations, and policies.

The division appreciates the opportunity to work with GCSA Event Center, Adams County Community and Economic Development Department, and the Tri-County Health Department through this process. If you have any questions, please contact me at chuck.cousino@state.co.us.



## Sincerely,

Charles J. Cousino, REHS On-site Wastewater Treatment System Coordinator Engineering Section Water Quality Control Division Colorado Department of Public Health and Environment

cc: Mike Weakly, Tri-County Health Department Kurt Rollin, P.E., CES Consultants



October 14, 2021

David DeBoskey, Planner I Adams County Community and Economic Development Department 4430 South Adams County Parkway; Suite W2000A Brighton, CO 80601-8216

RE: GCSA Event Center; RCU2021-00023

6539 Imboden Rd. Adams County, CO

Dear Mr. DeBoskey:

The Water Quality Control Division (division) received the Conditional Use Permit request for the GCSA Event Center from Adams County Community and Economic Development Department on September 23, 2021. After evaluation of the information provided, the division has determined that the proposed onsite wastewater treatment system (OWTS) would have a designed capacity greater than 2,000 GPD based on average daily flows at peak occupancy and would meet the definition of a domestic wastewater treatment works. A domestic wastewater treatment works (DWWTW) is defined by the Colorado Water Quality Control Act (the "Act"), § 25-8-103(5), C.R.S., as:

"...a system or facility for treating, neutralizing, stabilizing, or disposing of domestic wastewater which system or facility has a designed capacity to receive more than two thousand gallons of domestic wastewater per day."

Further, according to § 25-8-702(1), C.R.S. and § 25-8-501, C.R.S. of the Act, facilities that meet the definition of a domestic wastewater treatment works must comply with the following:

"No person shall commence the construction of any domestic wastewater treatment works or the enlargement of the capacity of an existing domestic wastewater treatment works, unless the site location and the design for the construction have been approved by the division."

"No person shall discharge any pollutant into any state water from a point source without first having obtained a permit from the division for such discharge, and no person shall discharge into a ditch or man-made conveyance for the purpose of evading the requirement to obtain a permit under this article."

In order to ensure that the division has properly understood the application for the proposed OWTS at the GCSA Event Center, the division expects that the GCSA Event Center application to address each of the following items:

- 1. The proposed wastewater flows for this facility were not provided. Please provide a flow estimate of the proposed peak flows from this site. Note that all assumptions must be justified by citing the source of the information.
  - a. To evaluate the designed capacity of the facility, the wastewater flow must be estimated for the anticipated <u>maximum month average day flow at peak occupancy</u>. Please note that for sites with significant fluctuations in daily flow (e.g., an events center), maximum month average daily flow must consider days with reasonable flow and not minimalist days (e.g., school with 22 days attendance divides monthly flow by 22 days, not 30 days). In this situation, estimates are needed for the probable flow for events at maximum occupancy.



- b. Flow estimation. For single use facilities without site-specific flow records, the division considers flow values identified in Regulation 43. While table 6-2 of Regulation 43 does not have a specific "commercial wastewater category" for "event center", if the use was something similar to a banquet or wedding reception, where food was served, the closest category for initial estimates without additional information would be a church with food service; thus 7.5 gal./user. The flow estimate could be refined with additional information as noted in item 2 below. With the proposed maximum occupancy noted as 299 users, an estimated flow would then be calculated as follows: 299 people per event x 7.5 gal/person/event = 2,243 GPD. This example calculation estimates that the daily flow per event would exceed 2,000 GPD and classify the facility as a DWWTW.
- 2. Please provide a detailed explanation of the type of kitchen use for this facility to justify flow estimates. Other than stating, "event center", the proposed use and kitchen equipment were not provided. Please provide additional information about the food services. Will this be a full kitchen with meal prep and dishwashing, or just warming kitchen with each event catered? Will plates and utensils be single-service type, or re-usable washed onsite for re-use?

As a general comment, the site plan included with the application only indicates that a septic tank currently exists on the site. If modifications to the application redefine the proposed OWTS below the threshold of a DWWTW, Tri-County Health Department may oversee the design review of the OWTS. If this occurs, the local public health department would ensure that the OWTS is properly designed to accommodate the proposed hydraulic and organic load. In this case, the division suggests that the Tri-County Health Department require the facility to track and report indoor water and event population. This data collection would allow the facility to verify assumptions made during this process.

Please provide additional data supporting the estimates and provide information to the division for review and consideration. The division expects that these concerns be remedied prior to consideration or approval of the conditional use permit by the Adams County Community and Economic Development Department.

Thank you for the opportunity to offer comments on this application. Feel free to contact me at 719-432-9586 or by email at <a href="mailto:chuck.cousino@state.co.us">chuck.cousino@state.co.us</a> should you have any questions.

Sincerely,

Chuck Cousino, REHS
Onsite Wastewater Treatment System Coordinator
Engineering Section
Water Quality Control Division
Colorado Department of Public Health and Environment

cc: Mike Weakley, Tri-County Health Department Bret Icenogle, WQCD Engineering Section



 From:
 Gasparini, Taryn

 To:
 David Deboskey

 Cc:
 Carson Ortega

 Subject:
 RE: For Review: RCU2021-00023

 Date:
 Friday, September 24, 2021 9:39:25 AM

Attachments: <u>image001.png</u>

Please be cautious: This email was sent from outside Adams County

Hello,

It appears that we have no visible conflicts with this project.

However, please note that there is a 72 fiber present in the right of way of Imboden, west side traveling north/south.

Please let us know if there are any conflicts with this cable.

Thank you so much,

Taryn Gasparini | OSP Engineer @ LUMEN Tel: 720-427-2039 MOUNTAIN, LTD. www.MOUNTAINLTD.com \_ EOE, AA.



**EXPLORE YOUR POSSIBILITIES.** 

From: Osborne, Joseph

Sent: Thursday, September 23, 2021 2:46 PM

To: Ortega, Carson <Carson.Ortega@lumen.com>; Gasparini, Taryn <Taryn.Gasparini@lumen.com>

Subject: FW: For Review: RCU2021-00023

Please look to see if this use of land impacts any of our facilities. I don't see any issues at first review.

**From:** Miller, Kenneth R < <u>Kenneth.R.Miller@lumen.com</u>>

Sent: Thursday, September 23, 2021 2:37 PM

To: David Deboskey < DDeboskey@adcogov.org>; Osborne, Joseph < Joseph.Osborne@lumen.com>

**Subject:** RE: For Review: RCU2021-00023

From: David Deboskey < <a href="mailto:DDeboskey@adcogov.org">DDeboskey@adcogov.org</a> Sent: Thursday, September 23, 2021 1:26 PM

To: David Deboskey < <a href="mailto:DDeboskey@adcogov.org">DDeboskey@adcogov.org</a>>

**Subject:** For Review: RCU2021-00023

The Adams County Planning Commission is requesting comments on the following application:

conditional use permit for an event center in the Agricultural-3 (A-3) zone district.

This request is

located at 6539 Imboden Rd. The Assessor's Parcel Number is 0181706400006.

Please forward any written comments on this application to the Community and Economic Development Department at 4430 South Adams County Parkway, Suite W2000A Brighton, CO

80601-8216 or call (720) 523-6800 by 10/19/2021 in order that your comments may be taken into

consideration in the review of this case. If you would like your comments included verbatim please send

your response by way of e-mail to <a href="mailto:DDeboskey@adcogov.org">DDeboskey@adcogov.org</a>.

Once comments have been received and the staff report written, the staff report and notice of public

hearing dates may be forwarded to you upon request. The full text of the proposed request and

additional colored maps can be obtained by contacting this office or by accessing the Adams County

web site at <a href="https://www.adcogov.org/planning/currentcases">www.adcogov.org/planning/currentcases</a>.

Thank you for your review of this case.

#### **David DeBoskey**

Planner I, Community and Economic Development Department ADAMS COUNTY, COLORADO

4430 South Adams County Parkway, 4th Floor, Suite C4000B Brighton. CO 80601

**0:** 720.523.6847 <u>ddeboskey@adcogov.org</u> | <u>www.adcogov.org</u>

My current work schedule is Monday – Friday 8-4:30PM

This communication is the property of Lumen Technologies and may contain confidential or privileged information. Unauthorized use of this communication is strictly prohibited and may be unlawful. If you have received this communication in error, please immediately notify the sender by reply e-mail and destroy all copies of the communication and any attachments.

From: Clayton Woodruff
To: David Deboskey

 Subject:
 RE: For Review: RCU2021-00023

 Date:
 Thursday, October 7, 2021 9:18:50 AM

Please be cautious: This email was sent from outside Adams County

David,

The RTD has no comment on this plan

Thanks.



#### C. Scott Woodruff

#### **Engineer III**

Regional Transportation District 1560 Broadway, Suite 700, FAS-73 | Denver, CO 80202

o 303.299.2943 | m 303-720-2025 clayton.woodruff@rtd-denver.com

**From:** David Deboskey <DDeboskey@adcogov.org> **Sent:** Thursday, September 23, 2021 1:26 PM

**To:** David Deboskey < DDeboskey@adcogov.org>

Subject: For Review: RCU2021-00023

The Adams County Planning Commission is requesting comments on the following application:

conditional use permit for an event center in the Agricultural-3 (A-3) zone district.

This request is

located at 6539 Imboden Rd. The Assessor's Parcel Number is 0181706400006.

Please forward any written comments on this application to the Community and Economic Development Department at 4430 South Adams County Parkway, Suite W2000A Brighton, CO

80601-8216 or call (720) 523-6800 by 10/19/2021 in order that your comments may be taken into

consideration in the review of this case. If you would like your comments included verbatim please send

your response by way of e-mail to <a href="mailto:DDeboskey@adcogov.org">DDeboskey@adcogov.org</a>.

Once comments have been received and the staff report written, the staff report and notice of public

hearing dates may be forwarded to you upon request. The full text of the proposed request and

additional colored maps can be obtained by contacting this office or by accessing the Adams County

web site at www.adcogov.org/planning/currentcases.

## Thank you for your review of this case.

## **David DeBoskey**

Planner I, Community and Economic Development Department ADAMS COUNTY, COLORADO

4430 South Adams County Parkway, 4th Floor, Suite C4000B Brighton, CO 80601

**0:** 720.523.6847 <u>ddeboskey@adcogov.org</u> | <u>www.adcogov.org</u>

My current work schedule is Monday – Friday 8-4:30PM

From: Nguyen, Lisa - DEN
To: David Deboskey

Cc: <u>Brenninkmeyer, Elise - DEN; Gruber, Rachel - DEN; DEN Planning Referrals</u>

Subject: GCSA Event Center – Reference # RCU2021-00023

Date: Tuesday, September 28, 2021 3:03:33 PM

Attachments: <a href="mage001.png">image001.png</a>

DEN COMMENT - GCSA Event Center - RCU2021-00023.docx

Please be cautious: This email was sent from outside Adams County

Hi David,

Please see the attached for DEN's comments regarding the **GCSA Event Center – Reference # RCU2021-00023** project. If you have any questions, please let us know.

Thanks so much.



## Lisa Nguyen, PE

Senior Airport Transportation Planner **Denver International Airport** Planning + Design

Airport Office Building | 7<sup>th</sup> Floor 8500 Peña Boulevard | Denver, CO 80249-6340 (303) 342-4105 | Cell (970) 260-1460 Visit DEN on social media! <u>Click here</u>



### **MEMO**

Date: September 28, 2021

To: Adams County Community and Economic Development Department

From: DEN Planning + Real Estate

Through: Lisa Nguyen and Elise Brenninkmeyer

Subject: GCSA Event Center – Reference #: RCU2021-00023

Denver International Airport (DEN) received your referral letter, and we appreciate the opportunity to comment on the proposal. DEN provides the following comments:

• The proposed development is in the "5-Mile 'Known - Wildlife Attractant Separation Area" for the final build-out of future DEN Runways, as defined by the Federal Aviation Administration (FAA). The USDA Wildlife Biologists assigned to DEN (Benjamin.J.Massey@usda.gov and #dia-operations-usdawildlife@flydenver.com) assist in implementing DEN's Wildlife Hazard Management Plan and have requested coordination as this project progresses. USDA and DEN will provide assistance with the requirements outlined in the current version of FAA Advisory Circular 150/5200-33C (see link below). DEN also requests that the landscape plan include maintenance of trees and grasses to reduce attractants for wildlife such as raptor species, blackbirds/starlings, and geese. Fruit-producing trees and shrubs should be avoided. Water quality ponds/detention structures must be designed to meet a 48-hour drain time following a 100-year event.

https://www.faa.gov/airports/resources/advisory\_circulars/index.cfm/go/document.current/documentnumber /150 5200-33

• The site is found within/under the navigable airspace associated with DEN, as promulgated and regulated by the Federal Aviation Administration (FAA) under 14 CFR Part 77, Objects Affecting the Navigable Airspace. Based on Part 77 and the development site location, the proponent is required to file notice with the FAA, via the FAA Form 7460-1 process (Notice of Proposed Construction or Alteration), of any structure or temporary construction equipment (e.g., cranes) that penetrate Part 77 surfaces. The FAA website from which the need for the 7460 process can be determined ("Notice Criteria Tool") and/or the filing can be initiated is: <a href="https://oeaaa.faa.gov/oeaaa/external/portal.jsp">https://oeaaa.faa.gov/oeaaa/external/portal.jsp</a>.



From: Jim Wood

To: David DeBoskey

Subject: RCU2021-00023 Comments

**Date:** Wednesday, October 13, 2021 11:40:42 PM

Please be cautious: This email was sent from outside Adams County

Mr Deboskey,

Thank you for taking the time to speak to me today. As per your request I am following up via email with the concerns that my wife and I have.

#### Safety:

Imboden Road is an extremely poorly maintained road as it stands, but the unpaved section of Imboden between 56th Ave and 72nd Ave is a severe hazard. Over the course of the last 6 years, we have seen significant accidents occur here, with several being roll-overs. It is our concern that the additional traffic load would increase the number of accidents, accelerate the deterioration of this road, and increase costs to the county attempting to maintain it. Additionally, if alcohol were served at the event center, the number of accidents and potential fatalities is a significant risk to consider.

#### Noise:

It has been our experience that sounds carry extreme distances out here. Over the course of the last several years my wife and I have had to listen to the rodeo across the street. Our neighbor hosting rodeos has at least been courteous and limited his operating hours to daytime hours ending at what we consider a reasonable hour. Over time we have accepted it as white noise in the background, but it is our concern that this event center would become a nuisance especially considering the proposed operating hours.

#### Trespassing:

With the rodeo across the street, we have noticed a direct correlation between the increase in traffic and incidences of trespassing. We have had to put up gates and take other measures to protect our family and property. Our neighbors to the southwest have had to bring in armed security as well due to the increase in trespassing, and incidents of theft. We are concerned the additional and more frequent traffic brought to the area will compound these issues.

Respectfully, Jim Wood (970) 213-6743 From: <u>Dennis Davis</u>
To: <u>David DeBoskey</u>

 Subject:
 RCU2021-00023 GCSA Event Center

 Date:
 Friday, July 1, 2022 2:32:41 PM

[You don't often get email from dacj1@me.com. Learn why this is important at <a href="https://aka.ms/LearnAboutSenderIdentification">https://aka.ms/LearnAboutSenderIdentification</a>]

Please be cautious: This email was sent from outside Adams County

Dear Mr. Deboskey:

I am the manager of the LLC for the 320 acre parcel located at the NE corner of the intersection of Imboden Road and 72nd Avenue. I have reviewed the application materials for the subject Conditional Use Permit, and see no negative impacts to the LLC property, as long as the applicant abides by Adams County regulations and their own assurances of compliance. Therefore, the Davis Farm LLC does not oppose the approval of this application. I do not intend to be present at either public hearing.

Thank you for your notice of hearing, and I found the information on your website quite adequate to inform me of the details.

Dennis Davis

Community & Economic Development Department www.adcogov.org



4430 South Adams County Parkway 1st Floor, Suite W2000B Brighton, CO 80601-8218

PHONE 720.523,6880 FAX 720.523,6967 EMAIL: epermitcenter@adcogov.org

## **Request for Comments**

Case Name:

GCSA Event Center

Case Number: RCU2021-00023

September 23, 2021

The Adams County Planning Commission is requesting comments on the following application: **conditional use permit for an event center in the Agricultural-3 (A-3) zone district.** This request is located at 6539 Imboden Rd. The Assessor's Parcel Number is 0181706400006.

Applicant Information:

GCSA LLC

PO BOX 5

WATKINS, CO 801370005

Please forward any written comments on this application to the Community and Economic Development Department at 4430 South Adams County Parkway, Suite W2000A Brighton, CO 80601-8216 or call (720) 523-6800 by 10/19/2021 in order that your comments may be taken into consideration in the review of this case. If you would like your comments included verbatim please send your response by way of e-mail to DDeboskey@adcogov.org.

Once comments have been received and the staff report written, the staff report and notice of public hearing dates may be forwarded to you upon request. The full text of the proposed request and additional colored maps can be obtained by contacting this office or by accessing the Adams County web site at www.adcogov.org/planning/currentcases.

Thank you for your review of this case.

David Deboskey

Quid Rom

Planner I

Community & Economic Development Department www.adcogov.org



4430 South Adams County Parkway 1st Floor, Suite W2000B Brighton, CO 80601-8218

PHONE 720.523.6880 FAX 720.523.6967 EMAIL: epermitcenter@adcogov.org

## **Public Hearing Notification**

Case Name: GCSA Event Center

Case Number: RCU2021-00023

Planning Commission Hearing Date: 07/14/2022 at 6:00 p.m.

Board of County Commissioners Hearing Date: 08/02/2022 at 9:30 a.m.

June 23, 2022

A public hearing has been set by the Adams County Planning Commission and the Board of County Commissioners to consider the following request:

Conditional Use Permit application to allow for the use of an Event Center in the Agricultural-3 (A-3) zone district. The proposed use will be Commercial.

This request is located at 6539 IMBODEN RD on 39.87 acres. The Assessor's Parcel Number(s) 0181706400006.

Applicant Information: GCSA LLC

Llaricxe Aldana PO BOX 5

WATKINS, CO 801370005

The hearing will be held in the Adams County Hearing Room located at 4430 South Adams County Parkway, Brighton CO 80601-8216. This will be a public hearing and any interested parties may attend and be heard. The Applicant and Representative's presence at these hearings is requested. If you require any special accommodations (e.g., wheelchair accessibility, an interpreter for the hearing impaired, etc.) please contact the Adams County Community and Economic Development Department at (720) 523-6800 (or if this is a long distance call, please use the County's toll free telephone number at 1-800-824-7842) prior to the meeting date.

For further information regarding this case, please contact the Department of Community and Economic Development, 4430 S Adams County Parkway, Brighton, CO 80601, 720-523-6800. This is also the location where maps and/or text certified by the Planning Commission may be viewed.

The full text of the proposed request and additional colored maps can be obtained by contacting this office or by accessing the Adams County web site at www.adcogov.org/planning/currentcases.

Thank you for your review of this case.

David DeBoskey

Quid Elmy

Planner I

#### PUBLICATION REQUEST

Case Name: GCSA Event Center Case Number: RCU2021-00023

Planning Commission Hearing Date: July 14, 2022 at 6:00 pm

Board of County Commissioners Hearing Date: August 2, 2022 at 9:30 am

Case Manager: David DeBoskey, Planner I, DDeboskey@adcogov.org. 720.523.6847

Request: Conditional Use Permit application to allow for the use of an Event Center in the Agricultural-3 (A-3) zone district.

Parcel Number (s): (Approximately 6 acres of) 0181706400006

Legal Description: PART OF THAT PARCEL OF LAND DESCRIBED IN DEED RECORDED SEPTEMBER 1, 2016, AS RECEPTION NO. 2016000073084 IN THE RECORDS OF THE CLERK AND RECORDER FOR ADAMS COUNTY, COL-ORADO, BEING A PART OF THE SOUTHEAST 1/4 OF SECTION 6, TOWNSHIP 3 SOUTH, RANGE 64 WEST OF THE 6TH P.M., COUNTY OF ADAMS, STATE OF COLORADO, DESCRIBED AS FOLLOWS:

BEGINNING AT THE SOUTHWEST CORNER OF SAID PARCEL; THENCE NORTH 89°45'33" EAST, COINCIDENT WITH THE SOUTH LINE OF SAID PARCEL, A DISTANCE OF 397.00 FEET; THENCE NORTH 00°17'43" EAST, PARALLEL WITH THE WEST LINE OF SAID PARCEL, A DISTANCE OF 658.81 FEET TO THE NORTH LINE OF SAID PARCEL; THENCE SOUTH 89°44'44" WEST, COINCIDENT WITH THE NORTH LINE OF SAID PARCEL, A DISTANCE OF 397.00 FEET TO THE NORTHWEST CORNER OF SAID PARCEL; THENCE SOUTH 00°17'43" WEST, COINCIDENT WITH THE WEST LINE OF SAID PARCEL, A DISTANCE OF 658.71 FEET TO THE TRUE POINT OF BEGINNING.

SAID PARCEL CONTAINS 6.00 ACRES, MORE OR LESS.

Applicant: Llaricxe Aldana, 6657 Imboden Rd, Watkins, CO 80137
Public Hearings Location: 4430 S. Adams County Pkwy., Brighton, CO 80601 Please visit http://www.adcogov.org/bocc for up to date information. The full text of the proposed request and additional colored maps can be obtained by accessing the Adams County Community and Economic Development Department website at www.adcogov.org/planning/currentcases.

#2665

Published in the Eastern Colorado News Friday, July 1, 2022.



# Referral Listing Case Number RCU2021-00023 GCSA Event Center

**Contact Information** Agency 27J Schools Kerrie Monti 1850 Egbert St Suite 140, Box 6 Brighton CO 80601 303-655-2984 kmonti@sd27j.net Adams County Attorney Christine Fitch 4430 S Adams County Pkwy Brighton CO 80601 720-523-6352 CFitch@adcogov.org Adams County CEDD Administrative Gina Maldonado 4430 S Adams County Pkwy Brighton CO 80601 720-523-6823 gmaldonado@adcogov.org Adams County CEDD Building Safety Justin Blair 4430 S Adams County Pkwy Brighton CO 80601 720-523-6825 JBlair@adcogov.org Adams County CEDD Engineer Devt. Services Engineering 4430 S Adams County Pkwy Brighton CO 80601 720-523-6800 Contact Person May Vary Depending on Case Adams County CEDD Environmental Services Division Katie Keefe 4430 S Adams County Pkwy Brighton CO 80601 720-523-6986 kkeefe@adcogov.org Adams County CEDD Right-of-Way David Dittmer 4430 S Adams County Pkwy. Brighton CO 80601 720-523-6837 ddittmer@adcogov.org Adams County Constiuent Services Matt Gorenc 4430 S Adams County Pkwy Brighton CO 80220 720.523.6997 mgorenc@adcogov.org

**Contact Information** Agency Adams County CSWB Code Compliance Officer Kerry Gress 4430 S Adams County Pkwy Brighton CO 80601 720.523.6832 kgress@adcogov.org Adams County CSWB Neighborhood Services Division Gail Moon 4430 S Adams County Pkwy Brighton CO 80601 720-523-6856 gmoon@adcogov.org Adams County POSCA Deputy Director Marc Pedrucci 9755 Henderson Rd Brighton CO 80601 303-637-8014 mpedrucci@adcogov.org Adams County POSCA Director Byron Fanning 9755 Henderson Rd Brighton CO 80601 303-637-8000 bfanning@adcogov.org Adams County POSCA Natural Resource Specialist Aaron Clark 9755 Henderson Rd Brighton CO 80601 (303) 637-8005 aclark@adcogov.org Adams County Sheriff **Community Connections** 4430 S Adams County Pkwy Brighton CO 80601 303-655-3283 CommunityConnections@adcogov.org Adams County Sheriff Rick Reigenborn 4430 S Adams County Pkwy Brighton CO 80601 (303) 654-1850 rreigenborn@adcogov.org Bennett Fire Protection District #7 Captain Caleb J Connor 355 4th St Bennett CO 80102 303-532-7733 303-644-3572 CalebConnor@BennettFireRescue.org Bennett Fire Protection District #7 Chief Earl Cumley 355 4th St Bennett CO 80102 303-644-3572 earlcumley@bennettfirerescue.org Bennett Parks & Recreation District Leila Schaub 455 S 1st Street Bennett CO 80102-0379 303-644-5040 director@bennettrec.org

**Contact Information** Agency BENNETT SCHOOL DISTRICT 29J Robin Purdy 615 7TH ST. BENNETT CO 80102 303-644-3234 Ext: 8203 robinp@bsd29j.com Box Elder Water & Sanitation District Barbara Vander Wall c/o Collins, Cockrel, & Cole P.C. 390 Union Boulevard, Suite 400 Lakewood CO 80228 303 770-2700 Century Link Joseph Osbourne 303.518.3360 RCUs only: joseph.osborne@centurylink.com Century Link Network Real Estate Team 303.518.3360 VSPs ONLY: relocations@centurylink.com Century Link NRE Easement 303.518.3360 PLTs ONLY: nre.easement@centurylink.com Ken Miller Century Link, Inc 5325 Zuni St, Rm 728 Denver CO 80221 303.518.3360 RCUs ONLY: kenneth.r.miller@lumen.com City of Aurora Aja Tibbs 15151 E Alameda Pkwy 2nd Floor Aurora CO 80012 (303) 739-7227 303.739.7000 atibbs@auroragov.org Marshall Brown City of Aurora - Aurora Water 15151 E Alameda Pkwy #3600 Aurora CO 80012 303-739-7370 mbrown@auroragov.org Sean Hackett Colorado Department of Public Health & Environment (CDPHE) 4300 S Cherry Creek Dr Denver CO 80246 303.692.3662 303.691.7702 cdphe\_localreferral@state.co.us

Colorado Department of Public Health & Environment (CDPHE) - Caren Johannes

Solid Waste Unit

4300 Cherry Creek South Dr

HMWMD-CP-B2 Denver CO 80246-1530

303.692.3347

 $cdphe\_local referral@state.co.us$ 

Agency Contact Information

Colorado Department of Public Health & Environment (CDPHE) - Bret Icenogle

Water Quality Protection District

4300 Cherry Creek Drive South

WQCD-B2

Denver CO 80246-1530

303-692-3278

cdphe\_localreferral@state.co.us

Colorado Division of Wildlife Hannah Posey

6060 Broadway St. Denver CO 80216-1000

303-947-1798

hannah.posey@state.co.us

COMCAST JOE LOWE

8490 N UMATILLA ST

FEDERAL HEIGHTS CO 80260

303-603-5039

Denver International Airport Elise Brenninkmeyer

8500 Peña Blvd. Denver CO 80249 303.342.23891

elise.brenninkmeyer@flydenver.com

Denver International Airport Planning & Design

Jeannette Hilaire

8500 Peña Boulevard Denver CO 80249 (303) 342-2391

denplanningreferrals@flydenver.com

FEDERAL AVIATION ADMINISTRATION John Sweeney

26805 E 68TH AVENUE, #224 DENVER CO 80249-6361

303-342-1260

john.sweeney@faa.gov

METRO WASTEWATER RECLAMATION CRAIG SIMMONDS

6450 YORK ST. DENVER CO 80229 303-286-3338

CSIMMONDS@MWRD.DST.CO.US

Public Service Company of Colorado (PSCo) dba Xcel Energy Donna George

1123 W 3rd Ave DENVER CO 80223 303-571-3306

Donna.L.George@xcelenergy.com

Public Service Company of Colorado (PSCo) dba Xcel Energy Donna George

1123 W 3rd Ave DENVER CO 80223 303-571-3306

Donna.L.George@xcelenergy.com

Public Service Company of Colorado (PSCo) dba Xcel Energy --

1123 W 3rd Ave Denver CO 80223 303.571.3306

bdrco@xcelenergy.com

Agency	Contact Information
Public Service Company of Colorado (PSCo) dba Xcel Energy	1123 W 3rd Ave Denver CO 80223 303.571.3306 bdrco@xcelenergy.com
Regional Transportation District (RTD)	Paul Von Fay 1560 Broadway Suite 700 Denver CO 80202 303-299-2317 engineering@rtd-denver.com
TRANSPORT METROPOLITAN DISTRICT NO. 1	GARY R WHITE c/o White Bear & Ankele 1805 SHEA CENTER DR, SUITE 100 HIGHLANDS RANCH CO 80129 303 858-1800

AVILA MARIA AND AVILA SALOMON 5464 MALAYA ST DENVER CO 80249-8571 GIDLEY GARRETT SETH AND GIDLEY ASHLEY HILLARY 50 ASPEN VLG ASPEN CO 81611-9652

BLUE EAGLE LLC 288 CLAYTON ST STE 303 DENVER CO 80206-4810

GOMEZ JESUS M 16747 E 97TH PL COMMERCE CITY CO 80022-7130

CARDENAS CABRAL MANUEL 562 NILE ST AURORA CO 80010-4732

IMBODEN LLC 1265 YELLOW PINE AVE BOULDER CO 80304-2264

CHANG IRVING 22479 E FAIR PL AURORA CO 80015 KELLEY TRUCKING INC 6201 MC INTYRE ST GOLDEN CO 80403

CHANG IRVING 22479 E FAIR PL AURORA CO 80015-6637 L AND S CAPITAL LTD 800 US HIGHWAY 36 BYERS CO 80103-9700

CHELSEA INVESTMENTS LLC 5700 S QUEBEC ST STE 102 GREENWOOD VILLAGE CO 80111-2009 LARSON LANNY J AND LARSON DEBORAH L TRUSTEES OF THE

LARSON REVOCABLE TRUST 15 RAINBOW VALLEY RD PLACITAS NM 87043-8800

COPELAND HOLDING LLC 6397 W PRENTICE AVE LITTLETON CO 80123-5195 LUNA MAURA AND HERRERA DAVID 3500 KALISPELL ST AURORA CO 80011-1500

DANKO DANNI R AND DANKO L R UND 2/3 INT AND CERVI MIKE UND 1/3 INT 2671 SOUTH KEARNEY ST DENVER CO 80222 MESTEPEY TIMOTHY L UND 1/2 INT AND MESTEPEY JAMES R UND 1/2 INT 1140 S DOVER ST

LAKEWOOD CO 80232-5247

DAVIS FARM LLC C/O DENNIS T DAVIS DENVER CO 80123-2418 MUEGGE FARMS LLC C/O DAN WATTS 2835 S WILLIAMS ST DENVER CO 80210-6334

GCSA LLC PO BOX 5 WATKINS CO 80137-0005 PUBLIC SERVICE CO OF COLORADO C/O PROPERTY AND LOCAL TAXES PO BOX 1979 DENVER CO 80201-1979 QUALLS AND PALMER LLC 6288 STATION MILL DR PEACHTREE CORNERS GA 30092-1890

VAUGHN KAREN J AND VAUGHN MICHAEL L 12575 TUCSON ST HENDERSON CO 80640-9447

WATKINS NORTH LLC 3117 E 7TH AVENUE DENVER CO 80206-3914

WESTERN TRANSPORT LLC 1331 17TH ST STE 1000 DENVER CO 80202-1566

WOOD JIMMY G AND DETTMER MALLERY J PO BOX 174 WATKINS CO 80137-0174

CURRENT RESIDENT 6657 IMBODEN RD WATKINS CO 80137-7223

CURRENT RESIDENT 33000 E 72ND AVE WATKINS CO 80137-8930

CURRENT RESIDENT 6995 IMBODEN RD WATKINS CO 80137-8934

CURRENT RESIDENT 33505 E 72ND AVE WATKINS CO 80137-8936

CURRENT RESIDENT 6455 IMBODEN RD WATKINS CO 80137-8944

## **CERTIFICATE OF POSTING**



I, David DeBoskey do hereby certify that I posted the subject property at 6539 Imboden Road on June 28th, 2022 in accordance with the requirements of the Adams County Development Standards and Regulations.

David DeBoskey

# GCSA Event Center RCU2021-00023


6539 Imboden Rd

Community & Economic Development Department

August 2nd, 2022

Planning Commission Public Hearing

Presented by: David DeBoskey, Planner I

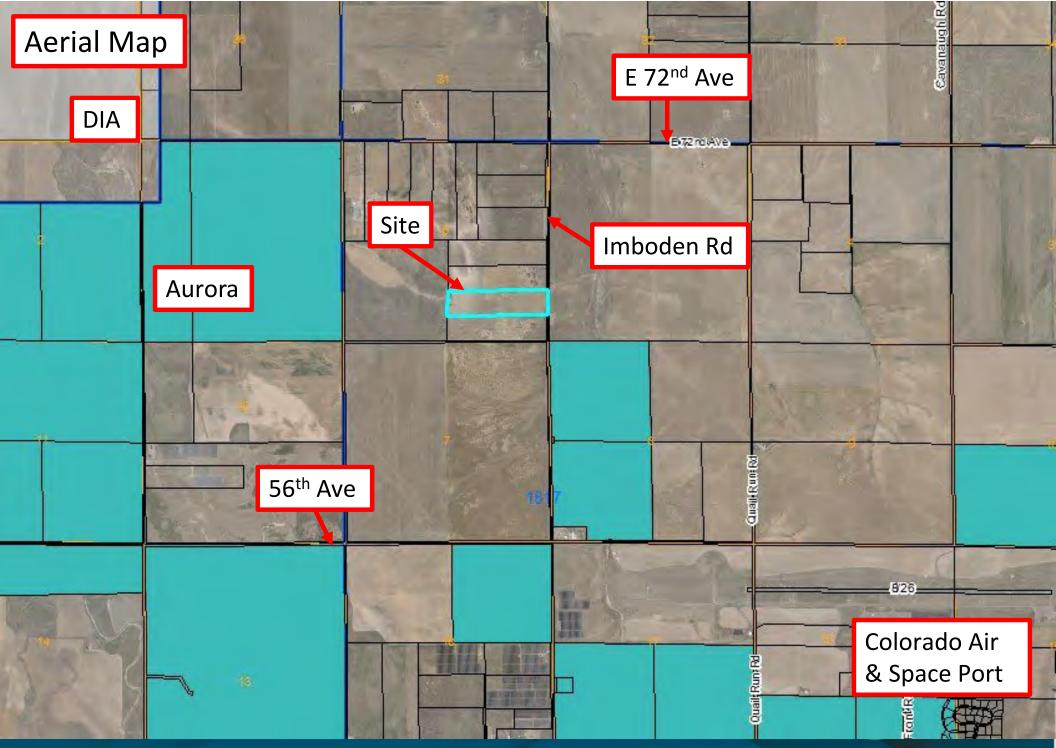


# Request

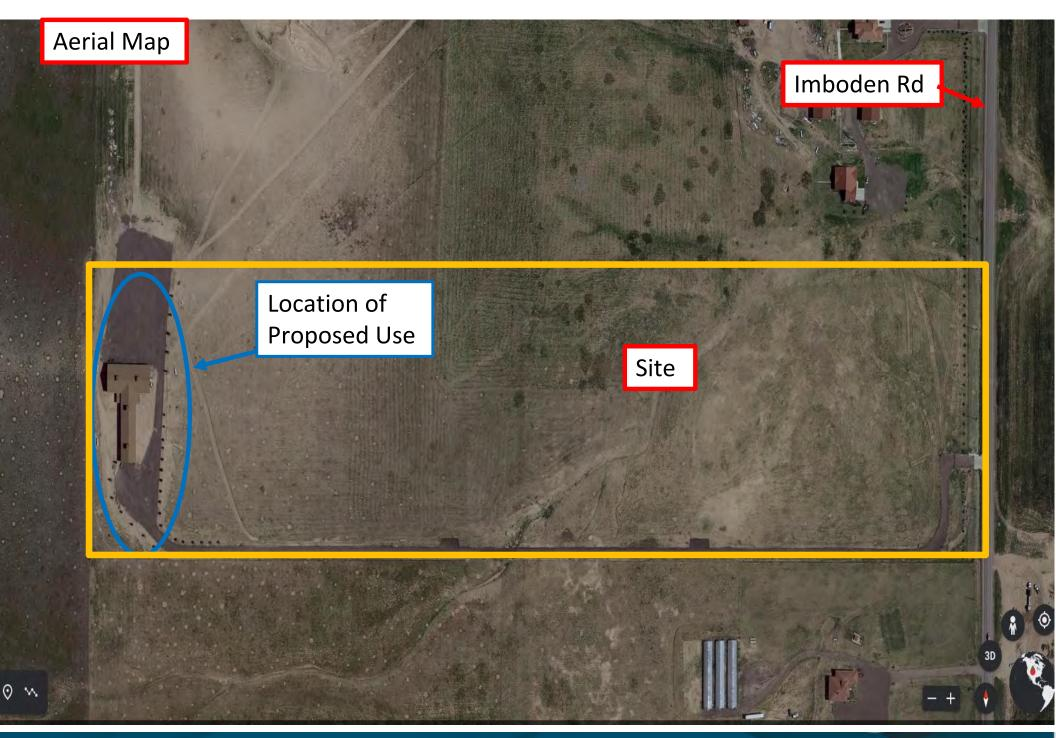
## **Conditional Use Permit**

- Event Center (Indoor Commercial Use) in A-3 zoned lot.
- Staff Recommendation
  - 2 years

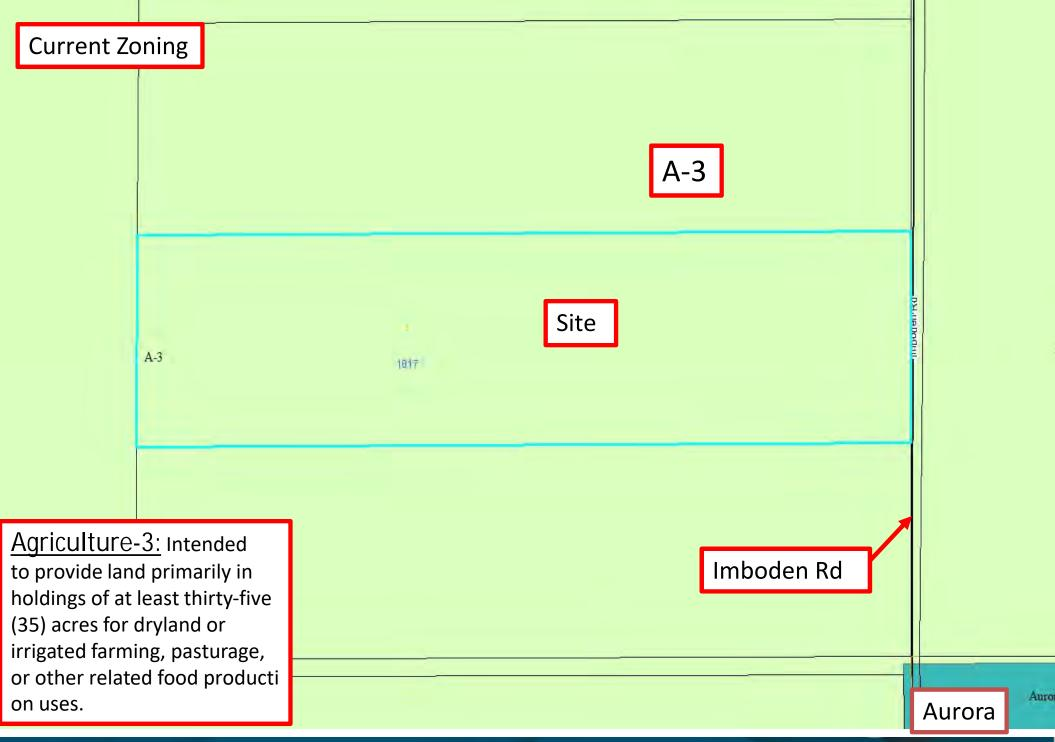




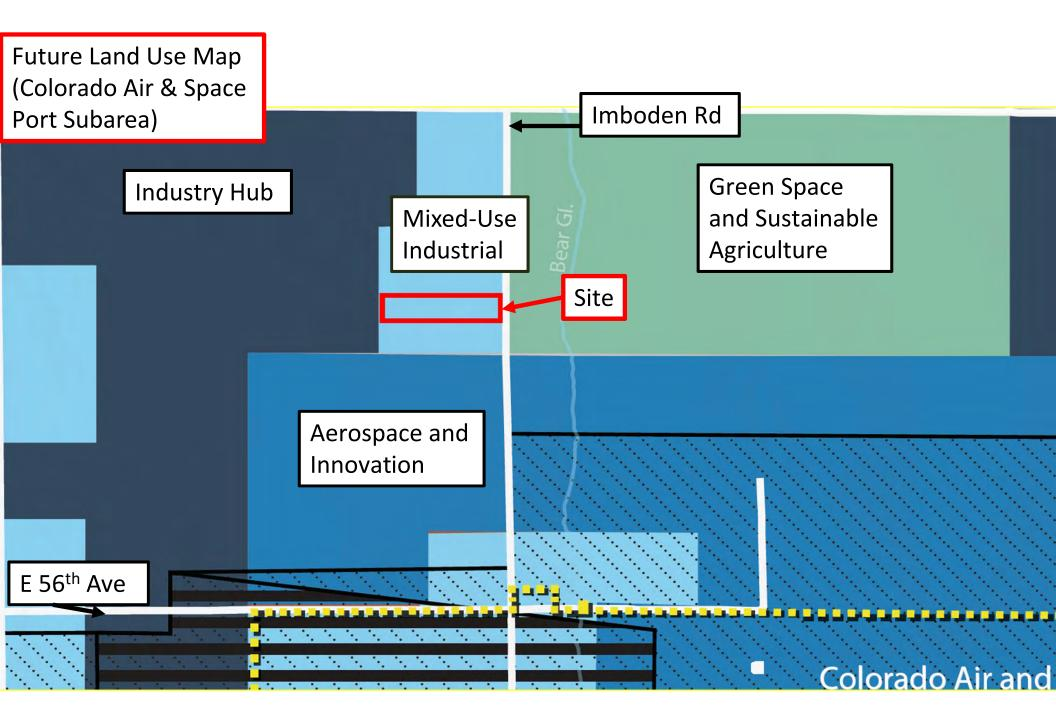














# Mixed Use Industrial

(Colorado Air & Space Port Subarea Plan)

- Intended to provide a variety of employment-focused land uses, including light industrial, commercial and civic uses.
  - Supportive Land Uses: Retail, office, and hospitality
- Intended to provide transition between mixed-use areas and heavier intensity employment areas, like industry hub and aerospace and innovation character areas.

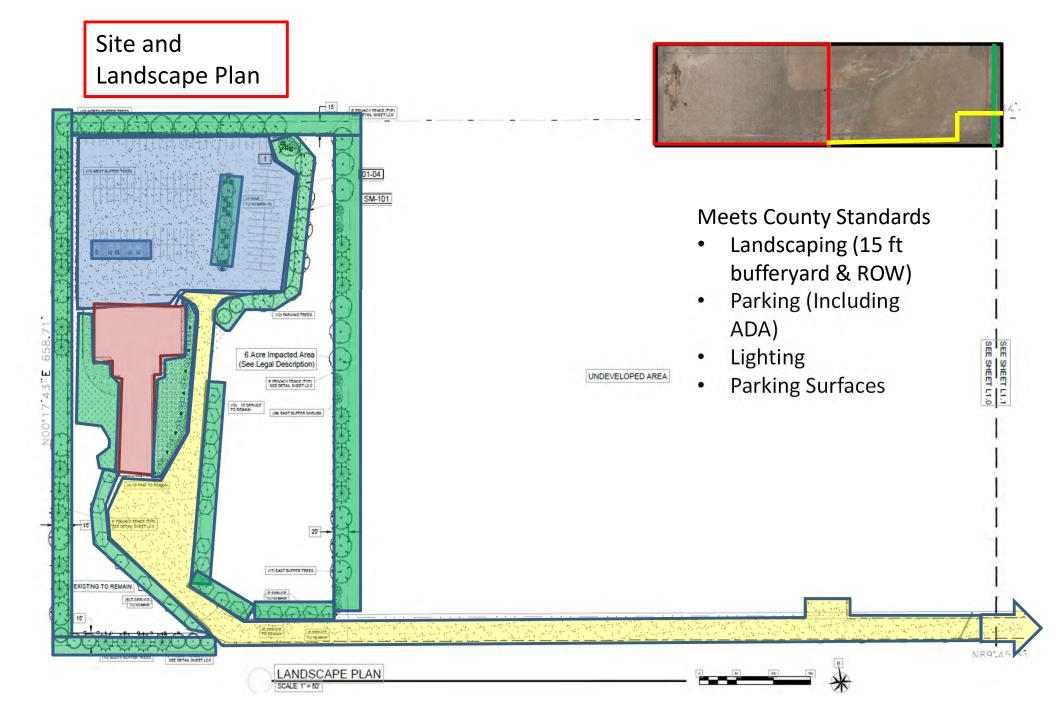


## Criteria for Conditional Use Permit

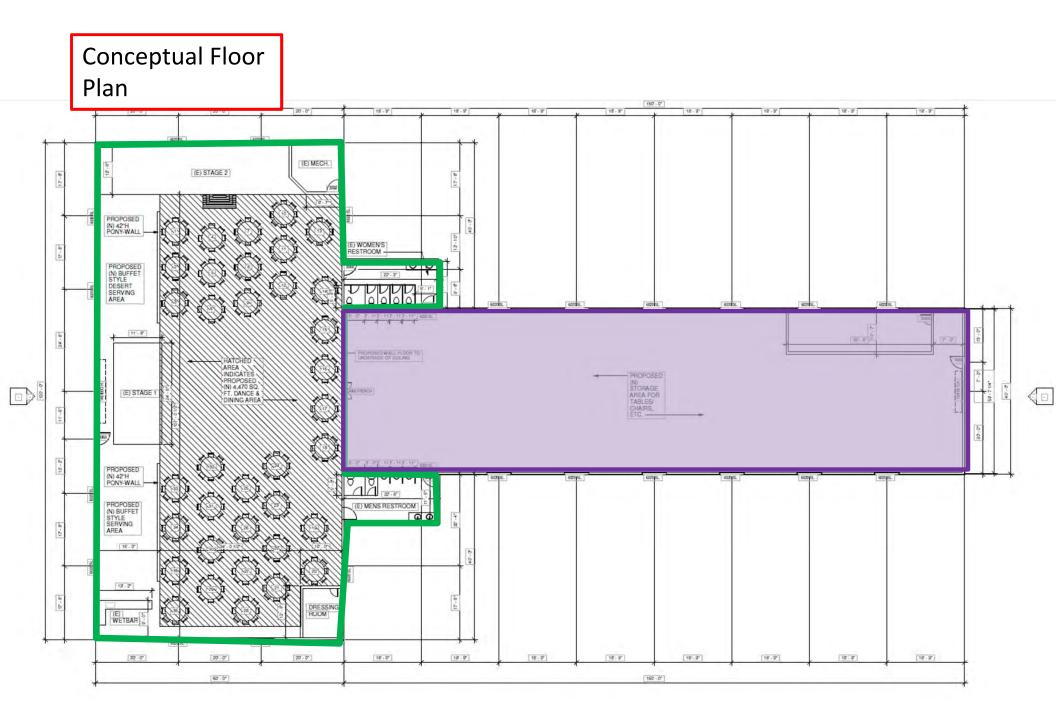
Section 2-02-09-06

- 1. Permitted in zone district
- 2. Consistent with performance standards
- 3. Complies with performance standards
- 4. Harmonious, & compatible
- 5. Addressed all off-site impacts
- 6. Site suitable for use
- 7. Convenient and functional layout of site plan
- 8. Adequate services


















# Referral Comments

Notifications Sent	# Comments Received
30*	2

<sup>\*</sup> Property owners and occupants within 1 mile

- One letter of concern: Road Safety, Noise and Trespassing
- One letter of support
- Responding with Concern: TCHD, CDPHE and Adams County Code Compliance
- Responding without Concern: Adams County Sheriff, CDOT, DIA, Lumen, RTD



# Planning Commission/ Staff Recommendation

(RCU2021-00023 – GCSA Event Center)

## PC Update:

July 14, 2022

Approval (5-0) with 8 Findings, 6 Conditions Precedent, 6

Conditions, and 9 Notes

1 public comment

Concerns: Road Safety, Littering

## **Staff Recommendation:**

Staff recommends APPROVAL of the subject request (RCU2021-00023) with 4 Findings-of-Fact.

## **Recommended Expiration:**

Staff recommendation: 2 years



# Recommended Findings-of-Fact

- 1. The conditional use is permitted in the applicable zone district.
- 2. The conditional use is consistent with the purposes of these standards and regulations.
- The conditional use will comply with the requirements of these standards and regulations, including but not limited to, all applicable performance standards.
- 4. The conditional use is compatible with the surrounding area, harmonious with the character of the neighborhood, not detrimental to the immediate area, not detrimental to the future development of the area, and not detrimental to the health, safety, or welfare of the inhabitants of the area and the County.
- 5. The conditional use permit has addressed all off-site impacts.
- 6. The site is suitable for the proposed conditional use including adequate usable space, adequate access, and absence of environmental constraints.
- 7. The site plan for the proposed conditional use will provide the most convenient and functional use of the lot including the parking scheme, traffic circulation, open space, fencing, screening, landscaping, signage, and lighting.
- 8. Sewer, water, storm water drainage, fire protection, police protection, and roads are to be available and adequate to serve the needs of the conditional use as designed and proposed.



## Recommended Conditions Precedent

- 1. The applicant shall obtain a change in occupancy for the barn prior to operating the event center.
- 2. The applicant shall obtain a letter of approval from the Bennett Fire Protection District as part of the building permit and change in occupancy permitting processes
- 3. The applicant shall obtain a Use Permit from the Tri-County Health Department (TCHD) or other applicable health department to change the use on the property from residential to commercial as it applies to the on-site wastewater treatment system. All written requirements within an October 12, 2021 letter from TCHD shall be met.
- 4. The applicant shall install all required landscaping and parking per the approved plans and receive a passing inspection or bond for the landscaping.
- 5. The applicant shall submit an engineering review application to receive formal approval of engineering reports and Civil Site Construction documents. All onsite and offsite civil improvements must be permitted, inspected, and approved by the Adams County Public Works Department prior to Certificate of Occupancy.
- 6. A "Notice to Proceed" will be issued upon the County receiving documentation from the applicant demonstrating that all Conditions Precedent have been met. Only when the applicant has received this notice, is the proposed use allowed conditionally.



# Recommended Conditions

- 1. The Conditional Use Permit shall expire on August 2, 2024 (2 years).
- All parking for participants shall be located on the subject property. All vehicle parking and drive lanes shall be on an approved surface, such as recycled asphalt.
- 3. Per the February 28, 2022 Colorado Department of Public Health and Environment (CDPHE) letter, the applicant shall track indoor water usage and event population at every event for a minimum of two years and provide a report of such data to the local health department on an annual basis. Should the data show that the wastewater flows exceed 2,000 GPD on the maximum monthly average flow, the TCHD permit terminates, and the OWTS becomes subject to review from the CDPHE.
- 4. The hours of operation are only permitted to be from 3 p.m-12 a.m.
- 5. Occupant load of the barn shall be determined at the time of building safety review and shall not be exceeded at any time.
- 6. The Conditional Use Permit shall only permit the subject use to occur within the 4,470 sq ft of the barn identified on the floor plan and within the roughly six acres shown the site plan. Any extension of space of the subject use within the larger lot and within the existing barn, which is approximately 39 acres and 13, 200 sq ft respectively, shall require an amendment to the conditional use permit.



# Recommended Notes

- 1. The Conditional Use Permit will expire on August 2, 2023, if the applicants do not apply for and receive a change in occupancy through a building permit issued by the County.
- 2. All applicable building, zoning, health, engineering, and fire codes shall be adhered to with this request.
- Permanent roadway improvements related to traffic impacts generated by the use will need to be reevaluated with subsequent conditional use permits.
- 4. Additional drainage information may be required prior to building permit issuance.
- 5. All operations shall conform to the Indoor Commercial Recreation/Entertainment and Event Center performance standards, as required by Section 4-09-02-12 and Section 4-09-02-12-03 of the County's Development Standards.
- 6. The applicant shall not exceed the maximum sound pressure level allowed in A-3 zoning. Sound pressure levels are measured in decibels (db). The maximum allowed sound pressure levels in the A-3 zone district are the following: Daytime (7 am 10pm: 80db) and Nighttime (10pm 7am: 75db).
- 7. Any noise complaints received by the county shall be considered upon reevaluation of subsequent conditional use permits.
- 8. Per the February 28, 2022 CDPHE letter, if the event center includes a kitchen other than a warming kitchen, CDPHE will require an additional review of the OWTS capacity.
- 9. Per the February 28, 2022 CDPHE letter, if the event center includes a dishwasher, CDPHE will require an additional review of the OWTS capacity.

