

#### **Board of County Commissioners**

Eva J. Henry - District #1 Charles "Chaz" Tedesco - District #2 Emma Pinter - District #3 Steve O'Dorisio - District #4 Lynn Baca - District #5

#### PUBLIC HEARING AGENDA

NOTICE TO READERS: The Board of County Commissioners' meeting packets are prepared several days prior to the meeting. This information is reviewed and studied by the Board members to gain a basic understanding, thus eliminating lengthy discussions. Timely action and short discussion on agenda items does not reflect a lack of thought or analysis on the Board's part. An informational packet is available for public inspection in the Board's Office one day prior to the meeting.

#### THIS AGENDA IS SUBJECT TO CHANGE

Tuesday February 1, 2022 9:30 AM

Watch the virtual meeting through our You Tube Channel https://www.youtube.com/channel/UC7KDbF1XykrYlxnfhEH5XVA

- 1. ROLL CALL
- 2. PLEDGE OF ALLEGIANCE
- 3. MOTION TO APPROVE AGENDA
- 4. AWARDS AND PRESENTATIONS
  - A. Emergency Rental Assistance Program Recognition
  - **B.** Proclamation of February 1 March 1, 2022 as Black History Month
  - C. Proclamation of February 1, 2022 as the Start of the Chinese and Korean

New Years

#### 5. PUBLIC COMMENT

A. Citizen Communication

Members of the public may submit written comments on any matter within the Board's subject matter jurisdiction or request to speak at the meeting through our eComment system at https://adcogov.legistar.com/Calendar.aspx

Residents are encouraged to submit comments, prior to the meeting, through written comment using eComment; eComment is integrated with the published meeting agenda and individuals may review the agenda item details and indicate their position on each item. A request to speak at the meeting may also be submitted using the eComment feature. You will be prompted to set up a user profile to allow you to comment, which will become part of the official public record. The eComment period opens when the agenda is published and closes at 4:30 p.m. the Monday prior to the noticed meeting.

#### **B.** Elected Officials' Communication

#### 6. CONSENT CALENDAR

<b>A.</b>	List of Expenditures	Under the Dates	of January	10-14, 2022

- **B.** List of Expenditures Under the Dates of January 17-21, 2022
- C. Minutes of the Commissioners' Proceedings from January 25, 2022
- Resolution Acknowledging and Approving the Holding of a Public Hearing on the Plan of Finance, the Issuance by the Housing Authority of the County of Adams, State of Colorado of that Certain Not to Exceed \$8,000,000 (Together with a like Amount of Refunding Notes) Multifamily Housing Revenue Note (Casa Redonda de Vigil Apartments Project) Series 2022 (The "Note") and the Use of the Proceeds of the Note to Finance the Acquisition, Construction, Improvement, Equipping and Placing in Service of the Multifamily Housing Apartment Complex known as Casa Redonda de Vigil Apartments by Casa Redonda LLLP
- E. Resolution Approving Memorandum of Understanding between Adams County and Intervention Community Corrections Services for the Third Round of Facility Payments for the 2021-2022 State Fiscal Year
- F. Resolution Approving Memorandum of Understanding between Adams County and CoreCivic, Inc. for the Third Round of Facility Payments for the 2021-2022 State Fiscal Year
- G. Resolution Approving Facility Use Agreement with CovidCheck Colorado for COVID-19 Testing at the Canning Center Building at the Riverdale Regional Park
- **H.** Resolution Approving the Tax Year 2021 Colorado Parks and Wildlife Impact Assistance Grant Application
- Resolution for Final Acceptance of the Public Improvements Constructed at the Red Central Industrial Subdivision, Filing No. 2, 1210 E 73rd Ave., (Case Numbers: PRC2018-00021, PLT2019-00015, PLT2019-00021, EGR2019-00020, SUB2019-00009, INF2019-00058, SIA2019-00018, CSI2019-00023)
- J. Resolution Adopting Commissioners' 2022 Reorganization

#### 7. NEW BUSINESS

#### A. COUNTY MANAGER

1. Resolution Approving Task Order Two to the Agreement between Adams County and Populous, Inc., in the Amount Of \$248,770.00 for Architectural and Design Services for the Adams County Multi-Use Arena at the Riverdale Regional Park

### **B. COUNTY ATTORNEY**

### 8. LAND USE HEARINGS

#### A. Cases to be Heard

- 1. RCU2020-00036 Potomac Boat & RV Storage
- 2. PLT2021-00020 Berkeley Hills, Filing 2 Preliminary Plat
- 3. PLN2021-00011 Square Lake Subarea Plan

### 9. ADJOURNMENT

AND SUCH OTHER MATTERS OF PUBLIC BUSINESS WHICH MAY ARISE

#### **Proclamation**

"Black History Month"

February 1- March 1, 2022

**Whereas**, each year, the United States observes Black History Month (also known as African American History Month) by celebrating the culture, heritage, and countless contributions by people who identify as African Americans or Black and recognizing their central role in U.S. history; and,

**Whereas**, the population of Adams County is approximately 3.5% African American or Black; and

**Whereas**, Adams County was featured in the Washington Post in 2021 as one of 64 counties in America with the majority of the population identifying as people of color; and,

**Whereas**, what began in 1926 as Negro History Week under the Association for the Study of Negro Life and History was expanded by President Gerald Ford in 1976 to cover the entire month starting on February 1 and ending on March 1; and,

**Whereas**, this year's theme, "Black Health and Wellness," invites us to celebrate African American or Black History and to reflect on the legacy of not only Black scholars and medical practitioners in Western medicine, but also acknowledge others such as birth workers, doulas, midwives, naturopaths, herbalists, and consider activities, rituals, and initiatives that Black communities have done to foster good physical, emotional, and mental health and wellness; and,

**Whereas**, although too numerous to recognize individually by name, African Americans or Blacks have also served and continue to serve as civil rights leaders and community organizers, politicians, soldiers, educators, journalists, first responders, pioneers in art and science, healthcare professionals, athletes, inventors, entertainers, and so much more; and,

**Whereas**, individuals who identify as African American or Black continue their rich history of significant and diverse contributions to the cultural, educational, economic, and political vitality of Adams County.

**How, Therefore, be it Resolved,** that the Adams County Board of Commissioners, of the County of Adams, State of Colorado, Proclaims February 1 - March 1, 2022 as

#### "Black History Month"

and encourages all residents to honor the rich diversity of the African American or Black community and celebrate the many ways they contribute to our nation and society.

In Witness whereof, we have set our hands and caused the seal of the county to be affixed February 1, 2022.

#### Proclamation

"Start of Chinese and Korean New Years"

February 1, 2022

**Whereas**, each year, the International community observes the Chinese and Korean New Years, this year starting on February 1<sup>st</sup>, with celebrations taking place around the world for 15 days for the Chinese New Year and typically 3 days for the Korean New Year; and,

**Whereas**, the population of Adams County is approximately 3.8% Asian; and,

**Whereas**, each year is represented by the Yang or Yin form of one of the five elements and one of the 12 animals from the Chinese zodiac; and,

**Whereas**, this year is considered the Yang Water Tiger because the year's ending digit lands on a 2, which symbolizes a Yang year while the rest of the Chinese calendar has entered its fifth element and third zodiac sign, water and tiger, respectively; and,

**Whereas**, people who are born during the year of the Yang Water Tiger are prophesized to have agility and eloquence, be brave, self-assured, and competitive, according to the Chinese zodiac; and,

**Whereas**, neighboring countries in Asia have created their own celebrations influenced by the Chinese New Year.

**Row, Therefore, be it Resolved,** that the Adams County Board of Commissioners, of the County of Adams, State of Colorado, proclaims February 1st as the start of the 2022

#### "Chinese and Korean New Years"

and encourages all residents to honor the rich diversity of the Asian community and celebrate the many ways they contribute to our nation and society.

In witness whereof, we have set our hands and caused the seal of the county to be affixed February 1, 2022.

## County of Adams

#### **Net Warrant by Fund Summary**

Fund	Fund	
Number	Description	Amount
1	General Fund	4,195,220.71
4	Capital Facilities Fund	2,402,235.98
5	Golf Course Enterprise Fund	45,800.45
6	Equipment Service Fund	41,362.02
7	Stormwater Utility Fund	6,684.50
13	Road & Bridge Fund	193,998.26
19	Insurance Fund	559,362.55
27	Open Space Projects Fund	48,988.00
28	Open Space Sales Tax Fund	125,230.50
30	Community Dev Block Grant Fund	128,798.11
31	Head Start Fund	26,698.04
34	Comm Services Blk Grant Fund	10,476.53
35	Workforce & Business Center	7,537.73
43	Colorado Air & Space Port	10,445.28
50	FLATROCK Facility Fund	965.61
94	Sheriff Payables	1,548.00
		7,805,352.27

# County of Adams

1	General	77
	t -enera	ı Kuna

Warrant	Supplier No	Supplier Name	Warrant Date	Amount
00008478	383698	ALLIED UNIVERSAL SECURITY SERV	1/12/2022	7,135.52
00008479	1008782	ANGEL ARMOR LLC	1/12/2022	1,842.92
00008480	1054420	BAWDEN JANAE A	1/12/2022	500.00
00008481	378404	CARUSO JAMES LOUIS	1/12/2022	3,075.00
00008482	1052521	COCREATE COEVOLVE LLC	1/12/2022	500.00
00008485	1213933	PUFFENBERGER IAN JAMES	1/12/2022	6,100.00
00008486	1053561	SIEGEL THOMAS WEIL	1/12/2022	250.00
00008487	7967	SKAGGS PUBLIC SAFETY UNIFORM &	1/12/2022	4,551.50
00008492	383698	ALLIED UNIVERSAL SECURITY SERV	1/13/2022	55,758.47
00008494	1189197	MCFARLANE JOHN BRUCE	1/13/2022	100.00
00008497	1005579	TEHAN JENNIFER	1/13/2022	57.00
00008500	671123	FOUND MY KEYS	1/14/2022	1,874.64
00766642	116716	FIVE STAR EDUCATION FOUNDATIO	1/13/2022	3,780.00
00766643	1117066	AB LITIGATION SERVICES	1/13/2022	332.28
00766644	410759	ABC LEGAL SERVICES	1/13/2022	19.00
00766646	5513	ADAMS COUNTY 4-H PROGRAMS COMM	1/13/2022	8,448.00
00766648	91631	ADAMSON POLICE PRODUCTS	1/13/2022	451.92
00766649	311872	ADCO COMMUNITY & ECONOMIC DEVE	1/13/2022	25.00
00766655	77051	ALPINE CREDIT, INC	1/13/2022	19.00
00766656	1229203	AMERICAN DATAPATH INC	1/13/2022	16,600.00
00766657	228213	ARAMARK REFRESHMENT SERVICES	1/13/2022	170.62
00766659	322973	ARMORED KNIGHTS INC	1/13/2022	3,212.45
00766662	1266363	AVILEZ CRUZ JENA	1/13/2022	20.00
00766664	1266624	BERNAL YVONNE K	1/13/2022	19.00
00766667	1266481	BOJORQUEZ MARY	1/13/2022	19.00
00766668	1265858	BURKHART KEVIN	1/13/2022	40.00
00766669	1266422	CAPRICE REALTY INVESTMENTS LLC	1/13/2022	250.00
00766671	1266618	CARREL CASSIDI JUNE	1/13/2022	19.00
00766672	2509	CCI	1/13/2022	70,000.00
00766673	90207	CHARM TEX	1/13/2022	19,470.00
00766674	1266482	CHAVEZ EDUARDO	1/13/2022	19.00
00766675	1266258	CHAVIRA RAQUEL	1/13/2022	30.00
00766677	647801	CML SECURITY LLC	1/13/2022	15,727.09
00766678	282440	COLO COMMUNICATIONS & UTILITY	1/13/2022	3,300.00
00766681	5407	COLO DEPT OF LABOR & EMPLOYME	1/13/2022	175.00
00766686	42984	CORECIVIC INC	1/13/2022	10,866.00

2

1 General Fund	
----------------	--

Warrant	Supplier No	Supplier Name	Warrant Date	Amount
00766687	1266619	CORNELL JON WESLEY	1/13/2022	66.00
00766688	1210800	COVID - 19 EVICTION DEFENSE PR	1/13/2022	3,360,365.59
00766689	1266604	CULLUM RASHELLE	1/13/2022	200.00
00766691	1266483	DELACRUZ MARTINEZ MARIA	1/13/2022	19.00
00766694	1174678	ELECTRONIC RECYCLERS INTERNATI	1/13/2022	2,406.61
00766696	1189191	FABCO INDUSTRIES INC	1/13/2022	12,454.92
00766699	47723	FEDEX	1/13/2022	17.54
00766700	1266548	FINANCIAL LITERACY FIRST	1/13/2022	3,250.00
00766701	12689	GALLS LLC	1/13/2022	10,185.08
00766704	317979	GILLILAND ROBERT NELSON	1/13/2022	66.00
00766705	438625	GOVERNOR'S OFFICE OF IT	1/13/2022	2,237.22
00766706	1004844	GPS SERVERS LLC	1/13/2022	19.00
00766707	1266617	GURULE CHEYANNE	1/13/2022	19.00
00766708	14991	HELTON & WILLIAMSEN PC	1/13/2022	2,792.50
00766709	38860	HLP INC	1/13/2022	24,000.00
00766710	1266745	HOSLER DANIEL RAYMOND	1/13/2022	66.00
00766711	32276	INSIGHT PUBLIC SECTOR	1/13/2022	11,458.48
00766713	44965	INTERVENTION COMMUNITY CORRECT	1/13/2022	8,260.00
00766714	746356	J. BROWER PSYCHOLOGICAL SERVIC	1/13/2022	1,500.00
00766716	1266622	KEMPLER CHRISTY	1/13/2022	66.00
00766718	1266746	KLEIN BRAD D	1/13/2022	66.00
00766720	1266605	LOVI LESLIE	1/13/2022	50.00
00766722	1266367	MASCIOTRO MALLORIE	1/13/2022	50.00
00766723	51274	MCDONALD YONG HUI V	1/13/2022	4,055.76
00766724	484131	METRO COLLECTION SERVICE	1/13/2022	38.00
00766725	1266623	MILLER MARK	1/13/2022	66.00
00766726	374475	MOORE LAW GROUP APC	1/13/2022	38.00
00766727	93018	MURPHY RICK	1/13/2022	5,229.20
00766730	8816490	NACO NATL ASSOC OF COUNTIES	1/13/2022	7,703.00
00766732	570347	NELSON AND KENNARD	1/13/2022	76.00
00766733	1266614	OESTMANN MELODY	1/13/2022	19.00
00766734	1266739	ONTIVEROS TITO FREDDY	1/13/2022	19.00
00766735	1266747	PAUL H STEVENS ATTORNEY AT LAW	1/13/2022	66.00
00766736	12691	PEARL COUNSELING ASSOCIATES	1/13/2022	6,365.00
00766737	724935	PORTSCHELLER KELLY L	1/13/2022	122.00
00766738	44703	QUICKSILVER EXPRESS COURIER	1/13/2022	125.19

**General Fund** 

Page -

3

Warrant	Supplier No	Supplier Name	Warrant Date	Amount
00766739	1266625	REMIGIO ERIKA	1/13/2022	19.00
00766742	1266894	ROCKY MOUNTAIN SOUND LIGHT & V	1/13/2022	3,277.36
00766743	1266744	SAHLI SUNDBY ANN COLLEEN	1/13/2022	66.00
00766746	26297	SENIORS RESOURCE CENTER INC	1/13/2022	38,313.40
00766748	1266743	SHCJ ENTERPRISES INC	1/13/2022	66.00
00766750	25335	STANLEY CONVERGENT SECURITY S	1/13/2022	5,746.70
00766755	599714	SUMMIT FOOD SERVICE LLC	1/13/2022	113,600.78
00766756	52553	SWEEP STAKES UNLIMITED	1/13/2022	45.00
00766757	52553	SWEEP STAKES UNLIMITED	1/13/2022	30.00
00766760	1266616	TRETO EMILIA	1/13/2022	66.00
00766762	666214	TYGRETT DEBRA R	1/13/2022	925.00
00766763	300982	UNITED SITE SERVICES	1/13/2022	312.00
00766766	8076	VERIZON WIRELESS	1/13/2022	120.03
00766770	13822	XCEL ENERGY	1/13/2022	356.66
00766771	13822	XCEL ENERGY	1/13/2022	681.84
00766807	72554	AAA PEST PROS	1/14/2022	2,090.00
00766810	91631	ADAMSON POLICE PRODUCTS	1/14/2022	330.30
00766811	1128011	ADT COMMERCIAL LLC	1/14/2022	1,348.08
00766812	8579	AGFINITY INC	1/14/2022	50.00
00766814	14661	AMERIGAS DENVER 1012	1/14/2022	1,724.15
00766816	228213	ARAMARK REFRESHMENT SERVICES	1/14/2022	1,095.96
00766818	12514	AVIS RENT A CAR SYSTEM INC	1/14/2022	1,345.46
00766819	43146	BRIGHTON CITY OF	1/14/2022	1,865.53
00766820	43146	BRIGHTON CITY OF	1/14/2022	568.81
00766823	2509	CCI	1/14/2022	150.00
00766824	514396	CENTRAL COLO WATER CONSERVANCY	1/14/2022	5,712.00
00766825	37266	CENTURY LINK	1/14/2022	85.00
00766826	255194	CHAMBERS HOLDINGS LLC	1/14/2022	17,467.35
00766830	43659	CINTAS FIRST AID & SAFETY	1/14/2022	55.58
00766833	4878	COLO BARRICADE CO	1/14/2022	6,559.50
00766836	209334	COLO NATURAL GAS INC	1/14/2022	125.19
00766837	2157	COLO OCCUPATIONAL MEDICINE PHY	1/14/2022	398.00
00766839	252174	COLORADO COMMUNITY MEDIA	1/14/2022	40.00
00766842	13565	CORE ELECTRIC COOPERATIVE	1/14/2022	22.16
00766843	8154	COUNTY SHERIFFS OF COLO	1/14/2022	17,911.00
00766844	163136	DEEP ROCK WATER	1/14/2022	98.23

Warrant	Supplier No	Supplier Name	Warrant Date	Amount
00766845	430532	EASTERN ADAMS COUNTY METROPOLI	1/14/2022	805.30
00766846	13409	EASTERN DISPOSE ALL	1/14/2022	163.50
00766848	13895	EL PASO COUNTY SHERIFF	1/14/2022	9.50
00766849	23417	ERGOMETRICS & APPLIED PERSONNE	1/14/2022	75.00
00766854	957168	GORMLEY TABATHA	1/14/2022	2,500.00
00766855	1139533	GREAT LAKES HOTEL SUPPLY COMPA	1/14/2022	17,455.00
00766856	350168	HOFFER MICHELLE L	1/14/2022	200.00
00766861	192058	LADWIG MICHAEL V MD PC	1/14/2022	256.00
00766862	40843	LANGUAGE LINE SERVICES	1/14/2022	1,040.58
00766863	36861	LEXIS NEXIS MATTHEW BENDER	1/14/2022	2,181.11
00766864	99101	MESA COUNTY SHERIFF'S OFFICE	1/14/2022	24.10
00766865	357044	MILE HIGH FLEA MARKET	1/14/2022	25.00
00766867	1225396	NATIONAL SUBROGATION SERVICES	1/14/2022	412.14
00766868	16428	NICOLETTI-FLATER ASSOCIATES	1/14/2022	548.00
00766869	6703	NORTH METRO FIRE RESCUE	1/14/2022	123,664.00
00766872	192059	POINT SPORTS/ERGOMED	1/14/2022	360.00
00766874	837076	PSYCHOLOGICAL DIMENSIONS	1/14/2022	2,525.00
00766875	661704	RIDEN, KATHERINE E	1/14/2022	684.64
00766876	51032	ROTARY CLUB OF NORTHGLENN THOR	1/14/2022	275.00
00766879	13538	SHRED-IT	1/14/2022	50.00
00766880	13932	SOUTH ADAMS WATER & SANITATION	1/14/2022	156.64
00766881	227044	SOUTHWESTERN PAINTING	1/14/2022	2,345.00
00766883	33604	STATE OF COLORADO	1/14/2022	39.50
00766884	33604	STATE OF COLORADO	1/14/2022	2.19
00766886	13949	STRASBURG SANITATION	1/14/2022	78.45
00766887	599714	SUMMIT FOOD SERVICE LLC	1/14/2022	11,928.04
00766888	80267	SWIMS DISPOSAL	1/14/2022	95.00
00766891	3333	U S POSTMASTER	1/14/2022	8,100.00
00766892	1007	UNITED POWER (UNION REA)	1/14/2022	65.97
00766893	1007	UNITED POWER (UNION REA)	1/14/2022	57.22
00766894	1007	UNITED POWER (UNION REA)	1/14/2022	854.52
00766905	28617	VERIZON WIRELESS	1/14/2022	2,020.70
00766906	8294	WAL-MART #1231	1/14/2022	180.00
00766907	544338	WESTAR REAL PROPERTY SERVICES	1/14/2022	28,743.86
00766908	355856	WESTERN DETENTION	1/14/2022	22,827.00
00766909	226702	WESTMINSTER ROTARY FOUNDATION	1/14/2022	2,500.00

5

1	General Fund	
---	--------------	--

Warrant	Supplier No	Supplier Name	Warrant Date	Amount
00766911	13822	XCEL ENERGY	1/14/2022	1,727.34
00766912	13822	XCEL ENERGY	1/14/2022	1,050.52
00766913	13822	XCEL ENERGY	1/14/2022	10,475.16
00766914	13822	XCEL ENERGY	1/14/2022	2,427.76
00766915	13822	XCEL ENERGY	1/14/2022	446.31
00766916	13822	XCEL ENERGY	1/14/2022	137.70
00766917	13822	XCEL ENERGY	1/14/2022	353.99
00766918	13822	XCEL ENERGY	1/14/2022	3,673.83
00766919	13822	XCEL ENERGY	1/14/2022	557.71
00766920	13822	XCEL ENERGY	1/14/2022	1,278.96
00766921	13822	XCEL ENERGY	1/14/2022	1,385.77
00766922	13822	XCEL ENERGY	1/14/2022	6,340.84
00766923	13822	XCEL ENERGY	1/14/2022	927.58
00766924	13822	XCEL ENERGY	1/14/2022	951.82
00766925	13822	XCEL ENERGY	1/14/2022	578.94
00766926	13822	XCEL ENERGY	1/14/2022	8,223.81
00766927	13822	XCEL ENERGY	1/14/2022	228.86
00766928	13822	XCEL ENERGY	1/14/2022	243.28
			Fund Total	4,195,220.71

#### **Net Warrants by Fund Detail**

**Capital Facilities Fund** 

Warrant	Supplier No	Supplier Name	Warrant Date	Amount
00008501	104910	SAUNDERS CONSTRUCTION INC	1/14/2022	274,371.91
00766698	33577	FCI CONSTRUCTORS INC	1/13/2022	1,886,356.37
00766728	986500	MW GOLDEN CONSTRUCTORS	1/13/2022	750.00
00766751	740359	STANTEC ARCHITECTURE INC	1/13/2022	14,073.90
00766772	13822	XCEL ENERGY	1/13/2022	937.25
00766866	986500	MW GOLDEN CONSTRUCTORS	1/14/2022	188,127.55
00766870	949999	OFFICESCAPES OF DENVER LLLP	1/14/2022	37,619.00
			 Fund Total	2,402,235.98

#### **Net Warrants by Fund Detail**

5

Golf Course	Enterprise Fund			
Warrant	Supplier No	Supplier Name	Warrant Date	Amount
00008483	6177	PROFESSIONAL RECREATION MGMT I	1/12/2022	29,290.64
00008484	6177	PROFESSIONAL RECREATION MGMT I	1/12/2022	8,828.52
00766651	8579	AGFINITY INC	1/13/2022	1,198.31
00766690	163134	DEEP ROCK WATER	1/13/2022	171.36
00766712	2202	INTERSTATE BATTERY OF ROCKIES	1/13/2022	103.95
00766717	4958	KIMBALL MIDWEST	1/13/2022	41.55
00766719	11496	L L JOHNSON DIST	1/13/2022	2,490.07
00766731	41651	NAPA	1/13/2022	66.38
00766773	13822	XCEL ENERGY	1/13/2022	1,276.66
00766774	13822	XCEL ENERGY	1/13/2022	2,288.01
00766808	72554	AAA PEST PROS	1/14/2022	45.00
			Fund Total	45,800.45

Warrant	Supplier No	Supplier Name	Warrant Date	Amount
00766663	32682	BEARCOM WIRELESS WORLDWIDE	1/13/2022	335.00
00766697	346750	FACTORY MOTOR PARTS	1/13/2022	8,615.40
00766744	16237	SAM HILL OIL INC	1/13/2022	20,935.56
00766759	790907	THE GOODYEAR TIRE AND RUBBER C	1/13/2022	439.60
00766769	350373	WEX BANK	1/13/2022	4,671.34
00766850	1253939	ESTATE OF MICHAEL TONY WESTALL	1/14/2022	845.01
00766873	324769	PRECISE MRM LLC	1/14/2022	24.63
00766890	790907	THE GOODYEAR TIRE AND RUBBER C	1/14/2022	5,495.48
			Fund Total	41,362.02

Page -

7	Stormwater	<b>Utility Fund</b>			
	Warrant	Supplier No	Supplier Name	Warrant Date	Amount
	00766910	66910 690083 WSP USA INC	WSP USA INC	1/14/2022	6,684.50
				Fund Total	6,684.50

10

# County of Adams **Net Warrants by Fund Detail**

Road &	Bridge	Fund
	Road &	Road & Bridge

Warrant	Supplier No	Supplier Name	Warrant Date	Amount
00008491	1092	AGGREGATE INDUSTRIES	1/13/2022	40,270.42
00766652	411865	ALFRED BENESCH & CO	1/13/2022	59,241.63
00766666	49497	BFI TOWER ROAD LANDFILL	1/13/2022	1,226.75
00766685	421767	COMPASS MINERALS AMERICA INC	1/13/2022	2,241.05
00766692	26880	DENVER INDUSTRIAL SALES & SER	1/13/2022	7,920.00
00766693	128693	DREXEL BARRELL & CO	1/13/2022	1,184.80
00766721	13082	LUMIN8 TRANSPORTATION TECHNOLO	1/13/2022	7,683.94
00766741	157273	ROADSAFE TRAFFIC SYSTEMS	1/13/2022	2,784.00
00766745	1184363	SCOTT CONTRACTING	1/13/2022	16,613.36
00766749	778644	SHORT ELLIOTT HENDRICKSON INC	1/13/2022	19,844.25
00766813	12012	ALSCO AMERICAN INDUSTRIAL	1/14/2022	456.37
00766841	421767	COMPASS MINERALS AMERICA INC	1/14/2022	4,852.64
00766851	761168	FERRELLGAS L P	1/14/2022	19.77
00766857	1202026	HORROCKS ENGINEERS INC	1/14/2022	10,177.38
00766871	525686	OUTTA CONTROL DESIGNS	1/14/2022	898.19
00766877	38643	ROTHWEILER GROUP INC	1/14/2022	6,000.00
00766885	1266376	STRAIGHT UP ENTERPRISES	1/14/2022	12,210.00
00766895	1007	UNITED POWER (UNION REA)	1/14/2022	23.16
00766896	1007	UNITED POWER (UNION REA)	1/14/2022	16.50
00766897	1007	UNITED POWER (UNION REA)	1/14/2022	16.50
00766898	1007	UNITED POWER (UNION REA)	1/14/2022	16.50
00766899	1007	UNITED POWER (UNION REA)	1/14/2022	34.00
00766900	1007	UNITED POWER (UNION REA)	1/14/2022	33.00
00766901	1007	UNITED POWER (UNION REA)	1/14/2022	33.00
00766902	1007	UNITED POWER (UNION REA)	1/14/2022	36.00
00766903	1007	UNITED POWER (UNION REA)	1/14/2022	88.49
00766904	158184	UTILITY NOTIFICATION CENTER OF	1/14/2022	76.56

193,998.26 **Fund Total** 

11

# County of Adams **Net Warrants by Fund Detail**

19	Insurance Fund

Warrant	Supplier No	Supplier Name	Warrant Date	Amount
00008477	492573	ADVANCED URGENT CARE AND OCC M	1/12/2022	1,605.00
00008488	523053	TRISTAR RISK MANAGEMENT	1/12/2022	178.50
00008489	523053	TRISTAR RISK MANAGEMENT	1/12/2022	121,261.03
00008503	37223	UNITED HEALTH CARE INSURANCE C	1/14/2022	244,375.12
00766650	331018	AED AUTHORITY	1/13/2022	8,775.00
00766660	27429	ARTHUR J GALLAGHER	1/13/2022	31,995.00
00766670	419839	CAREHERE LLC	1/13/2022	23,463.76
00766682	17565	COLO FRAME & SUSPENSION	1/13/2022	7,542.85
00766715	8031	JUDICIAL ARBITER GROUP INC	1/13/2022	4,975.00
00766740	36205	RITSEMA LAW LLC	1/13/2022	2,546.00
00766747	1031727	SGR	1/13/2022	3,323.50
00766815	535602	ANDERSON ILENE	1/14/2022	197.76
00766817	27429	ARTHUR J GALLAGHER	1/14/2022	43,500.00
00766821	419839	CAREHERE LLC	1/14/2022	39,301.00
00766822	37436	CARLSON KURT A	1/14/2022	540.61
00766827	40660	CIANCO & ASSOCIATES PC	1/14/2022	1,995.00
00766828	40660	CIANCO & ASSOCIATES PC	1/14/2022	150.00
00766829	40660	CIANCO & ASSOCIATES PC	1/14/2022	2,010.00
00766838	2157	COLO OCCUPATIONAL MEDICINE PHY	1/14/2022	874.00
00766840	1266374	COMP COLO OCCUPATIONAL MED PAR	1/14/2022	125.00
00766852	947425	FIRST AMERICAN ADMINISTRATORS	1/14/2022	15,003.42
00766853	40605	GOLDEN ENGINEERING INC	1/14/2022	4,190.00
00766858	443755	HUTCHINS ATHENAS	1/14/2022	50.00
00766859	22039	JAYHAWK TRAILERS	1/14/2022	340.00
00766860	13771	JOE'S TOWING & RECOVERY	1/14/2022	80.00
00766878	669061	SCL HEALTH	1/14/2022	250.00
00766889	862222	THE ARTWORKS UNLIMITED LLC	1/14/2022	715.00

559,362.55 **Fund Total** 

12

Page -

27	Open Space	Projects Fund			
	Warrant	Supplier No	Supplier Name	Warrant Date	Amount
	00766658	1259957	ARC ABATEMENT INC	1/13/2022	48,113.00
	00766754	266133	STREAM LANDSCAPE ARCHITECTURE	1/13/2022	875.00
				Fund Total	48,988.00

13

Page -

#### **Net Warrants by Fund Detail**

 Warrant
 Supplier No 00008493
 Supplier Name BENNETT TOWN OF
 Warrant Date 1/13/2022
 Amount 1/13/2022
 Fund Total
 125,230.50

14

Page -

30	Community	Dev Block Grant Fur	<u>d</u>		
	Warrant	Supplier No	Supplier Name	Warrant Date	Amount
	00008490	1142791	WGM LAND DESIGN LTD	1/12/2022	2,620.52
	00008496	866134	PG CONSTRUCTION SERVICES INC	1/13/2022	63,114.00
	00008498	29064	TIERRA ROJO CORPORATION	1/13/2022	8,860.00
	00008499	29064	TIERRA ROJO CORPORATION	1/13/2022	6,060.00
	00008502	29064	TIERRA ROJO CORPORATION	1/14/2022	4,070.00
	00766653	5991	ALMOST HOME INC	1/13/2022	34,915.00
	00766654	5991	ALMOST HOME INC	1/13/2022	9,158.59
				Fund Total	128,798.11

#### **Net Warrants by Fund Detail**

1/14/2022 16:41:57

Page -

15

31	Head Start 1	Fund			
	Warrant	Supplier No.	Supplier 1		

Warrant	Supplier No	Supplier Name	Warrant Date	Amount
00008495	1243279	NUTRITIONKAI	1/13/2022	850.00
00766647	252050	ADAMS COUNTY HUMAN SERVICES	1/13/2022	16.32
00766676	166025	CHILDRENS HOSPITAL	1/13/2022	927.00
00766679	54679	COLO DEPT OF HUMAN SERVICES	1/13/2022	396.00
00766680	54679	COLO DEPT OF HUMAN SERVICES	1/13/2022	492.00
00766683	2157	COLO OCCUPATIONAL MEDICINE PHY	1/13/2022	315.00
00766684	248029	COMMUNITY REACH CENTER FOUNDAT	1/13/2022	6,515.84
00766702	971545	GENESIS FLOOR CARE OF COLORADO	1/13/2022	3,010.00
00766703	834853	GETHSEMANE LUTHERAN CHURCH	1/13/2022	6,408.00
00766729	1253030	MY LINGUISTIC SOLUTIONS LLC	1/13/2022	67.50
00766758	13770	SYSCO DENVER	1/13/2022	366.23
00766764	42541	US FOODSERVICE	1/13/2022	2,010.06
00766765	42541	US FOODSERVICE	1/13/2022	199.40
00766767	31360	WESTMINSTER PRESBYTERIAN CHURC	1/13/2022	2,312.69
00766768	59983	WESTMINSTER PUBLIC SCHOOLS	1/13/2022	2,812.00
			Fund Total	26,698.04

16

Page -

34	Comm Services Blk Grant Fund				
	Warrant 00766645	Supplier No 30283	Supplier NameACCESS HOUSING OF ADAMS COUNTY	Warrant Date	Amount 10,476.53
	00700012	30203		Fund Total	10,476.53

17

Page -

35	Workforce &	& Business Center			
	Warrant 00766695	Supplier No 5686	Supplier Name EXPRESS SERVICES INC	Warrant Date 1/13/2022	Amount 7,537.73
				Fund Total	7,537.73

18

Page -

#### **Net Warrants by Fund Detail**

Colorado Air & Space Port

43

Warrant	Supplier No	Supplier Name	Warrant Date	Amount
00766661	80118	AT&T CORP	1/13/2022	106.40
00766752	33604	STATE OF COLORADO	1/13/2022	2,068.00
00766753	33604	STATE OF COLORADO	1/13/2022	8.71
00766761	80271	TWS AVIATION FUEL SYSTEMS	1/13/2022	45.42
00766831	852482	CLEARWAY ENERGY GROUP LLC	1/14/2022	1,825.56
00766847	13410	EASTERN SLOPE RURAL TELEPHONE	1/14/2022	191.19
00766882	255287	SPACE FOUNDATION	1/14/2022	6,200.00
			Fund Total	10,445.28

19

Page -

50	FLATROCK	Facility Fund			
	Warrant	Supplier No	Supplier Name	Warrant Date	Amount
	00766665	178439	BEST CLEANER DISPOSAL INC	1/13/2022	318.50
	00766809	72554	AAA PEST PROS	1/14/2022	60.00
	00766929	13822	XCEL ENERGY	1/14/2022	133.02
	00766930	13822	XCEL ENERGY	1/14/2022	454.09
				Fund Total	965.61

20

Page -

94	Sheriff Paya	bles			
	Warrant	Supplier No	Supplier Name	Warrant Date	Amount
	00766832	95935	CLERK OF THE COUNTY COURT	1/14/2022	780.00
	00766834	92474	COLO DEPT OF HUMAN SERVICES	1/14/2022	690.00
	00766835	44915	COLO JUDICIAL DEPT	1/14/2022	78.00
				Fund Total	1,548.00

**Net Warrants by Fund Detail** 

1/14/2022 16:41:57

Page -

21

Page -

2051	ANS - Admin & Customer Care	<u>Fund</u>	Voucher	Batch No	GL Date	<b>Amount</b>
	Animal Control/Shelter					
	AVILEZ CRUZ JENA	00001	1010099	408532	1/6/2022	20.00
	BURKHART KEVIN	00001	1010097	408532	1/6/2022	20.00
	CULLUM RASHELLE	00001	1010327	408748	1/10/2022	200.00
	LOVI LESLIE	00001	1010329	408748	1/7/2022	50.00
	MASCIOTRO MALLORIE	00001	1010102	408532	1/6/2022	50.00
	PORTSCHELLER KELLY L	00001	1010098	408532	1/6/2022	122.00
					Account Total	462.00
	Contributions and Donations					
	BURKHART KEVIN	00001	1010097	408532	1/6/2022	20.00
					Account Total	20.00
				D	epartment Total	482.00

2

Page -

2056	ANS - Health Care	<u>Fund</u>	Voucher	Batch No	GL Date	<b>Amount</b>
	Vet Clinic Services					
	CHAVIRA RAQUEL	00001	1010101	408532	1/6/2022	30.00
					Account Total	30.00
				D	epartment Total	30.00

3

Page -

1011	<b>Board of County Commissioners</b>	<u>Fund</u>	Voucher	Batch No	GL Date	Amount
	Special Events					
	FIVE STAR EDUCATION FOUNDATIO	00001	1010301	408667	1/7/2022	3,780.00
					Account Total	3,780.00
				D	epartment Total	3,780.00

Page -

1074	CA- Risk Management	Fund	Voucher	Batch No	GL Date	Amount
	Safety - Equipment					
	AED AUTHORITY	00019	1010068	408527	1/6/2022	8,775.00
					Account Total	8,775.00
	Safety-Drug & Al Test/Med Cert					
	ADVANCED URGENT CARE AND OCC M	00019	1010063	408520	1/6/2022	1,520.00
	ADVANCED URGENT CARE AND OCC M	00019	1010064	408520	1/6/2022	85.00
	COMP COLO OCCUPATIONAL MED PAR	00019	1010024	408497	1/6/2022	125.00
					Account Total	1,730.00
				D	epartment Total	10,505.00

5

Page -

4	Capital Facilities Fund	<u>Fund</u>	Voucher	Batch No	GL Date	Amount
	Received not Vouchered Clrg					
	FCI CONSTRUCTORS INC	00004	1010506	408982	1/12/2022	1,985,638.28
	MW GOLDEN CONSTRUCTORS	00004	1010582	408982	1/12/2022	750.00
	MW GOLDEN CONSTRUCTORS	00004	1010920	409167	1/14/2022	198,029.00
	OFFICESCAPES OF DENVER LLLP	00004	1010924	409167	1/14/2022	37,619.00
	SAUNDERS CONSTRUCTION INC	00004	1010972	409186	1/14/2022	122,458.06
	SAUNDERS CONSTRUCTION INC	00004	1010973	409186	1/14/2022	166,354.47
	STANTEC ARCHITECTURE INC	00004	1010497	408982	1/12/2022	14,073.90
					Account Total	2,524,922.71
	Retainages Payable					
	FCI CONSTRUCTORS INC	00004	1010506	408982	1/12/2022	99,281.91-
	MW GOLDEN CONSTRUCTORS	00004	1010920	409167	1/14/2022	9,901.45-
	SAUNDERS CONSTRUCTION INC	00004	1010972	409186	1/14/2022	6,122.90-
	SAUNDERS CONSTRUCTION INC	00004	1010973	409186	1/14/2022	8,317.72-
					Account Total	123,623.98-
				Γ	Department Total	2,401,298.73

Page -

4302	CASP Administration	<u>Fund</u>	Voucher	Batch No	GL Date	<b>Amount</b>
	Telephone					
	AT&T CORP	00043	1010578	408994	1/12/2022	92.26
					Account Total	92.26
				De	epartment Total	92.26

Page -

4308	CASPATCT	<u>Fund</u>	Voucher	Batch No	GL Date	<b>Amount</b>
	Telephone					
	AT&T CORP	00043	1010578	408994	1/12/2022	7.07
					Account Total	7.07
				D	epartment Total	7.07

Page -

4303	CASP FBO	<u>Fund</u>	Voucher	Batch No	GL Date	<b>Amount</b>
	Jet A Truck					
	TWS AVIATION FUEL SYSTEMS	00043	1010577	408992	1/12/2022	45.42
					Account Total	45.42
	Misc Revenues					
	STATE OF COLORADO	00043	1010477	408967	1/12/2022	68.00-
	STATE OF COLORADO	00043	1010477	408967	1/12/2022	.26
	STATE OF COLORADO	00043	1010478	408967	1/12/2022	.28-
					Account Total	68.02-
				D	epartment Total	22.60-

Page -

4304	CASP Operations/Maintenance	<u>Fund</u>	Voucher	Batch No	GL Date	Amount
	Gas & Electricity					
	CLEARWAY ENERGY GROUP LLC	00043	1010313	408741	1/10/2022	720.45
	CLEARWAY ENERGY GROUP LLC	00043	1010314	408741	1/10/2022	449.80
	CLEARWAY ENERGY GROUP LLC	00043	1010315	408741	1/10/2022	329.31
	CLEARWAY ENERGY GROUP LLC	00043	1010316	408741	1/10/2022	326.00
					Account Total	1,825.56
	Telephone					
	AT&T CORP	00043	1010578	408994	1/12/2022	7.07
	EASTERN SLOPE RURAL TELEPHONE	00043	1010317	408741	1/10/2022	191.19
					Account Total	198.26
				D	epartment Total	2,023.82

Page -

941018	CDBG 2018/2019	<u>Fund</u>	Voucher	Batch No	GL Date	Amount
	Grants to Other InstPgm. Cst					
	ALMOST HOME INC	00030	1010397	408818	1/11/2022	34,915.00
	ALMOST HOME INC	00030	1010400	408820	1/11/2022	9,158.59
					Account Total	44,073.59
	Grants to Other Institutions					
	PG CONSTRUCTION SERVICES INC	00030	1010225	408634	1/7/2022	21,382.00
	PG CONSTRUCTION SERVICES INC	00030	1010226	408636	1/7/2022	21,599.00
	PG CONSTRUCTION SERVICES INC	00030	1010244	408645	1/7/2022	20,133.00
	TIERRA ROJO CORPORATION	00030	1010227	408638	1/7/2022	8,860.00
	TIERRA ROJO CORPORATION	00030	1010586	408999	1/12/2022	6,060.00
	TIERRA ROJO CORPORATION	00030	1010700	409077	1/13/2022	4,070.00
					Account Total	82,104.00
				D	epartment Total	126,177.59

11

Page -

1020	CLK Administration	<b>Fund</b>	Voucher	Batch No	GL Date	<b>Amount</b>
	Membership Dues					
	ROTARY CLUB OF NORTHGLENN THOR	00001	1010368	408796	1/11/2022	275.00
					Account Total	275.00
				D	epartment Total	275.00

12

Page -

43	Colorado Air & Space Port	<u>Fund</u>	Voucher	Batch No	GL Date	Amount
	Colorado Sales Tax Payable					
	STATE OF COLORADO	00043	1010477	408967	1/12/2022	2,135.74
	STATE OF COLORADO	00043	1010478	408967	1/12/2022	8.99
					Account Total	2,144.73
				I	Department Total	2,144.73

13

Page -

30	Community Dev Block Grant Fund	<u>Fund</u>	Voucher	Batch No	GL Date	Amount
	Received not Vouchered Clrg					
	WGM LAND DESIGN LTD	00030	1010552	408983	1/12/2022	2,758.44
					Account Total	2,758.44
	Retainages Payable					
	WGM LAND DESIGN LTD	00030	1010552	408983	1/12/2022	137.92-
					Account Total	137.92-
				D	epartment Total	2,620.52

Page -

9264	Community Recovery	<u>Fund</u>	Voucher	Batch No	GL Date	Amount
	Grants to Other Instit					
	COVID - 19 EVICTION DEFENSE PR	00001	1010389	408814	1/11/2022	706,042.70
	COVID - 19 EVICTION DEFENSE PR	00001	1010394	408817	1/11/2022	1,061,729.16
	COVID - 19 EVICTION DEFENSE PR	00001	1010396	408817	1/11/2022	1,592,593.73
					Account Total	3,360,365.59
				De	partment Total	3,360,365.59

15

Page -

1033	Community Transit	<u>Fund</u>	Voucher	Batch No	GL Date	Amount
	Community Transit Services					
	SENIORS RESOURCE CENTER INC	00001	1010371	408799	1/11/2022	38,313.40
					Account Total	38,313.40
				De	epartment Total	38,313.40

16

Page -

1013	County Attorney	<u>Fund</u>	Voucher	Batch No	GL Date	Amount
	Court Reporting Transcripts					
	AB LITIGATION SERVICES	00001	1010055	408511	1/6/2022	332.28
					Account Total	332.28
	Messenger/Delivery Service					
	FEDEX	00001	1010056	408511	1/6/2022	17.54
					Account Total	17.54
	Operating Supplies					
	ARAMARK REFRESHMENT SERVICES	00001	1010057	408511	1/6/2022	170.62
					Account Total	170.62
	Other Professional Serv					
	CAPRICE REALTY INVESTMENTS LLC	00001	1010058	408511	1/6/2022	250.00
	SWEEP STAKES UNLIMITED	00001	1010049	408511	1/6/2022	45.00
	SWEEP STAKES UNLIMITED	00001	1010050	408511	1/6/2022	30.00
					Account Total	325.00
				Ε	Department Total	845.44

17

Page -

2031	County Coroner	<b>Fund</b>	Voucher	Batch No	GL Date	Amount
	Medical Services					
	CARUSO JAMES LOUIS	00001	1010259	408656	1/7/2022	3,075.00
	PUFFENBERGER IAN JAMES	00001	1010013	408419	1/5/2022	6,100.00
					Account Total	9,175.00
				De	epartment Total	9,175.00

18

Page -

951016	CSBG	<u>Fund</u>	Voucher	Batch No	GL Date	<b>Amount</b>
	Grants to Other Instit					
	ACCESS HOUSING OF ADAMS COUNTY	00034	1010152	408617	1/7/2022	10,476.53
					Account Total	10,476.53
				D	epartment Total	10,476.53

Page -

1051	District Attorney	<u>Fund</u>	Voucher	Batch No	GL Date	Amount
	Court Reporting Transcripts					
	TEHAN JENNIFER	00001	1010445	408949	1/12/2022	57.00
					Account Total	57.00
	Operating Supplies					
	ARAMARK REFRESHMENT SERVICES	00001	1010451	408951	1/12/2022	42.80
	ARAMARK REFRESHMENT SERVICES	00001	1010453	408951	1/12/2022	178.44
	ARAMARK REFRESHMENT SERVICES	00001	1010454	408951	1/12/2022	256.92
	ARAMARK REFRESHMENT SERVICES	00001	1010456	408951	1/12/2022	141.82
	ARAMARK REFRESHMENT SERVICES	00001	1010457	408951	1/12/2022	65.00
	ARAMARK REFRESHMENT SERVICES	00001	1010458	408951	1/12/2022	48.13
	ARAMARK REFRESHMENT SERVICES	00001	1010458	408951	1/12/2022	362.85
	CINTAS FIRST AID & SAFETY	00001	1010460	408951	1/12/2022	55.58
					Account Total	1,151.54
	Other Professional Serv					
	EL PASO COUNTY SHERIFF	00001	1010462	408951	1/12/2022	9.50
	MESA COUNTY SHERIFF'S OFFICE	00001	1010463	408951	1/12/2022	5.00
	MESA COUNTY SHERIFF'S OFFICE	00001	1010464	408951	1/12/2022	19.10
					Account Total	33.60
	Subscrip/Publications					
	COLORADO COMMUNITY MEDIA	00001	1010461	408951	1/12/2022	40.00
					Account Total	40.00
				Γ	Department Total	1,282.14

20

Page -

6	Equipment Service Fund	<u>Fund</u>	Voucher	Batch No	GL Date	Amount
	Received not Vouchered Clrg					
	BEARCOM WIRELESS WORLDWIDE	00006	1010591	408982	1/12/2022	335.00
	FACTORY MOTOR PARTS	00006	1010598	409002	1/12/2022	8,615.40
	SAM HILL OIL INC	00006	1010592	408982	1/12/2022	2,795.94
	SAM HILL OIL INC	00006	1010593	408982	1/12/2022	18,139.62
	THE GOODYEAR TIRE AND RUBBER C	00006	1010599	409002	1/12/2022	439.60
	WEX BANK	00006	1010594	408982	1/12/2022	4,671.34
					Account Total	34,996.90
				De	partment Total	34,996.90

21

Page -

50	FLATROCK Facility Fund	<u>Fund</u>	Voucher	Batch No	GL Date	Amount
	Colorado Sales Tax Payable					
	STATE OF COLORADO	00050	1010616	409003	1/12/2022	2.27
					Account Total	2.27
	Received not Vouchered Clrg					
	AAA PEST PROS	00050	1010917	409167	1/14/2022	60.00
	BEST CLEANER DISPOSAL INC	00050	1010576	408982	1/12/2022	318.50
					Account Total	378.50
				De	epartment Total	380.77

22

Page -

9111	Fleet - Admin	<u>Fund</u>	Voucher	Batch No	GL Date	Amount
	Tires					
	THE GOODYEAR TIRE AND RUBBER C	00006	1010337	408751	1/10/2022	5,495.48
					Account Total	5,495.48
				De	epartment Total	5,495.48

23

Page -

9114	Fleet - Commerce City	<u>Fund</u>	Voucher	Batch No	GL Date	Amount
	Vehicle Parts & Supplies					
	PRECISE MRM LLC	00006	1010338	408751	1/10/2022	24.63
					Account Total	24.63
	Vehicle Repair & Maint					
	ESTATE OF MICHAEL TONY WESTALL	00006	1010335	408751	1/10/2022	380.45
	ESTATE OF MICHAEL TONY WESTALL	00006	1010336	408751	1/10/2022	464.56
					Account Total	845.01
				De	epartment Total	869.64

24

Page -

3165	Fleet/Public Works Bldg Constr	<u>Fund</u>	Voucher	Batch No	GL Date	Amount
	Gas & Electricity					
	XCEL ENERGY	00004	1010031	408505	1/6/2022	937.25
					Account Total	937.25
				D	epartment Total	937.25

25

Page -

1076	FO - Adams County Svc Center	<u>Fund</u>	Voucher	Batch No	GL Date	<b>Amount</b>
	Gas & Electricity					
	XCEL ENERGY	00001	1010286	408659	1/7/2022	10,475.16
					Account Total	10,475.16
				De	epartment Total	10,475.16

26

Page -

1091	FO - Administration	<u>Fund</u>	Voucher	Batch No	GL Date	Amount
	Building Rental					
	CHAMBERS HOLDINGS LLC	00001	1010876	409093	1/13/2022	17,467.35
	WESTAR REAL PROPERTY SERVICES	00001	1010558	408990	1/12/2022	14,371.93
	WESTAR REAL PROPERTY SERVICES	00001	1010562	408991	1/12/2022	14,371.93
					Account Total	46,211.21
	Gas & Electricity					
	COLO NATURAL GAS INC	00001	1010278	408659	1/7/2022	125.19
	UNITED POWER (UNION REA)	00001	1010873	409093	1/13/2022	57.22
	XCEL ENERGY	00001	1010285	408659	1/7/2022	1,050.52
	XCEL ENERGY	00001	1010466	408956	1/12/2022	228.86
	XCEL ENERGY	00001	1010467	408956	1/12/2022	243.28
					Account Total	1,705.07
	Maintenance Contracts					
	VERIZON WIRELESS	00001	1010030	408505	1/6/2022	120.03
					Account Total	120.03
	Water/Sewer/Sanitation					
	EASTERN DISPOSE ALL	00001	1010469	408956	1/12/2022	72.50
					Account Total	72.50
				Ε	Department Total	48,108.81

27

Page -

1114	FO - District Attorney Bldg.	<u>Fund</u>	Voucher	Batch No	GL Date	Amount
	Gas & Electricity					
	XCEL ENERGY	00001	1010294	408659	1/7/2022	1,278.96
					Account Total	1,278.96
	Water/Sewer/Sanitation					
	BRIGHTON CITY OF	00001	1010296	408659	1/7/2022	568.81
					Account Total	568.81
				D	epartment Total	1,847.77

28

Page -

2090	FO - Flatrock Facility	Fund	Voucher	Batch No	GL Date	Amount
	Gas & Electricity					
	XCEL ENERGY	00050	1010267	408659	1/7/2022	133.02
	XCEL ENERGY	00050	1010292	408659	1/7/2022	454.09
					Account Total	587.11
				De	epartment Total	587.11

29

Page -

1077	FO - Government Center	<u>Fund</u>	Voucher	Batch No	GL Date	Amount
	Gas & Electricity					
	XCEL ENERGY	00001	1010297	408659	1/7/2022	6,340.84
					Account Total	6,340.84
	Maintenance Contracts					
	COLO DEPT OF LABOR & EMPLOYME	00001	1010026	408502	1/6/2022	70.00
					Account Total	70.00
				D	epartment Total	6,410.84

30

Page -

1070	FO - Honnen/Plan&Devel/MV Ware	<u>Fund</u>	Voucher	Batch No	GL Date	Amount
	Gas & Electricity					
	XCEL ENERGY	00001	1010029	408505	1/6/2022	356.66
	XCEL ENERGY	00001	1010287	408659	1/7/2022	2,427.76
	XCEL ENERGY	00001	1010289	408659	1/7/2022	137.70
	XCEL ENERGY	00001	1010291	408659	1/7/2022	3,673.83
					Account Total	6,595.95
	Water/Sewer/Sanitation					
	SOUTH ADAMS WATER & SANITATION	00001	1010269	408659	1/7/2022	156.64
					Account Total	156.64
				D	epartment Total	6,752.59

31

Page -

1079	FO - Human Services Center	<u>Fund</u>	Voucher	Batch No	GL Date	<b>Amount</b>
	Maintenance Contracts					
	COLO DEPT OF LABOR & EMPLOYME	00001	1010026	408502	1/6/2022	35.00
					Account Total	35.00
				D	epartment Total	35.00

32

Page -

1071	FO - Justice Center	<u>Fund</u>	Voucher	Batch No	GL Date	Amount
	Water/Sewer/Sanitation					
	BRIGHTON CITY OF	00001	1010270	408659	1/7/2022	1,865.53
					Account Total	1,865.53
				D	epartment Total	1,865.53

33

Page -

1111	FO - Parks Facilities	<u>Fund</u>	Voucher	Batch No	GL Date	Amount
	Gas & Electricity					
	UNITED POWER (UNION REA)	00001	1010872	409093	1/13/2022	65.97
	XCEL ENERGY	00001	1010288	408659	1/7/2022	446.31
	XCEL ENERGY	00001	1010290	408659	1/7/2022	353.99
	XCEL ENERGY	00001	1010298	408659	1/7/2022	927.58
	XCEL ENERGY	00001	1010299	408659	1/7/2022	951.82
	XCEL ENERGY	00001	1010300	408659	1/7/2022	578.94
					Account Total	3,324.61
	Water/Sewer/Sanitation					
	XCEL ENERGY	00001	1010271	408659	1/7/2022	1,727.34
					Account Total	1,727.34
				D	epartment Total	5,051.95

34

Page -

1123	FO - Riverdale Animal Shelter	<u>Fund</u>	Voucher	Batch No	GL Date	Amount
	Gas & Electricity	00001	1010465	400056	1/12/2022	0.222.01
	XCEL ENERGY	00001	1010465	408956	1/12/2022 Account Total	8,223.81 8,223.81
	M				Account Total	0,223.01
	Maintenance Contracts  COLO DEPT OF LABOR & EMPLOYME	00001	1010026	408502	1/6/2022	35.00
	CODO DEL 1 OF EMBORIA ENTRE 11-11E	00001	1010020	.00002	Account Total	35.00
				D	epartment Total	8,258.81

35

Page -

1112	FO - Sheriff HQ/Coroner Bldg	<u>Fund</u>	Voucher	Batch No	GL Date	<b>Amount</b>
	Gas & Electricity					
	XCEL ENERGY	00001	1010295	408659	1/7/2022	1,385.77
					Account Total	1,385.77
				D	epartment Total	1,385.77

36

Page -

2009	FO - Sheriff Maintenance	Fund	Voucher	Batch No	GL Date	Amount
	Gas & Electricity					
	UNITED POWER (UNION REA)	00001	1010875	409093	1/13/2022	854.52
	XCEL ENERGY	00001	1010033	408505	1/6/2022	681.84
	XCEL ENERGY	00001	1010293	408659	1/7/2022	557.71
					Account Total	2,094.07
				De	partment Total	2,094.07

37

Page -

1075	FO - Strasburg/Whittier	<u>Fund</u>	Voucher	Batch No	GL Date	<b>Amount</b>
	Gas & Electricity					
	AMERIGAS DENVER 1012	00001	1010470	408956	1/12/2022	1,724.15
	CORE ELECTRIC COOPERATIVE	00001	1010284	408659	1/7/2022	22.16
					Account Total	1,746.31
	Maintenance Contracts					
	COLO DEPT OF LABOR & EMPLOYME	00001	1010026	408502	1/6/2022	35.00
					Account Total	35.00
	Water/Sewer/Sanitation					
	EASTERN ADAMS COUNTY METROPOLI	00001	1010273	408659	1/7/2022	805.30
	EASTERN DISPOSE ALL	00001	1010468	408956	1/12/2022	91.00
	STRASBURG SANITATION	00001	1010268	408659	1/7/2022	78.45
	SWIMS DISPOSAL	00001	1010874	409093	1/13/2022	95.00
					Account Total	1,069.75
				Γ	Department Total	2,851.06

38

Page -

1 General Fund	<u>Fund</u>	Voucher	Batch No	GL Date	<b>Amount</b>
Colorado Sales Tax Payable					
STATE OF COLORADO	00001	1010604	409003	1/12/2022	40.81
				Account Total	40.81
Diversion Restitution Payable					
AGFINITY INC	00001	1010447	408951	1/12/2022	50.00
MILE HIGH FLEA MARKET	00001	1010448	408951	1/12/2022	25.00
NATIONAL SUBROGATION SERVICES	00001	1010449	408951	1/12/2022	412.14
WAL-MART #1231	00001	1010450	408951	1/12/2022	180.00
				Account Total	667.14
Received not Vouchered Clrg					
AAA PEST PROS	00001	1010914	409167	1/14/2022	60.00
AAA PEST PROS	00001	1010914	409167	1/14/2022	145.00
AAA PEST PROS	00001	1010914	409167	1/14/2022	120.00
AAA PEST PROS	00001	1010914	409167	1/14/2022	50.00
AAA PEST PROS	00001	1010914	409167	1/14/2022	170.00
AAA PEST PROS	00001	1010914	409167	1/14/2022	65.00
AAA PEST PROS	00001	1010914	409167	1/14/2022	150.00
AAA PEST PROS	00001	1010914	409167	1/14/2022	140.00
AAA PEST PROS	00001	1010914	409167	1/14/2022	160.00
AAA PEST PROS	00001	1010914	409167	1/14/2022	100.00
AAA PEST PROS	00001	1010914	409167	1/14/2022	365.00
AAA PEST PROS	00001	1010914	409167	1/14/2022	55.00
AAA PEST PROS	00001	1010914	409167	1/14/2022	60.00
AAA PEST PROS	00001	1010914	409167	1/14/2022	325.00
AAA PEST PROS	00001	1010914	409167	1/14/2022	125.00
ADAMSON POLICE PRODUCTS	00001	1010640	409002	1/13/2022	19.95
ADAMSON POLICE PRODUCTS	00001	1010641	409002	1/13/2022	431.97
ADT COMMERCIAL LLC	00001	1010925	409167	1/14/2022	549.36
ADT COMMERCIAL LLC	00001	1010926	409167	1/14/2022	24.96
ADT COMMERCIAL LLC	00001	1010927	409167	1/14/2022	24.96
ADT COMMERCIAL LLC	00001	1010928	409167	1/14/2022	24.96
ADT COMMERCIAL LLC	00001	1010929	409167	1/14/2022	24.96
ADT COMMERCIAL LLC	00001	1010930	409167	1/14/2022	24.96
ADT COMMERCIAL LLC	00001	1010931	409167	1/14/2022	24.96
ADT COMMERCIAL LLC	00001	1010932	409167	1/14/2022	24.96

Page -

1	General Fund	<u>Fund</u>	Voucher	Batch No	GL Date	Amount
	ADT COMMERCIAL LLC	00001	1010933	409167	1/14/2022	24.96
	ADT COMMERCIAL LLC	00001	1010936	409167	1/14/2022	49.92
	ADT COMMERCIAL LLC	00001	1010937	409167	1/14/2022	49.92
	ADT COMMERCIAL LLC	00001	1010938	409167	1/14/2022	49.92
	ADT COMMERCIAL LLC	00001	1010940	409167	1/14/2022	49.92
	ADT COMMERCIAL LLC	00001	1010941	409167	1/14/2022	49.92
	ADT COMMERCIAL LLC	00001	1010942	409167	1/14/2022	49.92
	ADT COMMERCIAL LLC	00001	1010944	409167	1/14/2022	49.92
	ADT COMMERCIAL LLC	00001	1010945	409167	1/14/2022	49.92
	ADT COMMERCIAL LLC	00001	1010947	409167	1/14/2022	24.96
	ADT COMMERCIAL LLC	00001	1010948	409167	1/14/2022	24.96
	ADT COMMERCIAL LLC	00001	1010950	409167	1/14/2022	24.96
	ADT COMMERCIAL LLC	00001	1010951	409167	1/14/2022	24.96
	ADT COMMERCIAL LLC	00001	1010953	409167	1/14/2022	24.96
	ADT COMMERCIAL LLC	00001	1010955	409167	1/14/2022	24.96
	ADT COMMERCIAL LLC	00001	1010956	409167	1/14/2022	24.96
	ADT COMMERCIAL LLC	00001	1010957	409167	1/14/2022	24.96
	ALLIED UNIVERSAL SECURITY SERV	00001	1010501	408983	1/12/2022	7,135.52
	ALLIED UNIVERSAL SECURITY SERV	00001	1010703	409079	1/13/2022	55,758.47
	AMERICAN DATAPATH INC	00001	1010579	408982	1/12/2022	16,600.00
	ANGEL ARMOR LLC	00001	1010503	408983	1/12/2022	1,842.92
	ARMORED KNIGHTS INC	00001	1010567	408982	1/12/2022	356.39
	ARMORED KNIGHTS INC	00001	1010568	408982	1/12/2022	356.39
	ARMORED KNIGHTS INC	00001	1010568	408982	1/12/2022	356.39
	ARMORED KNIGHTS INC	00001	1010568	408982	1/12/2022	356.39
	ARMORED KNIGHTS INC	00001	1010568	408982	1/12/2022	356.39
	ARMORED KNIGHTS INC	00001	1010572	408982	1/12/2022	356.39
	ARMORED KNIGHTS INC	00001	1010572	408982	1/12/2022	72.27
	ARMORED KNIGHTS INC	00001	1010572	408982	1/12/2022	142.88
	ARMORED KNIGHTS INC	00001	1010572	408982	1/12/2022	72.27
	ARMORED KNIGHTS INC	00001	1010572	408982	1/12/2022	72.27
	ARMORED KNIGHTS INC	00001	1010572	408982	1/12/2022	142.88
	ARMORED KNIGHTS INC	00001	1010572	408982	1/12/2022	142.88
	ARMORED KNIGHTS INC	00001	1010572	408982	1/12/2022	72.27
	ARMORED KNIGHTS INC	00001	1010572	408982	1/12/2022	356.39
	BAWDEN JANAE A	00001	1010505	408983	1/12/2022	31.25

BAWDEN JANAE A 00001 1010505 408983 1/12/2022 250. BAWDEN JANAE A 00001 1010507 408983 1/12/2022 125. CHARM TEX 00001 1010602 409002 1/12/2022 19.47/6 CML SECURITY LLC 00001 1010611 409002 1/12/2022 15.77.7 COCREATE COEVOLVE LLC 00001 1010508 408983 1/12/2022 125. COCREATE COEVOLVE LLC 00001 1010508 408983 1/12/2022 125. COCREATE COEVOLVE LLC 00001 1010508 408983 1/12/2022 250. CORECIVIC INC 00001 1010510 408982 1/12/2022 5.500. CORECIVIC INC 00001 1010510 408982 1/12/2022 5.576. FABCO INDUSTRIES INC 00001 1010565 408982 1/12/2022 5.276. FABCO INDUSTRIES INC 00001 1010565 408982 1/12/2022 10.000. FABCO INDUSTRIES INC 00001 1010565 408982 1/12/2022 1.000. FABCO INDUSTRIES INC 00001 1010565 408982 1/12/2022 1.000. FABCO INDUSTRIES INC 00001 1010565 408982 1/12/2022 1.000. FABCO INDUSTRIES INC 00001 1010665 408982 1/12/2022 1.000. FABCO INDUSTRIES INC 00001 1010665 408982 1/12/2022 1.000. FABCO INDUSTRIES INC 00001 1010665 408982 1/12/2022 1.195. GALLS LLC 00001 1010644 409002 1/13/2022 265. GALLS LLC 00001 1010644 409002 1/13/2022 25. GALLS LLC 00001 1010664 409002 1/13/2022 35. GALLS LLC 00001 1010664 409002 1/13/2022 35. GALLS LLC 00001 1010664 409002 1/13/2022 35. GALLS LLC 00001 1010664 409002 1/13/2022 38. GALLS LLC 00001 1010664 409002 1/13/2022 38. GALLS LLC 00001 1010664 409002 1/13/2022 38. GALLS LLC 00001 1010665 409002 1/13/2022 38. GALLS LLC 00001 1010666 409002 1/13/2022 38. GALLS L	1 (	General Fund	Fund	Voucher	Batch No	GL Date	Amount
BAWDEN JANAE A   00001		BAWDEN JANAE A	00001	1010505	408983	1/12/2022	93.75
CHARM TEX CML SECURITY LLC CMC SECURITY LMC CMC SECURITY		BAWDEN JANAE A	00001	1010505	408983	1/12/2022	250.00
CML SECURITY LLC         00001         1010611         409002         1/12/2022         15,727.           COCREATE COEVOLVE LLC         00001         1010508         408983         1/12/2022         125.           COCREATE COEVOLVE LLC         00001         1010508         408983         1/12/2022         225.           COCRECTE COEVOLVE LLC         00001         1010510         408982         1/12/2022         5,590.           CORECTVIC INC         00001         1010510         408982         1/12/2022         5,590.           CORECTIVE INC         00001         1010565         408982         1/12/2022         1,000.           FABCO INDUSTRIES INC         00001         1010565         408982         1/12/2022         1,775.           FABCO INDUSTRIES INC         00001         1010565         408982         1/12/2022         1,775.           FABCO INDUSTRIES INC         00001         1010565         408982         1/12/2022         1,775.           FABCO INDUSTRIES INC         00001         1010645         408982         1/12/2022         679.           FABCO INDUSTRIES INC         00001         1010644         409002         1/13/2022         265.           GALLS ILC         00001         1010644		BAWDEN JANAE A	00001	1010507	408983	1/12/2022	125.00
COCREATE COEVOLVE LLC COMOUNT 1010508 408983 1/12/2022 125. COCREATE COEVOLVE LLC COMOUNT 1010508 408983 1/12/2022 250. CORECIVIC INC CORECIVE INC CORECITE I		CHARM TEX	00001	1010602	409002	1/12/2022	19,470.00
COCREATE COEVOLVE LLC COCREATE COEVOLVE LLC COCREATE COEVOLVE LLC COCREATE COEVOLVE LLC CORRECTIVE CNC CNC CORRECTIVE CNC		CML SECURITY LLC	00001	1010611	409002	1/12/2022	15,727.09
COCREATE COEVOLVE LLC CORECTIVIC INC CORECTIVE CORECTIVIC INC CORECTIVE		COCREATE COEVOLVE LLC	00001	1010508	408983	1/12/2022	125.00
CORECIVIC INC CORECIVE INC COREC		COCREATE COEVOLVE LLC	00001	1010508	408983	1/12/2022	125.00
CORECTVIC INC FABCO INDUSTRIES INC FOUND MY KEYS FABCO INDUSTRIES INC FABCO INDUSTRIES INC FOUND MY KEYS FABCO INDUSTRIES INC FABCO INDUSTRIES INC FOUND MY KEYS FOUND MY		COCREATE COEVOLVE LLC	00001	1010508	408983	1/12/2022	250.00
FABCO INDUSTRIES INC         00001         1010565         408982         1/12/2022         10,000           FABCO INDUSTRIES INC         00001         1010565         408982         1/12/2022         1,775           FABCO INDUSTRIES INC         00001         1010565         408982         1/12/2022         679           FOUND MY KEYS         00001         1010971         409186         1/14/2022         1,195           GALLS LLC         00001         1010644         409002         1/13/2022         265           GALLS LLC         00001         1010645         409002         1/13/2022         105           GALLS LLC         00001         1010646         409002         1/13/2022         79           GALLS LLC         00001         1010647         409002         1/13/2022         35           GALLS LLC         00001         1010648         409002         1/13/2022         89           GALLS LLC         00001         1010649         409002         1/13/2022         28           GALLS LLC         00001         1010650         409002         1/13/2022         104           GALLS LLC         00001         1010651         409002         1/13/2022         88		CORECIVIC INC	00001	1010510	408982	1/12/2022	5,590.00
FABCO INDUSTRIES INC FABCO INDUSTRIES INC FABCO INDUSTRIES INC FOUND MY KEYS FOUND MY		CORECIVIC INC	00001	1010512	408982	1/12/2022	5,276.00
FABCO INDUSTRIES INC  00001  1010565  408982  1/12/2022  679. FOUND MY KEYS  00001  1010971  409186  1/14/2022  1,195. GALLS LLC  00001  1010644  409002  1/13/2022  265. GALLS LLC  00001  1010645  409002  1/13/2022  105. GALLS LLC  00001  1010646  409002  1/13/2022  79. GALLS LLC  00001  1010647  409002  1/13/2022  35. GALLS LLC  00001  1010648  409002  1/13/2022  35. GALLS LLC  00001  1010648  409002  1/13/2022  28. GALLS LLC  00001  1010649  409002  1/13/2022  28. GALLS LLC  00001  1010650  409002  1/13/2022  104. GALLS LLC  00001  1010651  409002  1/13/2022  104. GALLS LLC  00001  1010652  409002  1/13/2022  104. GALLS LLC  00001  1010653  409002  1/13/2022  104. GALLS LLC  00001  1010655  409002  1/13/2022  104. GALLS LLC  00001  10106564  409002  1/13/2022  40. GALLS LLC  00001  1010655  409002  1/13/2022  40. GALLS LLC  00001  1010657  409002  1/13/2022  40. GALLS LLC  00001  1010657  409002  1/13/2022  40. GALLS LLC  00001  1010657  409002  1/13/2022  513. GALLS LLC  00001  1010657  409002  1/13/2022  55. GALLS LLC  00001  1010657  409002  1/13/2022  55. GALLS LLC  00001  1010658  409002  1/13/2022  55. GALLS LLC  00001  1010658  409002  1/13/2022  55. GALLS LLC  00001  1010659  409002  1/13/2022  57. GALLS LLC  00001  1010658  409002  1/13/2022  55. GALLS LLC  00001  1010658  409002  1/13/2022  57. GALLS LLC  00001  1010658  409002  1/13/2022  57. GALLS LLC  00001  1010659  409002  1/13/2022  76. GALLS LLC  00001  1010659  409002  1/13/2022  1/13/2022  1/13/2022  1/13/2022  1/13/2022  1/13/2022  1/13/2022  1/13/2		FABCO INDUSTRIES INC	00001	1010565	408982	1/12/2022	10,000.00
FOUND MY KEYS 00001 1010971 409186 1/14/2022 1,195. GALLS LLC 00001 1010644 409002 1/13/2022 265. GALLS LLC 00001 1010645 409002 1/13/2022 105. GALLS LLC 00001 1010646 409002 1/13/2022 79. GALLS LLC 00001 1010647 409002 1/13/2022 35. GALLS LLC 00001 1010648 409002 1/13/2022 89. GALLS LLC 00001 1010648 409002 1/13/2022 89. GALLS LLC 00001 1010649 409002 1/13/2022 89. GALLS LLC 00001 1010659 409002 1/13/2022 89. GALLS LLC 00001 1010650 409002 1/13/2022 88. GALLS LLC 00001 1010651 409002 1/13/2022 96. GALLS LLC 00001 1010651 409002 1/13/2022 88. GALLS LLC 00001 1010652 409002 1/13/2022 88. GALLS LLC 00001 1010653 409002 1/13/2022 88. GALLS LLC 00001 1010655 409002 1/13/2022 88. GALLS LLC 00001 1010655 409002 1/13/2022 89. GALLS LLC 00001 1010655 409002 1/13/2022 89. GALLS LLC 00001 1010655 409002 1/13/2022 513. GALLS LLC 00001 1010655 409002 1/13/2022 55. GALLS LLC 00001 1010657 409002 1/13/2022 55. GALLS LLC 00001 1010658 409002 1/13/2022 55. GALLS LLC 00001 1010659 409002 1/13/2022 76.		FABCO INDUSTRIES INC	00001	1010565	408982	1/12/2022	1,775.00
GALLS LLC 00001 1010644 409002 1/13/2022 265. GALLS LLC 00001 1010645 409002 1/13/2022 105. GALLS LLC 00001 1010646 409002 1/13/2022 79. GALLS LLC 00001 1010647 409002 1/13/2022 35. GALLS LLC 00001 1010648 409002 1/13/2022 89. GALLS LLC 00001 1010648 409002 1/13/2022 89. GALLS LLC 00001 1010649 409002 1/13/2022 28. GALLS LLC 00001 1010650 409002 1/13/2022 28. GALLS LLC 00001 1010651 409002 1/13/2022 96. GALLS LLC 00001 1010651 409002 1/13/2022 88. GALLS LLC 00001 1010652 409002 1/13/2022 88. GALLS LLC 00001 1010653 409002 1/13/2022 88. GALLS LLC 00001 1010654 409002 1/13/2022 88. GALLS LLC 00001 1010654 409002 1/13/2022 121. GALLS LLC 00001 1010655 409002 1/13/2022 513. GALLS LLC 00001 1010655 409002 1/13/2022 55. GALLS LLC 00001 1010656 409002 1/13/2022 89. GALLS LLC 00001 1010656 409002 1/13/2022 55. GALLS LLC 00001 1010657 409002 1/13/2022 55. GALLS LLC 00001 1010658 409002 1/13/2022 55. GALLS LLC 00001 1010658 409002 1/13/2022 55. GALLS LLC 00001 1010658 409002 1/13/2022 92. GALLS LLC 00001 1010658 409002 1/13/2022 55. GALLS LLC 00001 1010658 409002 1/13/2022 55. GALLS LLC 00001 1010659 409002 1/13/2022 114. GALLS LLC 00001 1010659 409002 1/13/2022 76.		FABCO INDUSTRIES INC	00001	1010565	408982	1/12/2022	679.92
GALLS LLC       00001       1010645       409002       1/13/2022       105.         GALLS LLC       00001       1010646       409002       1/13/2022       79.         GALLS LLC       00001       1010647       409002       1/13/2022       35.         GALLS LLC       00001       1010648       409002       1/13/2022       89.         GALLS LLC       00001       1010649       409002       1/13/2022       28.         GALLS LLC       00001       1010650       409002       1/13/2022       104.         GALLS LLC       00001       1010651       409002       1/13/2022       96.         GALLS LLC       00001       1010652       409002       1/13/2022       104.         GALLS LLC       00001       1010653       409002       1/13/2022       121.         GALLS LLC       00001       1010653       409002       1/13/2022       40.         GALLS LLC       00001       1010653       409002       1/13/2022       40.         GALLS LLC       00001       1010655       409002       1/13/2022       513.         GALLS LLC       00001       1010656       409002       1/13/2022       55.         GALLS LL		FOUND MY KEYS	00001	1010971	409186	1/14/2022	1,195.60
GALLS LLC       00001       1010646       409002       1/13/2022       79.         GALLS LLC       00001       1010647       409002       1/13/2022       35.         GALLS LLC       00001       1010648       409002       1/13/2022       89.         GALLS LLC       00001       1010649       409002       1/13/2022       28.         GALLS LLC       00001       1010650       409002       1/13/2022       104.         GALLS LLC       00001       1010651       409002       1/13/2022       96.         GALLS LLC       00001       1010652       409002       1/13/2022       88.         GALLS LLC       00001       1010653       409002       1/13/2022       121.         GALLS LLC       00001       1010653       409002       1/13/2022       40.         GALLS LLC       00001       1010654       409002       1/13/2022       513.         GALLS LLC       00001       1010655       409002       1/13/2022       89.         GALLS LLC       00001       1010656       409002       1/13/2022       55.         GALLS LLC       00001       1010657       409002       1/13/2022       55.         GALLS LLC<		GALLS LLC	00001	1010644	409002	1/13/2022	265.00
GALLS LLC       00001       1010647       409002       1/13/2022       35.         GALLS LLC       00001       1010648       409002       1/13/2022       89.         GALLS LLC       00001       1010649       409002       1/13/2022       28.         GALLS LLC       00001       1010650       409002       1/13/2022       104.         GALLS LLC       00001       1010651       409002       1/13/2022       96.         GALLS LLC       00001       1010652       409002       1/13/2022       88.         GALLS LLC       00001       1010653       409002       1/13/2022       121.         GALLS LLC       00001       1010654       409002       1/13/2022       40.         GALLS LLC       00001       1010655       409002       1/13/2022       513.         GALLS LLC       00001       1010656       409002       1/13/2022       89.         GALLS LLC       00001       1010657       409002       1/13/2022       55.         GALLS LLC       00001       1010658       409002       1/13/2022       55.         GALLS LLC       00001       1010659       409002       1/13/2022       114.         GALLS LLC		GALLS LLC	00001	1010645	409002	1/13/2022	105.00
GALLS LLC       00001       1010648       409002       1/13/2022       89.         GALLS LLC       00001       1010649       409002       1/13/2022       28.         GALLS LLC       00001       1010650       409002       1/13/2022       104.         GALLS LLC       00001       1010651       409002       1/13/2022       96.         GALLS LLC       00001       1010652       409002       1/13/2022       88.         GALLS LLC       00001       1010653       409002       1/13/2022       121.         GALLS LLC       00001       1010654       409002       1/13/2022       40.         GALLS LLC       00001       1010655       409002       1/13/2022       513.         GALLS LLC       00001       1010656       409002       1/13/2022       89.         GALLS LLC       00001       1010657       409002       1/13/2022       55.         GALLS LLC       00001       1010658       409002       1/13/2022       92.         GALLS LLC       00001       1010659       409002       1/13/2022       114.         GALLS LLC       00001       1010660       409002       1/13/2022       76.		GALLS LLC	00001	1010646	409002	1/13/2022	79.40
GALLS LLC       00001       1010649       409002       1/13/2022       28.         GALLS LLC       00001       1010650       409002       1/13/2022       104.         GALLS LLC       00001       1010651       409002       1/13/2022       96.         GALLS LLC       00001       1010652       409002       1/13/2022       88.         GALLS LLC       00001       1010653       409002       1/13/2022       121.         GALLS LLC       00001       1010654       409002       1/13/2022       40.         GALLS LLC       00001       1010655       409002       1/13/2022       513.         GALLS LLC       00001       1010656       409002       1/13/2022       89.         GALLS LLC       00001       1010657       409002       1/13/2022       55.         GALLS LLC       00001       1010658       409002       1/13/2022       92.         GALLS LLC       00001       1010659       409002       1/13/2022       114.         GALLS LLC       00001       1010660       409002       1/13/2022       76.		GALLS LLC	00001	1010647	409002	1/13/2022	35.00
GALLS LLC       00001       1010650       409002       1/13/2022       104         GALLS LLC       00001       1010651       409002       1/13/2022       96         GALLS LLC       00001       1010652       409002       1/13/2022       88         GALLS LLC       00001       1010653       409002       1/13/2022       121         GALLS LLC       00001       1010654       409002       1/13/2022       40         GALLS LLC       00001       1010655       409002       1/13/2022       513         GALLS LLC       00001       1010656       409002       1/13/2022       89         GALLS LLC       00001       1010657       409002       1/13/2022       55         GALLS LLC       00001       1010658       409002       1/13/2022       92         GALLS LLC       00001       1010659       409002       1/13/2022       114         GALLS LLC       00001       1010659       409002       1/13/2022       114         GALLS LLC       00001       1010660       409002       1/13/2022       76		GALLS LLC	00001	1010648	409002	1/13/2022	89.99
GALLS LLC       00001       1010651       409002       1/13/2022       96.         GALLS LLC       00001       1010652       409002       1/13/2022       88.         GALLS LLC       00001       1010653       409002       1/13/2022       121.         GALLS LLC       00001       1010654       409002       1/13/2022       40.         GALLS LLC       00001       1010655       409002       1/13/2022       513.         GALLS LLC       00001       1010656       409002       1/13/2022       89.         GALLS LLC       00001       1010657       409002       1/13/2022       55.         GALLS LLC       00001       1010658       409002       1/13/2022       92.         GALLS LLC       00001       1010659       409002       1/13/2022       114.         GALLS LLC       00001       1010660       409002       1/13/2022       76.		GALLS LLC	00001	1010649	409002	1/13/2022	28.50
GALLS LLC       00001       1010652       409002       1/13/2022       88.         GALLS LLC       00001       1010653       409002       1/13/2022       121.         GALLS LLC       00001       1010654       409002       1/13/2022       40.         GALLS LLC       00001       1010655       409002       1/13/2022       513.         GALLS LLC       00001       1010656       409002       1/13/2022       89.         GALLS LLC       00001       1010657       409002       1/13/2022       55.         GALLS LLC       00001       1010658       409002       1/13/2022       92.         GALLS LLC       00001       1010659       409002       1/13/2022       114.         GALLS LLC       00001       1010660       409002       1/13/2022       76.		GALLS LLC	00001	1010650	409002	1/13/2022	104.00
GALLS LLC       00001       1010653       409002       1/13/2022       121.         GALLS LLC       00001       1010654       409002       1/13/2022       40.         GALLS LLC       00001       1010655       409002       1/13/2022       513.         GALLS LLC       00001       1010656       409002       1/13/2022       89.         GALLS LLC       00001       1010657       409002       1/13/2022       55.         GALLS LLC       00001       1010658       409002       1/13/2022       92.         GALLS LLC       00001       1010659       409002       1/13/2022       114.         GALLS LLC       00001       1010660       409002       1/13/2022       76.		GALLS LLC	00001	1010651	409002	1/13/2022	96.79
GALLS LLC       00001       1010654       409002       1/13/2022       40         GALLS LLC       00001       1010655       409002       1/13/2022       513         GALLS LLC       00001       1010656       409002       1/13/2022       89         GALLS LLC       00001       1010657       409002       1/13/2022       55         GALLS LLC       00001       1010658       409002       1/13/2022       92         GALLS LLC       00001       1010659       409002       1/13/2022       114         GALLS LLC       00001       1010660       409002       1/13/2022       76		GALLS LLC	00001	1010652	409002	1/13/2022	88.00
GALLS LLC       00001       1010655       409002       1/13/2022       513.         GALLS LLC       00001       1010656       409002       1/13/2022       89.         GALLS LLC       00001       1010657       409002       1/13/2022       55.         GALLS LLC       00001       1010658       409002       1/13/2022       92.         GALLS LLC       00001       1010659       409002       1/13/2022       114.         GALLS LLC       00001       1010660       409002       1/13/2022       76.		GALLS LLC	00001	1010653	409002	1/13/2022	121.10
GALLS LLC       00001       1010656       409002       1/13/2022       89.         GALLS LLC       00001       1010657       409002       1/13/2022       55.         GALLS LLC       00001       1010658       409002       1/13/2022       92.         GALLS LLC       00001       1010659       409002       1/13/2022       114.         GALLS LLC       00001       1010660       409002       1/13/2022       76.		GALLS LLC	00001	1010654	409002	1/13/2022	40.70
GALLS LLC       00001       1010657       409002       1/13/2022       55.         GALLS LLC       00001       1010658       409002       1/13/2022       92.         GALLS LLC       00001       1010659       409002       1/13/2022       114.         GALLS LLC       00001       1010660       409002       1/13/2022       76.		GALLS LLC	00001	1010655	409002	1/13/2022	513.20
GALLS LLC       00001       1010658       409002       1/13/2022       92.         GALLS LLC       00001       1010659       409002       1/13/2022       114.         GALLS LLC       00001       1010660       409002       1/13/2022       76.		GALLS LLC	00001	1010656	409002	1/13/2022	89.15
GALLS LLC 00001 1010659 409002 1/13/2022 114. GALLS LLC 00001 1010660 409002 1/13/2022 76.		GALLS LLC	00001	1010657	409002	1/13/2022	55.00
GALLS LLC 00001 1010660 409002 1/13/2022 76.		GALLS LLC	00001	1010658	409002	1/13/2022	92.00
		GALLS LLC	00001	1010659	409002	1/13/2022	114.00
00001 1010771 100000 17707000		GALLS LLC	00001	1010660	409002	1/13/2022	76.00
GALLS LLC 00001 1010661 409002 1/13/2022 209.		GALLS LLC	00001	1010661	409002	1/13/2022	209.95
GALLS LLC 00001 1010662 409002 1/13/2022 219.		GALLS LLC	00001	1010662	409002	1/13/2022	219.74
GALLS LLC 00001 1010663 409002 1/13/2022 219.		GALLS LLC	00001	1010663	409002	1/13/2022	219.74
GALLS LLC 00001 1010664 409002 1/13/2022 38.		GALLS LLC	00001	1010664	409002	1/13/2022	38.00
GALLS LLC 00001 1010665 409002 1/13/2022 114.		GALLS LLC	00001	1010665	409002	1/13/2022	114.00

1/14/2022 16:56:29 41

1 General Fund	Fund	Voucher	Batch No	GL Date	Amount
GALLS LLC	00001	1010666	409002	1/13/2022	354.68
GALLS LLC	00001	1010667	409002	1/13/2022	104.00
GALLS LLC	00001	1010668	409002	1/13/2022	129.00
GALLS LLC	00001	1010669	409002	1/13/2022	88.00
GALLS LLC	00001	1010670	409002	1/13/2022	224.40
GALLS LLC	00001	1010671	409002	1/13/2022	43.70
GALLS LLC	00001	1010672	409002	1/13/2022	165.00
GALLS LLC	00001	1010673	409002	1/13/2022	279.00
GALLS LLC	00001	1010674	409002	1/13/2022	88.00
GALLS LLC	00001	1010675	409002	1/13/2022	76.00
GALLS LLC	00001	1010676	409002	1/13/2022	88.00
GALLS LLC	00001	1010677	409002	1/13/2022	110.00
GALLS LLC	00001	1010678	409002	1/13/2022	135.00
GALLS LLC	00001	1010679	409002	1/13/2022	148.00
GALLS LLC	00001	1010680	409002	1/13/2022	43.70
GALLS LLC	00001	1010681	409002	1/13/2022	178.80
GALLS LLC	00001	1010682	409002	1/13/2022	88.00
GALLS LLC	00001	1010683	409002	1/13/2022	114.00
GALLS LLC	00001	1010684	409002	1/13/2022	80.99
GALLS LLC	00001	1010685	409002	1/13/2022	39.70
GALLS LLC	00001	1010686	409002	1/13/2022	164.00
GALLS LLC	00001	1010687	409002	1/13/2022	76.00
GALLS LLC	00001	1010688	409002	1/13/2022	1,371.25
GALLS LLC	00001	1010689	409002	1/13/2022	89.40
GALLS LLC	00001	1010690	409002	1/13/2022	141.40
GALLS LLC	00001	1010691	409002	1/13/2022	79.40
GALLS LLC	00001	1010692	409002	1/13/2022	79.40
GALLS LLC	00001	1010693	409002	1/13/2022	123.10
GALLS LLC	00001	1010695	409002	1/13/2022	43.70
GALLS LLC	00001	1010696	409002	1/13/2022	165.40
GALLS LLC	00001	1010697	409002	1/13/2022	75.00
GALLS LLC	00001	1010698	409002	1/13/2022	131.10
GALLS LLC	00001	1010699	409002	1/13/2022	15.70
GALLS LLC	00001	1010701	409002	1/13/2022	2,258.00
GOVERNOR'S OFFICE OF IT	00001	1010522	408982	1/12/2022	2,237.22
GREAT LAKES HOTEL SUPPLY COMPA	00001	1010923	409167	1/14/2022	17,455.00

# **County of Adams**

## **Vendor Payment Report**

1/14/2022 16:56:29

Page - 42

Gene	ral Fund	Fund	Voucher	Batch No	GL Date	Amount
	HELTON & WILLIAMSEN PC	00001	1010553	408982	1/12/2022	2,792.50
	HLP INC	00001	1010590	408982	1/12/2022	24,000.00
	INSIGHT PUBLIC SECTOR	00001	1010519	408982	1/12/2022	11,458.48
	INTERVENTION COMMUNITY CORRECT	00001	1010596	409002	1/12/2022	8,260.00
	J. BROWER PSYCHOLOGICAL SERVIC	00001	1010601	409002	1/12/2022	1,500.00
	LEXIS NEXIS MATTHEW BENDER	00001	1010905	409167	1/14/2022	2,181.11
	MCDONALD YONG HUI V	00001	1010606	409002	1/12/2022	4,055.76
	MURPHY RICK	00001	1010607	409002	1/12/2022	5,229.20
	PEARL COUNSELING ASSOCIATES	00001	1010609	409002	1/12/2022	5,945.00
	PEARL COUNSELING ASSOCIATES	00001	1010610	409002	1/12/2022	420.00
	QUICKSILVER EXPRESS COURIER	00001	1010502	408982	1/12/2022	62.07
	QUICKSILVER EXPRESS COURIER	00001	1010500	408982	1/12/2022	63.12
	SIEGEL THOMAS WEIL	00001	1010509	408983	1/12/2022	250.00
	SKAGGS PUBLIC SAFETY UNIFORM &	00001	1010511	408983	1/12/2022	124.00
	SKAGGS PUBLIC SAFETY UNIFORM &	00001	1010523	408983	1/12/2022	48.00
	SKAGGS PUBLIC SAFETY UNIFORM &	00001	1010524	408983	1/12/2022	47.00
	SKAGGS PUBLIC SAFETY UNIFORM &	00001	1010526	408983	1/12/2022	90.50
	SKAGGS PUBLIC SAFETY UNIFORM &	00001	1010529	408983	1/12/2022	85.00
	SKAGGS PUBLIC SAFETY UNIFORM &	00001	1010531	408983	1/12/2022	47.00
	SKAGGS PUBLIC SAFETY UNIFORM &	00001	1010532	408983	1/12/2022	134.00
	SKAGGS PUBLIC SAFETY UNIFORM &	00001	1010535	408983	1/12/2022	70.00
	SKAGGS PUBLIC SAFETY UNIFORM &	00001	1010537	408983	1/12/2022	87.00
	SKAGGS PUBLIC SAFETY UNIFORM &	00001	1010538	408983	1/12/2022	31.00
	SKAGGS PUBLIC SAFETY UNIFORM &	00001	1010542	408983	1/12/2022	108.00
	SKAGGS PUBLIC SAFETY UNIFORM &	00001	1010543	408983	1/12/2022	99.00
	SKAGGS PUBLIC SAFETY UNIFORM &	00001	1010545	408983	1/12/2022	47.00
	SKAGGS PUBLIC SAFETY UNIFORM &	00001	1010546	408983	1/12/2022	19.00
	SKAGGS PUBLIC SAFETY UNIFORM &	00001	1010547	408983	1/12/2022	1,600.00
	SKAGGS PUBLIC SAFETY UNIFORM &	00001	1010548	408983	1/12/2022	800.00
	SKAGGS PUBLIC SAFETY UNIFORM &	00001	1010549	408983	1/12/2022	80.00
	SKAGGS PUBLIC SAFETY UNIFORM &	00001	1010550	408983	1/12/2022	130.50
	SKAGGS PUBLIC SAFETY UNIFORM &	00001	1010551	408983	1/12/2022	130.50
	SKAGGS PUBLIC SAFETY UNIFORM &	00001	1010520	408983	1/12/2022	87.00
	SKAGGS PUBLIC SAFETY UNIFORM &	00001	1010521	408983	1/12/2022	87.00
	SKAGGS PUBLIC SAFETY UNIFORM &	00001	1010513	408983	1/12/2022	78.00
	SKAGGS PUBLIC SAFETY UNIFORM &	00001	1010514	408983	1/12/2022	108.00

43

Page -

1	General Fund	Fund	Voucher	Batch No	GL Date	Amount
	SKAGGS PUBLIC SAFETY UNIFORM &	00001	1010516	408983	1/12/2022	36.00
	SKAGGS PUBLIC SAFETY UNIFORM &	00001	1010517	408983	1/12/2022	36.00
	SKAGGS PUBLIC SAFETY UNIFORM &	00001	1010518	408983	1/12/2022	342.00
	SOUTHWESTERN PAINTING	00001	1010922	409167	1/14/2022	2,345.00
	STANLEY CONVERGENT SECURITY S	00001	1010603	409002	1/12/2022	3,102.77
	STANLEY CONVERGENT SECURITY S	00001	1010605	409002	1/12/2022	2,643.93
	SUMMIT FOOD SERVICE LLC	00001	1010642	409002	1/13/2022	24,594.64
	SUMMIT FOOD SERVICE LLC	00001	1010643	409002	1/13/2022	3,994.82
	SUMMIT FOOD SERVICE LLC	00001	1010615	409002	1/12/2022	24,526.00
	SUMMIT FOOD SERVICE LLC	00001	1010617	409002	1/12/2022	23,769.72
	SUMMIT FOOD SERVICE LLC	00001	1010618	409002	1/12/2022	4,231.95
	SUMMIT FOOD SERVICE LLC	00001	1010619	409002	1/12/2022	3,994.07
	SUMMIT FOOD SERVICE LLC	00001	1010620	409002	1/12/2022	24,326.57
	SUMMIT FOOD SERVICE LLC	00001	1010621	409002	1/12/2022	4,163.01
	TYGRETT DEBRA R	00001	1010612	409002	1/12/2022	230.00
	TYGRETT DEBRA R	00001	1010613	409002	1/12/2022	400.00
	TYGRETT DEBRA R	00001	1010614	409002	1/12/2022	295.00
	UNITED SITE SERVICES	00001	1010554	408982	1/12/2022	312.00
	WESTERN DETENTION	00001	1010958	409167	1/14/2022	22,827.00
					Account Total	395,555.49
				De	partment Total	396,263.44

Page -

9252	GF- Admin/Org Support	<u>Fund</u>	Voucher	Batch No	GL Date	Amount
	Membership Dues					
	CCI	00001	1010401	408824	1/11/2022	70,000.00
	CCI	00001	1010705	409084	1/13/2022	150.00
	NACO NATL ASSOC OF COUNTIES	00001	1010479	408968	1/12/2022	7,703.00
					Account Total	77,853.00
				De	partment Total	77,853.00

45

Page -

5	Golf Course Enterprise Fund	<u>Fund</u>	Voucher	Batch No	GL Date	Amount
	Received not Vouchered Clrg					
	AAA PEST PROS	00005	1010919	409167	1/14/2022	45.00
					Account Total	45.00
	Vendor Fee Sales Tax - State					
	PROFESSIONAL RECREATION MGMT I	00005	1010459	408954	1/12/2022	406.00
					Account Total	406.00
				D	epartment Total	451.00

5026	Golf Course- Maintenance	<u>Fund</u>	Voucher	Batch No	GL Date	Amount
	Contract Employment					
	PROFESSIONAL RECREATION MGMT I	00005	1010455	408954	1/12/2022	15,923.93
	PROFESSIONAL RECREATION MGMT I	00005	1010455	408954	1/12/2022	2,070.12
					Account Total	17,994.05
	Fuel, Gas & Oil					
	AGFINITY INC	00005	1010339	408754	1/10/2022	948.93
	AGFINITY INC	00005	1010340	408754	1/10/2022	249.38
					Account Total	1,198.31
	Gas & Electricity					
	XCEL ENERGY	00005	1010349	408754	1/10/2022	1,276.66
	XCEL ENERGY	00005	1010350	408754	1/10/2022	1,100.16
					Account Total	2,376.82
	Repair & Maint Supplies					
	DEEP ROCK WATER	00005	1010341	408754	1/10/2022	171.36
					Account Total	171.36
	Vehicle Parts & Supplies					
	INTERSTATE BATTERY OF ROCKIES	00005	1010342	408754	1/10/2022	103.95
	KIMBALL MIDWEST	00005	1010343	408754	1/10/2022	41.55
	L L JOHNSON DIST	00005	1010344	408754	1/10/2022	147.92
	L L JOHNSON DIST	00005	1010345	408754	1/10/2022	355.70
	L L JOHNSON DIST	00005	1010346	408754	1/10/2022	1,986.45
	NAPA	00005	1010347	408754	1/10/2022	34.72
	NAPA	00005	1010351	408754	1/10/2022	31.66
	PROFESSIONAL RECREATION MGMT I	00005	1010459	408954	1/12/2022	362.44
					Account Total	3,064.39
				Γ	Department Total	24,804.93

5021	Golf Course- Pro Shop	<u>Fund</u>	Voucher	Batch No	GL Date	Amount
	Contract Employment					
	PROFESSIONAL RECREATION MGMT I	00005	1010455	408954	1/12/2022	9,996.97
	PROFESSIONAL RECREATION MGMT I	00005	1010455	408954	1/12/2022	1,299.62
					Account Total	11,296.59
	Gas & Electricity					
	XCEL ENERGY	00005	1010350	408754	1/10/2022	1,187.85
					Account Total	1,187.85
	Golf Merchandise					
	PROFESSIONAL RECREATION MGMT I	00005	1010459	408954	1/12/2022	769.00
	PROFESSIONAL RECREATION MGMT I	00005	1010459	408954	1/12/2022	30.01
	PROFESSIONAL RECREATION MGMT I	00005	1010459	408954	1/12/2022	599.96-
	PROFESSIONAL RECREATION MGMT I	00005	1010459	408954	1/12/2022	2,655.38
	PROFESSIONAL RECREATION MGMT I	00005	1010459	408954	1/12/2022	769.30
	PROFESSIONAL RECREATION MGMT I	00005	1010459	408954	1/12/2022	1,244.80
					Account Total	4,868.53
	Janitorial Services					
	PROFESSIONAL RECREATION MGMT I	00005	1010459	408954	1/12/2022	2,299.46
					Account Total	2,299.46
	Other Professional Serv					
	PROFESSIONAL RECREATION MGMT I	00005	1010459	408954	1/12/2022	346.29-
	PROFESSIONAL RECREATION MGMT I	00005	1010459	408954	1/12/2022	346.29-
	PROFESSIONAL RECREATION MGMT I	00005	1010459	408954	1/12/2022	346.29
					Account Total	346.29-
	Security Service					
	PROFESSIONAL RECREATION MGMT I	00005	1010459	408954	1/12/2022	689.13
					Account Total	689.13
	Telephone					
	PROFESSIONAL RECREATION MGMT I	00005	1010459	408954	1/12/2022	549.25
					Account Total	549.25
				Γ	Department Total	20,544.52

Page -

9296	Hazardous Waste Operations	<u>Fund</u>	Voucher	Batch No	GL Date	<b>Amount</b>
	Other Professional Serv					
	NORTH METRO FIRE RESCUE	00025	1010151	408616	1/7/2022	123,664.00
					Account Total	123,664.00
				D	epartment Total	123,664.00

Page -

31	Head Start Fund	<b>Fund</b>	Voucher	Batch No	GL Date	Amount
	Received not Vouchered Clrg					
	CHILDRENS HOSPITAL	00031	1010584	408982	1/12/2022	927.00
	GENESIS FLOOR CARE OF COLORADO	00031	1010585	408982	1/12/2022	3,010.00
	MY LINGUISTIC SOLUTIONS LLC	00031	1010589	408982	1/12/2022	67.50
	NUTRITIONKAI	00031	1010704	409079	1/13/2022	850.00
	SYSCO DENVER	00031	1010581	408982	1/12/2022	221.45
	SYSCO DENVER	00031	1010581	408982	1/12/2022	144.78
	US FOODSERVICE	00031	1010570	408982	1/12/2022	2,010.06
	US FOODSERVICE	00031	1010571	408982	1/12/2022	199.40
					Account Total	7,430.19
				De	partment Total	7,430.19

50

Page -

935122	HHS Grant	Fund	Voucher	Batch No	GL Date	Amount
	Building Rental					
	COMMUNITY REACH CENTER FOUNDAT	00031	1010328	408750	1/10/2022	6,515.84
	GETHSEMANE LUTHERAN CHURCH	00031	1010330	408750	1/10/2022	6,408.00
	WESTMINSTER PRESBYTERIAN CHURC	00031	1010333	408750	1/10/2022	2,312.69
	WESTMINSTER PUBLIC SCHOOLS	00031	1010334	408750	1/10/2022	2,812.00
					Account Total	18,048.53
	Licenses and Fees					
	COLO DEPT OF HUMAN SERVICES	00031	1010331	408750	1/10/2022	396.00
	COLO DEPT OF HUMAN SERVICES	00031	1010332	408750	1/10/2022	492.00
					Account Total	888.00
	Medical Services					
	COLO OCCUPATIONAL MEDICINE PHY	00031	1010325	408749	1/10/2022	315.00
					Account Total	315.00
	Postage & Freight					
	ADAMS COUNTY HUMAN SERVICES	00031	1010326	408749	1/10/2022	16.32
					Account Total	16.32
				Б	epartment Total	19,267.85

51

Page -

8612	Insurance - UHC POS Medical	<b>Fund</b>	<b>Voucher</b>	Batch No	GL Date	<b>Amount</b>
	Claims					
	UNITED HEALTH CARE INSURANCE C	00019	1010638	409067	1/13/2022	244,375.12
					Account Total	244,375.12
				D	epartment Total	244,375.12

52

Page -

19	Insurance Fund	<u>Fund</u>	Voucher	Batch No	GL Date	Amount
	Received not Vouchered Clrg					
	ARTHUR J GALLAGHER	00019	1010533	408982	1/12/2022	31,995.00
	CAREHERE LLC	00019	1010504	408982	1/12/2022	23,463.76
	CAREHERE LLC	00019	1010906	409167	1/14/2022	39,301.00
	COLO FRAME & SUSPENSION	00019	1010534	408982	1/12/2022	2,684.65
	COLO FRAME & SUSPENSION	00019	1010536	408982	1/12/2022	1,657.88
	COLO FRAME & SUSPENSION	00019	1010539	408982	1/12/2022	3,200.32
					Account Total	102,302.61
	Retiree Med - Kaiser					
	ANDERSON ILENE	00019	1010436	408836	1/11/2022	197.76
	CARLSON KURT A	00019	1010544	408988	1/12/2022	540.61
					Account Total	738.37
				D	epartment Total	103,040.98

53

Page -

8611	Insurance- Property/Casualty	<b>Fund</b>	Voucher	Batch No	GL Date	<b>Amount</b>
	Auto Physical Damage					
	COLO OCCUPATIONAL MEDICINE PHY	00019	1010318	408739	1/10/2022	874.00
	JAYHAWK TRAILERS	00019	1010017	408497	1/6/2022	340.00
	JOE'S TOWING & RECOVERY	00019	1010020	408497	1/6/2022	80.00
	THE ARTWORKS UNLIMITED LLC	00019	1010022	408497	1/6/2022	715.00
					Account Total	2,009.00
	General Liab - Other than Prop					
	CIANCO & ASSOCIATES PC	00019	1010309	408737	1/10/2022	1,995.00
	CIANCO & ASSOCIATES PC	00019	1010310	408737	1/10/2022	150.00
	CIANCO & ASSOCIATES PC	00019	1010311	408737	1/10/2022	2,010.00
	HUTCHINS ATHENAS	00019	1010319	408739	1/10/2022	25.00
	HUTCHINS ATHENAS	00019	1010320	408739	1/10/2022	25.00
	JUDICIAL ARBITER GROUP INC	00019	1010054	408511	1/6/2022	975.00
	JUDICIAL ARBITER GROUP INC	00019	1010067	408526	1/6/2022	4,000.00
	RITSEMA LAW LLC	00019	1010051	408511	1/6/2022	1,414.00
	RITSEMA LAW LLC	00019	1010052	408511	1/6/2022	1,132.00
	SCL HEALTH	00019	1010321	408739	1/10/2022	250.00
	SGR	00019	1010053	408511	1/6/2022	3,323.50
					Account Total	15,299.50
	Insurance Premiums					
	ARTHUR J GALLAGHER	00019	1010322	408739	1/10/2022	43,500.00
					Account Total	43,500.00
	Prop Claims-Under Deduct					
	GOLDEN ENGINEERING INC	00019	1010023	408497	1/6/2022	4,190.00
					Account Total	4,190.00
				Ι	Department Total	64,998.50

Page -

8623	Insurance- Vision	<b>Fund</b>	Voucher	Batch No	GL Date	Amount
	Self-Insurance Claims					
	FIRST AMERICAN ADMINISTRATORS	00019	1010626	409007	1/12/2022	65.00
	FIRST AMERICAN ADMINISTRATORS	00019	1010627	409007	1/12/2022	14,045.19
					Account Total	14,110.19
				De	partment Total	14,110.19

55

Page -

8617	Insurance- Workers Comp	<u>Fund</u>	Voucher	Batch No	GL Date	Amount
	Workers Compensation					
	TRISTAR RISK MANAGEMENT	00019	1010153	408624	1/7/2022	178.50
	TRISTAR RISK MANAGEMENT	00019	1010154	408624	1/7/2022	121,261.03
					Account Total	121,439.53
				De	epartment Total	121,439.53

56

Page -

1061	IT Administration	<u>Fund</u>	Voucher	Batch No	GL Date	Amount
	Membership Dues COLO COMMUNICATIONS & UTILITY	00001	1010250	408647	1/7/2022 Account Total	3,300.00
	Other Professional Serv ELECTRONIC RECYCLERS INTERNATI	00001	1010253	408648	1/7/2022	2,406.61
				D	Account Total epartment Total	2,406.61 5,706.61

57

Page -

27	Open Space Projects Fund	Fund	Voucher	Batch No	GL Date	Amount
	Received not Vouchered Clrg					
	ARC ABATEMENT INC	00027	1010587	408982	1/12/2022	48,113.00
	STREAM LANDSCAPE ARCHITECTURE	00027	1010515	408982	1/12/2022	875.00
					Account Total	48,988.00
				De	partment Total	48,988.00

Page -

6202	Open Space Tax- Grants	<b>Fund</b>	Voucher	Batch No	GL Date	Amount
	Grants to Other Instit					
	BENNETT TOWN OF	00028	1009974	408388	1/5/2022	12,500.00
	BENNETT TOWN OF	00028	1009984	408394	1/5/2022	112,730.50
					Account Total	125,230.50
				De	partment Total	125,230.50

Page -

1015	People Services	<u>Fund</u>	Voucher	Batch No	GL Date	Amount
	Other Professional Serv					
	FINANCIAL LITERACY FIRST	00001	1010442	408837	1/11/2022	3,250.00
					Account Total	3,250.00
	Tuition Reimbursement					
	GORMLEY TABATHA	00001	1010575	408989	1/12/2022	2,500.00
	RIDEN, KATHERINE E	00001	1010885	409104	1/13/2022	684.64
					Account Total	3,184.64
				De	epartment Total	6,434.64

Page -

5011	PKS- Administration	<u>Fund</u>	Voucher	Batch No	GL Date	Amount
	Special Assessment Payments					
	CENTRAL COLO WATER CONSERVANCY	00001	1010398	408819	1/11/2022	4,032.00
	CENTRAL COLO WATER CONSERVANCY	00001	1010399	408819	1/11/2022	1,680.00
					Account Total	5,712.00
				De	epartment Total	5,712.00

61

Page -

5010	PKS- Fair	Fund	Voucher	Batch No	GL Date	Amount
	Equipment Rental					
	COLO BARRICADE CO	00001	1010370	408798	1/11/2022	3,070.00-
	COLO BARRICADE CO	00001	1010369	408798	1/11/2022	9,629.50
					Account Total	6,559.50
	Fair Expenses-General					
	ADAMS COUNTY 4-H PROGRAMS COMM	00001	1010588	409000	1/12/2022	8,448.00
					Account Total	8,448.00
	Licenses and Fees					
	ADCO COMMUNITY & ECONOMIC DEVE	00001	1010123	408542	1/6/2022	25.00
					Account Total	25.00
	Liquor Sales					
	STATE OF COLORADO	00001	1010604	409003	1/12/2022	1.31-
					Account Total	1.31-
	Other Professional Serv					
	ROCKY MOUNTAIN SOUND LIGHT & V	00001	1010493	408978	1/12/2022	765.60
	ROCKY MOUNTAIN SOUND LIGHT & V	00001	1010494	408978	1/12/2022	2,111.76
	ROCKY MOUNTAIN SOUND LIGHT & V	00001	1010495	408978	1/12/2022	400.00
					Account Total	3,277.36
				D	Department Total	18,308.55

62

Page -

3056	PW - Capital Improvement Plan	<u>Fund</u>	Voucher	Batch No	GL Date	Amount
	Land					
	ROTHWEILER GROUP INC	00013	1009944	408314	1/4/2022	6,000.00
					Account Total	6,000.00
	Road & Streets					
	STRAIGHT UP ENTERPRISES	00013	1010109	408314	1/6/2022	4,784.00
	STRAIGHT UP ENTERPRISES	00013	1010112	408314	1/6/2022	7,426.00
					Account Total	12,210.00
				De	epartment Total	18,210.00

63

Page -

3052	PW - Constr & Inspec	<u>Fund</u>	Voucher	Batch No	GL Date	Amount
	Uniforms & Cleaning					
	OUTTA CONTROL DESIGNS	00013	1010324	408314	1/10/2022	898.19
					Account Total	898.19
				De	epartment Total	898.19

3031	PW - Operations & Maintenance	<u>Fund</u>	Voucher	Batch No	GL Date	<b>Amount</b>
	Gas & Electricity					
	UNITED POWER (UNION REA)	00013	1010352	408794	1/11/2022	23.16
	UNITED POWER (UNION REA)	00013	1010353	408794	1/11/2022	16.50
	UNITED POWER (UNION REA)	00013	1010354	408794	1/11/2022	16.50
	UNITED POWER (UNION REA)	00013	1010355	408794	1/11/2022	16.50
	UNITED POWER (UNION REA)	00013	1010356	408794	1/11/2022	34.00
	UNITED POWER (UNION REA)	00013	1010357	408794	1/11/2022	33.00
	UNITED POWER (UNION REA)	00013	1010358	408794	1/11/2022	33.00
	UNITED POWER (UNION REA)	00013	1010359	408794	1/11/2022	36.00
	UNITED POWER (UNION REA)	00013	1010360	408794	1/11/2022	88.49
					Account Total	297.15
	Operating Supplies					
	ALSCO AMERICAN INDUSTRIAL	00013	1010361	408794	1/11/2022	88.40
	ALSCO AMERICAN INDUSTRIAL	00013	1010362	408794	1/11/2022	88.40
	ALSCO AMERICAN INDUSTRIAL	00013	1010363	408794	1/11/2022	102.77
	ALSCO AMERICAN INDUSTRIAL	00013	1010364	408794	1/11/2022	88.40
	ALSCO AMERICAN INDUSTRIAL	00013	1010365	408794	1/11/2022	88.40
					Account Total	456.37
	Repair & Maint Supplies					
	FERRELLGAS L P	00013	1010366	408794	1/11/2022	19.77
					Account Total	19.77
	Traffic Signal Maintenance					
	UTILITY NOTIFICATION CENTER OF	00013	1010367	408794	1/11/2022	76.56
					Account Total	76.56
				D	epartment Total	849.85

65

Page -

8624	Retiree-Vision	<u>Fund</u>	Voucher	Batch No	GL Date	Amount
	Self-Insurance Claims					
	FIRST AMERICAN ADMINISTRATORS	00019	1010625	409007	1/12/2022	893.23
					Account Total	893.23
				D	epartment Total	893.23

13	Road & Bridge Fund	<b>Fund</b>	Voucher	Batch No	GL Date	Amount
	Received not Vouchered Clrg					
	AGGREGATE INDUSTRIES	00013	1010702	409079	1/13/2022	42,389.92
	ALFRED BENESCH & CO	00013	1010525	408982	1/12/2022	12,850.38
	ALFRED BENESCH & CO	00013	1010525	408982	1/12/2022	24,475.62
	ALFRED BENESCH & CO	00013	1010527	408982	1/12/2022	21,480.63
	ALFRED BENESCH & CO	00013	1010564	408982	1/12/2022	435.00
	BFI TOWER ROAD LANDFILL	00013	1010583	408982	1/12/2022	1,226.75
	COMPASS MINERALS AMERICA INC	00013	1010908	409167	1/14/2022	4,852.64
	COMPASS MINERALS AMERICA INC	00013	1010540	408982	1/12/2022	2,241.05
	DENVER INDUSTRIAL SALES & SER	00013	1010555	408982	1/12/2022	3,960.00
	DENVER INDUSTRIAL SALES & SER	00013	1010556	408982	1/12/2022	3,960.00
	DREXEL BARRELL & CO	00013	1010499	408982	1/12/2022	1,184.80
	HORROCKS ENGINEERS INC	00013	1010911	409167	1/14/2022	10,177.38
	LUMIN8 TRANSPORTATION TECHNOLO	00013	1010580	408982	1/12/2022	7,683.94
	ROADSAFE TRAFFIC SYSTEMS	00013	1010573	408982	1/12/2022	2,784.00
	SCOTT CONTRACTING	00013	1010566	408982	1/12/2022	17,487.75
	SHORT ELLIOTT HENDRICKSON INC	00013	1010561	408982	1/12/2022	19,844.25
					Account Total	177,034.11
	Retainages Payable					
	AGGREGATE INDUSTRIES	00013	1010702	409079	1/13/2022	2,119.50-
	SCOTT CONTRACTING	00013	1010566	408982	1/12/2022	874.39-
					Account Total	2,993.89-
				D	epartment Total	174,040.22

Page -

2092	Sheriff Flatrock	<u>Fund</u>	Voucher	Batch No	GL Date	Amount
	Merchandise					
	STATE OF COLORADO	00050	1010616	409003	1/12/2022	.08-
					Account Total	.08-
				De	epartment Total	.08-

94	Sheriff Payables	<u>Fund</u>	Voucher	Batch No	GL Date	Amount
	Brain Trust					
	COLO DEPT OF HUMAN SERVICES	00094	1009885	408248	1/4/2022	690.00
					Account Total	690.00
	Family Friendly Fee					
	COLO JUDICIAL DEPT	00094	1009887	408248	1/4/2022	78.00
					Account Total	78.00
	State Surcharge					
	CLERK OF THE COUNTY COURT	00094	1009886	408248	1/4/2022	780.00
					Account Total	780.00
				D	epartment Total	1,548.00

Page -

2008	SHF - Training Academy	<u>Fund</u>	Voucher	Batch No	GL Date	Amount
	Education & Training					
	HOFFER MICHELLE L	00001	1010407	408829	1/11/2022	200.00
					Account Total	200.00
				]	Department Total	200.00

2011	SHF- Admin Services Division	<u>Fund</u>	Voucher	Batch No	GL Date	Amount
	Contract Employment					
	NICOLETTI-FLATER ASSOCIATES	00001	1010403	408813	1/11/2022	548.00
					Account Total	548.00
	Membership Dues					
	COUNTY SHERIFFS OF COLO	00001	1010405	408829	1/11/2022	17,911.00
					Account Total	17,911.00
	Operating Supplies					
	DEEP ROCK WATER	00001	1010392	408813	1/11/2022	98.23
					Account Total	98.23
	Other Professional Serv					
	COLO OCCUPATIONAL MEDICINE PHY	00001	1010384	408813	1/11/2022	398.00
	ERGOMETRICS & APPLIED PERSONNE	00001	1010383	408813	1/11/2022	75.00
	LADWIG MICHAEL V MD PC	00001	1010386	408813	1/11/2022	256.00
	POINT SPORTS/ERGOMED	00001	1010387	408813	1/11/2022	360.00
	PSYCHOLOGICAL DIMENSIONS	00001	1010388	408813	1/11/2022	2,525.00
	SHRED-IT	00001	1010382	408813	1/11/2022	50.00
					Account Total	3,664.00
	Public Relations					
	WESTMINSTER ROTARY FOUNDATION	00001	1010409	408829	1/11/2022	2,500.00
					Account Total	2,500.00
	Uniforms & Cleaning					
	MCFARLANE JOHN BRUCE	00001	1010402	408827	1/11/2022	100.00
					Account Total	100.00
				Γ	Department Total	24,821.23

71

Page -

### **Vendor Payment Report**

2015

F- Civil Section	Fund	Voucher	Batch No	GL Date	Amount
Sheriff's Fees					
ABC LEGAL SERVICES	00001	1010234	408641	1/7/2022	19.0
ALPINE CREDIT, INC	00001	1010264	408657	1/7/2022	19.0
BERNAL YVONNE K	00001	1010277	408657	1/7/2022	19.0
BOJORQUEZ MARY	00001	1010235	408641	1/7/2022	19.0
CARREL CASSIDI JUNE	00001	1010276	408657	1/7/2022	19.0
CHAVEZ EDUARDO	00001	1010236	408641	1/7/2022	19.0
CORNELL JON WESLEY	00001	1010280	408657	1/7/2022	66.0
DELACRUZ MARTINEZ MARIA	00001	1010237	408641	1/7/2022	19.0
GILLILAND ROBERT NELSON	00001	1010266	408657	1/7/2022	66.0
GPS SERVERS LLC	00001	1010233	408641	1/7/2022	19.0
GURULE CHEYANNE	00001	1010275	408657	1/7/2022	19.0
HOSLER DANIEL RAYMOND	00001	1010381	408657	1/11/2022	66.
KEMPLER CHRISTY	00001	1010282	408657	1/7/2022	66.
KLEIN BRAD D	00001	1010375	408657	1/11/2022	10.
KLEIN BRAD D	00001	1010376	408657	1/11/2022	56.
METRO COLLECTION SERVICE	00001	1010265	408657	1/7/2022	19.
METRO COLLECTION SERVICE	00001	1010241	408641	1/7/2022	19.
MILLER MARK	00001	1010281	408657	1/7/2022	66.
MOORE LAW GROUP APC	00001	1010372	408657	1/11/2022	19.
MOORE LAW GROUP APC	00001	1010373	408657	1/11/2022	19.
NELSON AND KENNARD	00001	1010260	408657	1/7/2022	19.
NELSON AND KENNARD	00001	1010261	408657	1/7/2022	19.
NELSON AND KENNARD	00001	1010262	408657	1/7/2022	19.
NELSON AND KENNARD	00001	1010263	408657	1/7/2022	19.
OESTMANN MELODY	00001	1010274	408657	1/7/2022	19.
ONTIVEROS TITO FREDDY	00001	1010377	408657	1/11/2022	19.
PAUL H STEVENS ATTORNEY AT LAW	00001	1010380	408657	1/11/2022	66.
REMIGIO ERIKA	00001	1010279	408657	1/7/2022	19.
SAHLI SUNDBY ANN COLLEEN	00001	1010379	408657	1/11/2022	66.
SHCJ ENTERPRISES INC	00001	1010378	408657	1/11/2022	66.
TRETO EMILIA	00001	1010283	408657	1/7/2022	66.
				Account Total	1,040.
			De	partment Total	1,040.0

72

Page -

2075	SHF- Commissary Fund	<u>Fund</u>	Voucher	Batch No	GL Date	Amount
	Other Professional Serv					
	FOUND MY KEYS	00001	1010902	409176	1/14/2022	679.04
					Account Total	679.04
				I	Department Total	679.04

73

Page -

2016 SHF- Detective Division	<u>Fund</u>	Voucher	Batch No	GL Date	<b>Amount</b>
Interpreting Services					
LANGUAGE LINE SERVICES	00001	1010391	408813	1/11/2022	110.70
				Account Total	110.70
Operating Supplies					
VERIZON WIRELESS	00001	1010395	408813	1/11/2022	49.99
				Account Total	49.99
Other Communications					
CENTURY LINK	00001	1010404	408829	1/11/2022	85.00
VERIZON WIRELESS	00001	1010395	408813	1/11/2022	1,970.71
				Account Total	2,055.71
Postage & Freight					
U S POSTMASTER	00001	1010406	408829	1/11/2022	8,000.00
				Account Total	8,000.00
			D	epartment Total	10,216.40

2071	SHF- Detention Facility	<u>Fund</u>	Voucher	Batch No	GL Date	Amount
	Food Services					
	SUMMIT FOOD SERVICE LLC	00001	1010408	408829	1/11/2022	10,693.08
					Account Total	10,693.08
	Interpreting Services					
	LANGUAGE LINE SERVICES	00001	1010391	408813	1/11/2022	719.96
					Account Total	719.96
	Operating Supplies					
	SUMMIT FOOD SERVICE LLC	00001	1010408	408829	1/11/2022	1,234.96
					Account Total	1,234.96
	Postage & Freight					
	U S POSTMASTER	00001	1010406	408829	1/11/2022	100.00
					Account Total	100.00
				Б	Department Total	12,748.00

75

Page -

2017	SHF- Patrol Division	<b>Fund</b>	Voucher	Batch No	GL Date	Amount
	Interpreting Services					
	LANGUAGE LINE SERVICES	00001	1010391	408813	1/11/2022	132.02
					Account Total	132.02
	Uniforms & Cleaning					
	ADAMSON POLICE PRODUCTS	00001	1010390	408813	1/11/2022	330.30
					Account Total	330.30
				D	epartment Total	462.32

Page -

2018	SHF- Records/Warrants Section	<u>Fund</u>	Voucher	Batch No	GL Date	Amount
	Extraditions					
	AVIS RENT A CAR SYSTEM INC	00001	1010393	408813	1/11/2022	1,345.46
					Account Total	1,345.46
	Interpreting Services					
	LANGUAGE LINE SERVICES	00001	1010391	408813	1/11/2022	77.90
					Account Total	77.90
				D	epartment Total	1,423.36

Page -

4315	Space Port	<u>Fund</u>	Voucher	Batch No	GL Date	Amount
	Registration Fees					
	SPACE FOUNDATION	00043	1010323	408741	1/10/2022	6,200.00
					Account Total	6,200.00
				]	Department Total	6,200.00

Page -

7	Stormwater Utility Fund	<u>Fund</u>	Voucher	Batch No	GL Date	Amount
	Received not Vouchered Clrg					
	WSP USA INC	00007	1010909	409167	1/14/2022	6,684.50
					Account Total	6,684.50
				De	epartment Total	6,684.50

Page -

35	Workforce & Business Center	Fund	Voucher	Batch No	GL Date	Amount
	Received not Vouchered Clrg					
	EXPRESS SERVICES INC	00035	1010557	408982	1/12/2022	2,654.34
	EXPRESS SERVICES INC	00035	1010559	408982	1/12/2022	2,762.52
	EXPRESS SERVICES INC	00035	1010560	408982	1/12/2022	2,120.87
					Account Total	7,537.73
				De	epartment Total	7,537.73

**Vendor Payment Report** 

**Grand Total** 7,805,352.27

16:56:29

80

1/14/2022

Page -

# County of Adams

### **Net Warrant by Fund Summary**

Fund	Fund	
Number	Description	Amount
1	General Fund	1,641,159.24
5	Golf Course Enterprise Fund	19,761.17
6	Equipment Service Fund	86,836.57
13	Road & Bridge Fund	46,158.48
19	Insurance Fund	194,319.91
25	Waste Management Fund	5,851.61
27	Open Space Projects Fund	2,680.00
30	Community Dev Block Grant Fund	72,114.79
43	Colorado Air & Space Port	9,281.39
	=	2,078,163.16

# County of Adams **Net Warrants by Fund Detail**

1	General Fund

Warrant	Supplier No	Supplier Name	Warrant Date	Amount
00008506	383698	ALLIED UNIVERSAL SECURITY SERV	1/21/2022	74,594.90
00008508	1017428	B&R INDUSTRIES	1/21/2022	2,400.00
00008509	567304	COMMUNITY LANGUAGE COOPERATIVE	1/21/2022	3,100.00
00008510	671123	FOUND MY KEYS	1/21/2022	1,722.92
00008511	5449	NORTH METRO TASK FORCE	1/21/2022	233,005.60
00008514	1213933	PUFFENBERGER IAN JAMES	1/21/2022	5,125.00
00008515	77305	ROSTIE SANDRA	1/21/2022	2,600.00
00008516	7967	SKAGGS PUBLIC SAFETY UNIFORM &	1/21/2022	435.00
00766931	599714	SUMMIT FOOD SERVICE LLC	1/21/2022	27,789.81
00766932	666214	TYGRETT DEBRA R	1/21/2022	255.00
00766933	1128011	ADT COMMERCIAL LLC	1/21/2022	1,302.50
00766935	1229203	AMERICAN DATAPATH INC	1/21/2022	1,020.00
00766936	1267156	ARCHIBEQUE SHANAYA JUSTINE	1/21/2022	19.00
00766939	35827	BANKS RACHEL	1/21/2022	115.00
00766940	1267044	BENBROOK TRACI	1/21/2022	115.00
00766941	3020	BENNETT TOWN OF	1/21/2022	78.28
00766942	13160	BRIGHTON CITY OF (WATER)	1/21/2022	2,593.89
00766945	539294	BURNS FIGA & WILL P C	1/21/2022	513.50
00766949	1267158	CARLSON MICHAEL	1/21/2022	19.00
00766950	331719	CCI DIVISION OF HARRIS SYSTEMS	1/21/2022	238,490.87
00766951	1266189	CCS	1/21/2022	550.00
00766954	672357	CLEAN HARBORS ENVIRONMENTAL SE	1/21/2022	58,102.44
00766955	852482	CLEARWAY ENERGY GROUP LLC	1/21/2022	741.59
00766956	241207	CLIFTONLARSONALLEN LLP	1/21/2022	3,065.48
00766957	45258	COLO CORONERS ASSN	1/21/2022	2,145.00
00766958	5050	COLO DIST ATTORNEY COUNCIL	1/21/2022	64,891.55
00766959	5050	COLO DIST ATTORNEY COUNCIL	1/21/2022	26,864.64
00766966	252174	COLORADO COMMUNITY MEDIA	1/21/2022	411.72
00766967	252174	COLORADO COMMUNITY MEDIA	1/21/2022	411.72
00766969	1052113	COLORADO POVERTY LAW PROJECT	1/21/2022	3,669.30
00766970	40658	CROWN EQUIPMENT CORP	1/21/2022	86.00
00766971	1251219	DANIEL G KAY PC	1/21/2022	19.00
00766973	784149	DC APPRAISERS	1/21/2022	300.00
00766976	1267151	DOMINGUEZ RICARDO VICENTE	1/21/2022	19.00
00766977	1267150	DURAN MELANIE	1/21/2022	19.00
00766978	510586	EGAN PRINTING CO	1/21/2022	159.00

2

# County of Adams **Net Warrants by Fund Detail**

Warrant	Supplier No	Supplier Name_	Warrant Date	Amount
00766979	35867	ELDORADO ARTESIAN SPRINGS INC	1/21/2022	75.95
00766980	1267157	ELDREDGE JOHN	1/21/2022	19.00
00766982	9496	ENVIRONMENTAL SYSTEMS RESEARCH	1/21/2022	95,400.00
00766983	454466	ENVIRO-VAC INC	1/21/2022	4,905.00
00766984	633833	EZ MESSENGER	1/21/2022	19.00
00766985	47723	FEDEX	1/21/2022	61.34
00766986	12689	GALLS LLC	1/21/2022	1,023.10
00766988	8228	GOVERNMENT FINANCE OFFICERS AS	1/21/2022	3,185.00
00766989	896555	GRANICUS LLC	1/21/2022	15,518.69
00766990	1267155	HARVEY KEVIN ALEXANDER	1/21/2022	19.00
00766992	8721	HILL & ROBBINS	1/21/2022	1,540.00
00766994	79260	IDEXX DISTRIBUTION INC	1/21/2022	401.59
00766995	433932	INDUSTRIAL PIPE SOLUTIONS	1/21/2022	120,869.73
00766996	535598	JACHIMIAK PETERSON LLC	1/21/2022	1,787.00
00766997	615519	JCOR MECHANICAL INC	1/21/2022	147,606.25
00767000	1127930	JOSHUA B EPEL ESQ PLLC	1/21/2022	10,000.00
00767002	44695	KNS COMMUNICATIONS CONSULTANTS	1/21/2022	600.00
00767005	1020086	LABORATORY CORPORATION OF AMER	1/21/2022	7,594.69
00767006	6058	LANDAUER INC	1/21/2022	2,936.40
00767007	40843	LANGUAGE LINE SERVICES	1/21/2022	150.06
00767009	1266605	LOVI LESLIE	1/21/2022	50.00
00767010	1267245	MARS CHRISTOPHER	1/21/2022	19.00
00767011	1227729	MCNEILPAPPAS PC	1/21/2022	38.00
00767012	1039410	MECSTAT LABORATORIES	1/21/2022	390.00
00767013	871154	MEI TOTAL ELEVATOR SOLUTIONS	1/21/2022	1,271.02
00767014	13719	MORGAN COUNTY REA	1/21/2022	235.32
00767015	13591	MWI ANIMAL HEALTH	1/21/2022	7,857.93
00767016	12962	NDAA	1/21/2022	13,870.00
00767017	570347	NELSON AND KENNARD	1/21/2022	38.00
00767018	192974	NETWORK CONSULTING SERVICES IN	1/21/2022	5,000.00
00767019	16428	NICOLETTI-FLATER ASSOCIATES	1/21/2022	120.00
00767020	13774	NORTH PECOS WATER & SANITATION	1/21/2022	41.46
00767021	13422	NORTHGLENN AMBULANCE	1/21/2022	400.00
00767022	669732	PATTERSON VETERINARY SUPPLY IN	1/21/2022	797.97
00767023	100332	PERKINELMER GENETICS	1/21/2022	50.00
00767024	720230	PHILLIPS PET FOOD & SUPPLIES	1/21/2022	223.06

3

# County of Adams

Warrant	Supplier No	Supplier Name	Warrant Date	Amount
00767025	39496	PIPER COMMUNICATION SERVICES I	1/21/2022	9,398.00
00767026	1202027	PLANET TECHNOLOGY	1/21/2022	4,528.13
00767027	1267153	RAMIREZ ESTRADA PEDRO DAVID	1/21/2022	19.00
00767031	1267154	ROSAS LEONARDO	1/21/2022	19.00
00767034	13538	SHRED-IT	1/21/2022	184.20
00767035	1184412	SNI COMPANIES	1/21/2022	6,631.60
00767037	51001	SOUTHLAND MEDICAL LLC	1/21/2022	2,430.16
00767039	1186984	STIVERS STAFFING SERVICES LLC	1/21/2022	4,754.78
00767040	289665	STRYKER SALES CORPORATION	1/21/2022	3,688.28
00767041	102754	SUMMIT PATHOLOGY	1/21/2022	1,852.55
00767042	47341	T MOBILE	1/21/2022	16.03
00767043	1267147	TIMM LISA	1/21/2022	19.00
00767045	1267149	TOTTEN HAL	1/21/2022	19.00
00767046	38221	TRANE US INC	1/21/2022	4,795.00
00767047	1094	TRI COUNTY HEALTH DEPT	1/21/2022	318,457.50
00767048	1240463	TRILOGY MEDWASTE WEST LLC	1/21/2022	2,136.26
00767049	51179	UNITED PARCEL SERVICE INC	1/21/2022	393.47
00767057	46792	UNITEDHEALTHCARE INSURANCE COM	1/21/2022	19,250.00
00767059	1210121	WATCHGUARD VIDEO	1/21/2022	14,688.15
00767060	1185868	WELCH MICHAEL	1/21/2022	3,362.50
00767061	1267152	WOLDU EFREM	1/21/2022	19.00
00767062	13822	XCEL ENERGY	1/21/2022	47.73
00767063	13822	XCEL ENERGY	1/21/2022	342.89
00767064	13822	XCEL ENERGY	1/21/2022	30.46
00767065	13822	XCEL ENERGY	1/21/2022	1,627.82
00767066	13822	XCEL ENERGY	1/21/2022	8,829.78
00767067	13822	XCEL ENERGY	1/21/2022	4,454.65
00767068	13822	XCEL ENERGY	1/21/2022	8,411.41
00767069	13822	XCEL ENERGY	1/21/2022	7,639.93
00767070	13884	ADAMS COUNTY SHERIFF	1/21/2022	2,399.61
00767071	669302	BLUE 360 MEDIA LLC	1/21/2022	1,114.08
00767072	5050	COLO DIST ATTORNEY COUNCIL	1/21/2022	2,925.00
00767073	5050	COLO DIST ATTORNEY COUNCIL	1/21/2022	810.00
00767074	33634	RAMPART SEARCH AND RESCUE	1/21/2022	5,000.00

**Golf Course Enterprise Fund** 

#### **Net Warrants by Fund Detail**

1/21/2022 15:37:28

Page -

19,761.17

**Fund Total** 

Warrant	Supplier No	Supplier Name	Warrant Date	Amount
00008513	6177	PROFESSIONAL RECREATION MGMT I	1/21/2022	5,671.73
00766934	12012	ALSCO AMERICAN INDUSTRIAL	1/21/2022	117.75
00766943	22068	BT CONSTRUCTION	1/21/2022	717.50
00766944	9822	BUCKEYE WELDING SUPPLY CO INC	1/21/2022	30.60
00766946	13206	C P S DISTRIBUTORS INC	1/21/2022	117.82
00766974	13359	DEN COL SUPPLY	1/21/2022	229.66
00766993	649113	HOSEPOWER USA AND/OR COMPLETE	1/21/2022	163.38
00767001	4958	KIMBALL MIDWEST	1/21/2022	239.33
00767004	11496	L L JOHNSON DIST	1/21/2022	1,701.00
00767029	430098	REPUBLIC SERVICES #535	1/21/2022	948.46
00767044	47140	TORO NSN	1/21/2022	233.00
00767050	1007	UNITED POWER (UNION REA)	1/21/2022	303.22
00767051	1007	UNITED POWER (UNION REA)	1/21/2022	2,100.94
00767052	1007	UNITED POWER (UNION REA)	1/21/2022	3,075.60
00767053	1007	UNITED POWER (UNION REA)	1/21/2022	3,336.95
00767054	1007	UNITED POWER (UNION REA)	1/21/2022	459.71
00767055	1007	UNITED POWER (UNION REA)	1/21/2022	96.55
00767056	1007	UNITED POWER (UNION REA)	1/21/2022	217.97

5

Page -

6	Equipment Service Fund					
	Warrant	Supplier No	Supplier Name	Warrant Date	Amount	
	00766937	979430	ASBURY CO CDJR LLC	1/21/2022	33,791.00	
	00766999	27626	JOHN ELWAY CHEVROLET	1/21/2022	38,756.25	
	00767032	16237	SAM HILL OIL INC	1/21/2022	14,289.32	
				Fund Total	86,836.57	

County of Adams R5504002 1/21/2022 15:37:28

Page -

#### **Net Warrants by Fund Detail**

13	Road & Bridge Fund					
	Warrant	Supplier No	Supplier Name	Warrant Date	Amount	
	00766938	193400	AURIGO SOFTWARE TECHNOLOGIES I	1/21/2022	34,000.00	
	00766968	1136648	COLORADO PAVING INC	1/21/2022	3,623.93	
	00766975	237568	DESIGN WORKSHOP	1/21/2022	6,713.80	
	00766987	1156223	GEOCAL INC	1/21/2022	1,820.75	
				Fund Total	46,158.48	

1/21/2022 15:37:28 Page - 7

19 Insurance Fund

Warrant	Supplier No	Supplier Name	Warrant Date	Amount
00008517	63300	TALX CORPORATION	1/21/2022	1,861.25
00008519	523053	TRISTAR RISK MANAGEMENT	1/21/2022	840.00
00766947	726898	CA SHORT COMPANY	1/21/2022	9,962.25
00766948	419839	CAREHERE LLC	1/21/2022	79,589.23
00766953	486334	CIANCIO CIANCIO BROWN PC	1/21/2022	4,155.00
00766960	17565	COLO FRAME & SUSPENSION	1/21/2022	10,839.82
00766961	2157	COLO OCCUPATIONAL MEDICINE PHY	1/21/2022	70.00
00766962	2157	COLO OCCUPATIONAL MEDICINE PHY	1/21/2022	125.00
00766963	2157	COLO OCCUPATIONAL MEDICINE PHY	1/21/2022	30.00
00766964	2157	COLO OCCUPATIONAL MEDICINE PHY	1/21/2022	130.00
00766965	2157	COLO OCCUPATIONAL MEDICINE PHY	1/21/2022	70.00
00766981	219503	ELKUS & SISSON PC AND	1/21/2022	333.00
00766991	883606	HENDERSON CONSULTING AND EAP S	1/21/2022	136.00
00766998	13771	JOE'S TOWING & RECOVERY	1/21/2022	166.00
00767028	1258122	REACTION ENGINES INC	1/21/2022	3,922.00
00767033	1031727	SGR	1/21/2022	573.00
00767058	46792	UNITEDHEALTHCARE INSURANCE COM	1/21/2022	81,517.36

**Fund Total** 194,319.91

Page -

25	Waste Management Fund					
	Warrant	Supplier No	Supplier Name	Warrant Date	Amount	
	00008507	535096	B & B ENVIRONMENTAL SAFETY INC	1/21/2022	5,851.61	
				Fund Total	5,851.61	

Page -

27	Open Space	Projects Fund			
	Warrant	Supplier No	Supplier Name	Warrant Date	Amount
	00766952	514396	CENTRAL COLO WATER CONSERVANCY	1/21/2022	1,680.00
	00767038	799142	STATE OF COLO DIVISION OF CONS	1/21/2022	1,000.00
				Fund Total	2,680.00

10

Page -

Warrant	Supplier No	Supplier Name	Warrant Date	Amount
00008504	1142791	WGM LAND DESIGN LTD	1/21/2022	65,052.79
00008518	29064	TIERRA ROJO CORPORATION	1/21/2022	6,400.00
00767003	40395	KUMAR & ASSOCIATES INC	1/21/2022	662.00

11

Page -

43	Colorado Air	Colorado Air & Space Port					
	Warrant	Supplier No	Supplier Name	Warrant Date	Amount		
	00008505	977209	ADT COMMERCIAL LLC	1/21/2022	1,123.20		
	00008512	80249	OFFEN PETROLEUM INC	1/21/2022	1,675.96		
	00766972	556579	DBT TRANSPORTATION SERVICES LL	1/21/2022	1,204.13		
	00767008	112383	LOTTMAN OIL COMPANY	1/21/2022	463.60		
	00767030	44131	ROGGEN FARMERS ELEVATOR ASSN	1/21/2022	4,400.78		
	00767036	49310	SOUTH PARK EMBROIDERY	1/21/2022	413.72		
				Fund Total	9,281.39		

1/21/2022 15:37:28

Page - 12

Grand Total <u>2,078,163.16</u>

Page -

2051	ANS - Admin & Customer Care	Fund	Voucher	Batch No	GL Date	Amount
	Animal Control/Shelter					
	BANKS RACHEL	00001	1011018	409306	1/18/2022	115.00
	BENBROOK TRACI	00001	1011017	409306	1/18/2022	115.00
	LOVI LESLIE	00001	1011019	409306	1/18/2022	50.00
					Account Total	280.00
				Ι	Department Total	280.00

Page -

1040	Assessor Administration	<u>Fund</u>	Voucher	Batch No	GL Date	Amount
	Printing External					
	EGAN PRINTING CO	00001	1011101	409395	1/19/2022	94.00
					Account Total	94.00
				De	partment Total	94.00

3

Page -

1024	Budget Office	<u>Fund</u>	Voucher	Batch No	GL Date	Amount
	Membership Dues					
	GOVERNMENT FINANCE OFFICERS AS	00001	1011132	409420	1/19/2022	412.50
					Account Total	412.50
				De	epartment Total	412.50

Page -

1074	CA- Risk Management	<b>Fund</b>	Voucher	Batch No	GL Date	Amount
	Consultant Services					
	HENDERSON CONSULTING AND EAP S	00019	1011035	409313	1/18/2022	136.00
					Account Total	136.00
	Safety-Drug & Al Test/Med Cert					
	COLO OCCUPATIONAL MEDICINE PHY	00019	1011028	409313	1/18/2022	70.00
	COLO OCCUPATIONAL MEDICINE PHY	00019	1011029	409313	1/18/2022	125.00
	COLO OCCUPATIONAL MEDICINE PHY	00019	1011030	409313	1/18/2022	30.00
	COLO OCCUPATIONAL MEDICINE PHY	00019	1011031	409313	1/18/2022	130.00
	COLO OCCUPATIONAL MEDICINE PHY	00019	1011032	409313	1/18/2022	70.00
					Account Total	425.00
				Г	Department Total	561.00

5

Page -

4308	CASPATCT	<b>Fund</b>	Voucher	Batch No	GL Date	Amount
	Security Service					
	ADT COMMERCIAL LLC	00043	1011128	409421	1/19/2022	374.40
	ADT COMMERCIAL LLC	00043	1011129	409421	1/19/2022	374.40
					Account Total	748.80
				D	epartment Total	748.80

Page -

4303	CASP FBO	<u>Fund</u>	Voucher	Batch No	GL Date	<b>Amount</b>
	Oil					
	LOTTMAN OIL COMPANY	00043	1011100	409404	1/19/2022	271.80
	LOTTMAN OIL COMPANY	00043	1011100	409404	1/19/2022	97.90
	LOTTMAN OIL COMPANY	00043	1011100	409404	1/19/2022	93.90
					Account Total	463.60
	Uniforms & Cleaning					
	SOUTH PARK EMBROIDERY	00043	1011136	409423	1/19/2022	128.37
					Account Total	128.37
				De	epartment Total	591.97

4304	CASP Operations/Maintenance	<u>Fund</u>	Voucher	Batch No	GL Date	<b>Amount</b>
	Gas & Electricity					
	ROGGEN FARMERS ELEVATOR ASSN	00043	1011134	409423	1/19/2022	3,622.73
	ROGGEN FARMERS ELEVATOR ASSN	00043	1011135	409423	1/19/2022	778.05
					Account Total	4,400.78
	Gasoline					
	OFFEN PETROLEUM INC	00043	1011130	409421	1/19/2022	1,675.96
					Account Total	1,675.96
	Security Service					
	ADT COMMERCIAL LLC	00043	1011127	409421	1/19/2022	374.40
					Account Total	374.40
	Uniforms & Cleaning					
	SOUTH PARK EMBROIDERY	00043	1011136	409423	1/19/2022	285.35
					Account Total	285.35
				Γ	Department Total	6,736.49

Page -

941018	CDBG 2018/2019	<u>Fund</u>	Voucher	Batch No	GL Date	Amount
	Grants to Other Institutions					
	TIERRA ROJO CORPORATION	00030	1010871	409088	1/13/2022	6,400.00
					Account Total	6,400.00
				De	partment Total	6,400.00

Page -

1023	CLK Motor Vehicle	<u>Fund</u>	Voucher	Batch No	GL Date	<b>Amount</b>
	Destruction of Records					
	SHRED-IT	00001	1011076	409383	1/19/2022	184.20
					Account Total	184.20
				De	epartment Total	184.20

Page -

43	Colorado Air & Space Port	Fund	Voucher	Batch No	GL Date	Amount
	Received not Vouchered Clrg					
	DBT TRANSPORTATION SERVICES LL	00043	1011246	409506	1/20/2022	416.67
	DBT TRANSPORTATION SERVICES LL	00043	1011247	409506	1/20/2022	787.46
					Account Total	1,204.13
				De	epartment Total	1,204.13

11

Page -

30	Community Dev Block Grant Fund	<u>Fund</u>	Voucher	Batch No	GL Date	Amount
	Received not Vouchered Clrg					
	KUMAR & ASSOCIATES INC	00030	1011288	409506	1/20/2022	662.00
	WGM LAND DESIGN LTD	00030	1011321	409625	1/21/2022	68,476.62
					Account Total	69,138.62
	Retainages Payable					
	WGM LAND DESIGN LTD	00030	1011321	409625	1/21/2022	3,423.83-
					Account Total	3,423.83-
				De	epartment Total	65,714.79

12

Page -

1041	County Assessor	<u>Fund</u>	Voucher	Batch No	GL Date	<b>Amount</b>
	Maintenance Contracts					
	CCI DIVISION OF HARRIS SYSTEMS	00001	1011098	409395	1/19/2022	174,332.74
	CCI DIVISION OF HARRIS SYSTEMS	00001	1011099	409395	1/19/2022	64,158.13
					Account Total	238,490.87
	Printing External					
	EGAN PRINTING CO	00001	1011102	409395	1/19/2022	65.00
					Account Total	65.00
				De	epartment Total	238,555.87

13

Page -

1013	County Attorney	<u>Fund</u>	Voucher	Batch No	GL Date	Amount
	Consultant Services					
	BURNS FIGA & WILL P C	00001	1011068	409316	1/18/2022	513.50
	HILL & ROBBINS	00001	1011067	409316	1/18/2022	1,540.00
					Account Total	2,053.50
	Operating Supplies					
	COLORADO COMMUNITY MEDIA	00001	1011073	409318	1/18/2022	411.72
	COLORADO COMMUNITY MEDIA	00001	1011074	409318	1/18/2022	411.72
					Account Total	823.44
	Other Professional Serv					
	DC APPRAISERS	00001	1011069	409316	1/18/2022	300.00
					Account Total	300.00
				D	epartment Total	3,176.94

2031	County Coroner	<u>Fund</u>	Voucher	Batch No	GL Date	Amount
	Maintenance Contracts					
	CROWN LIFT TRUCKS	00001	1011046	409312	1/18/2022	86.00
	STRYKER SALES CORPORATION	00001	1011037	409312	1/18/2022	3,688.28
					Account Total	3,774.28
	Medical Services					
	PUFFENBERGER IAN JAMES	00001	1010985	409206	1/14/2022	5,125.00
					Account Total	5,125.00
	Membership Dues					
	COLO CORONERS ASSN	00001	1011042	409312	1/18/2022	2,145.00
					Account Total	2,145.00
	Operating Supplies					
	ELDORADO ARTESIAN SPRINGS INC	00001	1011025	409312	1/18/2022	23.00
	ELDORADO ARTESIAN SPRINGS INC	00001	1011026	409312	1/18/2022	41.95
	ELDORADO ARTESIAN SPRINGS INC	00001	1011027	409312	1/18/2022	11.00
	SOUTHLAND MEDICAL LLC	00001	1011065	409312	1/18/2022	855.00
	SOUTHLAND MEDICAL LLC	00001	1011066	409312	1/18/2022	1,575.16
					Account Total	2,506.11
	Other Professional Serv					
	FEDEX	00001	1011045	409312	1/18/2022	61.34
	LABORATORY CORPORATION OF AMER	00001	1011044	409312	1/18/2022	7,594.69
	LANDAUER INC	00001	1011022	409312	1/18/2022	2,936.40
	LANGUAGE LINE SERVICES	00001	1011059	409312	1/18/2022	150.06
	MECSTAT LABORATORIES	00001	1011023	409312	1/18/2022	195.00
	MECSTAT LABORATORIES	00001	1011024	409312	1/18/2022	195.00
	NICOLETTI-FLATER ASSOCIATES	00001	1011061	409312	1/18/2022	120.00
	PERKINELMER GENETICS	00001	1011062	409312	1/18/2022	50.00
	SUMMIT PATHOLOGY	00001	1011060	409312	1/18/2022	1,852.55
	TRILOGY MEDWASTE WEST LLC	00001	1011064	409312	1/18/2022	2,136.26
	UNITED PARCEL SERVICE INC	00001	1011038	409312	1/18/2022	41.27
	UNITED PARCEL SERVICE INC	00001	1011039	409312	1/18/2022	184.38
	UNITED PARCEL SERVICE INC	00001	1011040	409312	1/18/2022	121.70
	UNITED PARCEL SERVICE INC	00001	1011041	409312	1/18/2022	46.12
					Account Total	15,684.77
				Ε	epartment Total	29,235.16

15

Page -

6	<b>Equipment Service Fund</b>	<u>Fund</u>	Voucher	Batch No	GL Date	Amount
	Received not Vouchered Clrg					
	ASBURY CO CDJR LLC	00006	1011285	409506	1/20/2022	33,791.00
	JOHN ELWAY CHEVROLET	00006	1011284	409506	1/20/2022	38,756.25
	SAM HILL OIL INC	00006	1011186	409434	1/19/2022	14,289.32
					Account Total	86,836.57
				De	epartment Total	86,836.57

16

Page -

1014	Finance	<u>Fund</u>	Voucher	Batch No	GL Date	Amount
	Membership Dues					
	GOVERNMENT FINANCE OFFICERS AS	00001	1011132	409420	1/19/2022	594.50
					Account Total	594.50
				De	epartment Total	594.50

17

Page -

1018	Finance General Accounting	<u>Fund</u>	Voucher	Batch No	GL Date	<b>Amount</b>
	Membership Dues					
	GOVERNMENT FINANCE OFFICERS AS	00001	1011132	409420	1/19/2022	2,178.00
					Account Total	2,178.00
				De	partment Total	2,178.00

Page -

1076	FO - Adams County Svc Center	<u>Fund</u>	Voucher	Batch No	GL Date	<b>Amount</b>
	Buildings					
	PIPER COMMUNICATION SERVICES I	00001	1011139	409425	1/19/2022	9,398.00
					Account Total	9,398.00
				De	epartment Total	9,398.00

Page -

1091	FO - Administration	Fund	Voucher	Batch No	GL Date	Amount
	Gas & Electricity					
	BENNETT TOWN OF	00001	1010939	409178	1/14/2022	78.28
	CLEARWAY ENERGY GROUP LLC	00001	1010961	409178	1/14/2022	360.27
	CLEARWAY ENERGY GROUP LLC	00001	1010959	409178	1/14/2022	62.57
					Account Total	501.12
				De	partment Total	501.12

20

Page -

1077	FO - Government Center	<u>Fund</u>	Voucher	Batch No	GL Date	<b>Amount</b>
	Water/Sewer/Sanitation					
	BRIGHTON CITY OF (WATER)	00001	1010946	409178	1/14/2022	2,593.89
					Account Total	2,593.89
				De	epartment Total	2,593.89

21

Page -

1070	FO - Honnen/Plan&Devel/MV Ware	<u>Fund</u>	Voucher	Batch No	GL Date	Amount
	Gas & Electricity					
	CLEARWAY ENERGY GROUP LLC	00001	1010960	409178	1/14/2022	318.75
	XCEL ENERGY	00001	1010949	409178	1/14/2022	1,627.82
					Account Total	1,946.57
	Maintenance Contracts					
	ENVIRO-VAC INC	00001	1011141	409425	1/19/2022	4,905.00
					Account Total	4,905.00
				De	epartment Total	6,851.57

22

Page -

1079	FO - Human Services Center	<u>Fund</u>	Voucher	Batch No	GL Date	<b>Amount</b>
	Gas & Electricity					
	XCEL ENERGY	00001	1010954	409178	1/14/2022	4,454.65
	XCEL ENERGY	00001	1010962	409178	1/14/2022	8,411.41
	XCEL ENERGY	00001	1010963	409178	1/14/2022	7,639.93
					Account Total	20,505.99
	Repair & Maint Supplies					
	T MOBILE	00001	1011138	409425	1/19/2022	16.03
					Account Total	16.03
				De	epartment Total	20,522.02

23

Page -

1062	FO - Other Facilities	<u>Fund</u>	Voucher	Batch No	GL Date	<b>Amount</b>
	Building Rental					
	ROSTIE SANDRA	00001	1010997	409291	1/18/2022	2,600.00
					Account Total	2,600.00
				Ι	Department Total	2,600.00

24

Page -

1123	FO - Riverdale Animal Shelter	Fund_	<b>Voucher</b>	Batch No	GL Date	Amount
	Building Repair & Maint					
	ADT COMMERCIAL LLC	00001	1011140	409425	1/19/2022	502.50
					Account Total	502.50
	Department Total				epartment Total	502.50

25

Page -

1075	FO - Strasburg/Whittier	<u>Fund</u>	Voucher	Batch No	GL Date	<b>Amount</b>
	Gas & Electricity					
	MORGAN COUNTY REA	00001	1010943	409178	1/14/2022	235.32
					Account Total	235.32
				De	epartment Total	235.32

26

Page -

1072	FO - West Services Center	<u>Fund</u>	Voucher	Batch No	GL Date	Amount
	Building Repair & Maint MEI TOTAL ELEVATOR SOLUTIONS	00001	1011142	409425	1/19/2022 Account Total	1,271.02 1,271.02
	Gas & Electricity XCEL ENERGY	00001	1010952	409178	1/14/2022	8,829.78
				D	Account Total epartment Total	8,829.78 10,100.80

Page -

Received not Vouchered Clig	General Fund	Fund	Voucher	Batch No	GL Date	Amount
ADT COMMERCIAL LC  ALLIED UNIVERSAL SECURITY SERV  00001  1011349  409641  121/2022  4,729.20  ALLIED UNIVERSAL SECURITY SERV  00001  1011350  409641  121/2022  4,442.32  ALLIED UNIVERSAL SECURITY SERV  00001  1011351  409641  121/2022  4,440.66  ALLIED UNIVERSAL SECURITY SERV  00001  1011352  409641  121/2022  4,440.66  ALLIED UNIVERSAL SECURITY SERV  00001  1011353  409641  121/2022  4,440.67  ALLIED UNIVERSAL SECURITY SERV  00001  1011354  409641  121/2022  4,460.78  ALLIED UNIVERSAL SECURITY SERV  00001  1011355  409641  121/2022  4,460.78  ALLIED UNIVERSAL SECURITY SERV  00001  1011355  409641  121/2022  4,460.78  ALLIED UNIVERSAL SECURITY SERV  00001  1011355  409641  121/2022  4,460.78  ALLIED UNIVERSAL SECURITY SERV  00001  1011355  409641  121/2022  4,460.78  ALLIED UNIVERSAL SECURITY SERV  00001  1011355  409641  121/2022  4,460.78  ALLIED UNIVERSAL SECURITY SERV  00001  1011355  409641  121/2022  4,460.78  ALLIED UNIVERSAL SECURITY SERV  00001  1011355  409641  121/2022  4,460.78  ALLIED UNIVERSAL SECURITY SERV  00001  1011355  409641  121/2022  4,460.78  ALLIED UNIVERSAL SECURITY SERV  00001  1011355  409641  121/2022  4,460.78  ALLIED UNIVERSAL SECURITY SERV  00001  1011355  409641  121/2022  4,490.20  4,490.20  4,490.20  4,490.20  4	Received not Vouchered Clrg					
ALLIED UNIVERSAL SECURITY SERV 00001 1011342 409641 1/21/2022 6,178.93 ALLIED UNIVERSAL SECURITY SERV 00001 1011344 409641 1/21/2022 5,320.35 ALLIED UNIVERSAL SECURITY SERV 00001 1011345 409641 1/21/2022 5,320.35 ALLIED UNIVERSAL SECURITY SERV 00001 1011345 409641 1/21/2022 5,320.35 ALLIED UNIVERSAL SECURITY SERV 00001 1011346 409641 1/21/2022 4,785.50 ALLIED UNIVERSAL SECURITY SERV 00001 1011346 409641 1/21/2022 4,750.31 ALLIED UNIVERSAL SECURITY SERV 00001 1011348 409641 1/21/2022 4,750.31 ALLIED UNIVERSAL SECURITY SERV 00001 1011348 409641 1/21/2022 4,729.20 ALLIED UNIVERSAL SECURITY SERV 00001 1011349 409641 1/21/2022 4,729.20 ALLIED UNIVERSAL SECURITY SERV 00001 1011350 409641 1/21/2022 4,729.20 ALLIED UNIVERSAL SECURITY SERV 00001 1011351 409641 1/21/2022 4,412.32 ALLIED UNIVERSAL SECURITY SERV 00001 1011351 409641 1/21/2022 4,440.66 ALLIED UNIVERSAL SECURITY SERV 00001 1011352 409641 1/21/2022 4,440.66 ALLIED UNIVERSAL SECURITY SERV 00001 1011352 409641 1/21/2022 4,460.66 ALLIED UNIVERSAL SECURITY SERV 00001 1011353 409641 1/21/2022 4,469.261 ALLIED UNIVERSAL SECURITY SERV 00001 1011355 409641 1/21/2022 4,692.61 ALLIED UNIVERSAL SECURITY SERV 00001 1011355 409641 1/21/2022 4,692.61 ALLIED UNIVERSAL SECURITY SERV 00001 1011355 409641 1/21/2022 4,692.61 ALLIED UNIVERSAL SECURITY SERV 00001 1011355 409641 1/21/2022 4,692.61 ALLIED UNIVERSAL SECURITY SERV 00001 1011356 409641 1/21/2022 4,692.61 ALLIED UNIVERSAL SECURITY SERV 00001 1011355 409641 1/21/2022 4,692.61 ALLIED UNIVERSAL SECURITY SERV 00001 1011355 409641 1/21/2022 4,692.61 ALLIED UNIVERSAL SECURITY SERV 00001 1011356 409641 1/21/2022 4,692.61 ALLIED UNIVERSAL SECURITY SERV 00001 1011355 409641 1/21/2022 4,692.61 ALLIED UNIVERSAL SECURITY SERV 00001 1011356 409641 1/21/2022 4,692.61 ALLIED UNIVERSAL SECURITY SERV 00001 1011356 409641 1/21/2022 4,692.61 ALLIED UNIVERSAL SECURITY SERV 00001 1011356 409641 1/21/2022 4,692.61 ALLIED UNIVERSAL SECURITY SERV 00001 1011356 409641 1/21/2022 3,055.48 COLORADO DOVERTI DE COLORADO DOVERTI DE COLORADO DOVERTI	ADT COMMERCIAL LLC	00001	1011269	409506	1/20/2022	350.00
ALLIED UNIVERSAL SECURITY SERV 00001 1011343 409641 1/21/2022 5.320.35 ALLIED UNIVERSAL SECURITY SERV 00001 1011345 409641 1/21/2022 5.320.35 ALLIED UNIVERSAL SECURITY SERV 00001 1011345 409641 1/21/2022 4.785.50 ALLIED UNIVERSAL SECURITY SERV 00001 1011346 409641 1/21/2022 4.785.50 ALLIED UNIVERSAL SECURITY SERV 00001 1011346 409641 1/21/2022 4.785.51 ALLIED UNIVERSAL SECURITY SERV 00001 1011348 409641 1/21/2022 4.789.31 ALLIED UNIVERSAL SECURITY SERV 00001 1011349 409641 1/21/2022 4.729.20 ALLIED UNIVERSAL SECURITY SERV 00001 1011349 409641 1/21/2022 4.729.20 ALLIED UNIVERSAL SECURITY SERV 00001 1011350 409641 1/21/2022 4.729.20 ALLIED UNIVERSAL SECURITY SERV 00001 1011350 409641 1/21/2022 4.412.32 ALLIED UNIVERSAL SECURITY SERV 00001 1011352 409641 1/21/2022 4.410.64 ALLIED UNIVERSAL SECURITY SERV 00001 1011352 409641 1/21/2022 4.440.66 ALLIED UNIVERSAL SECURITY SERV 00001 1011353 409641 1/21/2022 4.460.68 ALLIED UNIVERSAL SECURITY SERV 00001 1011353 409641 1/21/2022 4.662.61 ALLIED UNIVERSAL SECURITY SERV 00001 1011355 409641 1/21/2022 4.692.61 ALLIED UNIVERSAL SECURITY SERV 00001 1011355 409641 1/21/2022 4.692.61 ALLIED UNIVERSAL SECURITY SERV 00001 1011355 409641 1/21/2022 4.692.61 ALLIED UNIVERSAL SECURITY SERV 00001 1011355 409641 1/21/2022 4.692.61 ALLIED UNIVERSAL SECURITY SERV 00001 1011355 409641 1/21/2022 4.692.55 ALLIED UNIVERSAL SECURITY SERV 00001 1011355 409641 1/21/2022 4.692.55 COLO DISTATTORNEY COUNCIL 00001 1011250 409506 1/20/2022 3.665.48 COLO DISTATTORNEY COUNCIL 00001 1011249 409506 1/20/2022 3.665.48 COLO DISTATTORNEY COUNCIL 00001 1011250 409506 1/20/2022 3.665.48 COLO DISTATTORNEY COUNCIL 00001 1011250 409506 1/20/2022 3.665.48 COLO DISTATTORNEY COUNCIL 00001 1011250 409506 1/20/2022 3.665.48 COLO DISTATTORNEY COUNCIL 00001 1011183 409444 1/19/2022 3.332.62 COMMUNITY LANGUAGE COOPERATIVE 00001 1011335 409641 1/21/2022 3.669.34 COLO DISTATTORNEY COUNCIL 00001 1011180 409444 1/19/2022 3.366.93 COMMUNITY LANGUAGE COOPERATIVE 00001 1011175 409444 1/19/2022 3.669.34 COLO DISTATTORNEY COUN	ADT COMMERCIAL LLC	00001	1011270	409506	1/20/2022	450.00
ALLIED UNIVERSAL SECURITY SERV 00001 1011344 409641 1/21/2022 5,320.35 ALLIED UNIVERSAL SECURITY SERV 00001 1011345 409641 1/21/2022 4,785.50 ALLIED UNIVERSAL SECURITY SERV 00001 1011347 409641 1/21/2022 4,750.31 ALLIED UNIVERSAL SECURITY SERV 00001 1011347 409641 1/21/2022 4,750.31 ALLIED UNIVERSAL SECURITY SERV 00001 1011348 409641 1/21/2022 4,750.31 ALLIED UNIVERSAL SECURITY SERV 00001 1011348 409641 1/21/2022 4,729.20 ALLIED UNIVERSAL SECURITY SERV 00001 1011359 409641 1/21/2022 4,729.20 ALLIED UNIVERSAL SECURITY SERV 00001 1011350 409641 1/21/2022 4,412.32 ALLIED UNIVERSAL SECURITY SERV 00001 1011351 409641 1/21/2022 6,418.20 ALLIED UNIVERSAL SECURITY SERV 00001 1011351 409641 1/21/2022 4,440.66 ALLIED UNIVERSAL SECURITY SERV 00001 1011352 409641 1/21/2022 4,4618.20 ALLIED UNIVERSAL SECURITY SERV 00001 1011353 409641 1/21/2022 4,461.78 ALLIED UNIVERSAL SECURITY SERV 00001 1011353 409641 1/21/2022 4,461.78 ALLIED UNIVERSAL SECURITY SERV 00001 1011354 409641 1/21/2022 4,462.61 ALLIED UNIVERSAL SECURITY SERV 00001 1011355 409641 1/21/2022 4,467.20 AMERICAN DATAPATH INC 00001 1011356 409641 1/21/2022 4,467.20 AMERICAN DATAPATH INC 00001 1011356 409641 1/21/2022 4,672.90 AMERICAN DATAPATH INC 00001 1011366 409566 1/20/2022 3,665.48 COLO DIST ATTORNEY COUNCIL 00001 1011286 409506 1/20/2022 3,665.48 COLO DIST ATTORNEY COUNCIL 00001 1011280 409506 1/20/2022 3,665.48 COLO DIST ATTORNEY COUNCIL 00001 1011250 409506 1/20/2022 3,668.64 COLO FRAME & SUSPENSION 00001 1011335 409506 1/20/2022 3,669.30 COMMUNITY LANGUAGE COOPERATIVE 00001 1011253 409506 1/20/2022 3,668.64 COLO FRAME & SUSPENSION 00001 1011335 409434 1/19/2022 3,332.62 COLORADO POVERTY LAW PROJECT 00001 1011253 409506 1/20/2022 3,669.30 COMMUNITY LANGUAGE COOPERATIVE 00001 1011335 409434 1/19/2022 3,332.62 COLORADO POVERTY LAW PROJECT 00001 1011335 409434 1/19/2022 3,369.30 COLORADO POVERTY LAW PROJECT 00001 1011335 409434 1/19/2022 3,369.30 COLORADO POVERTY LAW PROJECT 00001 1011173 409434 1/19/2022 3,300.00 ENVIRONMENTAL SYSTEM RESEARCH 00001 1011175 409	ALLIED UNIVERSAL SECURITY SERV	00001	1011342	409641	1/21/2022	4,961.44
ALLIED UNIVERSAL SECURITY SERV 00001 1011345 409641 1/21/2022 4,785.50 ALLIED UNIVERSAL SECURITY SERV 00001 1011346 409641 1/21/2022 4,785.50 ALLIED UNIVERSAL SECURITY SERV 00001 1011347 409641 1/21/2022 4,750.31 ALLIED UNIVERSAL SECURITY SERV 00001 1011348 409641 1/21/2022 4,729.20 ALLIED UNIVERSAL SECURITY SERV 00001 1011349 409641 1/21/2022 4,729.20 ALLIED UNIVERSAL SECURITY SERV 00001 1011350 409641 1/21/2022 4,729.20 ALLIED UNIVERSAL SECURITY SERV 00001 1011351 409641 1/21/2022 4,412.32 ALLIED UNIVERSAL SECURITY SERV 00001 1011351 409641 1/21/2022 4,440.66 ALLIED UNIVERSAL SECURITY SERV 00001 1011352 409641 1/21/2022 4,460.66 ALLIED UNIVERSAL SECURITY SERV 00001 1011353 409641 1/21/2022 4,460.66 ALLIED UNIVERSAL SECURITY SERV 00001 1011353 409641 1/21/2022 4,461.78 ALLIED UNIVERSAL SECURITY SERV 00001 1011355 409641 1/21/2022 4,469.261 ALLIED UNIVERSAL SECURITY SERV 00001 1011355 409641 1/21/2022 4,469.261 ALLIED UNIVERSAL SECURITY SERV 00001 1011355 409641 1/21/2022 4,479.55 ALLIED UNIVERSAL SECURITY SERV 00001 1011356 409641 1/21/2022 4,479.55 ALLIED UNIVERSAL SECURITY SERV 00001 1011356 409641 1/21/2022 4,479.55 ALLIED UNIVERSAL SECURITY SERV 00001 1011356 409641 1/21/2022 4,479.55 COLO DISTATTORNEY COUNCIL 00001 1011364 409506 1/20/2022 1,200.00 CLIFTONLARSONALEEN LLP 00001 1011286 409506 1/20/2022 3,365.48 COLO DISTATTORNEY COUNCIL 00001 1011286 409506 1/20/2022 3,365.48 COLO DISTATTORNEY COUNCIL 00001 1011250 409506 1/20/2022 3,366.93 COMMUNITY LANGUAGE COOPERATIVE 00001 1011253 409641 1/21/2022 3,360.00 COMMUNITY LANGUAGE COOPERATIVE 00001 1011337 409641 1/21/2022 3,360.93 COLORDO POVERTY LAW PROJECT 00001 1011374 409434 1/19/2022 3,360.93 COLORDO POV	ALLIED UNIVERSAL SECURITY SERV	00001	1011343	409641	1/21/2022	6,178.93
ALLIED UNIVERSAL SECURITY SERV 00001 1011346 409641 1/21/2022 4,785.50 ALLIED UNIVERSAL SECURITY SERV 00001 1011347 409641 1/21/2022 4,750.31 ALLIED UNIVERSAL SECURITY SERV 00001 1011348 409641 1/21/2022 4,729.20 ALLIED UNIVERSAL SECURITY SERV 00001 1011349 409641 1/21/2022 4,729.20 ALLIED UNIVERSAL SECURITY SERV 00001 1011350 409641 1/21/2022 4,729.20 ALLIED UNIVERSAL SECURITY SERV 00001 1011351 409641 1/21/2022 6,418.20 ALLIED UNIVERSAL SECURITY SERV 00001 1011352 409641 1/21/2022 4,440.66 ALLIED UNIVERSAL SECURITY SERV 00001 1011352 409641 1/21/2022 4,440.66 ALLIED UNIVERSAL SECURITY SERV 00001 1011353 409641 1/21/2022 4,460.78 ALLIED UNIVERSAL SECURITY SERV 00001 1011353 409641 1/21/2022 4,692.61 ALLIED UNIVERSAL SECURITY SERV 00001 1011355 409641 1/21/2022 4,692.61 ALLIED UNIVERSAL SECURITY SERV 00001 1011355 409641 1/21/2022 4,692.61 ALLIED UNIVERSAL SECURITY SERV 00001 1011356 409641 1/21/2022 4,672.90 AMERICAN DATAPATH INC 00001 1011356 409641 1/21/2022 4,672.90 AMERICAN DATAPATH INC 00001 1011366 409506 1/20/2022 1,020.00 CLIFTONLARSONALLEN LLP 00001 1011264 409506 1/20/2022 3,065.48 COLO DIST ATTORNEY COUNCIL 00001 1011264 409506 1/20/2022 6,4891.55 COLO DIST ATTORNEY COUNCIL 00001 1011250 409506 1/20/2022 6,4891.55 COLO DIST ATTORNEY COUNCIL 00001 1011250 409506 1/20/2022 3,369.30 COMMUNITY LANGUAGE COOPERATIVE 00001 1011253 409641 1/21/2022 3,369.30 COMMUNITY LANGUAGE COOPERATIVE 00001 1011253 409661 1/20/2022 3,699.30 COMMUNITY LANGUAGE COOPERATIVE 00001 1011337 409641 1/21/2022 3,100.00 FOUND MY KEYS 00001 1011337 409641 1/21/2022 3,100.00 FOUND MY KEYS 00001 1011374 409434 1/19/2022 4,170.00 GALLS LLC 00001 1011174 409434 1/19/2022 4,170.00 GALLS LLC 00001 1011175 409434 1/19/2022 1,171.20 GALLS LLC 00001 1011178 409434 1/19/2022 1,171.20 GALLS LLC 00001 1011175 409434 1/19/2022 1,171.20 GALLS LLC 00001 1011176 409434 1/19/2022 1,171.20 GALLS LLC 00001 1011178 409434 1/19/2022 1,171.20 GALLS LLC 00001 1011178 409434 1/19/2022 1,171.20 GALLS LLC 00001 1011178 409434 1/19/2022 1,171.60 GALLS LLC 00	ALLIED UNIVERSAL SECURITY SERV	00001	1011344	409641	1/21/2022	5,320.35
ALLIED UNIVERSAL SECURITY SERV 00001 1011347 409641 1/21/2022 4,759.31 ALLIED UNIVERSAL SECURITY SERV 00001 1011348 409641 1/21/2022 4,729.20 ALLIED UNIVERSAL SECURITY SERV 00001 1011359 409641 1/21/2022 4,729.20 ALLIED UNIVERSAL SECURITY SERV 00001 1011350 409641 1/21/2022 4,412.32 ALLIED UNIVERSAL SECURITY SERV 00001 1011351 409641 1/21/2022 4,412.32 ALLIED UNIVERSAL SECURITY SERV 00001 1011351 409641 1/21/2022 4,440.66 ALLIED UNIVERSAL SECURITY SERV 00001 1011352 409641 1/21/2022 4,460.66 ALLIED UNIVERSAL SECURITY SERV 00001 1011353 409641 1/21/2022 4,461.78 ALLIED UNIVERSAL SECURITY SERV 00001 1011354 409641 1/21/2022 4,692.61 ALLIED UNIVERSAL SECURITY SERV 00001 1011355 409641 1/21/2022 4,692.61 ALLIED UNIVERSAL SECURITY SERV 00001 1011355 409641 1/21/2022 4,692.61 ALLIED UNIVERSAL SECURITY SERV 00001 1011356 409641 1/21/2022 4,672.90 AMERICAN DATAPATH INC 00001 1011356 409641 1/21/2022 4,672.90 AMERICAN DATAPATH INC 00001 1011366 409506 1/20/2022 1,020.00 CLIFTONLARSONALLEN LLP 00001 1011286 409506 1/20/2022 3,365.48 COLO DIST ATTORNEY COUNCIL 00001 1011286 409506 1/20/2022 6,4891.55 COLO DIST ATTORNEY COUNCIL 00001 1011249 409506 1/20/2022 6,4891.55 COLO DIST ATTORNEY COUNCIL 00001 1011250 409506 1/20/2022 2,6,864.64 COLO FRAME & SUSPENSION 00001 1011250 409506 1/20/2022 3,3632.62 COMADO POVERTY LAW PROJECT 00001 1011253 409506 1/20/2022 3,3632.62 COMAUNITY LANGUAGE COOPERATIVE 00001 1011335 409506 1/20/2022 3,369.30 COMMUNITY LANGUAGE COOPERATIVE 00001 1011335 409506 1/20/2022 9,5,400.00 ENVIRONMENTAL SYSTEMS RESEARCH 00001 1011337 409641 1/21/2022 1,171.20 GALLS LLC 00001 1011174 409434 1/19/2022 1,171.20 GALLS LLC 00001 1011175 409434 1/19/2022 1,171.20 GALLS LLC 00001 1011175 409434 1/19/2022 1,171.20 GALLS LLC 00001 1011175 409434 1/19/2022 1,171.20 GALLS LLC 00001 1011176 409434 1/19/2022 1,171.20 GALLS LLC 00001 1011178 409434 1/19/2022 1,171.20 GALLS LLC 00001 1011178 409434 1/19/2022 1,171.20 GALLS LLC 00001 1011181 409434 1/19/2022 1,171.20 GALLS LLC 00001 1011181 409434 1/19/2022 1,171.20 GALL	ALLIED UNIVERSAL SECURITY SERV	00001	1011345	409641	1/21/2022	5,621.95
ALLIED UNIVERSAL SECURITY SERV 00001 1011348 409641 1/21/2022 4,729.20 ALLIED UNIVERSAL SECURITY SERV 00001 1011349 409641 1/21/2022 4,729.20 ALLIED UNIVERSAL SECURITY SERV 00001 1011350 409641 1/21/2022 4,412.32 ALLIED UNIVERSAL SECURITY SERV 00001 1011351 409641 1/21/2022 4,412.32 ALLIED UNIVERSAL SECURITY SERV 00001 1011352 409641 1/21/2022 4,440.66 ALLIED UNIVERSAL SECURITY SERV 00001 1011353 409641 1/21/2022 4,460.63 ALLIED UNIVERSAL SECURITY SERV 00001 1011353 409641 1/21/2022 4,661.82 ALLIED UNIVERSAL SECURITY SERV 00001 1011354 409641 1/21/2022 4,692.61 ALLIED UNIVERSAL SECURITY SERV 00001 1011355 409641 1/21/2022 4,692.61 ALLIED UNIVERSAL SECURITY SERV 00001 1011355 409641 1/21/2022 4,692.61 ALLIED UNIVERSAL SECURITY SERV 00001 1011356 409641 1/21/2022 4,672.90 AMERICAN DATAPATH INC 00001 1011366 409641 1/21/2022 4,672.90 AMERICAN DATAPATH INC 00001 1011366 409640 1/20/2022 1,020.00 CLIFTONLARSONALLER LLP 00001 1011266 409506 1/20/2022 3,065.48 COLO DIST ATTORNEY COUNCIL 00001 1011249 409506 1/20/2022 6,864.64 COLO FRAME & SUSPENSION 00001 1011249 409506 1/20/2022 2,6,864.64 COLO FRAME & SUSPENSION 00001 101183 409434 1/19/2022 3,3332.62 COLORADO POVERTY LAW PROJECT 00001 1011253 409506 1/20/2022 3,669.30 COMMUNITY LANGUAGE COOPERATIVE 00001 1011335 409641 1/21/2022 3,300.00 ENVIRONMENTAL SYSTEMS RESEARCH 00001 1011337 409641 1/21/2022 3,300.00 ENVIRONMENTAL SYSTEMS RESEARCH 00001 1011337 409641 1/21/2022 1,171.20 GALLS LLC 00001 1011173 409434 1/19/2022 1,171.20 GALLS LLC 00001 1011174 409434 1/19/2022 1,171.20 GALLS LLC 00001 1011175 409434 1/19/2022 1,171.20 GALLS LLC 00001 1011178 409434 1/19/2022 1,171.00 GALLS LLC 00001 1011180 409434 1/19/2022 1,171.00 GALLS LLC 00001 1011181 409434 1/19/2022 1,171.00 GALLS LLC 00001 1011181 409434 1/19/2022 1,170.00 GALLS LLC 00001 1011181 409434 1/19/2022 1,170.00 GALLS LLC 00001 1011181 409434 1/19/2022 1,171.00 GALLS LLC 00001 1011181 409434 1/19/2022 1,171.00 GALLS LLC 00001 1011181 409434 1/19/2022 1,171.00	ALLIED UNIVERSAL SECURITY SERV	00001	1011346	409641	1/21/2022	4,785.50
ALLIED UNIVERSAL SECURITY SERV 00001 1011349 409641 1/21/2022 4,729,20 ALLIED UNIVERSAL SECURITY SERV 00001 1011350 409641 1/21/2022 4,412,32 ALLIED UNIVERSAL SECURITY SERV 00001 1011351 409641 1/21/2022 6,418,20 ALLIED UNIVERSAL SECURITY SERV 00001 1011353 409641 1/21/2022 4,440,66 ALLIED UNIVERSAL SECURITY SERV 00001 1011353 409641 1/21/2022 4,461,78 ALLIED UNIVERSAL SECURITY SERV 00001 1011353 409641 1/21/2022 4,692,61 ALLIED UNIVERSAL SECURITY SERV 00001 1011355 409641 1/21/2022 4,692,61 ALLIED UNIVERSAL SECURITY SERV 00001 1011355 409641 1/21/2022 4,672,90 AMERICAN DATAPATH INC 00001 1011356 409641 1/21/2022 4,672,90 CLIETONLARSONALEEN LLP 00001 1011306 409506 1/20/2022 1,020,00 CLIETONLARSONALEEN LLP 00001 1011286 409506 1/20/2022 3,065,48 COLO DIST ATTORNEY COUNCIL 00001 1011286 409506 1/20/2022 64,891,55 COLO DIST ATTORNEY COUNCIL 00001 1011250 409506 1/20/2022 2,8,64,64 COLO FRAME & SUSPENSION 00001 1011250 409506 1/20/2022 2,8,64,64 COLO FRAME & SUSPENSION 00001 1011250 409506 1/20/2022 3,366,93,00 COMMUNITY LANGUAGE COOPERATIVE 00001 1011253 409506 1/20/2022 3,669,30 COMMUNITY LANGUAGE COOPERATIVE 00001 1011253 409506 1/20/2022 3,669,30 COMMUNITY LANGUAGE COOPERATIVE 00001 1011335 409641 1/21/2022 3,100,00 ENVIRONMENTAL SYSTEMS RESEARCH 00001 1011337 409641 1/21/2022 3,100,00 ENVIRONMENTAL SYSTEMS RESEARCH 00001 1011337 409641 1/21/2022 1,171,20 GALLS LLC 00001 1011173 409434 1/19/2022 43,70 GALLS LLC 00001 1011174 409434 1/19/2022 16,70 GALLS LLC 00001 1011178 409434 1/19/2022 16,70 GALLS LLC 00001 1011178 409434 1/19/2022 16,70 GALLS LLC 00001 1011178 409434 1/19/2022 16,70 GALLS LLC 00001 1011180 409434 1/19/2022 16,70 GALLS LLC 00001 1011181 409434 1/19/2022 16,70 GALLS LLC 00001 1011181 409434 1/19/2022 110,00 GALLS LLC 00001 1011181 409434 1/19/2022 16,70 GALLS LLC 00001 1011181 409434 1/19/2022 110,00 GALLS LLC 00001 1011181 409434 1/19/2022 110,00 GALLS LLC 00001 1011180 409434 1/19/2022 110,00	ALLIED UNIVERSAL SECURITY SERV	00001	1011347	409641	1/21/2022	4,750.31
ALLIED UNIVERSAL SECURITY SERV 00001 1011350 409641 1/21/2022 4,412.32 ALLIED UNIVERSAL SECURITY SERV 00001 1011351 409641 1/21/2022 6,418.20 ALLIED UNIVERSAL SECURITY SERV 00001 1011352 409641 1/21/2022 4,440.66 ALLIED UNIVERSAL SECURITY SERV 00001 1011353 409641 1/21/2022 4,4672.61 ALLIED UNIVERSAL SECURITY SERV 00001 1011353 409641 1/21/2022 4,692.61 ALLIED UNIVERSAL SECURITY SERV 00001 1011355 409641 1/21/2022 4,692.61 ALLIED UNIVERSAL SECURITY SERV 00001 1011355 409641 1/21/2022 4,692.61 ALLIED UNIVERSAL SECURITY SERV 00001 1011355 409641 1/21/2022 4,672.90 AMERICAN DATAPATH INC 00001 1011356 409641 1/21/2022 4,672.90 AMERICAN DATAPATH INC 00001 1011301 409506 1/20/2022 1,020.00 CLIFTONLARSONALLEN LLP 00001 1011286 409506 1/20/2022 3,065.48 COLO DIST ATTORNEY COUNCIL 00001 1011249 409506 1/20/2022 64,891.55 COLO DIST ATTORNEY COUNCIL 00001 1011250 409506 1/20/2022 64,891.55 COLO DIST ATTORNEY COUNCIL 00001 1011250 409506 1/20/2022 3,369.30 COMMUNITY LANGUAGE COOPERATIVE 00001 1011253 409506 1/20/2022 3,669.30 COMMUNITY LANGUAGE COOPERATIVE 00001 1011335 409641 1/21/2022 3,369.30 COMMUNITY LANGUAGE COOPERATIVE 00001 1011335 409641 1/21/2022 3,669.30 COMMUNITY LANGUAGE COOPERATIVE 00001 1011335 409641 1/21/2022 3,669.30 COMMUNITY LANGUAGE COOPERATIVE 00001 1011335 409641 1/21/2022 3,669.30 COMMUNITY LANGUAGE COOPERATIVE 00001 1011337 409641 1/21/2022 3,669.30 COMMUNITY LANGUAGE COOPERATIVE 00001 1011337 409641 1/21/2022 3,669.30 COMMUNITY LANGUAGE COOPERATIVE 00001 1011337 409641 1/21/2022 3,669.30 COMMUNITY LANGUAGE COOPERATIVE 00001 101137 409434 1/19/2022 3,669.30 COMMUNITY LANGUAGE COOPERATIVE 00001 101137 409434 1/19/2022 3,669.40 COOPERATIVE 00001 1011173 409434 1/19/2022 3,669.30 COMMUNITY LANGUAGE COOPERATIVE 00001 1011173 409434 1/19/2022 3,669.30 COMMUNITY LANGUAGE COOPERATIVE 00001 1011174 409434 1/19/2022 3,669.30 COMMUNITY LANGUAGE COOPERATIVE 00001 1011175 409434 1/19/2022 3,669.30 COMMUNITY LANGUAGE COOPERATIVE 00001 1011175 409434 1/19/2022 3,669.30 COMMUNITY LANGUAGE COOPERATIVE 00001 101117	ALLIED UNIVERSAL SECURITY SERV	00001	1011348	409641	1/21/2022	4,729.20
ALLIED UNIVERSAL SECURITY SERV 00001 1011351 409641 1/21/2022 4,440.66 ALLIED UNIVERSAL SECURITY SERV 00001 1011352 409641 1/21/2022 4,460.66 ALLIED UNIVERSAL SECURITY SERV 00001 1011353 409641 1/21/2022 4,661.78 ALLIED UNIVERSAL SECURITY SERV 00001 1011353 409641 1/21/2022 4,661.78 ALLIED UNIVERSAL SECURITY SERV 00001 1011355 409641 1/21/2022 4,672.90 ALLIED UNIVERSAL SECURITY SERV 00001 1011355 409641 1/21/2022 4,672.90 AMERICAN DATAPATH INC 00001 1011301 409506 1/20/2022 1,020.00 CLIFTONLARSONALLEN LLP 00001 1011286 409506 1/20/2022 3,065.48 COLO DIST ATTORNEY COUNCIL 00001 101129 409506 1/20/2022 64,891.55 COLO DIST ATTORNEY COUNCIL 00001 101129 409506 1/20/2022 26.864.64 COLO FRAME & SUSPENSION 00001 1011283 409434 1/19/2022 3,362.62 COLORADO POVERTY LAW PROJECT 00001 1011253 409506 1/20/2022 3,669.30 COMMUNITY LANGUAGE COOPERATIVE 00001 1011335 409641 1/21/2022 3,669.30 COMMUNITY LANGUAGE COOPERATIVE 00001 1011335 409641 1/21/2022 95,400.00 ENVIRONMENTAL SYSTEMS RESEARCH 00001 1011337 409641 1/21/2022 95,400.00 FOUND MY KEYS 00001 1011173 409434 1/19/2022 95,400.00 FOUND MY KEYS 00001 1011173 409434 1/19/2022 1,171.20 GALLS LLC 00001 1011173 409434 1/19/2022 200.40 GALLS LLC 00001 1011178 409434 1/19/2022 10.670 GALLS LLC 00001 1011180 409434 1/19/2022 11.670 GALLS LLC 00001 1011180 409434 1/19/2022 11.670	ALLIED UNIVERSAL SECURITY SERV	00001	1011349	409641	1/21/2022	4,729.20
ALLIED UNIVERSAL SECURITY SERV 00001 1011352 409641 1/21/2022 4,440.66 ALLIED UNIVERSAL SECURITY SERV 00001 1011353 409641 1/21/2022 4,461.78 ALLIED UNIVERSAL SECURITY SERV 00001 1011354 409641 1/21/2022 4,692.61 ALLIED UNIVERSAL SECURITY SERV 00001 1011355 409641 1/21/2022 4,692.61 ALLIED UNIVERSAL SECURITY SERV 00001 1011355 409641 1/21/2022 4,672.90 AMERICAN DATAPATH INC 00001 1011301 409506 1/20/2022 1,020.00 CLIFTONLARSONALLEN LLP 00001 1011286 409506 1/20/2022 3,065.48 COLO DIST ATTORNEY COUNCIL 00001 1011249 409506 1/20/2022 64,891.55 COLO DIST ATTORNEY COUNCIL 00001 1011250 409506 1/20/2022 64,891.55 COLO FRAME & SUSPENSION 00001 1011250 409506 1/20/2022 26,864.64 COLO FRAME & SUSPENSION 00001 1011253 409434 1/19/2022 3,369.30 COMMUNITY LANGUAGE COOPERATIVE 00001 1011233 409506 1/20/2022 3,669.30 COMMUNITY LANGUAGE COOPERATIVE 00001 1011335 409641 1/21/2022 3,609.30 ENVIRONMENTAL SYSTEMS RESEARCH 00001 1011337 409641 1/21/2022 95,400.00 FOUND MY KEYS 00001 1011337 409641 1/21/2022 1,171.20 GALLS LLC 00001 1011173 409434 1/19/2022 43.70 GALLS LLC 00001 1011175 409434 1/19/2022 1,171.20 GALLS LLC 00001 1011175 409434 1/19/2022 200.40 GALLS LLC 00001 1011178 409434 1/19/2022 110.00 GALLS LLC 00001 1011178 409434 1/19/2022 10.00 GALLS LLC 00001 1011178 409434 1/19/2022 39.70 GALLS LLC 00001 1011180 409434 1/19/2022 39.70 GALLS LLC 00001 1011180 409434 1/19/2022 110.00 GALLS LLC 00001 1011180 409434 1/19/2022 39.70	ALLIED UNIVERSAL SECURITY SERV	00001	1011350	409641	1/21/2022	4,412.32
ALLIED UNIVERSAL SECURITY SERV 00001 1011353 409641 1/21/2022 4,461.78 ALLIED UNIVERSAL SECURITY SERV 00001 1011354 409641 1/21/2022 4,692.61 ALLIED UNIVERSAL SECURITY SERV 00001 1011355 409641 1/21/2022 4,419.55 ALLIED UNIVERSAL SECURITY SERV 00001 1011355 409641 1/21/2022 4,419.55 ALLIED UNIVERSAL SECURITY SERV 00001 1011356 409641 1/21/2022 4,672.90 AMERICAN DATAPATH INC 00001 1011301 409506 1/20/2022 1,020.00 CLIFTONLARSONALLEN LLP 00001 1011286 409506 1/20/2022 3,065.48 COLO DIST ATTORNEY COUNCIL 00001 1011249 409506 1/20/2022 64,891.55 COLO DIST ATTORNEY COUNCIL 00001 1011250 409506 1/20/2022 26,864.64 COLO FRAME & SUSPENSION 00001 1011250 409506 1/20/2022 3,3650.30 COLORADO POVERTY LAW PROJECT 00001 1011253 409506 1/20/2022 3,669.30 COMMUNITY LANGUAGE COOPERATIVE 00001 1011335 409641 1/21/2022 3,100.00 ENVIRONMENTAL SYSTEMS RESEARCH 00001 1011337 409641 1/21/2022 95,400.00 FOUND MY KEYS 00001 101137 409641 1/21/2022 43.70 GALLS LLC 00001 1011173 409434 1/19/2022 43.70 GALLS LLC 00001 1011175 409434 1/19/2022 200.40 GALLS LLC 00001 1011178 409434 1/19/2022 101.00 GALLS LLC 00001 1011178 409434 1/19/2022 101.00 GALLS LLC 00001 1011178 409434 1/19/2022 101.00 GALLS LLC 00001 1011180 409434 1/19/2022 101.00 GALLS LLC 00001 1011181 409434 1/19/2022 1147.00	ALLIED UNIVERSAL SECURITY SERV	00001	1011351	409641	1/21/2022	6,418.20
ALLIED UNIVERSAL SECURITY SERV 00001 1011354 409641 1/21/2022 4,692.61 ALLIED UNIVERSAL SECURITY SERV 00001 1011355 409641 1/21/2022 4,419.55 ALLIED UNIVERSAL SECURITY SERV 00001 1011356 409641 1/21/2022 4,672.90 AMERICAN DATAPATH INC 00001 1011301 409506 1/20/2022 1,020.00 CLIFTONLARSONALLEN LLP 00001 1011286 409506 1/20/2022 3,065.48 COLO DIST ATTORNEY COUNCIL 00001 1011250 409506 1/20/2022 64,891.55 COLO DIST ATTORNEY COUNCIL 00001 1011250 409506 1/20/2022 26,864.64 COLO FRAME & SUSPENSION 00001 1011183 409434 1/19/2022 3,333.62 COLORADO POVERTY LAW PROJECT 00001 1011253 409506 1/20/2022 3,669.30 COMMUNITY LANGUAGE COOPERATIVE 00001 1011335 409641 1/21/2022 3,100.00 ENVIRONMENTAL SYSTEMS RESEARCH 00001 1011337 409641 1/21/2022 95,400.00 FOUND MY KEYS 00001 101137 409434 1/19/2022 95,400.00 FOUND MY KEYS 00001 1011173 409434 1/19/2022 43.70 GALLS LLC 00001 1011174 409434 1/19/2022 1,171.20 GALLS LLC 00001 1011175 409434 1/19/2022 10.670 GALLS LLC 00001 1011178 409434 1/19/2022 110.00 GALLS LLC 00001 1011178 409434 1/19/2022 110.00 GALLS LLC 00001 1011180 409434 1/19/2022 110.00	ALLIED UNIVERSAL SECURITY SERV	00001	1011352	409641	1/21/2022	4,440.66
ALLIED UNIVERSAL SECURITY SERV 00001 1011355 409641 1/21/2022 4,419.55 ALLIED UNIVERSAL SECURITY SERV 00001 1011356 409641 1/21/2022 4,672.90 AMERICAN DATAPATH INC 00001 1011301 409506 1/20/2022 1,020.00 CLIFTONLARSONALLEN LLP 00001 1011286 409506 1/20/2022 3,065.48 COLO DIST ATTORNEY COUNCIL 00001 1011249 409506 1/20/2022 64,891.55 COLO DIST ATTORNEY COUNCIL 00001 1011250 409506 1/20/2022 26,864.64 COLO FRAME & SUSPENSION 00001 1011183 409434 1/19/2022 3,332.62 COLORADO POVERTY LAW PROJECT 00001 1011253 409506 1/20/2022 3,669.30 COMMUNITY LANGUAGE COOPERATIVE 00001 1011335 409641 1/21/2022 3,100.00 ENVIRONMENTAL SYSTEMS RESEARCH 00001 1011300 409506 1/20/2022 95,400.00 FOUND MY KEYS 00001 1011337 409641 1/21/2022 95,400.00 FOUND MY KEYS 00001 1011173 409434 1/19/2022 43.70 GALLS LLC 00001 1011174 409434 1/19/2022 1,171.20 GALLS LLC 00001 1011175 409434 1/19/2022 16.70 GALLS LLC 00001 1011175 409434 1/19/2022 16.70 GALLS LLC 00001 1011178 409434 1/19/2022 110.00 GALLS LLC 00001 1011178 409434 1/19/2022 110.00 GALLS LLC 00001 1011178 409434 1/19/2022 110.00 GALLS LLC 00001 1011180 409434 1/19/2022 110.00 GALLS LLC 00001 1011180 409434 1/19/2022 110.00 GALLS LLC 00001 1011181 409434 1/19/2022 110.00 GALLS LLC 00001 1011180 409434 1/19/2022 110.00 GALLS LLC 00001 1011181 409434 1/19/2022 110.00 GALLS LLC 00001 1011180 409434 1/19/2022 110.00 GALLS LLC 000	ALLIED UNIVERSAL SECURITY SERV	00001	1011353	409641	1/21/2022	4,461.78
ALLIED UNIVERSAL SECURITY SERV 00001 1011356 409641 1/21/2022 4,672.90  AMERICAN DATAPATH INC 00001 1011301 409506 1/20/2022 1,020.00  CLIFTONLARSONALLEN LLP 00001 1011286 409506 1/20/2022 3,065.48  COLO DIST ATTORNEY COUNCIL 00001 101129 409506 1/20/2022 64,891.55  COLO DIST ATTORNEY COUNCIL 00001 1011250 409506 1/20/2022 26,864.64  COLO FRAME & SUSPENSION 00001 1011183 409434 1/19/2022 3,332.62  COLORADO POVERTY LAW PROJECT 00001 1011253 409506 1/20/2022 3,669.30  COMMUNITY LANGUAGE COOPERATIVE 00001 1011335 409641 1/21/2022 3,100.00  ENVIRONMENTAL SYSTEMS RESEARCH 00001 1011335 409641 1/21/2022 95,400.00  FOUND MY KEYS 00001 1011337 409641 1/21/2022 95,400.00  FOUND MY KEYS 00001 1011173 409434 1/19/2022 43,70  GALLS LLC 00001 1011174 409434 1/19/2022 43,70  GALLS LLC 00001 1011175 409434 1/19/2022 10.040  GALLS LLC 00001 1011178 409434 1/19/2022 110.00  GALLS LLC 00001 1011180 409434 1/19/2022 110.00  GALLS LLC 00001 1011181 409434 1/19/2022 110.00  GALLS LLC 00001 1011181 409434 1/19/2022 110.00  GALLS LLC 00001 1011181 409434 1/19/2022 110.00  GALLS LLC 00001 1011180 409434 1/19/2022 110.00  GALLS LLC 00001 1011180 409434 1/19/2022 110.00  GALLS LLC 00001 1011180 409434 1/19/2022 110.00  GALLS LLC 00001 1011181 409434 1/19/2022 110.00  GALLS LLC 00001 1011180 409434 1/19/2022 110.00  GALLS LLC 00001 1011181 409434 1/19/2022 110.00  GALLS LLC 00001 1011181 409434 1/19/2022 110.00  GALLS LLC 00001 1011181 409434 1/19/2022 110.00	ALLIED UNIVERSAL SECURITY SERV	00001	1011354	409641	1/21/2022	4,692.61
AMERICAN DATAPATH INC  00001  1011301  409506  1/20/2022  1,020.00  CLIFTONLARSONALLEN LLP  00001  1011286  409506  1/20/2022  3,065.48  COLO DIST ATTORNEY COUNCIL  00001  1011249  409506  1/20/2022  64,891.55  COLO DIST ATTORNEY COUNCIL  00001  1011250  409506  1/20/2022  26,864.64  COLO FRAME & SUSPENSION  00001  1011183  409434  1/19/2022  3,332.62  COLORADO POVERTY LAW PROJECT  00001  1011253  409506  1/20/2022  3,669.30  COMMUNITY LANGUAGE COOPERATIVE  00001  1011335  409641  1/21/2022  3,100.00  ENVIRONMENTAL SYSTEMS RESEARCH  00001  1011337  409641  1/21/2022  95,400.00  FOUND MY KEYS  00001  101137  409641  1/21/2022  1,171.20  GALLS LLC  00001  1011173  409434  1/19/2022  43.70  GALLS LLC  00001  1011175  409434  1/19/2022  10.70  GALLS LLC  00001  1011178  409434  1/19/2022  10.70  GALLS LLC  00001  1011178  409434  1/19/2022  10.70  GALLS LLC  00001  1011180  409434  1/19/2022  110.00  GALLS LLC  00001  1011181  409434  1/19/2022  110.00  GALLS LLC  00001  1011181  409434  1/19/2022  147.00  GALLS LLC  00001  1011181  409434  1/19/2022  110.00  GALLS LLC  00001  1011181  409434  1/19/2022  110.00  GALLS LLC  00001  1011180  409434  1/19/2022  110.00  GALLS LLC  00001  1011180  409434  1/19/2022  110.00  GALLS LLC  00001  1011181  409434  1/19/2022  110.00  GALLS LLC  00001  1011180  409434  1/19/2022  110.00  GALLS LLC  00001  1011181  409434  1/19/2022  110.00  GALLS LLC  00001  1011180  409434  1/19/2022  147.00  GALLS LLC  00001  1011180  409434  1/19/2022  147.00  GALLS LLC  00001  1011181  409434  1/19/2022  110.00	ALLIED UNIVERSAL SECURITY SERV	00001	1011355	409641	1/21/2022	4,419.55
CLIFTONLARSONALLEN LLP         00001         1011286         409506         1/20/2022         3,065.48           COLO DIST ATTORNEY COUNCIL         00001         1011249         409506         1/20/2022         64,891.55           COLO DIST ATTORNEY COUNCIL         00001         1011250         409506         1/20/2022         26,864.64           COLO FRAME & SUSPENSION         00001         1011183         409434         1/19/2022         3,332.62           COLORADO POVERTY LAW PROJECT         00001         1011253         409506         1/20/2022         3,669.30           COMMUNITY LANGUAGE COOPERATIVE         00001         1011335         409641         1/21/2022         3,100.00           ENVIRONMENTAL SYSTEMS RESEARCH         00001         1011300         409506         1/20/2022         95,400.00           FOUND MY KEYS         00001         1011337         409641         1/21/2022         1,171.20           GALLS LLC         00001         1011173         409434         1/19/2022         43.70           GALLS LLC         00001         1011174         409434         1/19/2022         16.70           GALLS LLC         00001         1011178         409434         1/19/2022         147.00           GALLS LLC	ALLIED UNIVERSAL SECURITY SERV	00001	1011356	409641	1/21/2022	4,672.90
COLO DIST ATTORNEY COUNCIL         00001         1011249         409506         1/20/2022         64,891.55           COLO DIST ATTORNEY COUNCIL         00001         1011250         409506         1/20/2022         26,864.64           COLO FRAME & SUSPENSION         00001         1011183         409434         1/19/2022         3,332.62           COLORADO POVERTY LAW PROJECT         00001         1011253         409506         1/20/2022         3,669.30           COMMUNITY LANGUAGE COOPERATIVE         00001         1011335         409641         1/21/2022         3,100.00           ENVIRONMENTAL SYSTEMS RESEARCH         00001         1011300         409506         1/20/2022         95,400.00           FOUND MY KEYS         00001         1011337         409641         1/21/2022         1,171.20           GALLS LLC         00001         1011173         409434         1/19/2022         43.70           GALLS LLC         00001         1011174         409434         1/19/2022         16.70           GALLS LLC         00001         1011178         409434         1/19/2022         110.00           GALLS LLC         00001         1011180         409434         1/19/2022         147.00           GALLS LLC         00001 <td>AMERICAN DATAPATH INC</td> <td>00001</td> <td>1011301</td> <td>409506</td> <td>1/20/2022</td> <td>1,020.00</td>	AMERICAN DATAPATH INC	00001	1011301	409506	1/20/2022	1,020.00
COLO DIST ATTORNEY COUNCIL         00001         1011250         409506         1/20/2022         26,864.64           COLO FRAME & SUSPENSION         00001         1011183         409434         1/19/2022         3,332.62           COLORADO POVERTY LAW PROJECT         00001         1011253         409506         1/20/2022         3,669.30           COMMUNITY LANGUAGE COOPERATIVE         00001         1011335         409641         1/21/2022         3,100.00           ENVIRONMENTAL SYSTEMS RESEARCH         00001         1011300         409506         1/20/2022         95,400.00           FOUND MY KEYS         00001         1011337         409641         1/21/2022         1,171.20           GALLS LLC         00001         1011173         409434         1/19/2022         43.70           GALLS LLC         00001         1011174         409434         1/19/2022         16.70           GALLS LLC         00001         1011175         409434         1/19/2022         110.00           GALLS LLC         00001         1011180         409434         1/19/2022         147.00           GALLS LLC         00001         1011181         409434         1/19/2022         93.70           GALLS LLC         00001         1011182	CLIFTONLARSONALLEN LLP	00001	1011286	409506	1/20/2022	3,065.48
COLO FRAME & SUSPENSION         00001         1011183         409434         1/19/2022         3,332.62           COLORADO POVERTY LAW PROJECT         00001         1011253         409506         1/20/2022         3,669.30           COMMUNITY LANGUAGE COOPERATIVE         00001         1011335         409641         1/21/2022         3,100.00           ENVIRONMENTAL SYSTEMS RESEARCH         00001         1011300         409506         1/20/2022         95,400.00           FOUND MY KEYS         00001         1011337         409641         1/21/2022         1,171.20           GALLS LLC         00001         1011173         409434         1/19/2022         43.70           GALLS LLC         00001         1011174         409434         1/19/2022         200.40           GALLS LLC         00001         1011175         409434         1/19/2022         16.70           GALLS LLC         00001         1011178         409434         1/19/2022         147.00           GALLS LLC         00001         1011180         409434         1/19/2022         147.00           GALLS LLC         00001         1011181         409434         1/19/2022         147.00           GALLS LLC         00001         1011182         4	COLO DIST ATTORNEY COUNCIL	00001	1011249	409506	1/20/2022	64,891.55
COLORADO POVERTY LAW PROJECT         00001         1011253         409506         1/20/2022         3,669.30           COMMUNITY LANGUAGE COOPERATIVE         00001         1011335         409641         1/21/2022         3,100.00           ENVIRONMENTAL SYSTEMS RESEARCH         00001         1011300         409506         1/20/2022         95,400.00           FOUND MY KEYS         00001         1011337         409641         1/21/2022         1,171.20           GALLS LLC         00001         1011173         409434         1/19/2022         43.70           GALLS LLC         00001         1011174         409434         1/19/2022         200.40           GALLS LLC         00001         1011175         409434         1/19/2022         16.70           GALLS LLC         00001         1011178         409434         1/19/2022         110.00           GALLS LLC         00001         1011180         409434         1/19/2022         147.00           GALLS LLC         00001         1011181         409434         1/19/2022         93.70           GALLS LLC         00001         1011182         409434         1/19/2022         411.60           GRANICUS LLC         00001         1011182         409434	COLO DIST ATTORNEY COUNCIL	00001	1011250	409506	1/20/2022	26,864.64
COMMUNITY LANGUAGE COOPERATIVE         00001         1011335         409641         1/21/2022         3,100.00           ENVIRONMENTAL SYSTEMS RESEARCH         00001         1011300         409506         1/20/2022         95,400.00           FOUND MY KEYS         00001         1011337         409641         1/21/2022         1,171.20           GALLS LLC         00001         101173         409434         1/19/2022         43.70           GALLS LLC         00001         1011174         409434         1/19/2022         200.40           GALLS LLC         00001         1011175         409434         1/19/2022         16.70           GALLS LLC         00001         1011178         409434         1/19/2022         110.00           GALLS LLC         00001         1011180         409434         1/19/2022         147.00           GALLS LLC         00001         1011181         409434         1/19/2022         93.70           GALLS LLC         00001         1011182         409434         1/19/2022         411.60           GRANICUS LLC         00001         1011291         409506         1/20/2022         15,518.69	COLO FRAME & SUSPENSION	00001	1011183	409434	1/19/2022	3,332.62
ENVIRONMENTAL SYSTEMS RESEARCH       00001       1011300       409506       1/20/2022       95,400.00         FOUND MY KEYS       00001       1011337       409641       1/21/2022       1,171.20         GALLS LLC       00001       1011173       409434       1/19/2022       43.70         GALLS LLC       00001       1011174       409434       1/19/2022       200.40         GALLS LLC       00001       1011175       409434       1/19/2022       16.70         GALLS LLC       00001       1011178       409434       1/19/2022       110.00         GALLS LLC       00001       1011180       409434       1/19/2022       147.00         GALLS LLC       00001       1011181       409434       1/19/2022       93.70         GALLS LLC       00001       1011182       409434       1/19/2022       411.60         GRANICUS LLC       00001       1011291       409506       1/20/2022       15,518.69	COLORADO POVERTY LAW PROJECT	00001	1011253	409506	1/20/2022	3,669.30
FOUND MY KEYS         00001         1011337         409641         1/21/2022         1,171.20           GALLS LLC         00001         1011173         409434         1/19/2022         43.70           GALLS LLC         00001         1011174         409434         1/19/2022         200.40           GALLS LLC         00001         1011175         409434         1/19/2022         16.70           GALLS LLC         00001         1011178         409434         1/19/2022         110.00           GALLS LLC         00001         1011180         409434         1/19/2022         147.00           GALLS LLC         00001         1011181         409434         1/19/2022         93.70           GALLS LLC         00001         1011182         409434         1/19/2022         411.60           GRANICUS LLC         00001         1011291         409506         1/20/2022         15,518.69	COMMUNITY LANGUAGE COOPERATIVE	00001	1011335	409641	1/21/2022	3,100.00
GALLS LLC       00001       1011173       409434       1/19/2022       43.70         GALLS LLC       00001       1011174       409434       1/19/2022       200.40         GALLS LLC       00001       1011175       409434       1/19/2022       16.70         GALLS LLC       00001       1011178       409434       1/19/2022       110.00         GALLS LLC       00001       1011180       409434       1/19/2022       147.00         GALLS LLC       00001       1011181       409434       1/19/2022       93.70         GALLS LLC       00001       1011182       409434       1/19/2022       411.60         GRANICUS LLC       00001       1011291       409506       1/20/2022       15,518.69	ENVIRONMENTAL SYSTEMS RESEARCH	00001	1011300	409506	1/20/2022	95,400.00
GALLS LLC       00001       1011174       409434       1/19/2022       200.40         GALLS LLC       00001       1011175       409434       1/19/2022       16.70         GALLS LLC       00001       1011178       409434       1/19/2022       110.00         GALLS LLC       00001       1011180       409434       1/19/2022       147.00         GALLS LLC       00001       1011181       409434       1/19/2022       93.70         GALLS LLC       00001       1011182       409434       1/19/2022       411.60         GRANICUS LLC       00001       1011291       409506       1/20/2022       15,518.69	FOUND MY KEYS	00001	1011337	409641	1/21/2022	1,171.20
GALLS LLC       00001       1011175       409434       1/19/2022       16.70         GALLS LLC       00001       1011178       409434       1/19/2022       110.00         GALLS LLC       00001       1011180       409434       1/19/2022       147.00         GALLS LLC       00001       1011181       409434       1/19/2022       93.70         GALLS LLC       00001       1011182       409434       1/19/2022       411.60         GRANICUS LLC       00001       1011291       409506       1/20/2022       15,518.69	GALLS LLC	00001	1011173	409434	1/19/2022	43.70
GALLS LLC       00001       1011178       409434       1/19/2022       110.00         GALLS LLC       00001       1011180       409434       1/19/2022       147.00         GALLS LLC       00001       1011181       409434       1/19/2022       93.70         GALLS LLC       00001       1011182       409434       1/19/2022       411.60         GRANICUS LLC       00001       1011291       409506       1/20/2022       15,518.69	GALLS LLC	00001	1011174	409434	1/19/2022	200.40
GALLS LLC       00001       1011180       409434       1/19/2022       147.00         GALLS LLC       00001       1011181       409434       1/19/2022       93.70         GALLS LLC       00001       1011182       409434       1/19/2022       411.60         GRANICUS LLC       00001       1011291       409506       1/20/2022       15,518.69	GALLS LLC	00001	1011175	409434	1/19/2022	16.70
GALLS LLC       00001       1011181       409434       1/19/2022       93.70         GALLS LLC       00001       1011182       409434       1/19/2022       411.60         GRANICUS LLC       00001       1011291       409506       1/20/2022       15,518.69	GALLS LLC	00001	1011178	409434	1/19/2022	110.00
GALLS LLC       00001       1011182       409434       1/19/2022       411.60         GRANICUS LLC       00001       1011291       409506       1/20/2022       15,518.69	GALLS LLC	00001	1011180	409434	1/19/2022	147.00
GRANICUS LLC 00001 1011291 409506 1/20/2022 15,518.69	GALLS LLC	00001	1011181	409434	1/19/2022	93.70
	GALLS LLC	00001	1011182	409434	1/19/2022	411.60
	GRANICUS LLC	00001	1011291	409506	1/20/2022	15,518.69
		00001	1011158	409434	1/19/2022	

1	General Fund	Fund	Voucher	Batch No	GL Date	Amount
	INDUSTRIAL PIPE SOLUTIONS	00001	1011177	409434	1/19/2022	127,231.30
	JACHIMIAK PETERSON LLC	00001	1011171	409434	1/19/2022	1,787.00
	JCOR MECHANICAL INC	00001	1011268	409506	1/20/2022	7,288.00
	JCOR MECHANICAL INC	00001	1011268	409506	1/20/2022	7,750.00
	JCOR MECHANICAL INC	00001	1011268	409506	1/20/2022	46,805.00
	JCOR MECHANICAL INC	00001	1011268	409506	1/20/2022	3,432.00
	JCOR MECHANICAL INC	00001	1011268	409506	1/20/2022	90,100.00
	JOSHUA B EPEL ESQ PLLC	00001	1011148	409434	1/19/2022	10,000.00
	MWI ANIMAL HEALTH	00001	1011154	409434	1/19/2022	273.30
	MWI ANIMAL HEALTH	00001	1011155	409434	1/19/2022	674.70
	MWI ANIMAL HEALTH	00001	1011157	409434	1/19/2022	3,269.78
	MWI ANIMAL HEALTH	00001	1011159	409434	1/19/2022	71.57
	MWI ANIMAL HEALTH	00001	1011160	409434	1/19/2022	370.08
	MWI ANIMAL HEALTH	00001	1011161	409434	1/19/2022	2,543.13
	MWI ANIMAL HEALTH	00001	1011162	409434	1/19/2022	122.16
	MWI ANIMAL HEALTH	00001	1011163	409434	1/19/2022	156.70
	MWI ANIMAL HEALTH	00001	1011164	409434	1/19/2022	73.10
	MWI ANIMAL HEALTH	00001	1011165	409434	1/19/2022	88.45
	MWI ANIMAL HEALTH	00001	1011166	409434	1/19/2022	45.42
	MWI ANIMAL HEALTH	00001	1011167	409434	1/19/2022	43.60
	MWI ANIMAL HEALTH	00001	1011168	409434	1/19/2022	125.94
	NDAA	00001	1011251	409506	1/20/2022	13,870.00
	NETWORK CONSULTING SERVICES IN	00001	1011298	409506	1/20/2022	5,000.00
	PATTERSON VETERINARY SUPPLY IN	00001	1011151	409434	1/19/2022	693.65
	PATTERSON VETERINARY SUPPLY IN	00001	1011152	409434	1/19/2022	33.00
	PATTERSON VETERINARY SUPPLY IN	00001	1011153	409434	1/19/2022	71.32
	PHILLIPS PET FOOD & SUPPLIES	00001	1011150	409434	1/19/2022	223.06
	PLANET TECHNOLOGY	00001	1011299	409506	1/20/2022	151.48
	PLANET TECHNOLOGY	00001	1011299	409506	1/20/2022	4,376.65
	SKAGGS PUBLIC SAFETY UNIFORM &	00001	1011338	409641	1/21/2022	141.00
	SKAGGS PUBLIC SAFETY UNIFORM &	00001	1011339	409641	1/21/2022	7.00
	SKAGGS PUBLIC SAFETY UNIFORM &	00001	1011340	409641	1/21/2022	47.00
	SKAGGS PUBLIC SAFETY UNIFORM &	00001	1011341	409641	1/21/2022	240.00
	SNI COMPANIES	00001	1011292	409506	1/20/2022	6,631.60
	STIVERS STAFFING SERVICES LLC	00001	1011296	409506	1/20/2022	2,810.78
	STIVERS STAFFING SERVICES LLC	00001	1011297	409506	1/20/2022	1,944.00

Page -

1	General Fund	Fund	Voucher	Batch No	GL Date	Amount
	SUMMIT FOOD SERVICE LLC	00001	1011317	409607	1/21/2022	23,830.59
	SUMMIT FOOD SERVICE LLC	00001	1011318	409607	1/21/2022	3,959.22
	TRANE US INC	00001	1011271	409506	1/20/2022	4,795.00
	TRI COUNTY HEALTH DEPT	00001	1011147	409434	1/19/2022	318,457.50
	TYGRETT DEBRA R	00001	1011319	409607	1/21/2022	255.00
	WATCHGUARD VIDEO	00001	1011305	409434	1/20/2022	14,688.15
	WELCH MICHAEL	00001	1011304	409506	1/20/2022	950.00
	WELCH MICHAEL	00001	1011293	409506	1/20/2022	1,150.00
	WELCH MICHAEL	00001	1011294	409506	1/20/2022	1,262.50
					Account Total	1,002,692.80
	Retainages Payable					
	INDUSTRIAL PIPE SOLUTIONS	00001	1011177	409434	1/19/2022	6,361.57-
	JCOR MECHANICAL INC	00001	1011268	409506	1/20/2022	2,340.25-
	JCOR MECHANICAL INC	00001	1011268	409506	1/20/2022	364.40-
	JCOR MECHANICAL INC	00001	1011268	409506	1/20/2022	4,505.00-
	JCOR MECHANICAL INC	00001	1011268	409506	1/20/2022	387.50-
	JCOR MECHANICAL INC	00001	1011268	409506	1/20/2022	171.60-
					Account Total	14,130.32-
				D	epartment Total	988,562.48

Page -

5026	Golf Course- Maintenance	<u>Fund</u>	Voucher	Batch No	GL Date	<b>Amount</b>
	Equipment Rental					
	BUCKEYE WELDING SUPPLY CO INC	00005	1010990	409247	1/17/2022	30.60
					Account Total	30.60
	Gas & Electricity					
	UNITED POWER (UNION REA)	00005	1010980	409197	1/14/2022	3,075.60
	UNITED POWER (UNION REA)	00005	1010981	409197	1/14/2022	3,336.95
	UNITED POWER (UNION REA)	00005	1010982	409197	1/14/2022	459.71
	UNITED POWER (UNION REA)	00005	1010983	409197	1/14/2022	96.55
	UNITED POWER (UNION REA)	00005	1010984	409197	1/14/2022	217.97
					Account Total	7,186.78
	Grounds Maintenance					
	BT CONSTRUCTION	00005	1010989	409247	1/17/2022	717.50
	C P S DISTRIBUTORS INC	00005	1010991	409247	1/17/2022	117.82
	DEN COL SUPPLY	00005	1010992	409247	1/17/2022	229.66
	TORO NSN	00005	1010996	409247	1/17/2022	233.00
					Account Total	1,297.98
	Repair & Maint Supplies					
	ALSCO AMERICAN INDUSTRIAL	00005	1010986	409247	1/17/2022	59.31
	ALSCO AMERICAN INDUSTRIAL	00005	1010987	409247	1/17/2022	58.44
					Account Total	117.75
	Telephone					
	PROFESSIONAL RECREATION MGMT I	00005	1011146	409430	1/19/2022	236.95
					Account Total	236.95
	Vehicle Parts & Supplies					
	HOSEPOWER USA AND/OR COMPLETE	00005	1010988	409247	1/17/2022	163.38
	KIMBALL MIDWEST	00005	1010993	409247	1/17/2022	183.49
	KIMBALL MIDWEST	00005	1010994	409247	1/17/2022	55.84
	L L JOHNSON DIST	00005	1010995	409247	1/17/2022	1,701.00
					Account Total	2,103.71
				Ι	Department Total	10,973.77

#### **Vendor Payment Report**

31

Page -

5021	Golf Course- Pro Shop	<u>Fund</u>	Voucher	Batch No	GL Date	<b>Amount</b>
	Equipment Rental					
	PROFESSIONAL RECREATION MGMT I	00005	1011146	409430	1/19/2022	944.00
					Account Total	944.00
	Gas & Electricity					
	UNITED POWER (UNION REA)	00005	1010978	409197	1/14/2022	303.22
	UNITED POWER (UNION REA)	00005	1010979	409197	1/14/2022	2,100.94
					Account Total	2,404.16
	Golf Merchandise					
	PROFESSIONAL RECREATION MGMT I	00005	1011146	409430	1/19/2022	337.83
					Account Total	337.83
	Printing External					
	PROFESSIONAL RECREATION MGMT I	00005	1011146	409430	1/19/2022	2,670.00
					Account Total	2,670.00
	Security Service					
	PROFESSIONAL RECREATION MGMT I	00005	1011146	409430	1/19/2022	1,336.63
					Account Total	1,336.63
	Telephone					
	PROFESSIONAL RECREATION MGMT I	00005	1011146	409430	1/19/2022	65.46
	PROFESSIONAL RECREATION MGMT I	00005	1011146	409430	1/19/2022	80.86
					Account Total	146.32
	Water/Sewer/Sanitation					
	REPUBLIC SERVICES #535	00005	1010977	409197	1/14/2022	948.46
					Account Total	948.46
				Ε	Department Total	8,787.40

32

Page -

19	Insurance Fund	<b>Fund</b>	Voucher	Batch No	GL Date	Amount
	Received not Vouchered Clrg					
	CA SHORT COMPANY	00019	1011273	409506	1/20/2022	1,779.75
	CA SHORT COMPANY	00019	1011274	409506	1/20/2022	8,182.50
	CAREHERE LLC	00019	1011289	409506	1/20/2022	39,275.00
	CAREHERE LLC	00019	1011290	409506	1/20/2022	40,314.23
	COLO FRAME & SUSPENSION	00019	1011275	409506	1/20/2022	7,507.20
	TALX CORPORATION	00019	1011336	409641	1/21/2022	1,861.25
					Account Total	98,919.93
	Retiree Med - Pacificare					
	UNITEDHEALTHCARE INSURANCE COM	00019	1011144	409427	1/19/2022	40,783.68
	UNITEDHEALTHCARE INSURANCE COM	00019	1010595	409001	1/12/2022	40,733.68
					Account Total	81,517.36
				D	epartment Total	180,437.29

Page -

8611	Insurance- Property/Casualty	<u>Fund</u>	Voucher	Batch No	GL Date	Amount
	Auto Physical Damage					
	JOE'S TOWING & RECOVERY	00019	1011033	409313	1/18/2022	71.00
	JOE'S TOWING & RECOVERY	00019	1011034	409313	1/18/2022	95.00
					Account Total	166.00
	General Liab - Other than Prop					
	CIANCIO CIANCIO BROWN PC	00019	1011314	409606	1/21/2022	1,995.00
	CIANCIO CIANCIO BROWN PC	00019	1011315	409606	1/21/2022	2,010.00
	CIANCIO CIANCIO BROWN PC	00019	1011316	409606	1/21/2022	150.00
	ELKUS & SISSON PC AND	00019	1011071	409318	1/18/2022	333.00
	SGR	00019	1011072	409318	1/18/2022	573.00
	TRISTAR RISK MANAGEMENT	00019	1011043	409314	1/18/2022	840.00
					Account Total	5,901.00
	Prop Claims-Under Deduct					
	REACTION ENGINES INC	00019	1011036	409313	1/18/2022	3,922.00
					Account Total	3,922.00
				D	epartment Total	9,989.00

Page -

1058	IT Network/Telecom	<u>Fund</u>	Voucher	Batch No	GL Date	Amount
	Communications Equipment					
	KNS COMMUNICATIONS CONSULTANTS	00001	1010452	408953	1/22/2022	600.00
					Account Total	600.00
				D	epartment Total	600.00

35

Page -

6107	Open Space Projects	<b>Fund</b>	Voucher	Batch No	GL Date	<b>Amount</b>
	Licenses and Fees STATE OF COLO DIVISION OF CONS	00027	1011190	409479	1/20/2022 Account Total	1,000.00
	Special Assessment Payments CENTRAL COLO WATER CONSERVANCY	00027	1010304	408736	1/10/2022 Account Total	1,680.00
				D	epartment Total	2,680.0

36

Page -

1015	People Services	<u>Fund</u>	Voucher	Batch No	GL Date	Amount
	Insurance Premiums					
	UNITEDHEALTHCARE INSURANCE COM	00001	1011145	409427	1/19/2022	9,600.00
	UNITEDHEALTHCARE INSURANCE COM	00001	1010597	409001	1/12/2022	9,650.00
					Account Total	19,250.00
				De	epartment Total	19,250.00

37

Page -

5010	PKS- Fair	<u>Fund</u>	Voucher	Batch No	GL Date	<b>Amount</b>
	Operating Supplies					
	CCS	00001	1010303	408736	1/10/2022	550.00
					Account Total	550.00
				D	epartment Total	550.00

38

Page -

5015	PKS- Grounds Maintenance	<u>Fund</u>	Voucher	Batch No	GL Date	<b>Amount</b>
	Gas & Electricity					
	XCEL ENERGY	00001	1010307	408736	1/10/2022	47.73
					Account Total	47.73
				D	epartment Total	47.73

39

Page -

5012	PKS- Regional Complex	<u>Fund</u>	Voucher	Batch No	GL Date	Amount
	Gas & Electricity					
	XCEL ENERGY	00001	1010308	408736	1/10/2022	342.89
					Account Total	342.89
				De	epartment Total	342.89

Page -

5016	PKS- Trail Ranger Patrol	<u>Fund</u>	Voucher	Batch No	GL Date	Amount
	Gas & Electricity					
	XCEL ENERGY	00001	1010892	409173	1/14/2022	30.46
					Account Total	30.46
	Water/Sewer/Sanitation					
	NORTH PECOS WATER & SANITATION	00001	1010306	408736	1/10/2022	41.46
					Account Total	41.46
				D	epartment Total	71.92

Page -

13	Road & Bridge Fund	<b>Fund</b>	Voucher	Batch No	GL Date	Amount
	Received not Vouchered Clrg					
	AURIGO SOFTWARE TECHNOLOGIES I	00013	1011287	409506	1/20/2022	34,000.00
	DESIGN WORKSHOP	00013	1011176	409434	1/19/2022	6,713.80
	GEOCAL INC	00013	1011184	409434	1/19/2022	308.75
	GEOCAL INC	00013	1011185	409434	1/19/2022	1,512.00
					Account Total	42,534.55
	Retainages Payable					
	COLORADO PAVING INC	00013	1011283	409506	1/20/2022	3,623.93
					Account Total	3,623.93
				D	epartment Total	46,158.48

Page -

2008	SHF - Training Academy	<u>Fund</u>	Voucher	Batch No	GL Date	<b>Amount</b>
	Books					
	COLO DIST ATTORNEY COUNCIL	00001	1011013	409302	1/18/2022	2,925.00
					Account Total	2,925.00
	Operating Supplies					
	B&R INDUSTRIES	00001	1011079	409390	1/19/2022	600.00
	B&R INDUSTRIES	00001	1011080	409390	1/19/2022	600.00
	B&R INDUSTRIES	00001	1011082	409390	1/19/2022	600.00
	B&R INDUSTRIES	00001	1011083	409390	1/19/2022	600.00
					Account Total	2,400.00
				D	epartment Total	5,325.00

Page -

2011 SHF- Admin Services Division	<u>Fund</u>	Voucher	Batch No	GL Date	<b>Amount</b>
Books					
BLUE 360 MEDIA LLC	00001	1011012	409302	1/18/2022	1,114.08
COLO DIST ATTORNEY COUNCIL	00001	1011014	409302	1/18/2022	810.00
				Account Total	1,924.08
Other Professional Serv					
CLEAN HARBORS ENVIRONMENTAL S	E 00001	1011016	409305	1/18/2022	58,102.44
NORTH METRO TASK FORCE	00001	1011010	409301	1/18/2022	233,005.60
				Account Total	291,108.04
Public Relations					
RAMPART SEARCH AND RESCUE	00001	1011011	409302	1/18/2022	5,000.00
				Account Total	5,000.00
			I	Department Total	298,032.12

Page -

2015	SHF- Civil Section	<u>Fund</u>	Voucher	Batch No	GL Date	<b>Amount</b>
	Sheriff's Fees					
	ARCHIBEQUE SHANAYA JUSTINE	00001	1011056	409297	1/18/2022	19.00
	CARLSON MICHAEL	00001	1011058	409297	1/18/2022	19.00
	DANIEL G KAY PC	00001	1011002	409297	1/18/2022	19.00
	DOMINGUEZ RICARDO VICENTE	00001	1011051	409297	1/18/2022	19.00
	DURAN MELANIE	00001	1011050	409297	1/18/2022	19.00
	ELDREDGE JOHN	00001	1011057	409297	1/18/2022	19.00
	EZ MESSENGER	00001	1011000	409297	1/18/2022	19.00
	HARVEY KEVIN ALEXANDER	00001	1011055	409297	1/18/2022	19.00
	MARS CHRISTOPHER	00001	1011070	409297	1/18/2022	19.00
	MCNEILPAPPAS PC	00001	1011001	409297	1/18/2022	19.00
	MCNEILPAPPAS PC	00001	1011047	409297	1/18/2022	19.00
	NELSON AND KENNARD	00001	1011003	409297	1/18/2022	19.00
	NELSON AND KENNARD	00001	1011004	409297	1/18/2022	19.00
	RAMIREZ ESTRADA PEDRO DAVID	00001	1011053	409297	1/18/2022	19.00
	ROSAS LEONARDO	00001	1011054	409297	1/18/2022	19.00
	TIMM LISA	00001	1011048	409297	1/18/2022	19.00
	TOTTEN HAL	00001	1011049	409297	1/18/2022	19.00
	WOLDU EFREM	00001	1011052	409297	1/18/2022	19.00
					Account Total	342.00
				Dej	partment Total	342.00

45

Page -

2075	SHF- Commissary Fund	<u>Fund</u>	Voucher	Batch No	GL Date	Amount
	Other Professional Serv					
	FOUND MY KEYS	00001	1011075	409301	1/18/2022	551.72
					Account Total	551.72
				De	epartment Total	551.72

Page -

2018	SHF- Records/Warrants Section	<u>Fund</u>	Voucher	Batch No	GL Date	Amount
	Extraditions					
	ADAMS COUNTY SHERIFF	00001	1011020	409302	1/18/2022	2,399.61
					Account Total	2,399.61
				De	epartment Total	2,399.61

Page -

2005	SHF- TAC Section	<u>Fund</u>	Voucher	Batch No	GL Date	<b>Amount</b>
	Other Professional Serv					
	NORTHGLENN AMBULANCE	00001	1011015	409305	1/18/2022	400.00
					Account Total	400.00
				D	epartment Total	400.00

Page -

25	Waste Management Fund	<u>Fund</u>	Voucher	Batch No	GL Date	<b>Amount</b>
	Received not Vouchered Clrg					
	B & B ENVIRONMENTAL SAFETY INC	00025	1011334	409641	1/21/2022	5,851.61
					Account Total	5,851.61
				D	epartment Total	5,851.61

R5504001

#### County of Adams

**Vendor Payment Report** 

1/21/2022 16:36:39

Page -

Grand Total <u>2,078,163.16</u>



# **Board of County Commissioners Minutes of Commissioners' Proceedings**

Eva J. Henry - District #1 Charles "Chaz" Tedesco - District #2 Emma Pinter - District #3 Steve O'Dorisio - District #4 Lynn Baca - District #5

> Tuesday January 25, 2022 9:30 AM

#### 1. ROLL CALL

**Present:** 5 - Commissioner Henry, Commissioner Tedesco, Commissioner Pinter, Commissioner O'Dorisio, and Commissioner Baca

#### 2. PLEDGE OF ALLEGIANCE

#### 3. MOTION TO APPROVE AGENDA

A motion was made by Commissioner Pinter, seconded by Commissioner Henry, that this Agenda be approved. The motion carried by the following vote:

**Aye:** 5 - Commissioner Henry, Commissioner Tedesco, Commissioner Pinter, Commissioner O'Dorisio, and Commissioner Baca

#### 4. AWARDS AND PRESENTATIONS

- **A.** Proclamation of January 27, 2022 as International Holocaust Remembrance Day
- **B.** Employees of the Season Presentation

#### 5. PUBLIC COMMENT

- A. Citizen Communication
- **B.** Elected Officials' Communication

#### 6. CONSENT CALENDAR

A motion was made by Commissioner Tedesco, seconded by Commissioner Henry, that this Consent Calendar be approved. The motion carried by the following vote:

- **Aye:** 5 Commissioner Henry, Commissioner Tedesco, Commissioner Pinter, Commissioner O'Dorisio, and Commissioner Baca
- **A.** List of Expenditures Under the Dates of November 29-December 3, 2021
- **B.** List of Expenditures Under the Dates of December 6-10, 2021
- C. List of Expenditures Under the Dates of December 27-31, 2021
- **D.** List of Expenditures Under the Dates of January 3-7, 2022
- **E.** Minutes of the Commissioners' Proceedings from January 11, 2022
- **F.** Resolution Accepting a Warranty Deed from AB Investors, LLC to Adams County for Right-of-Way Purposes
- **G.** Resolution Accepting a Temporary Access Easement from Rock Family Farm, LLC to Adams County for Ingress and Egress Purposes
- **H.** Resolution Accepting a Temporary Drainage Easement from Rock Family Farm, LLC to Adams County for Storm Water Drainage Purposes
- I. Resolution Accepting a Quitclaim Deed from W. 55th Pl Properties LLC to Adams County for Right-of-Way Purposes
- J. Resolution Approving the Vehicle Lease Agreement between Adams County Human Services and Via Mobility
- **K.** Resolution Approving CDHS 2022 County Merit System Certification for Adams County Human Services
- L. Resolution Approving the Colorado Preschool Program Contract with Westminster Public Schools for PY 2021-2022
- M. Resolution Approving a Lease Agreement between Adams County and Court Appointed Special Advocates for a Portion of the Pete Mirelez Human Services Center
- N. Resolution Approving a Contract to Buy and Sell Real Estate between Adams County and Mision Vida Internacional for Property Located at 2260 E 88th Avenue for a Head Start Facility in the Amount of \$1,375,000

- O. Resolution Approving Right-of-Way Agreement between Adams County and Gates and Rymph, Inc. for Property Necessary for the York Street Roadway and Drainage Improvements Project from East 78th Avenue to East 88th Avenue in the Amount of \$39,680.00
- **P.** Resolution Approving Intergovernmental Agreement between Adams County and the City and County of Broomfield for Coroner Services in the Amount of \$427,131.00
- Q. Resolution Appointing Kerry Babin to the Building Code Board of Appeals
- **R.** Resolution Appointing Alison Bosworth to the Veterans Advisory Commission as an Immediate Family Member Representative
- **S.** Resolution Appointing Dan Casey to the Community Corrections Board as a Broomfield Representative
- T. Resolution Appointing Edward Clancy to the Board of Fire Code Appeals
- U. Resolution Appointing Richard Dussart to the Board of Fire Code Appeals as a Regular Member
- V. Resolution Appointing Josh Gardner to the Veterans Advisory Commission as a Reserve/National Guard Representative
- W. Resolution Appointing Rosie Garner to the Planning Commission as a Regular Member
- **X.** Resolution Appointing Patrick Giron to the Workforce Development Board as an Economic Development/Business Representative
- Y. Resolution Appointing Thomas Green to the Board of Adjustment as a Regular Member
- **Z.** Resolution Appointing Chris Gronquist to the Board of Adjustment as an Alternate Member
- **AA.** Resolution Appointing Chris Gronquist to the Adams County Liquor and Marijuana Licensing Authority Board as an Alternate Member
- **AB.** Resolution Appointing Rachel Guillot to the Adams County Visual Arts Commission
- **AC.** Resolution Appointing Forrest Hancock to the Board of Adjustment as a Regular Member

- **AD.** Resolution Appointing Alison Haugen to the Community Corrections as a Public Defender Representative
- **AE.** Resolution Appointing James Hensinger to the Adams County Visual Arts Commission
- **AF.** Resolution Appointing Rachel Hoard to the Workforce Development Board as a VOC Representative
- **AG.** Resolution Appointing Mark Humbert to the Open Space Advisory Board as the Brighton Representative
- **AH.** Resolution Appointing Michael Jenet to the Veterans Advisory Commission as a Veteran Representative
- **AI.** Resolution Appointing Tricia Johnson to the Workforce Development Board as a Higher Education Representative
- **AJ.** Resolution Appointing Justin Martinez to the Planning Commission as a Regular Member
- **AK.** Resolution Appointing Jason Mceldowney to the Open Space Advisory Board as the Commerce City Representative
- **AL.** Resolution Appointing Rolando Melgoza to the Open Space Advisory Board as an Unincorporated Adams County Representative
- **AM.** Resolution Appointing Mark Miller to the Workforce Development Board as a Labor Representative
- AN. Resolution Appointing Julie Mullica to the Tri-County Health Department Board
- **AO.** Resolution Appointing Carolyn Mulligan to the Fair Advisory Board as the 4H Representative
- **AP.** Resolution Appointing Tony Navarra to the Board of Fire Code Appeals
- **AQ.** Resolution Appointing James Newby to the Workforce Development Board as a Wagner Peyser Representative
- **AR.** Resolution Appointing Stewart Nyholm to the Board of Adjustment as a Regular Member
- **AS.** Resolution Appointing Terrance O'Neil to the Community Corrections Board as an Adams County Sheriff's Office Representative

- **AT.** Resolution Appointing Luke Orander to the Veterans Advisory Commission as a Veteran Representative
- **AU.** Resolution Appointing Luann Penfold to the Board of Fire Code Appeals as a Regular Member
- **AV.** Resolution Appointing Gilbert Reyes to the Community Corrections Board as an At Large Member
- **AW.** Resolution Appointing Gil Reyes to the Local Emergency Planning Committee as a Public Sector Member
- **AX.** Resolution Appointing Dave Rose to the Planning Commission as an Alternate Member
- **AY.** Resolution Appointing Bill Scebbi to the Fair Advisory Board as an Eastern Business Representative
- **AZ.** Resolution Appointing Stuart Seim to the Cultural Council
- **BA.** Resolution Appointing Michelle Seubert to the District Plan Commission
- **BB.** Resolution Appointing Evan Siegel to the Adams County Visual Arts Commission
- **BC.** Resolution Appointing Thomas Stasko to the Adams County Liquor & Marijuana Licensing Authority Board as an Alternate Member
- **BD.** Resolution Appointing David Walts to the Community Corrections Board as a Broomfield Representative
- **BE.** Resolution Appointing Marc Volland to the Board of Adjustment as an Alternate Member
- **BF.** Resolution Appointing Susan White to the Community Corrections Board
- **BG.** Resolution Appointing Terry Young to the Veterans Advisory Commission as a Veteran Representative
- **BH.** Resolution Appointing Christopher Morley to the Community Corrections Board as an At Large Member
- **BI.** Resolution Appointing J Douglas Cuillard to the Open Space Advisory Board as an Unincorporated Adams County Representative
- **BJ.** Resolution Approving Special Warranty Deed to Kinna Corp LLC for the Property Located at 1201 East 58th Avenue

**BK.** Resolution Approving Grant Award for the Colorado Justice Assistance Grant (JAG) of \$113,100.00 between Adams County and State of Colorado for the District Attorney's Office Diversion Program for Calendar Year 2022

#### 7. NEW BUSINESS

#### A. COUNTY MANAGER

- 1. Resolution Approving Proposed Adjusted Precinct Changes 2022

  A motion was made by Commissioner O'Dorisio, seconded by

  Commissioner Tedesco, that this New Business be approved. The motion carried by the following vote:
  - **Aye:** 5 Commissioner Henry, Commissioner Tedesco, Commissioner Pinter, Commissioner O'Dorisio, and Commissioner Baca
- 2. Resolution Approving the Use of the State Awards and Other Cooperative Agreements in the Amount of \$1,344,000.00 for the Purchase of Vehicles and Light to Medium Duty Trucks
  - A motion was made by Commissioner Henry, seconded by Commissioner Pinter, that this New Business be approved. The motion carried by the following vote:
  - **Aye:** 5 Commissioner Henry, Commissioner Tedesco, Commissioner Pinter, Commissioner O'Dorisio, and Commissioner Baca
- 3. Resolution Approving a Single Source Agreement between Adams County and C.A. Short Company in the Amount of \$480,000.00 to Provide Employee Recognition Software Solution Services
  - A motion was made by Commissioner O'Dorisio, seconded by Commissioner Henry, that this New Business be approved. The motion carried by the following vote:
  - **Aye:** 5 Commissioner Henry, Commissioner Tedesco, Commissioner Pinter, Commissioner O'Dorisio, and Commissioner Baca
- 4. Resolution Approving Amendment Three to the Agreement between Adams County and Family Tree Inc., in the Amount of \$60,000.00 to Provide Stable Families Program Services
  - A motion was made by Commissioner Pinter, seconded by Commissioner Henry, that this New Business be approved. The motion carried by the following vote:
  - **Aye:** 5 Commissioner Henry, Commissioner Tedesco, Commissioner Pinter, Commissioner O'Dorisio, and Commissioner Baca

5. Resolution Approving Amendment Two between Adams County and Family Tree Inc., in the Amount of \$50,000.00 for Domestic Violence Shelter and Services

A motion was made by Commissioner O'Dorisio, seconded by Commissioner Henry, that this New Business be approved. The motion carried by the following vote:

**Aye:** 5 - Commissioner Henry, Commissioner Tedesco, Commissioner Pinter, Commissioner O'Dorisio, and Commissioner Baca

#### **B. COUNTY ATTORNEY**

1. Second Reading and Adoption: Ordinance No. 4 An Ordinance Re-Enacting and Re-Adopting the 2018 Edition of the International Fire Code with Amendments Thereto

A motion was made by Commissioner Pinter, seconded by Commissioner O'Dorisio, that this New Business be approved. The motion carried by the following vote:

- **Aye:** 5 Commissioner Henry, Commissioner Tedesco, Commissioner Pinter, Commissioner O'Dorisio, and Commissioner Baca
- 2. Second Reading and Adoption: Ordinance No. 6 for the Control of Unleashed of Unclaimed Animals

A motion was made by Commissioner Pinter, seconded by Commissioner O'Dorisio, that this New Business be approved. The motion carried by the following vote:

- **Aye:** 5 Commissioner Henry, Commissioner Tedesco, Commissioner Pinter, Commissioner O'Dorisio, and Commissioner Baca
- **3.** Resolution Approving the Animal Control Code

A motion was made by Commissioner Pinter, seconded by Commissioner O'Dorisio, that this New Business be approved. The motion carried by the following vote:

- **Aye:** 5 Commissioner Henry, Commissioner Tedesco, Commissioner Pinter, Commissioner O'Dorisio, and Commissioner Baca
- **4.** Second Reading and Adoption: Ordinance No. 10 An Ordinance Re-Enacting and Re-Adopting Ordinance No. 10 Regulating Pawnbrokers and Providing Penalties for the Violation Thereof

A motion was made by Commissioner O'Dorisio, seconded by Commissioner Pinter, that this New Business be approved. The motion carried by the following vote:

**Aye:** 5 - Commissioner Henry, Commissioner Tedesco, Commissioner Pinter, Commissioner O'Dorisio, and Commissioner Baca

- 5. Second Reading and Adoption: Ordinance No. 12 An Ordinance Re-Enacting and Re-Adoption the 2018 Edition of the International Building Codes and the 2017 Edition of the National Electrical Code with Amendments Thereto A motion was made by Commissioner O'Dorisio, seconded by Commissioner Pinter, that this New Business be approved. The motion carried by the following vote:
  - **Aye:** 5 Commissioner Henry, Commissioner Tedesco, Commissioner Pinter, Commissioner O'Dorisio, and Commissioner Baca
- 8. Executive Session Pursuant to C.R.S. 24-6-402(4)(f) for the Purpose of Discussing Personnel Matter Involving the County Attorney

A motion was made by Commissioner O'Dorisio, seconded by Commissioner Pinter, that this Executive Session be approved. The motion carried by the following vote:

- **Aye:** 5 Commissioner Henry, Commissioner Tedesco, Commissioner Pinter, Commissioner O'Dorisio, and Commissioner Baca
- 9. Executive Session Pursuant to C.R.S. 24-6-402(4)(a) for the Purpose of Discussing Potential Purchase of Property

A motion was made by Commissioner O'Dorisio, seconded by Commissioner Pinter, that this Executive Session be approved. The motion carried by the following vote:

**Aye:** 5 - Commissioner Henry, Commissioner Tedesco, Commissioner Pinter, Commissioner O'Dorisio, and Commissioner Baca

Executive Session Pursuant to C.R.S. 24-6-402(4)(b) and (e) for the Purpose of Receiving Legal Advice and Instructing Negotiators Regarding Davis Claim A motion was made by Commissioner Pinter, seconded by Commissioner O'Dorisio, that this Executive Session be approved. The motion carried by the following vote:

**Aye:** 5 - Commissioner Henry, Commissioner Tedesco, Commissioner Pinter, Commissioner O'Dorisio, and Commissioner Baca

#### 10. LAND USE HEARINGS

#### A. Cases to be Heard

- 1. RCU2021-00021 Perlmutter 75th Ave. Rezone
  A motion was made by Commissioner O'Dorisio, seconded by
  Commissioner Pinter, that this Land Use Hearing be approved. The
  motion carried by the following vote:
  - **Aye:** 5 Commissioner Henry, Commissioner Tedesco, Commissioner Pinter, Commissioner O'Dorisio, and Commissioner Baca

2. RCU2021-00024 73rd Commerce Center

A motion was made by Commissioner O'Dorisio, seconded by Commissioner Pinter, that this Land Use Hearing be approved. The motion carried by the following vote:

**Aye:** 5 - Commissioner Henry, Commissioner Tedesco, Commissioner Pinter, Commissioner O'Dorisio, and Commissioner Baca

#### 11. ADJOURNMENT

AND SUCH OTHER MATTERS OF PUBLIC BUSINESS WHICH MAY ARISE



#### PUBLIC HEARING AGENDA ITEM

DATE OF PUBLIC HEARING: February 1, 2022
SUBJECT: Approval of Maiker Housing Bond Issuance under Internal Revenue Code Section 147(f)
FROM: Meredith Van Horn, Assistant County Attorney
AGENCY/DEPARTMENT: BOCC
HEARD AT STUDY SESSION ON: N/A
AUTHORIZATION TO MOVE FORWARD:   YES   NO
<b>RECOMMENDED ACTION:</b> That the Board of County Commissioners approve the issuance of bonds by Maiker Housing for Casa Redonda de Vigil as required by IRC Section 147(f)

#### **BACKGROUND**:

Under the Internal Revenue Code Section 147(f) and accompanying regulations the Board of County Commissioners must provide approval of bonds Maiker in order for the bonds to qualify as tax-exempt.

# **AGENCIES, DEPARTMENTS OR OTHER OFFICES INVOLVED:**

County Attorney's Office

## **ATTACHED DOCUMENTS:**

Resolution, TEFRA documents

Revised 06/2016 Page 1 of 2

# **FISCAL IMPACT:**

Please check if there is no fiscal section below.	impact ⊠. If	there is fisc	al impact, pl	ease fully comp	plete the
Fund:					
Cost Center:					
			Object Account	Subledger	Amount
Current Budgeted Revenue:					
Additional Revenue not included in	n Current Budge	t:			
<b>Total Revenues:</b>				=	
			Object Account	Subledger	Amount
Current Budgeted Operating Expenditure:					
Add'l Operating Expenditure not included in Current Budget:					
Current Budgeted Capital Expenditure:					
Add'l Capital Expenditure not included in Current Budget:					
<b>Total Expenditures:</b>				-	
New FTEs requested:	☐ YES	□ NO			
<b>Future Amendment Needed:</b>	☐ YES	□ NO			
Additional Note:					

Revised 06/2016 Page 2 of 2

RESOLUTION ACKNOWLEDGING AND APPROVING THE HOLDING OF A PUBLIC HEARING ON THE PLAN OF FINANCE, THE ISSUANCE BY THE HOUSING AUTHORITY OF THE COUNTY OF ADAMS, STATE OF COLORADO OF THAT CERTAIN NOT TO EXCEED \$8,000,000 (TOGETHER WITH A LIKE AMOUNT OF REFUNDING NOTES) MULTIFAMILY HOUSING REVENUE NOTE (CASA REDONDA DE VIGIL APARTMENTS PROJECT) SERIES 2022 (THE "NOTE") AND THE USE OF THE PROCEEDS OF THE NOTE TO FINANCE THE ACQUISITION, CONSTRUCTION, IMPROVEMENT, EQUIPPING AND PLACING IN SERVICE OF THE MULTIFAMILY HOUSING APARTMENT COMPLEX KNOWN AS CASA REDONDA DE VIGIL APARTMENTS BY CASA REDONDA LLLP

WHEREAS, the purpose of this Resolution is to satisfy the public approval requirement of Section 147(f) of the Internal Revenue Code of 1986, as amended (the "Code") in order to qualify the interest of the above-referenced Note from gross income for federal income tax purposes; and,

WHEREAS, officials of the Housing Authority of the County of Adams, State of Colorado, d/b/a Maiker Housing Partners (the "Authority"), have represented to the Board of County Commissioners of the County of Adams, State of Colorado (the "BOCC"), though the attached Report of Public Hearing With Respect To Proposed Issuance of Not to Exceed \$8,000,000, that the proceeds of the Note will be loaned to Casa Redonda LLLP (the "Borrower"), a Colorado limited liability limited partnership, as part of a plan of finance to finance a portion of the acquisition, construction, improvement, equipping and placing in service of an approximately 42-unit multifamily housing apartment community to be known as Casa Redonda de Vigil Apartments (or such other name as designated by the Borrower), which is located at 1080 W. 69th Avenue, Denver, Colorado 80030 in Adams County, Colorado (the "Project"); and,

WHEREAS, the Project is located within the boundaries of the County of Adams, Colorado (the "County"); and,

WHEREAS, officials of the Authority have represented to the BOCC that a public hearing on behalf of the Authority was held by such officials at 11:00 a.m., mountain time, on Thursday, January 12, 2022 (the "Public Hearing") after a Notice of Public Hearing was published for the Public Hearing on December 30, 2021 in the *Northglenn-Thornton Sentinel*; and,

WHEREAS, officials of the Authority have represented to the BOCC that after a reasonable public notice was given, the Public Hearing was held and that no objections were raised with respect to the proposed plan of finance, the issuance of the Note or the financing of the Project; and,

WHEREAS, this approval is for the sole purpose of qualifying the interest on the Note for exclusion from gross income of the owners thereof for federal income tax purposes pursuant to the applicable provisions of the Code, and the approval and issuance of permits for the construction and occupancy of the Project presides with local jurisdictions; and,

WHEREAS, pursuant to the Code and its regulations the BOCC is the appropriate entity to provide approval of the Note under the Code.

NOW THEREFORE IT IS RESOLVED THAT, the officials of the Authority have informed the BOCC of the purpose for which the Note is proposed to be issued and the proceedings

of the Public Hearing, and have informed the BOCC that no objections were raised with respect to the proposed plan of finance, the issuance of the Note or the financing of the Project at the Public Hearing.

NOW, THEREFORE, BE IT RESOLVED, by the BOCC that the holding of a public hearing on the plan of finance, the Note and the Project is hereby ratified, acknowledged and approved.

BE IT FURTHER RESOLVED, that for the sole purpose of qualifying the interest on the Note for exclusion from gross income of the owners thereof for federal income tax purposes pursuant to the applicable provisions of the Code, the BOCC hereby approves this portion of the plan of finance, the issuance of the Note in the principal amount of not to exceed \$8,000,000 (together with a like amount of refunding notes) for the purposes described above.

BE IT FURTHER RESOLVED, that the Chair is authorized to sign the Public Approval Certificate, a copy of which is attached hereto.

# REPORT ON PUBLIC HEARING WITH RESPECT TO PROPOSED ISSUANCE OF NOT TO EXCEED \$8,000,000

### HOUSING AUTHORITY OF THE COUNTY OF ADAMS, STATE OF COLORADO, D/B/A MAIKER HOUSING PARTNERS PURSUANT TO A PLAN OF FINANCE FOR A MULTIFAMILY PROJECT FOR CASA REDONDA DE VIGIL APARTMENTS PROJECT

January 12, 2022

TO: Chair of the Board of County Commissioners of Adams County, Colorado

FROM: Steven Kunshier, Director of Housing Development, Housing Authority of the

County of Adams, State of Colorado, d/b/a Maiker Housing Partners

I. Summary of Proposed Housing Authority of the County of Adams, State of Colorado, d/b/a Maiker Housing Partners Multifamily Housing Revenue Note (Casa Redonda de Vigil Apartments Project) Series 2022

**Issuer**: Housing Authority of the County of Adams, State of Colorado,

d/b/a Maiker Housing Partners

**Note Issue:** Not to Exceed \$8,000,000 Housing Authority of the County of

Adams, State of Colorado, d/b/a Maiker Housing Partners Multifamily Housing Revenue Note (Casa Redonda de Vigil Apartments Project) Series 2022 (the "Series 2022 Note")

**Borrower**: Casa Redonda LLLP,

a Colorado limited liability limited partnership

**Bond Counsel**: Kutak Rock LLP

**Purpose of Issue:** Finance a portion of the acquisition, construction, improvement,

equipping and placing in service of an approximately 42-unit multifamily residential project to be known as Casa Redonda de Vigil Apartments (or such other name as designed by the Borrower), which is located at 1080 W. 69th Avenue, Denver, Colorado 80030

in Adams County, Colorado (the "Project").

**Documents & Security**: The Series 2022 Note will be issued pursuant to a Funding Loan

Agreement by and between the Issuer and UMB Bank, n.a., as the initial funding lender (the "Funding Lender"). The proceeds of the Series 2022 Note will be loaned by the Issuer to the Borrower to finance the Project pursuant to a Project Loan Agreement by and between the Issuer and the Borrower. The Borrower's loan repayments are assigned by the Issuer to the Funding Lender as the

sole security for the repayment of the Series 2022 Note. The payment of the principal of and interest on the Series 2022 Note is not a debt or indebtedness of the Issuer or the County of Adams, Colorado (the "County"). The Series 2022 Note will be a special, limited obligation of the Issuer. The Series 2022 Note is not otherwise an obligation or liability of the Issuer, the County, the State of Colorado or any political subdivision thereof.

### II. Report of Public Hearing

A public hearing was held with respect to the plan of finance and the issuance of the Series 2022 Note on Thursday, January 12, 2022 at 11:00 a.m., mountain time, via conference by dialing (855) 588-2540 (toll-free) and when prompted enter conference code 3032927861, passcode 5700. Notice of such hearing in the form attached hereto as Exhibit A was published on December 30, 2021 in the *Northglenn-Thornton Sentinel*, a newspaper of general circulation in the locale of the Project. No one appeared to speak against the Project. The hearing was closed at approximately 11:17, mountain time.

By	
•	Steven Kunshier, Director of Housing
	Development

#### PUBLIC APPROVAL CERTIFICATE

# NOT TO EXCEED \$8,000,000 HOUSING AUTHORITY OF THE COUNTY OF ADAMS, STATE OF COLORADO, D/B/A MAIKER HOUSING PARTNERS, MULTIFAMILY HOUSING REVENUE NOTE (CASA REDONDA DE VIGIL APARTMENTS PROJECT) SERIES 2022

WHEREAS, the purpose of this public approval certificate is to satisfy the public approval requirements of Section 147(f) of the Internal Revenue Code of 1986, as amended (the "Code") in order to qualify the interest of the above-captioned note issue (the "Series 2022 Note") for exclusion from gross income for federal income tax purposes; and

WHEREAS, officials of the Housing Authority of the County of Adams, State of Colorado, d/b/a Maiker Housing Partners (the "Authority"), have represented to the Board of County Commissioners of the County of Adams, State of Colorado (the "BOCC") that the proceeds of the Series 2022 Note will be loaned to Casa Redonda LLLP, a Colorado limited liability limited partnership (the "Borrower"), to finance a portion of the acquisition, construction, improvement, equipping and placing in service of a 42-unit multifamily residential project to be known as Casa Redonda de Vigil Apartments (or such other name as designed by the Borrower) for the Borrower, which is located at 1080 W. 69th Avenue, Denver, Colorado 80030 (the "Project"); and

WHEREAS, the Project is located within the boundaries of the County of Adams, Colorado (the "County"); and

WHEREAS, officials of the Authority have represented to the BOCC that a public hearing on behalf of the Authority was held by such officials at 11:00 a.m., mountain time, on Thursday, January 12, 2022 (the "Public Hearing") after a Notice of Public Hearing was published for the Public Hearing on December 30, 2021 in the *Northglenn-Thornton Sentinel*, as evidenced by the affidavit of publication attached hereto as Exhibit A;

WHEREAS, this approval is for the sole purpose of qualifying the interest on the Series 2022 Note for exclusion from gross income of the owners thereof for federal income tax purposes pursuant to the applicable provisions of the Code, and the approval and issuance of permits for the construction and occupancy of the Project presides with local jurisdictions; and

WHEREAS, officials of the Authority have represented to the BOCC that after a reasonable public notice was given, the Public Hearing was held and that no objections were raised with respect to the proposed plan of finance, the issuance of the Series 2022 Note or the financing of the Project;

NOW, THEREFORE, based upon all of the foregoing, I HEREBY CERTIFY THAT:

1. Pursuant to the Code and its regulations, the BOCC is the appropriate entity to provide approval of the Note under the Code; and

- 2. The officials of the Authority have informed the BOCC of the purpose for which the Series 2022 Note is proposed to be issued and the proceedings of the Public Hearing and have informed the BOCC that no objections were raised with respect to the proposed plan of finance, the issuance of the Series 2022 Note or the financing of the Project at the Public Hearing; and
- 3. On behalf of the BOCC and as Chair of the BOCC, I hereby ratify, acknowledge and approve the holding of a public hearing on the plan of finance and the issuance of the Series 2022 Note for the purposes described above; and
- 4. For the sole purpose of qualifying the interest on the Series 2022 Note for exclusion from gross income of the owners thereof for federal income tax purposes pursuant to the applicable provisions of the Code, on behalf of the BOCC, I hereby approve this portion of the plan of finance, the issuance of the Series 2022 Note in the principal amount of not to exceed \$8,000,000 (together with a like amount of refunding obligations) for the purposes described above.

IN WITNESS WHEREOF, the undersigned has set their hand as of February \_\_\_\_, 2022.

ADAMS COUNTY, COLORADO

By_	
•	Chair, Board of County Commissioners



### PUBLIC HEARING AGENDA ITEM

DATE OF PUBLIC HEARING: 2/1/2022		
SUBJECT: Third Round Facility Payment Memorandum of Understanding for FY 21-22 for Intervention Community Corrections Services		
FROM: Courtney Jurischk, CSWB Administrator		
AGENCY/DEPARTMENT: Community Safety and Wellbeing, Community Corrections Administration		
HEARD AT STUDY SESSION ON N/A		
AUTHORIZATION TO MOVE FORWARD:  YES  NO		
<b>RECOMMENDED ACTION:</b> That the Board of County Commissioners Approves Third Round Facility Payment Memorandum of Understanding with Intervention Community Corrections Services for state fiscal year 2021-2022		

### **BACKGROUND:**

The state sent a letter (attached) providing an additional (third) round of facility payments for Community Corrections Service providers. This payment was to support COVID related expenses or expenses related to obtaining and retaining staff members. The Adams County Community Corrections Board met December 14, 2021 and approved the plan provided by Intervention Community Corrections Services.

### AGENCIES, DEPARTMENTS OR OTHER OFFICES INVOLVED:

Division of Criminal Justice Adams County Intervention Community Corrections Services

### **ATTACHED DOCUMENTS:**

Resolution for MOU to Distribute a Third Round of Facility Payments MOU 3rd Distribution for ICCS Facility Payments Letter from the Division of Criminal Justice authorizing the additional payment

### **FISCAL IMPACT:**

Revised 06/2016 Page 1 of 2

Please check if there is no fiscal impact $\boxtimes$ . If there is fiscal impact, please fully complete the section below.					
<b>Fund:</b> 01					
Cost Center: 9302					
			Object Account	Subledger	Amount
Current Budgeted Revenue:			5555		\$403,102
Additional Revenue not included in	Current Budget	t:			
<b>Total Revenues:</b>					\$403,102
			Object Account	Subledger	Amount
Current Budgeted Operating Expend	diture:		7685		\$403,102
Add'l Operating Expenditure not inc		nt Budget:			
Current Budgeted Capital Expenditu		C			
Add'l Capital Expenditure not include		Budget:			
<b>Total Expenditures:</b>					\$403,102
				=	
New FTEs requested:	☐ YES	⊠ NO			
Future Amendment Needed:	☐ YES	⊠ NO			
Additional Note:					

Revised 06/2016 Page 2 of 2

# BOARD OF COUNTY COMMISSIONERS FOR ADAMS COUNTY, STATE OF COLORADO

RESOLUTION APPROVING MEMORANDUM OF UNDERSTANDING BETWEEN ADAMS COUNTY AND INTERVENTION COMMUNITY CORRECTIONS SERVICES FOR THE THIRD ROUND OF FACILITY PAYMENTS FOR THE 2021-2022 STATE FISCAL YEAR

WHEREAS, pursuant to C.R.S. § 17-27-101, *et seq.*, the Adams County Board of County Commissioners has contracted with the Colorado Department of Public Safety, Division of Criminal Justice ("DCJ") to provide community corrections program services to the state of Colorado's 17<sup>th</sup> Judicial District; and,

WHEREAS, Adams County has subcontracted with Intervention Community Corrections Services for state fiscal year 2021-2022 to provide community corrections services for the 17<sup>th</sup> Judicial District at one facility; and,

WHEREAS, the DCJ has provided a third round of funding for each facility that is provided to support COVID related expenses and/or efforts to increase and maintain staffing levels.

NOW, THEREFORE, BE IT RESOLVED, by the Board of County Commissioners, County of Adams, State of Colorado, that the Memorandum of Understanding between the Board of County Commissioners and Intervention Community Corrections Services for the provision of this third round of facility payment which is attached hereto and incorporated herein by reference, is hereby approved and the Chair is hereby authorized to execute same.

### MEMORANDUM OF UNDERSTANDING REGARDING COMMUNITY CORRECTIONS ADDITIONAL FACILITY PAYMENT PLANS BY AND BETWEEN ADAMS COUNTY, COLORADO AND INTERVENTION COMMUNITY CORRECTIONS SERVICES.

The General Assembly has provided funding for community corrections services for state fiscal year 2021-2022 with the intent that programs will maintain the compensation levels and caseload levels that were reached pursuant to the state fiscal year's 2015-2016 Facility Payment policy. These objectives were established to advance evidence-based approaches to improve outcomes in community corrections. Facilities are eligible for two facility payments each year. The state has recognized that community corrections has not seen the increase and rebound that was expected from the start of the Covid 19 pandemic. In an effort to aid with the financial impacts of the ongoing pandemic and staffing issues, the Department of Public Safety will be issuing an additional (third) facility payment.

Intervention Community Corrections Services (ICCS) or (Provider) is contracted to operate one (1) facility located in Adams County, Colorado during state fiscal year 2021-2022. This facility is eligible for an additional **§134,367.28** to be paid in February of 2022.

The additional distribution of approximately <u>\$134,367.28</u> will be made to the facility upon meeting the following conditions.

- The provider must develop a specific and detailed plan for the utilization of the funds. Examples of acceptable uses of the funds include:
  - o COVID Purchase of PPE, facility cleaning, COVID testing, and similar financial costs as a direct result of the pandemic
  - Staffing Hiring bonus, referral bonus, retention bonus, increased salaries for hard to retain positions
  - The plan will first be submitted to the local community corrections board for approval.
  - Once approved by the local community corrections board, the plan is to be submitted to the Office of Community Corrections for approval.
  - One all approvals have been received, the Office of Community Corrections will authorize and send the additional facility payment.
  - A report detailing the actual use of the funds in accordance with the plan and with available supplemental documentation will be turned in to the local community corrections board and the Office of Community Corrections by July 30,2022.
  - Local community corrections boards, the local jurisdiction holding a provider's contract and the Office of Community Corrections have the authority to do any further compliance review deemed necessary.

IN WITNESS WHEREOF, the parties hereto have ca	aused their names to be affixed hereto.
BOARD OF COUNTY COMMISSIOENRS ADAMS COUNTY, COLORADO	
Chair	Date
ATTEST: JOSH ZYGIELBAUM CLERK AND RECORDER	APPROVED AS TO FORM:
	Adams County Attorney's Office
Deputy Clerk	
Intervention Community Corrections Services	
Name: Title:	Date



Office of Community Corrections 700 Kipling Street, Suite 1000 Lakewood, CO 80215

**TO:** Community Corrections Boards and Providers

FROM: Katie Ruske, Manager, Office of Community Corrections

RE: Fiscal Year 2021-22 Additional Facility Payment

The census in community corrections has not seen the increases and rebound that were expected as time has passed on from the start of the pandemic. At the same time, the community corrections system, just like so many others, is experiencing difficulties in hiring and retaining staff at this time. In an effort to aid with the financial impacts of the ongoing pandemic and the staffing issues, the Department will be issuing an additional facility payment to all facilities continuing to serve clients on and after January 1, 2022 if the conditions set forth can be met. The additional facility payment is to be utilized for the coverage of specific costs related to the COVID-19 pandemic and/or for the hiring and retention of staff.

The conditions of the additional facility payment are as follows:

- The provider must develop a specific and detailed plan for the utilization of the funds. Examples of acceptable uses of the funds include:
  - COVID Purchase of PPE, facility cleaning, COVID testing, and similar financial costs as a direct result of the pandemic
  - Staffing Hiring bonus, referral bonus, retention bonus, increased salaries for hard to retain positions
- The plan will first be submitted to the local community corrections board for approval.
- Once approved by the local community corrections board, the plan is to be submitted to the Office of Community Corrections for approval.
- One all approvals have been received, the Office of Community Corrections will authorize and send the additional facility payment.
- A report detailing the actual use of the funds in accordance with the plan and with available supplemental documentation will be turned in to the local community corrections board and the Office of Community Corrections by July 30,2022.
- Local community corrections boards, the local jurisdiction holding a provider's contract and the Office of Community Corrections have the authority to do any further compliance review deemed necessary.

All plans and reports shall be submitted to: cdps.dcj.occ@state.co.us





### PUBLIC HEARING AGENDA ITEM

DATE OF PUBLIC HEARING: 2/1/2022			
SUBJECT: Third Round Facility Payment Memorandum of Understanding for FY 21-22 for			
CoreCivic, Inc.			
FROM: Courtney Jurischk, CSWB Administrator			
AGENCY/DEPARTMENT: Community Safety and Wellbeing, Community Corrections			
Administration			
HEARD AT STUDY SESSION ON N/A			
AUTHORIZATION TO MOVE FORWARD:   YES   NO			
<b>RECOMMENDED ACTION:</b> That the Board of County Commissioners Approves Third Round Facility Payment Memorandum of Understanding with CoreCivic, Inc. for state fiscal year 2021-2022			

### **BACKGROUND:**

The state sent a letter (attached) providing an additional (third) round of facility payments for Community Corrections Service providers. This payment was to support COVID related expenses or expenses related to obtaining and retaining staff members. The Adams County Community Corrections Board met December 14, 2021 and approved the plan provided by CoreCivic, Inc.

### AGENCIES, DEPARTMENTS OR OTHER OFFICES INVOLVED:

Division of Criminal Justice Adams County CoreCivic, Inc.

### **ATTACHED DOCUMENTS:**

Resolution for MOU to Distribute a Third Round of Facility Payments MOU 3rd Distribution for CoreCivic Facility Payments Letter from the Division of Criminal Justice authorizing the additional payment

### **FISCAL IMPACT:**

Revised 06/2016 Page 1 of 2

Please check if there is no fiscal impact $\boxtimes$ . If there is fiscal impact, please fully complete the section below.					
<b>Fund:</b> 01					
Cost Center: 9302					
			Object Account	Subledger	Amount
Current Budgeted Revenue:			5555		\$403,102
Additional Revenue not included in	Current Budget	t:			
<b>Total Revenues:</b>					\$403,102
			Object Account	Subledger	Amount
Current Budgeted Operating Expend	diture:		7685		\$403,102
Add'l Operating Expenditure not inc	cluded in Currer	nt Budget:			
Current Budgeted Capital Expenditu	ıre:				
Add'l Capital Expenditure not include	ded in Current I	Budget:			
<b>Total Expenditures:</b>					\$403,102
				=	
New FTEs requested:	YES	NO NO			
Future Amendment Needed: YES NO					
Additional Note:					

Revised 06/2016 Page 2 of 2

# BOARD OF COUNTY COMMISSIONERS FOR ADAMS COUNTY, STATE OF COLORADO

# RESOLUTION APPROVING MEMORANDUM OF UNDERSTANDING BETWEEN ADAMS COUNTY AND CORECIVIC, INC. FOR THE THIRD ROUND OF FACILITY PAYMENTS FOR THE 2021-2022 STATE FISCAL YEAR

WHEREAS, pursuant to C.R.S. § 17-27-101, *et seq.*, the Adams County Board of County Commissioners has contracted with the Colorado Department of Public Safety, Division of Criminal Justice ("DCJ") to provide community corrections program services to the state of Colorado's 17<sup>th</sup> Judicial District; and,

WHEREAS, Adams County has subcontracted with CoreCivic Inc. for state fiscal year 2021-2022 to provide community corrections services for the 17<sup>th</sup> Judicial District at two facilities; and,

WHEREAS, the DCJ has provided a third round of funding for each facility that is provided to support COVID related expenses and/or efforts to increase and maintain staffing levels.

NOW, THEREFORE, BE IT RESOLVED, by the Board of County Commissioners, County of Adams, State of Colorado, that the Memorandum of Understanding between the Board of County Commissioners and CoreCivic, Inc. for the provision of this third round of facility payment which is attached hereto and incorporated herein by reference, is hereby approved and the Chair is hereby authorized to execute same.

### MEMORANDUM OF UNDERSTANDING REGARDING COMMUNITY CORRECTIONS ADDITIONAL FACILITY PAYMENT PLANS BY AND BETWEEN ADAMS COUNTY, COLORADO AND CORCIVIC, INC.

The General Assembly has provided funding for community corrections services for state fiscal year 2021-2022 with the intent that programs will maintain the compensation levels and caseload levels that were reached pursuant to the state fiscal year's 2015-2016 Facility Payment policy. These objectives were established to advance evidence-based approaches to improve outcomes in community corrections. Facilities are eligible for two facility payments each year. The state has recognized that community corrections has not seen the increase and rebound that was expected from the start of the Covid 19 pandemic. In an effort to aid with the financial impacts of the ongoing pandemic and staffing issues, the Department of Public Safety will be issuing an additional (third) facility payment.

CoreCivic Inc. (Provider) is contracted to operate two (2) facilities located in Adams County, Colorado during state fiscal year 2021-2022. Each facility is eligible for an additional payment of \$134,367.28 for a total of \$268,734.56 to be paid in February of 2022.

The additional distribution of approximately <u>\$134,367.28</u> will be made to each facility (2) upon meeting the following conditions.

- The provider must develop a specific and detailed plan for the utilization of the funds. Examples of acceptable uses of the funds include:
  - o COVID Purchase of PPE, facility cleaning, COVID testing, and similar financial costs as a direct result of the pandemic
  - Staffing Hiring bonus, referral bonus, retention bonus, increased salaries for hard to retain positions
  - The plan will first be submitted to the local community corrections board for approval.
  - Once approved by the local community corrections board, the plan is to be submitted to the Office of Community Corrections for approval.
  - One all approvals have been received, the Office of Community Corrections will authorize and send the additional facility payment.
  - A report detailing the actual use of the funds in accordance with the plan and with available supplemental documentation will be turned in to the local community corrections board and the Office of Community Corrections by July 30,2022.
  - Local community corrections boards, the local jurisdiction holding a provider's contract and the Office of Community Corrections have the authority to do any further compliance review deemed necessary.

IN WITNESS WHEREOF, the parties hereto have caused their names to be affixed hereto.

# BOARD OF COUNTY COMMISSIOENRS ADAMS COUNTY, COLORADO

Chair	Date
ATTEST: JOSH ZYGIELBAUM CLERK AND RECORDER	APPROVED AS TO FORM:
	Adams County Attorney's Office
Deputy Clerk	
CoreCivic, Inc.	
Name: Title:	Date



Office of Community Corrections 700 Kipling Street, Suite 1000 Lakewood, CO 80215

**TO:** Community Corrections Boards and Providers

FROM: Katie Ruske, Manager, Office of Community Corrections

RE: Fiscal Year 2021-22 Additional Facility Payment

The census in community corrections has not seen the increases and rebound that were expected as time has passed on from the start of the pandemic. At the same time, the community corrections system, just like so many others, is experiencing difficulties in hiring and retaining staff at this time. In an effort to aid with the financial impacts of the ongoing pandemic and the staffing issues, the Department will be issuing an additional facility payment to all facilities continuing to serve clients on and after January 1, 2022 if the conditions set forth can be met. The additional facility payment is to be utilized for the coverage of specific costs related to the COVID-19 pandemic and/or for the hiring and retention of staff.

The conditions of the additional facility payment are as follows:

- The provider must develop a specific and detailed plan for the utilization of the funds. Examples of acceptable uses of the funds include:
  - COVID Purchase of PPE, facility cleaning, COVID testing, and similar financial costs as a direct result of the pandemic
  - Staffing Hiring bonus, referral bonus, retention bonus, increased salaries for hard to retain positions
- The plan will first be submitted to the local community corrections board for approval.
- Once approved by the local community corrections board, the plan is to be submitted to the Office of Community Corrections for approval.
- One all approvals have been received, the Office of Community Corrections will authorize and send the additional facility payment.
- A report detailing the actual use of the funds in accordance with the plan and with available supplemental documentation will be turned in to the local community corrections board and the Office of Community Corrections by July 30,2022.
- Local community corrections boards, the local jurisdiction holding a provider's contract and the Office of Community Corrections have the authority to do any further compliance review deemed necessary.

All plans and reports shall be submitted to: cdps.dcj.occ@state.co.us





### PUBLIC HEARING AGENDA ITEM

DATE OF PUBLIC HEARING: February 1, 2022		
SUBJECT: Approval of Facility Use Agreement with COVID Check Colorado for COVID-19 Testing at the Canning Center at Riverdale Regional Park		
FROM: Marc Pedrucci, Interim Director, Parks, Open Space, & Cultural Arts and Casandra Vossler, Fair & Special Events Manager		
AGENCY/DEPARTMENT: Parks, Open Space & Cultural Arts		
HEARD AT STUDY SESSION ON N/A		
AUTHORIZATION TO MOVE FORWARD:   YES   NO N/A		
RECOMMENDED ACTION: That the Board of County Commissioners Approves the agreement		

### **BACKGROUND:**

Adams County has been asking to assist the Colorado Department of Public Health and Environment to expand testing locations of the current COVID-19 pandemic and Parks, Open Space, and Cultural Arts has sufficient space at Riverdale Regional Park to provide the Canning Center for these operations, according to the terms and conditions of the Facility Use Agreement.

### **AGENCIES, DEPARTMENTS OR OTHER OFFICES INVOLVED:**

County Attorney

### **ATTACHED DOCUMENTS:**

Resolution
Facility Use Agreement
Exhibit A – map of facility and traffic flow patterns

Revised 06/2016 Page 1 of 2

FISCAL IMPACT:				
Please check if there is no fiscal impact . If there is fiscal impact, please fully complete the section below.				
Fund: 01				
Cost Center: 5010				
		Object Account	Subledger	Amount
Current Budgeted Revenue:		5010.6260		2525.00
Additional Revenue not included in Current Budget:				
Total Revenues:				\$2525.00
	Γ	Object Account	Subledger	Amount
Current Budgeted Operating Expenditure:		Account		
Add'l Operating Expenditure not included in Current Bud	lget:			
Current Budgeted Capital Expenditure:	8-11			
Add'l Capital Expenditure not included in Current Budget	t:			
Total Expenditures:				0.00
	] NO		•	
Future Amendment Needed: YES	] NO			

### **Additional Note:**

Revised 06/2016 Page 2 of 2

# BOARD OF COUNTY COMMISSIONERS FOR ADAMS COUNTY, STATE OF COLORADO

# RESOLUTION APPROVING FACILITY USE AGREEMENT WITH COVIDCHECK COLORADO FOR COVID-19 TESTING AT THE CANNING CENTER BUILDING AT THE RIVERDALE REGIONAL PARK

WHEREAS, Adams County has been asked to assist the Colorado Department of Public Health and Environment to expand testing locations of the current COVID-19 pandemic; and,

WHEREAS, Adams County has a sufficient site to provide such a location in the Canning Center Building at Riverdale Regional Park; and,

WHEREAS, Adams County would like to use this location to fulfill a COVID-19 testing location; and,

WHEREAS, Adams County would like to offer use of the Canning Center Building for the purpose of a testing site to CovidCheck Colorado according to the terms and conditions of the attached Facility Use Agreement.

NOW THEREFORE, BE IT RESOLVED, by the Board of County Commissioners, County of Adams, State of Colorado that the attached Facility Use Agreement for COVID-19 Testing at the Canning Center Building is hereby approved.

BE IT FURTHER RESOLVED, that the Chair of the Board of County Commissioners is authorized to execute said Facility Use Agreement on behalf of Adams County.

### **FACILITY USE AGREEMENT**

This Facility Use Agreement (the "Agreement") dated as of February 1, 2022, is entered into by and between Adams County, Colorado, ("Owner"), and COVIDCHECK COLORADO, LLC, a Colorado limited liability company, hereinafter referred to as "User." Owner and User may be collectively referred to herein as the "Parties" and individually as a "Party."

In consideration of the mutual obligations and responsibilities set forth below, Owner and User agree as follows:

- 1. **Facility Space**. User may use the canning building ("*Licensed Space*") at Owner's location at Riverdale Regional Park, 9755 Henderson Road, Brighton, CO 80601, subject to the terms and conditions set forth in this Agreement. The Licensed Space is indicated on the attached Riverdale Regional Park Map, which is fully incorporated herein as Exhibit A. Traffic flow for the event shall follow the arrows indicated on Exhibit A. User shall not use, and shall not allow any director, officer, employee, volunteer, agent, member, representative, guest, invitee, or any other person attending any event, meeting, or other activity by the User (collectively, "*User's Guests*") to use, any other portion of Owner's property or equipment except as set forth in paragraph 3 below, without Owner' written consent. User shall not interfere, and shall not allow User's Guests to interfere, with any of Owners standard operations at the Riverdale Regional Park.
- 2. **Permitted Use Period**. User may use the Licensed Space on the following date(s) and time(s) (the "*Use Period*"):

X	Every weekday from 7:00 a.m. to 3:00 p.m., and every Saturday from 8:00 a.m.
	until 12:00 p.m. through May 31, 2022
	[SPECIFIC DATE] from [TIME] [a.m./p.m.] to [TIME] [a.m./p.m.]

User may terminate the User Period prior to the dates set forth above on 15 days' notice.

- 3. **Permitted Use**. User may use the Licensed Space for the following purpose: free community COVID-19 testing. User shall be permitted to bring the equipment and/or materials to the Licensed Space during the Use Period needed to operate a COVID-19 testing facility (collectively, the "*User Property*"). Owner shall not be responsible for any loss or damage to the User Property. The Licensed Space is not a public forum and Owner reserves the right to reasonably restrict User's use of the Licensed Space. Such restriction includes, but is not limited to, prohibiting any activity that involves or encourages the violation of Federal, State, or local laws, rules, or ordinances, or any activity that may directly or indirectly injure or damage any individual or property.
- 4. **License Fee**. User shall pay Owner the following amounts ("*License Fee*") for use of the Licensed Space during the Use Period: \$25 per day.

5. Cleaning and Maintenance. User is responsible for cleaning the Licensed Space prior to the expiration of the Use Period. User shall leave the Licensed Space in the same condition as they existed prior to User's use; provided that User shall not be responsible for normal wear and tear. User also shall be charged for any repair or replacement of the Licensed Space damaged as a result of User's use, regardless of whether such damage was caused by User or any of User's Guests.

Owner shall invoice User for any cleaning, repair, or replacement pursuant to this paragraph, and shall apply all or a portion of the security deposit, if any, to such invoice. Upon receiving Owner' invoice, User shall immediately pay the invoice balance and restore the security deposit, if any, to its original amount. User shall not be permitted to use the Licensed Space or to enter into any other Owner Facility Use Agreement until such payment is made and the security deposit, if any, is restored.

In the event that User's equipment is the subject of graffiti or other unauthorized modifications while located at the Licensed Space, User shall endeavor to promptly remove the graffiti and resolve any unauthorized modifications.

- 6. **Owner Rules**. User and User's Guests, shall abide by: (a) all rules and regulations of Owner, whether now or hereafter adopted; and (b) all applicable Federal, State, and local laws, rules, and ordinances. If either of the foregoing are violated, Owner may immediately cancel User's use of the Licensed Space without rescheduling User's event(s).
- 7. **Insurance**. User shall maintain general liability insurance covering User's activities and the Licensed Space and Equipment to be used by User, and which identifies Owner as an additional insured, in an amount not less than \$1,000,000 per incident, and personal property coverage covering the User Property. User shall provide Owner with a satisfactory certificate of insurance ("*COI*") at least seven (7) business days prior to the Use Period. Owner shall maintain the COI on file until its expiration. Upon expiration of the COI, User shall not be permitted to use the Licensed Space or to enter into any other Owner Facility Use Agreement until a new or renewed COI is provided.
- 8. Representations and Warranties. Owner provides the Licensed Space in "as is, where is" condition without any representations, warranties, or guarantees of any kind whatsoever, express or implied, concerning the Licensed Space, including without limitation, any implied warranty of fitness for any condition, operation, or purpose, or the safety of the Licensed Space or any parts thereof.
- 9. **Assumption of Risk and Release of Liability**. User expressly assumes any and all risks associated with its use of the Licensed Space, and hereby releases, waives, and discharges Owner and its current and former directors, officers, employees, volunteers, and agents (collectively, "Agents"), from and against any liability, causes of action under any theory of law or equity, claims and demands, damages, costs, expenses, and compensation arising from or relating to any injury or damages to person or property incurred by User or User's Guests arising from or relating to this Agreement.

- 10. **Indemnification**. To the extent permitted by law, User shall indemnify Owner and its officers, directors, employees, volunteers, agents, and representatives, and hold them harmless from any and all demands, claims, causes of action, fines, penalties, damages (including without limitation consequential damages), losses, liabilities, judgments, and expenses (including without limitation attorneys' fees and court costs) arising from User's or User's Guests' presence on or use of the Licensed Space.
- 11. **Termination**. Either Party may terminate this Agreement, with or without cause, upon delivering written notice to the other Party, which notice shall be effective immediately unless the Parties mutually agree otherwise.


### 12. Miscellaneous.

- a. Colorado law governs this Agreement.
- b. This Agreement may be amended only by a document signed by the Parties. Course of performance, no matter how long, shall not affect an amendment or modification to this Agreement.
- c. The individuals executing this Agreement represent that they have the power and authority to execute this agreement on behalf of their respective entity and to bind their entity to all of the terms and conditions set forth in the Agreement.
- d. If any provision of this Agreement is held invalid or unenforceable, all other provisions shall continue in full force and effect.
- e. Waiver of a breach of this Agreement shall not operate or be construed as a waiver of any subsequent breach of this Agreement.
- f. This Agreement is not intended to, and shall not, confer rights on any person or entity not named as a party to this Agreement.
- g. This Agreement may be executed in several counterparts and by facsimile or electronic PDF, each of which shall be deemed an original and all of which shall constitute one and the same instrument.
- h. All notices provided pursuant to this Agreement shall be deemed validly given, made or served if in writing and on the date of delivery if delivered personally, or on the third business day after they are sent by certified mail, postage prepaid, or on the first business day after they are sent by overnight courier, in each case to the addresses set forth on the signature page hereto, or to such other address as is furnished in writing by any party to the other in accordance with this paragraph.

[Signature page follows]

IN WITNESS WHEREOF, the parties have executed this Agreement on the date first written above.

ADAMS COUNTY	COVIDCheck Colorado, LLC, by Gary
	Ventures, Inc., as Managing Member
By: Chair,Board of County Commissioners 4430 S. Adams County Parkway Brighton, CO 80601	By: Michael C. Johnston Name: Michael C. Johnston Title: President and CEO 1705 17th Street, Suite 200 Denver, CO 80202
Attest:	
Annual as to Farms	
Approved as to Form:	
County Attorney	





### PUBLIC HEARING AGENDA ITEM

DATE OF PUBLIC HEARING: February 1, 2022
SUBJECT: Tax Year 2021 Colorado Parks and Wildlife Impact Assistance Grant Application
FROM: Assessor's Office
AGENCY/DEPARTMENT: Assessor's Office
HEARD AT STUDY SESSION ON: N/A
AUTHORIZATION TO MOVE FORWARD:   YES   NO
RECOMMENDED ACTION: That the Board of County Commissioners approves the resolution.

### **BACKGROUND:**

Adams County has 900 acres of land owned by the State of Wildlife and Parks department. This land is not on the County's tax rolls and as such, no revenue can be collected from this land. The State legislature has recognized that this could cause a negative financial impact on counties in which this type of land is located and on political subdivisions located within those counties. As a result, C.R.S. 30-25-301 et seq. authorizes the counties impacted to apply for and receiving impact assistance grants. Adams County will be submitting an application for the Colorado Parks and Wildlife Impact Assistance Grant with a request of \$17,067.37 in grant funds.

### **AGENCIES, DEPARTMENTS OR OTHER OFFICES INVOLVED:**

### **ATTACHED DOCUMENTS:**

Resolution

Colorado Parks and Wildlife Impact Assistance Grant Application

Revised 06/2016 Page 1 of 2

<b>FISCAL IMPACT:</b>					
Please check if there is no fiscal section below.	impact . If	there is fisc	al impact, pl	ease fully com	plete the
Fund: 1					
Cost Center: 1					
			Object Account	Subledger	Amount
Current Budgeted Revenue:					
Additional Revenue not included in Current Budget:		6190			
<b>Total Revenues:</b>					
			Object	Subledger	Amount
Current Budgeted Operating Exper	ditura		Account		
		at Budget:			
Add'l Operating Expenditure not included in Current Budget: Current Budgeted Capital Expenditure:					
Add'l Capital Expenditure not included in Current Budget:					
Total Expenditures:	idea in Current i	Judget.			
Total Expenditures.				-	
<b>New FTEs requested:</b>	☐ YES	□ NO			
<b>Future Amendment Needed:</b>	☐ YES	□ NO			
Additional Note					

#### **Additional Note:**

This is a Payment in Lieu of Taxes, which the County does not budget for.

Revised 06/2016 Page 2 of 2

# BOARD OF COUNTY COMMISSIONERS FOR ADAMS COUNTY, STATE OF COLORADO

### RESOLUTION APPROVING THE TAX YEAR 2021 COLORADO PARKS AND WILDLIFE IMPACT ASSISTANCE GRANT APPLICATION

WHEREAS, as codified in C.R.S. § 30-25-301, the Colorado State Legislature recognizes that the withdrawal of lands from county tax rolls for wildlife conservation and public recreation purposes could create negative financial impacts on counties in which those lands are located; and,

WHEREAS, C.R.S. § 30-25-302(1) provides that the Board of County Commissioner shall certify to the parks and wildlife commission, on a yearly basis, the dollar amount representing the negative financial impact that the parks and wildlife commission's ownership of lands within the county has on the county's finances; and,

WHEREAS, C.R.S. § 30-25-302(a)(I)-(III), provides the process by which a county is to calculate the dollar amount representing the negative financial impact that the ownership of the parks and wildlife lands by the state has on a county's finances; and,

WHEREAS, the Adams County Assessor has employed the methodology detailed in C.R.S. § 30-25-302(a)(I)-(III) and has determined that Adams County has a total of 900 acres of property owned by the Colorado Division of Parks and Wildlife for tax year 2021 resulting in a request for \$17,067.37 as noted in the tax year 2021 Impact Assistance Grant Application, a copy of which is attached hereto and incorporated by reference as though fully set forth herein.

NOW, THEREFORE, BE IT RESOLVED, by the Board of County Commissioners of the County of Adams, State of Colorado, that the Tax Year 2021 Colorado Parks and Wildlife Impact Assistance Grant Application is hereby authorized and approved.

BE IT FURTHER RESOLVED, that the Chair of the Board of County Commissioners is hereby authorized to execute said Impact Assistance Grant Application and any attending documents on behalf of Adams County.

### **COVER PAGE**

Colorado Parks and Wildlife Impact Assistance Grant Application Authorized by C.R.S. §30-25-301 & 302, As Amended



		Tax Year2021	
Date			
	<u>Acres</u>	Amount Requested	
State Parks	868	\$16,033.10	
State Wildlife Areas	141.287	\$1,034.27	
TOTALS	1009.287	\$17,067.37	
County Commissione	r:		
County Commissioner Signature	r:	Printed Name	
Signature		Printed Name	



### PUBLIC HEARING AGENDA ITEM

DATE OF PUBLIC HEARING: February 1, 2022
<b>SUBJECT:</b> Final Acceptance of the Public Improvements constructed at the Red Central Industrial Subdivision, filing 2, 1210 E 73 <sup>rd</sup> Ave.
FROM: Brian Staley, PE, PTOE Director of Public Works
AGENCY/DEPARTMENT: Public Works
HEARD AT STUDY SESSION ON: N/A
AUTHORIZATION TO MOVE FORWARD:  YES  NO
<b>RECOMMENDED ACTION:</b> That the Board of County Commissioners approve a resolution granting Final Acceptance of the public improvements constructed at the Red Central Industrial Subdivision, filing 2, 1210 E 73 <sup>rd</sup> Ave., (Case No. PRC2018-00021, PLT2019-00015, PLT2019-00021, EGR2019-00020, SUB2019-00009, INF2019-00058, SIA2019-00018, CSI2019-00023).

### **BACKGROUND:**

The Red Central Industrial Subdivision, filing 2 is located at 1210 E 73<sup>rd</sup> Ave. in unincorporated Adams County as indicated by the attached map (Exhibit A). The public improvements for the Red Central Industrial Subdivision, filing 2 were granted Preliminary Acceptance on December 18<sup>th</sup>, 2020. As outlined in the Development Improvements Agreement attached to resolution number 2019-694, all improvements have satisfactorily completed the guarantee period. The Performance Bond, Bond No. 800034943, that has been placed as collateral, will need to be released as part of this Final Acceptance.

### **AGENCIES, DEPARTMENTS OR OTHER OFFICES INVOLVED:**

Adams County Public Works Department Adams County Community and Economic Development Department Adams County Attorney's Office

### **ATTACHED DOCUMENTS:**

Exhibit A

Revised 06/2016 Page 1 of 2

### **FISCAL IMPACT:**

Please check if there is no fiscal section below.	impact ⊠. If	there is fisc	al impact, pl	ease fully com	plete the
Fund:					
Cost Center:					
			Object Account	Subledger	Amount
Current Budgeted Revenue:					
Additional Revenue not included in	Current Budge	t:			
<b>Total Revenues:</b>					
				=	
			Object Account	Subledger	Amount
Current Budgeted Operating Expen					
Add'l Operating Expenditure not inc		nt Budget:			
Current Budgeted Capital Expenditure:					
Add'l Capital Expenditure not included in Current Budget:					
<b>Total Expenditures:</b>				<u>-</u>	
New FTEs requested:	YES	⊠ NO			
<b>Future Amendment Needed:</b>	☐ YES	NO NO			
Additional Note:					

Revised 06/2016 Page 2 of 2

### BOARD OF COUNTY COMMISIONERS FOR ADAMS COUNTY, STATE OF COLORADO

RESOLUTION FOR FINAL ACCEPTANCE OF THE PUBLIC IMPROVEMENTS CONSTRUCTED AT THE RED CENTRAL INDUSTRIAL SUBDIVISION, FILING NO. 2, 1210 E 73<sup>rd</sup> AVE., (Case Numbers: PRC2018-00021, PLT2019-00015, PLT2019-00021, EGR2019-00020, SUB2019-00009, INF2019-00058, SIA2019-00018, CSI2019-00023).

WHEREAS, the required public street improvements have been constructed at THE RED CENTRAL INDUSTRIAL SUBDIVISION, FILING NO. 2, 1210 E 73<sup>rd</sup> AVE., (Case Numbers: PRC2018-00021, PLT2019-00015, PLT2019-00021, EGR2019-00020, SUB2019-00009, INF2019-00058, SIA2019-00018, CSI2019-00023), in accordance with the approved construction drawings; and,

WHEREAS, in accordance with the provisions of the Adams County Development Standards and Regulations, the public improvements have satisfactorily completed the guaranty period; and,

WHEREAS, in accordance with the Adams County Development Standards and Regulations, the Adams County Public Works Department has inspected the public improvements for Final Acceptance; and,

WHEREAS, the Adams County Public Works Department recommends Final Acceptance of the public improvements constructed at THE RED CENTRAL INDUSTRIAL SUBDIVISION, FILING NO. 2, 1210 E 73<sup>rd</sup> AVE; and,

WHEREAS, in accordance with the Adams County Development Standards and Regulations, and the Development Improvements Agreement as approved by resolution number 2019-694, all improvements have satisfactorily completed the guaranty period. The Performance Bond, Bond No. 800034943 that has been placed as collateral, will need to be released as part of this Final Acceptance.

NOW, THEREFORE, BE IT RESOLVED by the Board of County Commissioners, County of Adams, State of Colorado, that the public improvements constructed at THE RED CENTRAL INDUSTRIAL SUBDIVISION, FILING NO. 2, 1210 E 73<sup>rd</sup> AVE, be and hereby are accepted and approved in accordance with the provisions of the Adams County Development Standards and Regulations.

BE IT FURTHER RESOLVED, that the Board of County Commissioners hereby authorizes the release of the posted collateral, as noted in the Performance Bond, Bond No. 800034943, as part of this Final Acceptance.

BE IT FURTHER RESOLVED, that the Chair of the Board of County Commissioners is hereby authorized to execute said Final Acceptance and any attending documents on behalf of Adams County.



# Red Central Industrial Subdivision Filing No. 2, Exhibit A Map



**Notes** 

0.1 Miles

0.03

This map is a user generated static output from an Internet mapping site and is for reference only. Data layers that appear on this map may or may not be accurate, current, or otherwise reliable. THIS MAP IS NOT TO BE USED FOR NAVIGATION

PRC2018-00021, PLT2019-00015, PLT2019-00021, EGR2019-00020, SUB2019-00009, INF2019-00058, SIA2019-00018, CSI2019-00023



### PUBLIC HEARING AGENDA ITEM

DATE OF PUBLIC HEARING: February 1, 2022
SUBJECT: 2022 BOCC Committee Appointments
FROM: Alisha Reis, Interim County Manager
AGENCY/DEPARTMENT: County Manager's Office
HEARD AT STUDY SESSION ON: January 25, 2022
AUTHORIZATION TO MOVE FORWARD: ⊠ YES ☐ NO
RECOMMENDED ACTION: That the Board of County Commissioners approves the resolution.

### **BACKGROUND**:

Annually, the Board of County Commissioners discuss their board assignments and formally approve them during a Public Hearing.

### **AGENCIES, DEPARTMENTS OR OTHER OFFICES INVOLVED:**

### **ATTACHED DOCUMENTS:**

Resolution

Revised 06/2016 Page 1 of 2

### **FISCAL IMPACT:**

Please check if there is no fiscal section below.	impact ⊠. If	there is fisc	al impact, pl	ease fully com	plete the
Fund:					
Cost Center:					
			Object Account	Subledger	Amount
Current Budgeted Revenue:					
Additional Revenue not included in	Current Budge	t:			
<b>Total Revenues:</b>				<u>-</u>	
		-			
			Object Account	Subledger	Amount
Current Budgeted Operating Expen					
Add'l Operating Expenditure not inc		nt Budget:			
Current Budgeted Capital Expenditure:					
Add'l Capital Expenditure not included in Current Budget:					
<b>Total Expenditures:</b>					
New FTEs requested:	YES	□ NO			
Future Amendment Needed:	☐ YES	□ NO			
Additional Note:					

Revised 06/2016 Page 2 of 2

# BOARD OF COUNTY COMMISSIONERS FOR ADAMS COUNTY, STATE OF COLORADO

#### RESOLUTION ADOPTING COMMISSIONERS' 2022 REORGANIZATION

BE IT RESOLVED, by the Board of County Commissioners, County of Adams, State of Colorado, that the annual reorganization of the Board of County Commissioners and various appointments and reappointments for the year 2022, be approved as follows:

# DENVER REGIONAL COUNCIL OF GOVERNMENTS (DRCOG):

Commissioner O'Dorisio

Commissioner Baca (alternate)

Staff: Public Works Deputy Director or Transportation Liaison

#### MILE HIGH FLOOD CONTROL DISTRICT:

Commissioner Baca

Commissioner O'Dorisio (alternate)

Staff: Public Works Deputy Director

# BOUNDARY CONTROL COMMISSION:

Commissioner Baca

Staff: Community & Economic Development Director or Development Services Manager

# ADAMS COUNTY REGIONAL ECONOMIC PARTNERSHIP:

**Commissioner Pinter** 

Commissioner O'Dorisio

Staff: Economic Development Manager

# E-470 AUTHORITY:

Commissioner Tedesco

Commissioner Pinter (alternate)

Staff: Public Works Director or Deputy Director

#### MAIKER HOUSING PARTNERS:

**Commissioner Henry** 

Staff: County Manager with staff support from Community and Economic Development Housing Coordinator

# ADAMS COUNTY WATER QUALITY ASSOCIATION:

Commissioner Baca

Staff: Public Health Specialist

# NORTH AREA TRANSPORTATION ALLIANCE (NATA):

Commissioner Baca

Commissioner O'Dorisio (alternate)

Staff: Public Works Director or Deputy Director

# AIRPORT COORDINATING COMMITTEE

Commissioner Henry (Chair)

Commissioner Tedesco

**Commissioner Pinter** 

Commissioner O'Dorisio

Commissioner Baca

Staff: County Manager, County Attorney with staff support from Senior Strategic Planner

# REGIONAL ECONOMIC ADVANCEMENT PARTNERSHIP

Commissioner Baca

Staff: Community and Economic Development Deputy Director

# BRIGHTON SCHOOL DISTRICT 27J CAPITAL FEES FOUNDATION

Commissioner Baca

Staff: Development Services Manager

#### CRIMINAL JUSTICE COORDINATING COMMITTEE

**Commissioner Pinter** 

Commissioner O'Dorisio (attending committees)

Staff: District Attorney's Office Appointed Staff

#### AURORA ECONOMIC DEVELOPMENT BOARD OF DIRECTORS

Commissioner Tedesco

Commissioner Baca (alternate)

Staff: Community and Economic Development Deputy Director

#### **HIGHWAY 7 COALITION**

Commissioner Baca

Staff: Public Works Director or Deputy Director or Senior Transportation Liaison

#### **PROGRESSIVE 15**

Commissioner O'Dorisio

Staff: Legislative and Government Affairs Administrator

# NORTH METRO DENVER SMALL BUSINESS DEVELOPMENT CENTER ADVISORY BOARD

**Commissioner Pinter** 

Staff: Community and Economic Development Economic Development Manager

# EAST COLORADO SMALL BUSINESS DEVELOPMENT CENTER ADVISORY COUNCIL

Max Daffron, Economic Development Manager

Staff: Community and Economic Development Economic Development Manager

# VETERANS ADVISORY COMMISSION

Commissioner Tedesco

Commissioner Henry (alternate)

Staff: Assistant to the County Manager

# AEROTROPOLIS REGIONAL TRANSIT AUTHORITY

Commissioner Tedesco

Commissioner O'Dorisio

Commissioner Pinter (alternate)

Commissioner Baca (alternate)

Staff: Deputy County Manager of Community Development and Infrastructure Services or

Deputy Budget Director

#### SOUTH PLATTE BASIN ROUNDTABLE

Commissioner Baca

Byron Fanning, Deputy County Manager

Staff: Infrastructure & Stormwater Manager

# METRO ROUNDTABLE

Commissioner O'Dorisio

Byron Fanning, Deputy County Manager

Staff: Infrastructure & Stormwater Manager

#### AURORA MENTAL HEALTH BOARD OF DIRECTORS

**Commissioner Pinter** 

Staff: Human Services Director or Deputy Director

# METRO DENVER ECONOMIC DEVELOPMENT CORP'S BOARD OF GOVERNORS

Commissioner O'Dorisio

Staff: Community and Economic Development Deputy Director

# WORLD TRADE CENTER BOARD OF DIRECTORS

**Commissioner Pinter** 

Staff: Community and Economic Development Deputy Director or Economic Development Manager

#### TRI-COUNTY HEALTH DEPARTMENT BOARD

Commissioner Pinter Staff: County Manager

# COLORADO COMMUNITIES OF CLIMATE ACTION

**Commissioner Henry** 

Commissioner Pinter (attending committees) Staff: Environmental Programs Manager

#### HISPANIC CHAMBER OF COMMERCE

Commissioner Tedesco Staff: County Manager

#### ASIAN / AMERICAN CHAMBER OF COMMERCE

Commissioner Baca Staff: County Manager

# **Additional Assignments:**

Colorado Counties, Inc. (CCI):

**Commissioner Henry** 

Commissioner Tedesco

**Commissioner Pinter** 

Commissioner O'Dorisio (Front Range District Board Member)

Commissioner Baca

Staff: Legislative and Government Affairs Administrator

# County & Commissioners Acting Together (CCAT):

Commissioner Henry

Commissioner Tedesco

Commissioner Pinter (Co-Vicechair)

Commissioner O'Dorisio

Commissioner Baca

Staff: Management Analyst

# Child Welfare Allocation Committee (CWAC):

**Commissioner Henry** 

Commissioner Tedesco

Commissioner Pinter (Front Range Region Committee Member)

Commissioner O'Dorisio

Commissioner Baca

Staff: Human Services Director

# Metro Area County Commissioners (MACC):

**Commissioner Henry** 

Commissioner Tedesco

Commissioner Pinter

Commissioner O'Dorisio

Commissioner Baca

Staff: Legislative and Government Affairs Administrator

# National Association of Counties (NACO):

Commissioner Henry

Commissioner Tedesco

Commissioner Pinter

Commissioner O'Dorisio

Commissioner Baca

Staff: Legislative and Government Affairs Administrator

Commerce City Urban Renewal Authority Commissioner Tedesco Staff: Community and Economic Development Director or Deputy Director

Aurora Urban Renewal Authority Commissioner Baca Staff: Community and Economic Development Director or Deputy Director

Adams County Council of Governments (ADCOG):
Commissioner Henry
Commissioner Tedesco
Commissioner Pinter
Commissioner O'Dorisio
Commissioner Baca
Staff: Assistant to the County Manager

ADCOG Transportation Committee Staff: Transportation Liaison



#### PUBLIC HEARING AGENDA ITEM

CLIDIECT	A 1 C	1 N / 1/ TT	A A	1 '4 4 1	1 1 1 1	α .

**SUBJECT:** Adams County Multi-Use Arena Architectural and Design Services

FROM: Alisha Reis, Interim County Manager

**DATE OF PUBLIC HEARING:** February 1, 2022

Byron Fanning, Interim Deputy County Manager Nancy Duncan, Budget & Finance Director

Jennifer Tierney Hammer, Procurement & Contracts Manager

AGENCY/DEPARTMENT: Facilities and Fleet Management Department, Parks and Open Space

Department

**HEARD AT STUDY SESSION ON:** October 19, 2021

**AUTHORIZATION TO MOVE FORWARD:** ☐ YES ☐ NO

**RECOMMENDED ACTION:** That the Board of County Commissioners approves Task Order Two to the Master Agreement with Populous, Inc., for Architectural and Design Services for the Adams County Multi-Use Arena at the Riverdale Regional Park.

#### **BACKGROUND**:

A request for proposal was solicited to the five architectural firms that have been awarded master contracts for Professional Design Services for the Riverdale Regional Park and other Adams County Park locations. All five firms that have been awarded master contracts submitted proposals for the multi-use arena. An evaluation team, made up of the Parks and Open Space department and Facilities department, individually scored each proposal based on the following criteria:

- professionalism.
- understanding of the project,
- general project experience,
- similar project experience,
- design team,
- general items,
- fee proposal.

After a thorough evaluation, Populous, Inc., was deemed the most responsive and responsible proposer and was awarded Task Order One for Programming, to establish design criteria and performance requirements.

Task Order Two, the Concept Design phase will provide architectural plans, renderings, feasibility study, and a cost estimate. Additional services will be required for construction documents and construction administration. The Agreement breaks down as follows:

#5600946 1/22/2020 Page 1 of 3

The Agreement breaks down as follows:

Agreement	Project	Date Approved	Amount
Master Agreement	On Call Design Services	June 16, 2021	
Task Order 1	Programming	November 2, 2021	\$ 157,000.00
Task Order 2	Concept Design	February 1, 2022	\$ 248,770.00
		Proposed Project Total	\$ 405,770.00

The recommendation is to approve Task Order Two with Populous, Inc., for additional services for the Adams County Multi-Use Arena in the amount of \$248,770.00, for a total not to exceed amount of

\$405,770.00.	,		
AGENCIES, DEPARTMENTS OR OTHER OFFICES INV	OLVED:		
Facilities and Fleet Management Department Parks and Open Space Department			
ATTACHED DOCUMENTS:			
Resolution			
FISCAL IMPACT:			
Please check if there is no fiscal impact . If there is fiscal imbelow.	npact, please fu	ally complete the	esection
Fund: 00004			
Cost Center: 3098			
	Object Account	Subledger	Amount
Current Budgeted Revenue:		Subledger	Amount
Current Budgeted Revenue:  Additional Revenue not included in Current Budget:		Subledger	Amount
		Subledger	Amount
Additional Revenue not included in Current Budget:		Subledger	Amount
Additional Revenue not included in Current Budget:	Account	Subledger	Amount
Additional Revenue not included in Current Budget:		Subledger  Subledger	Amount
Additional Revenue not included in Current Budget:  Total Revenues:  Current Budgeted Operating Expenditure:	Account		
Additional Revenue not included in Current Budget:  Total Revenues:  Current Budgeted Operating Expenditure:  Add'l Operating Expenditure not included in Current Budget:	Account		
Additional Revenue not included in Current Budget:  Total Revenues:  Current Budgeted Operating Expenditure:  Add'l Operating Expenditure not included in Current Budget:	Account		
Additional Revenue not included in Current Budget:  Total Revenues:  Current Budgeted Operating Expenditure:	Account  Object Account	Subledger	Amount
Additional Revenue not included in Current Budget:  Total Revenues:  Current Budgeted Operating Expenditure:  Add'l Operating Expenditure not included in Current Budget:	Account  Object Account	Subledger	Amount
Additional Revenue not included in Current Budget:  Total Revenues:  Current Budgeted Operating Expenditure:  Add'l Operating Expenditure not included in Current Budget:  Current Budgeted Capital Expenditure:  Add'l Capital Expenditure not included in Current Budget:	Account  Object Account	Subledger	Amount
Additional Revenue not included in Current Budget:  Total Revenues:  Current Budgeted Operating Expenditure:  Add'l Operating Expenditure not included in Current Budget:  Current Budgeted Capital Expenditure:  Add'l Capital Expenditure not included in Current Budget:  Total Expenditures:	Account  Object Account	Subledger	Amount
Additional Revenue not included in Current Budget:  Total Revenues:  Current Budgeted Operating Expenditure:  Add'l Operating Expenditure not included in Current Budget:  Current Budgeted Capital Expenditure:  Add'l Capital Expenditure not included in Current Budget:	Account  Object Account	Subledger	Amount

Current Budgeted Capital Expenditure.			9033	30982202	3,000,00
Add'l Capital Expenditure not included in Current Budget:					
Total Expenditures:					
<b>New FTEs requested:</b>	☐ YES	$\boxtimes$ NO			
Future Amendment Needed:	$\boxtimes$ YES	∐ NO			
#5600946 1/22/2020					Page 2 of 3

# **Additional Note:**

#5600946 1/22/2020 Page 3 of 3

# BOARD OF COUNTY COMMISSIONERS FOR ADAMS COUNTY, STATE OF COLORADO

RESOLUTION APPROVING TASK ORDER TWO TO THE AGREEMENT BETWEEN ADAMS COUNTY AND POPULOUS, INC., IN THE AMOUNT OF \$248,770.00 FOR ARCHITECTURAL AND DESIGN SERVICES FOR THE ADAMS COUNTY MULTI-USE ARENA AT THE RIVERDALE REGIONAL PARK

WHEREAS, a Master Agreement was awarded to Populous, Inc., on June 16, 2021, for On-Call Professional Design Services for the Riverdale Regional Park and Other Adams County Park Locations; and,

WHEREAS, on November 2, 2021, Adams County approved the award and issued Task Order One in the amount of \$157,000.00 to Populous, Inc., to provide Programming of Architectural and Design Services for the Adams County Multi-Use Arena at the Riverdale Regional Park; and,

WHEREAS, Populous, Inc., agrees to provide Concept Design Services within Task Order Two for the Adams County Multi-Use Arena at the Riverdale Regional Park project in the amount of \$248,770.00, for a total not to exceed agreement amount of \$405,770.00.

NOW, THEREFORE, BE IT RESOLVED, by the Board of County Commissioners, County of Adams, State of Colorado, that Task Order Two to the Agreement between Adams County and Populous, Inc., in the amount of \$248,770.00, for Concept Design Services for the Adams County Multi-Use Arena at the Riverdale Regional Park is hereby approved.

BE IT FURTHER RESOLVED that the Chair is hereby authorized to sign Task Order Two to the Agreement with Populous, Inc., on behalf of Adams County, after negotiation and approval as to form is completed by the County Attorney's Office.

Community & Economic Development Department www.adcogov.org



4430 South Adams County Parkway 1st Floor, Suite W2000B Brighton, CO 80601-8218

PHONE 720.523.6880 FAX 720.523.6967 EMAIL: epermitcenter@adcogov.org

To: Adams County Board of County Commissioners

From: J. Gregory Barnes, Planner III Potomac Boat & RV Storage

Date: January 14, 2022

A conditional use permit application for Potomac Boat & RV Storage was granted a continuance by the Planning Commission on January 13, 2022. In order to process the conditional use permit in accordance with the Adams County Development Standards, this conditional use permit cannot be heard before the Board of County Commissioners until the Planning Commission has heard the case. The application is scheduled for public hearing before the Board of County Commissioners on February 1, 2022, and at that meeting staff is recommending that the Board of County Commissioners grant a continuance of this case to the March 1, 2022 agenda to ensure legal processing of this application.

# Potomac Boat & RV Storage

RCU2020-00036

Community & Economic Development Department February 1, 2022

Presented by: Greg Barnes, Planner, III



# Staff Recommendation

RCU2020-00036 Potomac Boat & RV Storage

- Planning Commission hearing scheduled for February 10, 2022
- Applicant has continued to work with staff to better reflect the County's Development Standards & Regulations

**Continuance** of the conditional use permit to the Board of County Commissioners agenda at 6:00 p.m. on March 1, 2022.





# COMMUNITY AND ECONOMIC DEVELOPMENT DEPARTMENT

# CASE NO.: PLT2021-00020 CASE NAME: BERKELEY HILLS, FILING NO. 2

#### TABLE OF CONTENTS

# **EXHIBIT 1 – BoCC Staff Report**

# **EXHIBIT 2- Maps**

- 2.1 Aerial Map
- 2.2 Zoning Map
- 2.3 Future Land Use Map
- 2.4 Simple Map

# **EXHIBIT 3- Applicant Information**

- 3.1 Applicant Written Explanation
- 3.2 Applicant Preliminary Plat

#### **EXHIBIT 4- Referral Comments**

- 4.1 Referral Comments (Adams County)
- 4.2 Referral Comments (Colorado Department of Transportation)
- 4.3 Referral Comments (Colorado Division of Water Resources)
- 4.4 Referral Comments (Colorado Geologic Survey)
- 4.5 Referral Comments (Denver Water)
- 4.6 Referral Comments (Lumen)
- 4.7 Referral Comments (Regional Transportation District)
- 4.8 Referral Comments (Tri-County Health Department)
- 4.9 Referral Comments (Xcel Energy)

#### **EXHIBIT 5- Citizen Comments**

- 5.1 Public Comments (Dionisio)
- 5.2 Public Comments (Gonzalez)
- 5.3 Public Comments (Jett)
- 5.4 Public Comments (Marshall)

#### **EXHIBIT 6- Associated Case Materials**

- 6.1 Request for Comments
- 6.2 Public Hearing Notification
- 6.3 Newspaper Publication
- 6.4 Referral Agency Labels
- 6.5 Property Owner Notification
- 6.6 Certificate of Posting



# COMMUNITY AND ECONOMIC DEVELOPMENT DEPARTMENT STAFF REPORT

# **Board of County Commissioners**

**February 1, 2022** 

Case #: PLT2021-00020	CASE NAME: Berkeley Hills, Filing No. 2
Owner's Name:	Darrin & Kelly Goebel
Applicant's Name:	redT Homes
Applicant's Address:	1335 S. Inca St., Denver, CO 80223
Location of Requests:	Directly North of 2551 W. 52 <sup>nd</sup> Avenue
Nature of Requests:	<ol> <li>Major Subdivision Preliminary Plat to create 6 lots and 1 tract;</li> <li>Waiver from Subdivision Design Standards to allow lots with that have a lot depth-to-width ratio greater than 3:1</li> </ol>
Zone District:	Residential-2 (R-2)
Site Size:	0.59 ac. / 31,545 sq. ft.
Proposed Uses:	Two-Family Residential (Duplex)
Existing Use:	Vacant
Hearing Date(s):	PC: January 13, 2022 / 6:00 p.m.
	BoCC: February 1, 2022 / 9:30 a.m.
Report Date:	January 14, 2022
Case Manager:	Greg Barnes
Recommendation:	APPROVAL of the Preliminary Plat with 12 Findings-of-Fact and 8 Notes

#### **SUMMARY OF PREVIOUS APPLICATIONS**

On June 24, 1925, the Berkeley Hills Subdivision was approved by Adams County. The subject property is in the southeastern corner of the original subdivision. On February 18, 2021, the Adams County Community and Economic Development Department approved a plat correction for this subdivision to shift the southern lot line to make the line perpendicular to Columbine Street.

#### **SUMMARY OF APPLICATION**

#### **Background:**

The applicant, redT Homes, is requesting a major subdivision preliminary plat for the proposed second filing of the Berkeley Hills subdivision. The preliminary plat consists of six residential lots and one associated non-residential tract. The overall subdivision filing is intended for three residential duplex structures; with each of the six lots containing a dwelling unit. Several of the

lots are proposed to have a greater lot depth-to-width ratio of 3:1, as a result of this configuration, a waiver from subdivision design standards is also being requested by the applicant.

#### **Site Characteristics:**

The subject site is located 350 feet north-northeast of the intersection of Columbine Street and West 52<sup>nd</sup> Avenue. The subject property is 0.72 acres (approximately 31,500 square feet) and is currently undeveloped. The site is triangularly shaped, which results in the northernmost lot having a lot depth of 72 feet and the southernmost lot having a lot depth of 165 feet. Columbine Street, abutting the site to the west, provides direct access to the development. The triangular shape of the overall site makes the waiver from design standards necessary for this site.

# **Development Standards and Regulations Requirements**

#### Preliminary Plat for Major Subdivision:

Per Section 2-02-19-03-05 of the County's Development Standards and Regulations, approval of a preliminary plat must conform to specific criteria of approval. These standards include conformance to the County's Comprehensive Plan, consistency with the County's lot dimensional standards for the associated zone district, evidence of adequate water and sewer supply, adequate drainage improvements, adequate public infrastructure, and compatibility with the surrounding area. Additionally, all lots created by a subdivision shall have access to a County-maintained right-of-way.

The proposed preliminary plat conforms to the criteria for approval for a preliminary plat. The property is located within the Residential-2 (R-2) zone district which for duplex development requires a minimum of 3,500 square feet per dwelling unit and a minimum lot width of 35 feet per dwelling unit. The proposed preliminary plat conforms to the minimum dimensional standards for duplex lots in the R-2 zone district. The proposed subdivision lots will be served by the Berkeley Sanitation District and Denver Water. Additionally, all of the proposed lots will have access to Columbine Street.

#### Waiver from Subdivision Design Standards:

The Adams County Development Standards and Regulations regulates the depth-to-width ratio for new subdivisions. Section 5-03-03-05 of these standards identifies that new subdivisions shall not create lots where the lot depth is three times greater than the lot width.

Per Section 2-02-17-05 of the County's Development Standards and Regulations, approval of a waiver from subdivision design standards must conform to specific criteria of approval. These standards include whether there are practical difficulties or extraordinary hardships that preclude full conformance with the regulations. The subject property would be unable to provide a site design that conforms with the County's lot depth-to-width standards without the construction of an unnecessary private tract or stub road.

# **Adams County Comprehensive Plan:**

The Adams County Comprehensive Plan designates this area as Urban Residential, allowing a variety of housing types at higher urban densities in locations that are readily accessible to urban services and transportation. Overall, the subject request for six dwellings on a 0.72-acre site created a density of eight dwelling units per acre, which is a density consistent with the goals for the future land use designation. The development will be connected to surrounding road network system, with access to major streets. The request is consistent with the goals of the Comprehensive Plan to provide higher density housing near urban services and transportation. Additionally, areas surrounding the subject site are also designated as Urban Residential future land use in the Comprehensive Plan.

The Adams County Balanced Housing Plan includes the goals of improving and supporting housing opportunities for all residents in Adams County, fostering an environment that promotes balanced housing, and integrating development practices that increase diversity in housing stock. The proposed use of the property duplexes is consistent with the future land use designation, and the proposed rezoning promotes the goals of the Balanced Housing Plan.

**Surrounding Zoning Designations and Existing Use Activity:** 

Northwest	North	Northeast
R-2	R-2	C-0
Single-Family Residential	Single-Family Residential	Office
West	Subject Property	East
R-2	R-2	C-0
Multi-Family Residential	Two-Family Residential	Office
Southwest	South	Southeast
R-2	R-2	C-0
Single-Family Residential	Single-Family Residential	Office

#### **Compatibility with the Surrounding Land Uses:**

The surrounding properties are mostly developed with single-family residential uses to the north and south. A multi-family use is located directly to the west of the site. To the east of the subject property is an office use. The request for six two-family dwellings is compatible with existing development in the surrounding area and the County's future land use designation of Urban Residential. The overall density of the proposed subdivision is consistent with zone district and future land use designations.

#### **PLANNING COMMISSION:**

A public hearing was held on January 13, 2022, before the Planning Commission regarding the preliminary plat application. The applicant's representative was present at the hearing and provided additional information regarding the proposed development. No members of the public were present to speak during the public hearing. The Planning Commission voted unanimously (7-0) to recommend approval of the preliminary plat application. The waiver from subdivision design standards application is not subject to a hearing before the Planning Commission.

#### **Staff Recommendations:**

Based upon the applications, the criteria for approval of the preliminary plat and waiver from subdivision design standards, and recent site visit, staff recommends approval of these requests with 12 findings-of-fact and 8 notes.

#### RECOMMENDED FINDINGS-OF-FACT

- 1. The preliminary plat is consistent with the Adams County Comprehensive Plan and any available area plan.
- 2. The preliminary plat is consistent with the purposes of these standards and regulations.
- 3. The preliminary plat is in conformance with the subdivision design standards and any approved sketch plan.
- 4. The applicant has provided evidence that a sufficient water supply has been acquired in terms of quantity, quality, and dependability for the type of subdivision proposed, as determined in accordance with the standards set forth in the water supply standards.
- 5. The applicant has provided evidence that a public sewage disposal system has been established and, if other methods of sewage disposal are proposed, adequate evidence indicating that such system complies with state and local laws and regulations.
- 6. The applicant has provided evidence to show all areas of the proposed subdivision, which may involve soil or topographical conditions presenting hazards or requiring special precautions, have been identified by the applicant and the proposed uses of these areas are compatible with such conditions.
- 7. The applicant has provided evidence that adequate drainage improvements comply with these standards and regulations.
- 8. The overall density of development within the proposed subdivision conforms to the zone district density allowances.
- 9. The proposed subdivision is compatible with the surrounding area, harmonious with the character of the neighborhood, not detrimental to the immediate area, not detrimental to the future development of the area, and not detrimental to the health, safety, or welfare of the inhabitants of the area and the County. The proposed subdivision has established an adequate level of compatibility by:
  - a. Incorporating natural physical features into the development design and providing sufficient open spaces considering the type and intensity of use;
  - b. Incorporating site planning techniques to foster the implementation of the County's plans, and encourage a land use pattern to support a balanced transportation system, including auto, bike, and pedestrian traffic, public or mass transit, and the cost-effective delivery of other services consistent with adopted plans, policies and regulations of the County;
  - c. Incorporating physical design features in the subdivision to provide a transition between the project and adjacent land uses through the provision of an attractive entryway, edges along public streets, architectural design, and appropriate height and bulk restrictions on structures:
  - d. Incorporating identified environmentally sensitive areas, including but not limited to, wetlands and wildlife corridors, into the project design; and
  - e. Incorporating public facilities or infrastructure, or cash-in-lieu, reasonably related to the proposed subdivision so the proposed subdivision will not negatively impact the levels of service of the County services and facilities.

- 10. Extraordinary hardships or practical difficulties result from strict compliance with these standards and regulations.
- 11. The purpose of these standards and regulations are served to a greater extent by the alternative proposal.
- 12. The waiver does not have the effect of nullifying the purpose of these standards and regulations.

#### **Recommended Notes to the Applicant:**

- 1. The preliminary plat approval shall expire on February 1, 2024, if a final plat application is not submitted to the Adams County Community and Economic Development Department.
- 2. The applicant shall comply with all building, zoning, fire, engineering, and health codes and regulations during the development of the subject site.
- 3. The applicant is required to obtain a separate grading permit prior to importing any amount of inert fill material onto the subject property, which includes demonstrating the fill material meets the definition of inert fill material.
- 4. The applicant shall submit to the Adams County Community and Economic Development Department a final drainage analysis and report for review and approval with any application for a final plat.
- 5. The applicant shall submit to the Adams County Community and Economic Development Department a final traffic impact study for review and approval with any application for a final plat.
- 6. A Subdivision Improvements Agreement and collateral shall be submitted with the final plat application.
- 7. A public land dedication fee for parks and schools shall be paid to Adams County prior to final plat approval. This fee shall be determined by the fee structure specified in Section 5-05 of the Adams County Development Standards and Regulations.
- 8. All utilities shall be located underground pursuant to the Adams County Development Standards and Regulations.

#### **PUBLIC COMMENTS**

Notifications Sent	Comments Received
680	4

All property owners and occupants within 1,000 feet of the subject property were notified of the request. As of writing this report, staff has received responses from four different parties. Two comments were in support of the request and two comments were in opposition to the request. The concerns that were identified in these letters included: undesirability of increased density, lack of parking, and the potential for increased crime. These letters have been provided in the packet (see Exhibit 5).

#### **COUNTY AGENCY COMMENTS**

Adams County staff reviewed the subject request and determined the proposed preliminary plat complies with the criteria for approval for preliminary plat applications, as well as the subdivision design standards outlined in Section 5-03 of the Development Standards and Regulations. All lot configurations proposed conforms to lot dimensions in the R-2 zone district.

Evidence of the ability to provide adequate water and sewer facilities have been provided with the application.

#### REFERRAL AGENCY COMMENTS

There have been no objections from referral agents regarding this application.

# **Responding with Concerns:**

None

# **Responding without Concerns:**

Colorado Department of Transportation

Colorado Division of Water Resources

Colorado Geologic Survey

Denver Water

Lumen

Public Service Company of Colorado dba Xcel Energy

Regional Transportation District

Tri-County Health Department

# Notified but not Responding / Considered a Favorable Response:

Adams County Fire

Adams County Sheriff

Berkeley Neighborhood Association

Berkeley Sanitation District

Colorado Division of Parks & Wildlife

Comcast

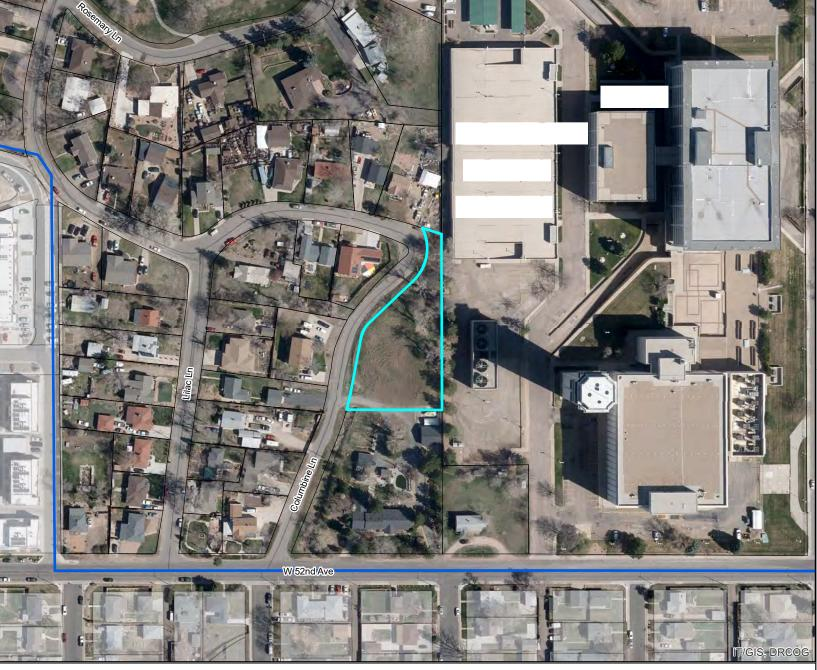
Metro Wastewater Reclamation District

North Lincoln Water & Sanitation District

Northridge Estates at Gold Run HOA

US Postal Service

Westminster School District #50



Berkeley Hills, Filing 2 Preliminary Plat PLT2021-00020

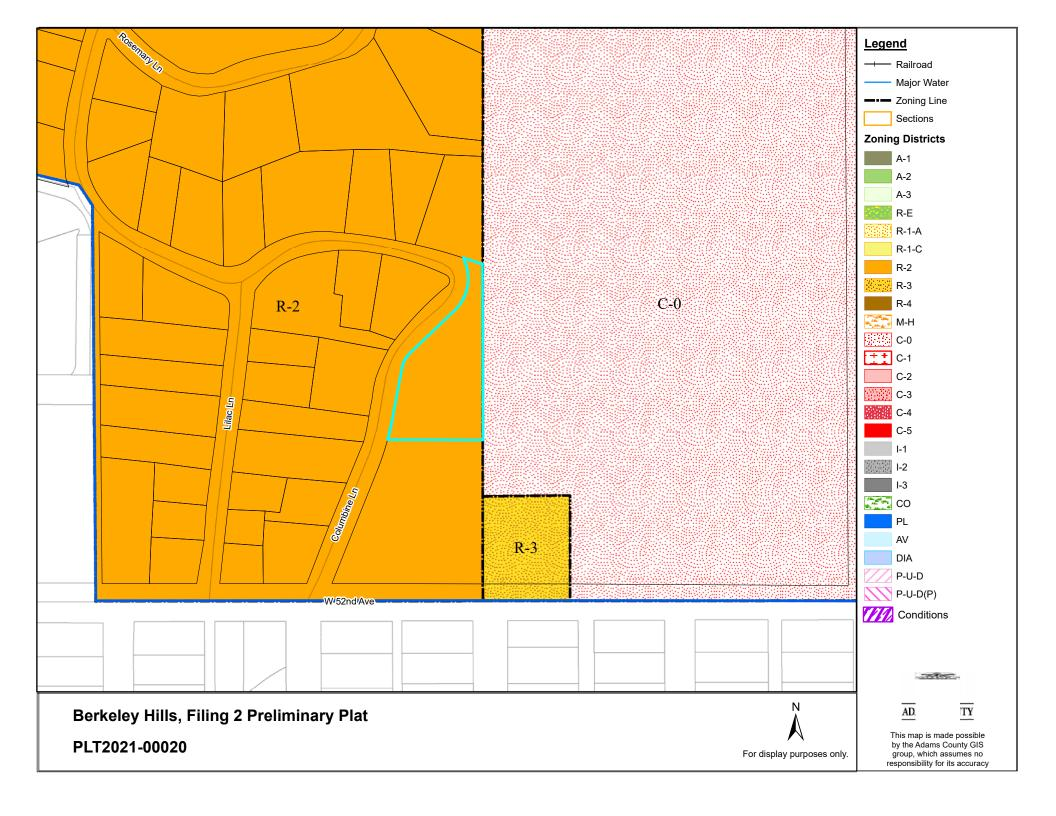
N For display purposes only. 

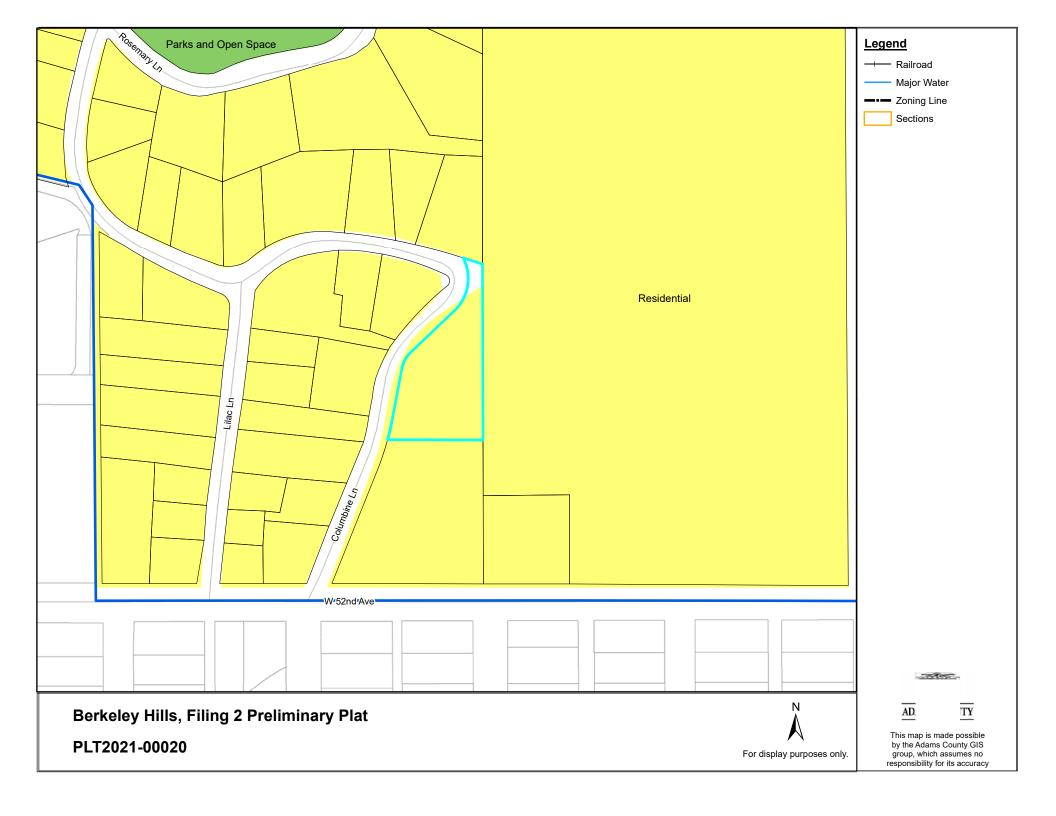
Legend

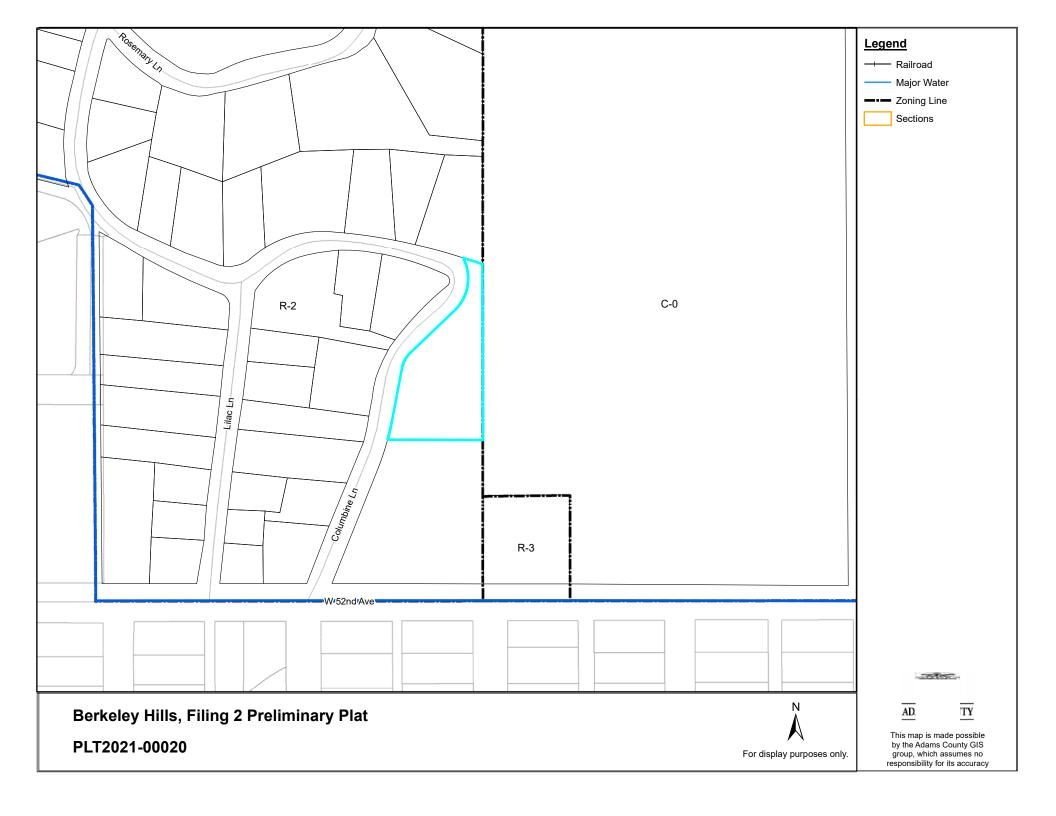
Major Water
Zoning Line
Sections



This map is made possible by the Adams County GIS group, which assumes no responsibility for its accuracy









# Written Description: Columbine Lane Major Subdivision BERKELEY HILLS FILING NO. 2 MAJOR SUBDIVISION

We are seeking a Major Subdivision for the northern lot located at 2551 W 52<sup>nd</sup> Avenue, with the legal description: LOT 2, BERKELEY HILLS - PLAT CORRECTION NO. 1. The lot is currently vacant land and is zoned R-2. The site is approximately 33,364 square feet. Through the Major Subdivision process, we seek to subdivide the current parcel into three lots, each of which will contain a duplex with attached garages, for a total of six units. The subdivision will also include a tract which will contain drainage and detention areas, to be collectively owned and maintained by the duplex owners.

# CASE NO: PLT2021-00009

# OWNERSHIP CERTIFICATE

KNOW ALL MEN BY THESE PRESENTS THAT KELLY C. GOEBEL, BEING THE SOLE OWNER OF THE FOLLOWING DESCRIBED TRACT OF LAND:

A PARCEL OF LAND BEING A PART OF THE NORTHEAST 1/4 OF SECTION 17, TOWNSHIP 3 SOUTH, RANGE 68 WEST OF THE 6TH PRINCIPAL MERIDIAN, BEING LOT 2, BERKELEY HILLS - PLAT CORRECTION NO. 1 (REC. #2021000020032), COUNTY OF ADAMS, STATE OF COLORADO, ALSO BEING MORE PARTICULARLY DESCRIBED AS FOLLOWS:

COMMENCING AT THE EAST 1/4 CORNER OF SAID SECTION 17; THENCE ON THE SOUTH LINE OF THE SOUTHEAST 1/4 OF THE NORTHEAST 1/4 OF SAID SECTION 17, S89°57'58"W, A DISTANCE OF 659.00 FEET; THENCE ON THE EAST LINE OF SAID BERKELEY HILLS - PLAT CORRECTION NO. 1 AND THAT LINE EXTENDED, N00°23'30"W, A DISTANCE OF 280.00 FEET TO THE POINT OF BEGINNING, ALSO BEING THE SOUTHEAST CORNER OF SAID LOT 2. BERKLEY HILLS - PLAT CORRECTION NO. 1: THENCE ON THE BOUNDARY OF SAID LOT 2 THE FOLLOWING EIGHT COURSES:

- 1) S89°57'58"W, A DISTANCE OF 165.35 FEET:
- 2) A DISTANCE OF 35.66 FEET ON A NON-TANGENT CURVE TO THE LEFT HAVING A RADIUS OF 471.43 FEET, A DELTA OF 04°20'02", A CHORD BEARING N12°39'42"W AND A CHORD LENGTH OF 35.65 FEET:
- 3) N10°29'41"E, A DISTANCE OF 91.21 FEET;
- 4) A DISTANCE OF 30.33 FEET ON A TANGENT CURVE TO THE RIGHT HAVING A RADIUS OF 49.00 FEET, A DELTA OF 35°27'36", A CHORD BEARING N28°13'29"E AND A CHORD LENGTH OF 29.84 FEET;
- 5) N45°57'17"E, A DISTANCE OF 106.26 FEET;
- 6) A DISTANCE OF 99.46 FEET ON A TANGENT CURVE TO THE LEFT WHICH HAS A RADIUS OF 77.55 FEET, A DELTA OF 73°29'09", A CHORD BEARING N09°12'42"E AND A CHORD LENGTH OF 92.78 FEET
- 7) S72°32'15"E, A DISTANCE OF 35.11 FEET;
- 8) S00°23'30"E, A DISTANCE OF 305.60 FEET TO THE POINT OF BEGINNING:

SAID PARCEL CONTAINS 31,545 SQUARE FEET OR 0.59 ACRES, MORE OR LESS.

HAS BY THESE PRESENTS LAID OUT AND PLATTED THE SAME INTO LOTS AND EASEMENTS AS SHOWN ON THIS PLAT UNDER THE NAME AND STYLE OF BERKELEY HILLS FILING NO. 2 MAJOR SUBDIVISION -PRELIMINARY PLAT.

THE UNDERSIGNED DOES HEREBY DEDICATE, GRANT AND CONVEY TO ADAMS COUNTY THOSE PUBLIC EASEMENTS AS SHOWN ON THE PLAT; AND FURTHER RESTRICTIONS THE USE OF ALL PUBLIC EASEMENT TO ADAMS COUNTY AND/OR ITS ASSIGNS, PROVIDED HOWEVER, THAT THE SOLE RIGHT AND AUTHORITY TO RELEASE OR QUITCLAIM ALL OR ANY SUCH PUBLIC EASEMENTS SHALL REMAIN EXCLUSIVELY VESTED IN ADAMS COUNTY. TRACT A IS HEREBY DEDICATED TO ADAMS COUNTY FOR PUBLIC USE.

KELLY C. GOEBEL
ACKNOWLEDGMENT
COUNTY OF )
) SS STATE OF )
THE FOREGOING PLAT AND DEDICATION WAS ACKNOWLEDGED BEFORE ME THIS DAY OF
, 2021
BY: KELLY C. GOEBEL
NOTARY PUBLIC
MY COMMISSION EXPIRES

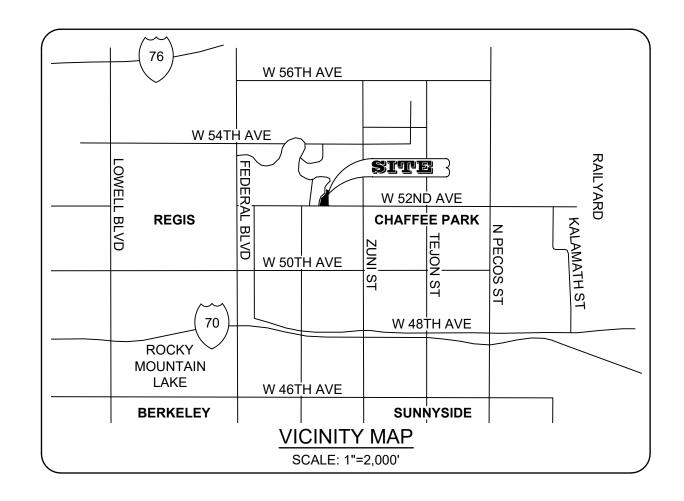
# FLOODPLAIN NOTE

THE PROPERTY DESCRIBED ON THIS SURVEY DOES NOT LIE WITHIN A SPECIAL FLOOD HAZARD AREA ("SFHA") AS DEFINED BY THE FEDERAL EMERGENCY MANAGEMENT AGENCY; THE PROPERTY LIES WITHIN ZONE X OF THE FLOOD INSURANCE RATE MAP IDENTIFIED AS MAP NUMBER 08001C0592H BEARING AN EFFECTIVE DATE OF MARCH 5, 2007.

A SUBDIVISION OF LOT 2, BERKELEY HILLS - PLAT CORRECTION NO. 1, LOCATED IN THE NORTHEAST 1/4 OF SECTION 17, TOWNSHIP 3 SOUTH, RANGE 68 WEST OF THE 6TH P.M., COUNTY OF ADAMS, STATE OF COLORADO SHEET 1 OF 2

BERKELEY HILLS FILING NO. 2

MAJOR SUBDIVISION - PRELIMINARY PLAT



# ADAMS COUNTY STANDARD NOTES

- 1. THE PURPOSE OF THIS MAJOR SUBDIVISION IS TO DIVIDE LOT 2 BERKELEY HILLS PLAT CORRECTION NO. 1 INTO 6 LOTS AND A TRACT AS SHOWN HEREON.
- 2. ALL GENERAL NOTES, DEDICATIONS AND PLAT RESTRICTIONS AS SHOWN ON THE PLAT OF BERKELEY HILLS PLAT CORRECTION NO. 1 AS RECORDED AT RECEPTION #2021000020032 AND THE PLAT OF BERKELEY HILLS AS RECORDED IN BOOK 3 AT PAGE 50, BOTH IN THE RECORDS OF THE ADAMS COUNTY CLERK AND RECORDER, SHALL APPLY UNLESS SPECIFICALLY AMENDED AND SUPERSEDED HEREBY.
- 3. THE LEGAL DESCRIPTION SHOWN ON THIS PLAT WAS PREPARED BY AMY L. BACHER, UNDER THE DIRECT SUPERVISION OF ROBERT E. HARRIS, PLS 37601, FOR AND ON BEHALF OF GILLIANS LAND CONSULTANTS.
- 4. FIELD WORK FOR THIS PLAT WAS COMPLETED ON 11/30/2020.
- 5. DISTANCE SHOWN ON THIS PLAT ARE EXPRESSED IN U.S. SURVEY FEET AND DECIMALS THEREOF. A U.S. SURVEY FOOT IS DEFINED AS EXACTLY 1200/3937 METERS...
- 6. TRACT A WILL BE OWNED AND MAINTAIND BY THE HOME OWNER'S ASSOCIATION.

NOTE: THE STORM WATER FACILITIES PROPOSED WITHIN TRACT A SHALL BE CONSTRUCTED AND MAINTAINED BY THE OWNER OF SUCH TRACTS AND SUBSEQUENT OWNERS. HEIRS AND ASSIGNS. IN THE EVENT THAT SAID CONSTRUCTION AND MAINTENANCE IS NOT PERFORMED BY SAID OWNER. ADAMS COUNTY SHALL HAVE THE RIGHT TO ENTER SUCH AREA AND PERFORM THE NECESSARY WORK, THE COST OF WHICH, SAID OWNER, HEIRS, SUCCESSORS AND ASSIGNS AGREES TO PAY UPON BILLING.

- 7. STORM DRAINAGE FACILITIES STATEMENT: THE POLICY OF THE COUNTY REQUIRES THAT MAINTENANCE ACCESS SHALL BE PROVIDED TO ALL STORM DRAINAGE FACILITIES TO ASSURE CONTINUOUS OPERATIONAL CAPABILITY OF THE SYSTEM. THE PROPERTY OWNERS SHALL BE RESPONSIBLE FOR THE MAINTENANCE OF ALL DRAINAGE FACILITIES INCLUDING INLETS, PIPES, CULVERTS, CHANNELS, DITCHES, HYDRAULIC STRUCTURES, AND DETENTION BASINS LOCATED ON THEIR LAND UNLESS MODIFIED BY THE SUBDIVISION DEVELOPMENT AGREEMENT. SHOULD THE OWNER FAIL TO MAINTAIN SAID FACILITIES, THE COUNTY SHALL HAVE THE RIGHT TO ENTER SAID LAND FOR THE SOLE PURPOSE OF OPERATIONS AND MAINTENANCE. ALL SUCH MAINTENANCE COST WILL BE ASSESSED TO THE PROPERTY OWNERS.
- SIX-FOOT (6') WIDE UTILITY EASEMENTS ARE HEREBY DEDICATED ON PRIVATE PROPERTY ADJACENT TO THE FRONT LOT LINES OF EACH LOT IN THE SUBDIVISION. IN ADDITION, EIGHT-FOOT (8') WIDE DRY UTILITY EASEMENTS ARE HEREBY DEDICATED AROUND THE PERIMETER OF TRACTS. PARCELS AND/OR OPEN SPACE AREAS. THESE EASEMENTS ARE DEDICATED TO ADAMS COUNTY FOR THE BENEFIT OF THE APPLICABLE UTILITY PROVIDERS FOR THE INSTALLATION, MAINTENANCE, AND REPLACEMENT OF UTILITIES, UTILITY EASEMENTS SHALL ALSO BE GRANTED WITHIN ANY ACCESS EASEMENTS AND PRIVATE STREETS IN THE SUBDIVISION. PERMANENT STRUCTURES, IMPROVEMENTS, OBJECTS, BUILDINGS, WELLS, WATER METERS AND OTHER OBJECTS THAT MAY INTERFERE WITH THE UTILITY FACILITIES OR USE THEREOF (INTERFERING OBJECTS) SHALL NOT BE PERMITTED WITHIN SAID UTILITY EASEMENTS AND THE UTILITY PROVIDERS, AS GRANTEES, MAY REMOVE ANY INTERFERING OBJECTS AT NO COST TO SUCH GRANTEES, INCLUDING, WITHOUT LIMITATION, VEGETATION.

REFER TO THE OF	PERATION AND MAINTENANCE MANUAL RECORDED	AT RECEPTION
NO	FOR ADDITIONAL DRAINAGE GUIDELINES	

# SURVEYOR'S NOTES

- 1. NOTICE: ACCORDING TO COLORADO LAW, YOU MUST COMMENCE ANY LEGAL ACTION BASED UPON ANY DEFECT IN THIS SURVEY WITHIN THREE YEARS AFTER YOU FIRST DISCOVER SUCH DEFECT. IN NO EVENT, MAY ANY ACTION BASED UPON ANY DEFECT IN THIS SURVEY BE COMMENCED MORE THAN TEN YEARS FROM THE DATE OF CERTIFICATION SHOWN HEREON.
- 2. ANY PERSON WHO KNOWINGLY REMOVES, ALTERS OR DEFACES ANY PUBLIC LAND SURVEY MONUMENT OR LAND BOUNDARY MONUMENT OR ACCESSORY, COMMITS A CLASS TWO (2) MISDEMEANOR PURSUANT TO STATE STATUTE 18-4-508, C.R.S.
- 3. BASIS OF BEARING THE SOUTH LINE OF THE EAST 1/2 OF THE NORTHEAST 1/4 OF SECTION 17, TOWNSHIP 3 SOUTH, RANGE 68 WEST OF THE 6TH P.M. IS ASSUMED TO BEAR S89°57'58"W, AS SHOWN HEREON.
- 4. THIS SURVEY DOES NOT CONSTITUTE A TITLE SEARCH BY GILLIANS LAND CONSULTANTS TO DETERMINE OWNERSHIP OR EASEMENTS OF RECORD, RIGHT OF WAY, AND TITLE OF RECORD. GILLIANS LAND CONSULTANTS RELIED UPON FIDELITY NATIONAL TITLE COMPANY ORDER NO. F0684120-141-LF3, EFFECTIVE DATE SEPTEMBER 25, 2020 FOR THIS INFORMATION.

# PLANNING COMMISSION APPROVAL

APPROVED BY ADAMS COUNTY PLA	NNING COMMISSION THIS
DAY OF	A.D. 2021.
	<del></del>
CHAIR	

# **BOARD OF COUNTY COMMISSIONERS' APPROVAL**

APPROVED E	BY ADAMS COUNTY	BOARD OF COUNTY COMMISSIONERS
THIS	DAY OF	A.D. 2021.

CHAIR

# SURVEYOR'S CERTIFICATE

I, ROBERT E HARRIS, A PROFESSIONAL LAND SURVEYOR IN THE STATE OF COLORADO, DO HEREBY CERTIFY THAT THE SURVEY REPRESENTED BY THIS PLAT WAS MADE BY ME OR UNDER MY DIRECT SUPERVISION, AND THIS PLAT ACCURATELY REPRESENTS SAID SURVEY TO THE BEST OF MY KNOWLEDGE AND BELIEF. THIS SURVEY DOES NOT CONSTITUTE A TITLE SEARCH BY ME TO DETERMINE OWNERSHIP.

> ROBERT E. HARRIS COLORADO P.L.S. 37601 FOR & ON BEHALF OF **GILLIANS LAND CONSULTANTS**



# CLERK AND RECORDER'S CERTIFICATE

•	THIS MAP WAS FILED FOR RECORD IN THE OFFICE OF ADAMS COUNTY
(	CLERK AND RECORDER, IN THE STATE OF COLORADO,

BY:	 
	DEPUTY COUNTY CLERK AND
	RECORDER

RECEPTION NO.	

AT 2

回  $\mathbb{R}$ Q RELIMINA FILING  $\overline{\mathsf{O}}$  $\Box$ OUNTY SION 불 SUBDIVI  $\circ$ ERKE MAJOR  $\mathbf{m}$ 

CERTIFICATION

~DRAFT~ **ELECTRONIC** COPY FOR REVIEW ONLY

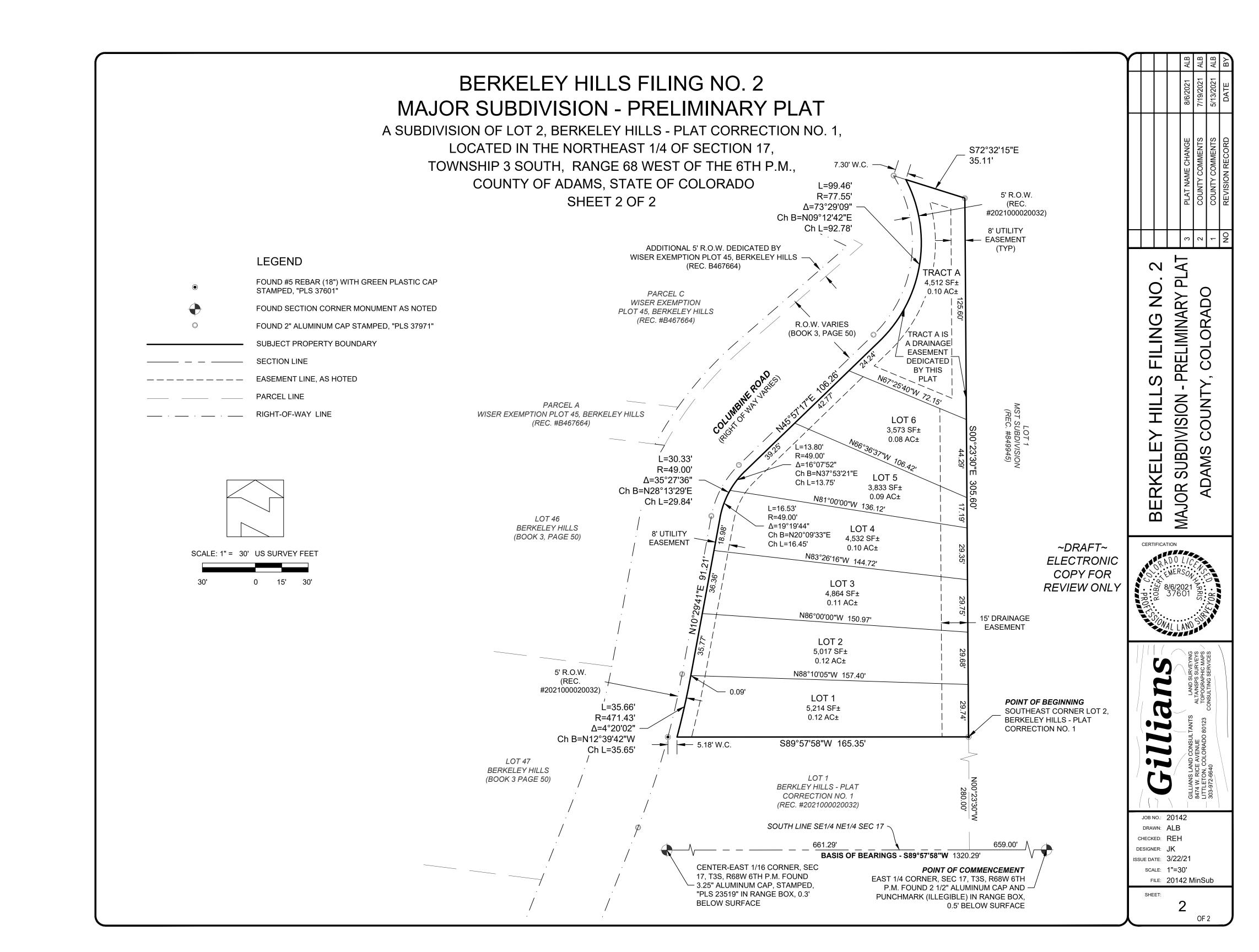
			1
Rus	LAND SURVEYING	ALTA/NSPS SURVEYS	TOPOGRAPHIC MAPS
	GILLIANS LAND CONSULTANTS	8474 W. RICE AVENUE	LITTLETON, COLORADO 80123
јов no.: 20142			
AID			

CHECKED: REH DESIGNER: JK SSUE DATE: 3/22/21

SCALE: 1"=30' FILE: 20142 MinSub

SHEET:

OF 2



Community & Economic Development Department www.adcogov.org



4430 South Adams County Parkway 1st Floor, Suite W2000B Brighton, CO 80601-8218 PHONE 720.523.6880

FAX 720.523.6880 FAX 720.523.6967 EMAIL: epermitcenter@adcogov.org

# **Development Review Team Comments**

**Date:** 5/13/2021

Project Number: PLT2021-00009

**Project Name:** Berkeley Hills, Filing No. 2

**Commenting Division:** Planner Review

Name of Reviewer: Greg Barnes

**Date:** 05/13/2021

Email: gjbarnes@adcogov.org

#### **Resubmittal Required**

- 1: Minor subdivisions are processed for approval through the Planning Commission and the Board of County Commissioners. Signature blocks will be required for both of them as provided by our Right-of-Way Agent's redline of the plat.
- 2: Draft language for the subdivision improvements agreement (SIA) is required with your resubmittal. I've included the County's standard language for you. Please submit the SIA with your plat's resubmittal and in a Microsoft Word format.
- 3: Each lot shall be at least 70 feet in lot width. This measurement is taken at the minimum front setback line. Will you provide a statement or table showing the lot width of each of the three lots that this is being met?
- 4: Water & Sanitation will serve letter provided from Berkeley Sanitation District and Denver Water.
- 5: Cash-in-lieu of PLD will be required per Section 5-05-05 of the County's regulations. A table has been provided. Please prepare to have this payment provided after your hearing dates are set.
- 6. The request is consistent with the Urban Residential future land use map designation. The proposal would create a variety of housing types with urban densities.
- 7. The proposed density conforms to R-2 zone district standards.
- 8. Borders a single-family neighborhood to the west. Commercial/Office use to the east. The only other use on the block is single-family residential and that is owned by original owner of the property who sold it. Located in a part of Adams County where additional housing units like duplexes are needed.

**Commenting Division:** Development Engineering Review

Name of Reviewer: Eden Steele

**Date:** 05/12/2021

Email:

# **Resubmittal Required**

ENG1: Note 6 regarding the function and dedication of Tract A should also address ownership and maintenance. Will an HOA be created to own and maintain the tract?

ENG2: The developer will be required to enter into a Subdivision Improvements Agreement (SIA) with the County to ensure the improvements are fully constructed and to allow for acceptance of ownership by the County for improvements in the public right-of-way once construction is complete. The developer must submit a cost estimate for the construction of all public roadway and private detention/water quality improvements. The SIA will require the developer to post surety in the amount of 100% of the cost of those public/drainage improvements, plus 20% to cover administration and 5% per year for the term of the agreement to cover inflation. Surety must be received prior to the issuance of any construction or building permits related to the project. Reference CDOT cost data book for ballpark construction material costs.

ENG3: All public roadway and drainage improvements must be constructed and preliminarily accepted by Adams County Public Works Department prior to issuance of Certificate of Occupancy for proposed dwellings included in this development.

ENG4: Engineering review comments on construction plans and engineering reports will be provided separately. A resubmittal will be required before the plat case can be scheduled for public hearing.

**Commenting Division:** Environmental Analyst Review

Name of Reviewer: Katie Keefe

Date: 05/07/2021

Email:

#### **Complete**

Note 1: A separate permit for inert fill for grading operations must be obtained prior to importing material for site development.

**Commenting Division:** ROW Review

Name of Reviewer: David Dittmer

**Date:** 04/28/2021

**Email:** 

# **Resubmittal Required**

ROW1: Revise title on survey to: BERKELEY HILLS FILING NO. 2 - MINOR SUBDIVISION.

ROW2: Add case number to upper right-hand corner of all sheets

ROW3: Need signature blocks for both Planning Commission and Board of County Commissioners.

ROW4: See redline comments on survey plats

**Commenting Division:** Planner Review

Name of Reviewer: Greg Barnes

**Date:** 04/09/2021

Email: gjbarnes@adcogov.org

**External Agencies Selected** 

#### **Greg Barnes**

**From:** Gordon Stevens

Sent: Thursday, April 15, 2021 2:46 PM

**To:** Greg Barnes **Cc:** David Rausch

**Subject:** RE: For Review: Berkeley Hills, Filing 2 (PLT2021-00009)

**Attachments:** PLT2021-00009-rfc.pdf

#### Good Afternoon Greg,

Thank you for the opportunity to review this submittal. The Adams County Dept. of Public Works, Infrastructure Management, Construction Inspection Division offers the following comments:

- 1.) A Subdivision Improvement Agreement (SIA) and related collateral will be required for the construction of all Public Facilities as they relate to this subdivision construction. This agreement will have to be approved by the BoCC.
- 2.) This SIA will be specifically written for the improvements to Columbine Ln.
- 3.) Construction plans must be submitted and approved prior to the beginning of construction.
- 4.) A pre-construction meeting must be held prior to construction.
- 5.) No Building Permits/CO's can be issued until all Public Improvements have been installed and have received Preliminary Acceptance from the Adams County Department of Public Works.
- 6.) A construction Permit cannot be issued until all construction plans have been reviewed and approved, and the Subdivision Improvement Agreement has been approved by the Adams County BoCC.

Again, thank you for the opportunity to review this submittal. If I can be of any further assistance, please do not hesitate to contact me. This referral has also been submitted to other staff members of the Department of Public Works for further review.

#### Sincerely,



#### **Gordon Stevens**

Construction Inspection Supervisor, Department of Public Works Infrastructure Management Division ADAMS COUNTY, COLORADO

4430 So, Adams County Parkway, 1st Floor, Suite W5802

Brighton, CO 80601-8218

**O:** 720-523-6965 | gstevens@adcogov.org, www.adcogov.org

**C:** 303-947-9633

From: Greg Barnes <GJBarnes@adcogov.org>
Sent: Thursday, April 15, 2021 11:49 AM
To: Greg Barnes <GJBarnes@adcogov.org>

**Subject:** For Review: Berkeley Hills, Filing 2 (PLT2021-00009)

Community & Economic Development Department www.adcogov.org



4430 South Adams County Parkway 1st Floor, Suite W2000B Brighton, CO 80601-8218 PHONE 720.523.6880

FAX 720.523.6967
EMAIL: epermitcenter@adcogov.org

# **Development Review Team Comments**

**Date:** 6/22/2021

Project Number: PLT2021-00009

**Project Name:** Berkeley Hills, Filing No. 2

**Commenting Division:** Plan Coordination 2nd Review

Name of Reviewer: Greg Barnes

**Date:** 06/22/2021

Email: gjbarnes@adcogov.org

**Resubmittal Required** 

**Commenting Division:** SIA Review 1 - Attorney

Name of Reviewer: Christine Fitch

**Date:** 06/01/2021

Email:

**Resubmittal Required** ATY01: Redlines Attached

**Commenting Division:** SIA Review 1 - Finance

Name of Reviewer: Laura Garcia

**Date:** 05/28/2021

Email:

# Complete

FIN01: The collateral should be for \$247,793.49. this is assuming construction will be completed with in one year, since the construction completion date was not provided. If the project will take more than one year to be completed then an additional 5% inflation needs to be added to the total. I have attached my spreadsheet for the calculation.

**Commenting Division:** Development Engineering Review 2nd Review

Name of Reviewer: Eden Steele

**Date:** 06/15/2021

**Email:** 

# **Resubmittal Required**

For the preliminary plat, the following comments from EGR2021-00016 should be addressed:

Comment #17: Additional downstream drainage analysis is required. Include information on the condition of the existing 36" RCP outfall pipe. Also, what are the pipe sizes and materials for the storm sewer network across the neighboring site to Zuni St? Are there capacity concerns? Are pictures available? Please include any additional information that was gathered in the field.

Comments #37: The traffic analysis must use a more recent version of the ITE Trip Generation Manual. ITE code 230 was removed from the 10th edition. The trip generation table should include additional columns for the number of dwelling units and trips per unit. Please attach the ITE manual description and data collection summary of the land use code.

**Commenting Division:** ROW Review 2nd Review

Name of Reviewer: David Dittmer

**Date:** 06/15/2021

**Email:** 

#### **Resubmittal Required**

ROW1: Revise naming convention on plat: BERKELEY HILLS FILING NO. 2 - MINOR SUBDIVISION

ROW2: Number sheets under header as provided in comments on plat

ROW3: Add case number to top right-hand corner of each sheet

ROW4: Need Planning Commission and Board of County Commissioners signature blocks

ROW5: Kelly C. Goebel is the sole owner by QCD as recorded at 2021000016269. Revise signature block and correct the reference to the vesting deed in the Ownership and dedication Statement

ROW6: Revise name of survey plat in dedication statement

ROW7: Remove Dedication of Tract A to Adams County as the county will not accept ownership of the tract. Provide either a note or table for the ownership and maintenance of Tract A, or who and how it will owned and maintained. Adams County will only accept an easement for Tract A as the drainage facility to inspect and notify owner(s) of any maintenance required. Add the following NOTE: THE STORM WATER FACILITIES PROPOSED WITHIN TRACT A SHALL BE CONSTRUCTED AND MAINTAINED BY THE OWNER OF SUCH TRACTS AND SUBSEQUENT OWNERS, HEIRS AND ASSIGNS. IN THE EVENT THAT SAID CONSTRUCTION AND MAINTENANCE IS NOT PERFORMED BY SAID OWNER, ADAMS COUNTY SHALL HAVE THE RIGHT TO ENTER SUCH AREA AND PERFORM THE NECESSARY WORK, THE COST OF WHICH, SAID OWNER, HEIRS, SUCCESSORS AND ASSIGNS AGREES TO PAY UPON BILLING.

ROW8: If the entire basin of Tract A as outlined by the drainage easements, is to be used as storm water detention area, a Storm Water Drainage Easement by separate instrument will need to be provided (see dedication packet), or delineate by line weight on plat and state "Drainage Easement dedicated by this plat". ROW9: Provide a vicinity map according to Colorado Revised Statutes.

ROW10: The dedicated right-of-way along Columbine Road extends through Tract A. Verify with engineering review that the 5' does not interfere with the operations of the storm drainage facility located on this Tract.

ROW11: Do not need to include Access Statement Note

ROW12: Need to include floodplain note

ROW13: Need a Point of Commencement in legal description to tie Point of Beginning to set monument (Section quarter/corner, etc.) and label on Sheet 2

**Commenting Division:** Addressing Review 2nd Review

Name of Reviewer: David Dittmer

**Date:** 06/10/2021

**Email:** 

Complete

**Commenting Division:** Planner Review 2nd Review

Name of Reviewer: Greg Barnes

**Date:** 06/08/2021

Email: gjbarnes@adcogov.org

# **Resubmittal Required**

PLN01: As discussed on June 8th, we will be converting this case to a major subdivision preliminary plat and re-noticing to the public and referral agencies.

PLN02: The subdivision improvements agreement will be part of the final plat application.

PLN03: Please change all references on the plat to preliminary plat major subdivision

**Commenting Division:** Application Intake 2nd Review

Name of Reviewer: Kevin Mills

**Date:** 05/28/2021

Email:

**Complete** 

**Commenting Division:** Planner Review

Name of Reviewer: Greg Barnes

**Date:** 05/13/2021

Email: gjbarnes@adcogov.org

# **Resubmittal Required**

- 1: Minor subdivisions are processed for approval through the Planning Commission and the Board of County Commissioners. Signature blocks will be required for both of them as provided by our Right-of-Way Agent's redline of the plat.
- 2: Draft language for the subdivision improvements agreement (SIA) is required with your resubmittal. I've included the County's standard language for you. Please submit the SIA with your plat's resubmittal and in a Microsoft Word format.
- 3: Each lot shall be at least 70 feet in lot width. This measurement is taken at the minimum front setback line. Will you provide a statement or table showing the lot width of each of the three lots that this is being met?
- 4: Water & Sanitation will serve letter provided from Berkeley Sanitation District and Denver Water.
- 5: Cash-in-lieu of PLD will be required per Section 5-05-05 of the County's regulations. A table has been provided. Please prepare to have this payment provided after your hearing dates are set.
- 6. The request is consistent with the Urban Residential future land use map designation. The proposal would create a variety of housing types with urban densities.
- 7. The proposed density conforms to R-2 zone district standards.
- 8. Borders a single-family neighborhood to the west. Commercial/Office use to the east. The only other use on the block is single-family residential and that is owned by original owner of the property who sold it. Located in a part of Adams County where additional housing units like duplexes are needed.

**Commenting Division:** Development Engineering Review

Name of Reviewer: Eden Steele

**Date:** 05/12/2021

Email:

# **Resubmittal Required**

ENG1: Note 6 regarding the function and dedication of Tract A should also address ownership and maintenance. Will an HOA be created to own and maintain the tract?

ENG2: The developer will be required to enter into a Subdivision Improvements Agreement (SIA) with the County to ensure the improvements are fully constructed and to allow for acceptance of ownership by the County for improvements in the public right-of-way once construction is complete. The developer must submit a cost estimate for the construction of all public roadway and private detention/water quality improvements. The SIA will require the developer to post surety in the amount of 100% of the cost of those public/drainage improvements, plus 20% to cover administration and 5% per year for the term of the agreement to cover inflation. Surety must be received prior to the issuance of any construction or building permits related to the project. Reference CDOT cost data book for ballpark construction material costs.

ENG3: All public roadway and drainage improvements must be constructed and preliminarily accepted by Adams County Public Works Department prior to issuance of Certificate of Occupancy for proposed dwellings included in this development.

ENG4: Engineering review comments on construction plans and engineering reports will be provided separately. A resubmittal will be required before the plat case can be scheduled for public hearing.

**Commenting Division:** Environmental Analyst Review

Name of Reviewer: Katie Keefe

Date: 05/07/2021

Email:

#### **Complete**

Note 1: A separate permit for inert fill for grading operations must be obtained prior to importing material for site development.

**Commenting Division:** ROW Review

Name of Reviewer: David Dittmer

**Date:** 04/28/2021

**Email:** 

# **Resubmittal Required**

ROW1: Revise title on survey to: BERKELEY HILLS FILING NO. 2 - MINOR SUBDIVISION.

ROW2: Add case number to upper right-hand corner of all sheets

ROW3: Need signature blocks for both Planning Commission and Board of County Commissioners.

ROW4: See redline comments on survey plats

**Commenting Division:** Planner Review

Name of Reviewer: Greg Barnes

**Date:** 04/09/2021

Email: gjbarnes@adcogov.org

**External Agencies Selected** 

Community & Economic Development Department www.adcogov.org



4430 South Adams County Parkway 1st Floor, Suite W2000B Brighton, CO 80601-8218 PHONE 720.523.6880

FAX 720.523.6967
EMAIL: epermitcenter@adcogov.org

# **Development Review Team Comments**

**Date:** 9/21/2021

Project Number: PLT2021-00020

**Project Name:** Berkeley Hills Subdivision, Filing 2, Preliminary Plat

**Commenting Division:** Planner Review

Name of Reviewer: Greg Barnes

**Date:** 09/21/2021

Email: gjbarnes@adcogov.org

# **Resubmittal Required**

PLN01: ACTION NEEDED - A subdivision design waiver is required for lots that exceed a 3:1 depth to width ratio. Lot width is measured at the front setback line for the zone district (in this instance: 20 feet). Lot depth is defined in Section 11-02-346 and is measured from the midpoint of the front and rear lot lines. This application can be obtained at: https://www.adcogov.org/current-planning-application-packets and the application and appropriate fees can be submitted on the resubmittal application. The fee schedule can be found at the bottom of the webpage.

PLN02: NO RESPONSE REQUIRED - Mineral estates and surface development forms have been received.

**Commenting Division:** ROW Review

Name of Reviewer: David Dittmer

**Date:** 09/16/2021

Email: Complete

**Commenting Division:** Development Engineering Review

Name of Reviewer: Eden Steele

**Date:** 09/14/2021

Email:

#### **Resubmittal Required**

ENG1: It is unclear how the outfall structure will drain to the existing inlet on the neighboring property without an outlet pipe. Connection to the inlet will require an easement. The applicant should identify a feasible outfall during the preliminary plat process. If an easement is required from the neighbor, those discussions should begin now. Provide an update on communications.

ENG2: Full engineering review comments will be provided with ENG2021-00016. Final approval of engineering plans and reports will be required prior to Final Plat approval.

ENG3: There are no engineering concerns related to the proposed development's impacts on the surrounding roadways that require further analysis at this time.

ENG4: Local residential street section requires 25 feet of ROW for the half street. All public improvements must be placed in the ROW. It does not appear additional ROW is being dedicated on the plat.

**Commenting Division:** Building Safety Review

Name of Reviewer: Justin Blair

**Date:** 09/07/2021

Email: jblair@adcogov.org

**Complete** 

**Commenting Division:** Neighborhood Services Review

Name of Reviewer: Gail Moon

**Date:** 09/01/2021

Email: gmoon@adcogov.org

Complete

There are no OPEN violation cases at this location at this time. NO COMMENT

**Commenting Division:** Planner Review

Name of Reviewer: Greg Barnes

**Date:** 08/25/2021

Email: gjbarnes@adcogov.org External Agencies Selected **Commenting Division:** Economic Development Review

Name of Reviewer: Ethan Rouse

**Date:** 08/24/2021

Email: Comment

Support business rezone, aligns with comp plan.

**From:** Rick Reigenborn

**Sent:** Thursday, April 22, 2021 9:28 AM

**To:** Greg Barnes

**Subject:** Re: For Review: Berkeley Hills, Filing 2 (PLT2021-00009)

The Adams County Sheriff's Office oppose this request, currently we not have the staffing for the potential additional calls for service.

Sheriff Rick Reigenborn

Sent from a mobile device and could contain spelling or grammatical errors due to auto correct.

From: Greg Barnes <GJBarnes@adcogov.org>
Sent: Thursday, April 15, 2021 11:49:13 AM
To: Greg Barnes <GJBarnes@adcogov.org>

Subject: For Review: Berkeley Hills, Filing 2 (PLT2021-00009)

The Adams County Planning Commission is requesting comments on the following application: **Final Plat for a minor subdivision to create three lots and an associated tract** This request is located at 2551 W 52nd Ave. The Assessor's Parcel Number is 0182517119002.

Applicant Information: JON CAIRNS 1335 S INCA ST DENVER, CO 80223

Please forward any written comments on this application to the Community and Economic Development Department at 4430 South Adams County Parkway, Suite W2000A Brighton, CO 80601-8216 or call (720) 523-6800 by **05/07/2021** in order that your comments may be taken into consideration in the review of this case. If you would like your comments included verbatim please send your response by way of e-mail to <a href="mailtogy-gy-adadogov.org">GJBarnes@adcogov.org</a>.

Once comments have been received and the staff report written, the staff report and notice of public hearing dates may be forwarded to you upon request. The full text of the proposed request and additional colored maps can be obtained by contacting this office or by accessing the Adams County web site at <a href="https://www.adcogov.org/planning/currentcases">www.adcogov.org/planning/currentcases</a>.

Thank you for your review of this case.



#### **Greg Barnes**

Planner III, Community and Economic Development Dept.
ADAMS COUNTY, COLORADO
4430 S. Adams County Parkway, 1st Floor, Suite W2000A
Brighton, CO 80601-8216
720.523.6853 <a href="mailto:giparnes@adcoqov.org">giparnes@adcoqov.org</a>
adcogov.org

Beginning July 27, 2020, my work schedule is:

**From:** Rick Reigenborn

Sent: Friday, January 7, 2022 8:50 AM

**To:** Greg Barnes

**Subject:** Re: Opposition: PLT2021-00020 Berkeley Hills, Filing 2

Good morning Mr. Barnes,

The Sheriff's Office no longer opposes this request, we believe we will be able to provide the level of law enforcement every citizen deserves adequately.

Sheriff Rick Reigenborn

Sent from a mobile device and could contain spelling or grammatical errors due to auto correct.

From: Greg Barnes <GJBarnes@adcogov.org> Sent: Thursday, January 6, 2022 9:02:22 AM

To: Rick Reigenborn < RReigenborn@adcogov.org>

Subject: Opposition: PLT2021-00020 Berkeley Hills, Filing 2

Sheriff Reigenborn,

On April 22, 2021, you provided a letter of opposition to a subdivision plat creating 6 residential lots at the 5200 block of Columbine Street. The subdivision is needed to build three duplexes on a vacant piece of land. This application is scheduled before the Planning Commission on January 13, 2022. Will you please confirm in-writing whether you are still opposed to this application? I'm preparing the packet of materials for the Planning Commission now and would like to confirm this information before the packet goes out to them.



#### **Greg Barnes**

Planner III, Community and Economic Development Dept. ADAMS COUNTY, COLORADO 4430 S. Adams County Parkway, 1st Floor, Suite W2000A Brighton, CO 80601-8216 720.523.6853 <a href="mailto:gjbarnes@adcogov.org">gjbarnes@adcogov.org</a> adcogov.org

#### My work schedule is:

Monday – Alternating weeks of 7 am – 3:30 pm and off

Tuesday - Friday - 7 am - 4:30 pm

From: Lisa Culpepper

**Sent:** Sunday, April 25, 2021 11:53 AM

**To:** Greg Barnes

**Subject:** RE: For Review: Berkeley Hills, Filing 2 (PLT2021-00009)

Nothing by Treasury – taxes a current, with only 2<sup>nd</sup> half for 2020TY due on or before 06/15/2021.

Thank you!

Very truly yours,

LISA L. CULPEPPER, JD TREASURER & PUBLIC TRUSTEE

"DOING ONLY THAT WHICH THE LAW REQUIRES IS BARELY DOING THE MINIMUM. DO MORE."

PLEASE NOTE: I'm not at my desk for much of the day due to operational requirements in other areas of the office and building. IF I DO NOT RESPOND WITHIN TWO (2) HOURS, PLEASE CALL THE OFFICE. THANK YOU!

Adams County Treasurer & Public Trustee 4430 S. Adams County Pkwy.

Brighton, CO 80601

Direct: 720.523.6162 | Office: 720-523-6160

<u>www.adcotax.com</u> Mon. – Fri. 7am-5pm



Adams County Mission

To responsibly serve the Adams County Community with integrity and innovation.

**From:** Greg Barnes <GJBarnes@adcogov.org> **Sent:** Thursday, April 15, 2021 11:49 AM **To:** Greg Barnes <GJBarnes@adcogov.org>

Subject: For Review: Berkeley Hills, Filing 2 (PLT2021-00009)

The Adams County Planning Commission is requesting comments on the following application: **Final Plat for a minor subdivision to create three lots and an associated tract** This request is located at 2551 W 52nd Ave. The Assessor's Parcel Number is 0182517119002.

Applicant Information: JON CAIRNS 1335 S INCA ST DENVER, CO 80223

Please forward any written comments on this application to the Community and Economic Development Department at 4430 South Adams County Parkway, Suite W2000A Brighton, CO

80601-8216 or call (720) 523-6800 by **05/07/2021** in order that your comments may be taken into consideration in the review of this case. If you would like your comments included verbatim please send your response by way of e-mail to GJBarnes@adcogov.org.

Once comments have been received and the staff report written, the staff report and notice of public hearing dates may be forwarded to you upon request. The full text of the proposed request and additional colored maps can be obtained by contacting this office or by accessing the Adams County web site at <a href="https://www.adcogov.org/planning/currentcases">www.adcogov.org/planning/currentcases</a>.

Thank you for your review of this case.



# Greg Barnes Planner III, Community and Economic Development Dept. ADAMS COUNTY, COLORADO 4430 S. Adams County Parkway, 1st Floor, Suite W2000A Brighton, CO 80601-8216

720.523.6853 *gjbarnes@adcogov.org* adcogov.org

#### Beginning July 27, 2020, my work schedule is:

Monday – Alternating weeks of 7 am - 3:30 pm and off Tuesday – Friday – 7 am - 4:30 pm

From: Loeffler - CDOT, Steven < steven.loeffler@state.co.us>

Sent: Thursday, September 16, 2021 9:00 AM

**To:** Greg Barnes

**Subject:** Re: For Review: Berkeley Hills, Filing 2 (PLT2021-00020)

#### Please be cautious: This email was sent from outside Adams County

Greg,

I have reviewed the referral for Berkeley Hills Subdivision, Filing 2, Preliminary Plat for a major subdivision to create six lots on property located at 2551 West 52nd Ave. and have no objections. This is off of the state highway system.

Thank you for the opportunity to review this referral.

#### **Steve Loeffler**

Permits Unit-Region 1



P 303.757.9891 | F 303.757.9053 2829 W. Howard Pl. 2nd Floor, Denver, CO 80204 steven.loeffler@state.co.us | www.codot.gov | www.cotrip.org



On Tue, Aug 24, 2021 at 10:13 AM Greg Barnes <GJBarnes@adcogov.org> wrote:

The Adams County Planning Commission is requesting comments on the following application: **Preliminary** plat for major subdivision to create six lots. You were previously notified of an application on this property to create six dwellings on three lots (PLT2021-00009). The applicant has canceled that application, and submitted the revised request to now propose six dwellings on six lots. This request is located at 2551 West 52nd Avenue. The Assessor's Parcel Number is 0182517119002.

Please forward any written comments on this application to the Community and Economic Development Department at 4430 South Adams County Parkway, Suite W2000A Brighton, CO 80601-8216 or call (720) 523-6800 by 09/17/2021 in order that your comments may be taken into consideration in the review of this case. If you would like your comments included verbatim please send your response by way of e-mail to GJBarnes@adcogov.org.

Once comments have been received and the staff report written, the staff report and notice of public hearing dates may be forwarded to you upon request. The full text of the proposed request and additional colored

From: Loeffler - CDOT, Steven < steven.loeffler@state.co.us>

**Sent:** Thursday, April 15, 2021 3:14 PM

**To:** Greg Barnes

Cc: David Dixon - CDOT

**Subject:** Re: For Review: Berkeley Hills, Filing 2 (PLT2021-00009)

#### Please be cautious: This email was sent from outside Adams County

Greg,

I have reviewed the referral for Berkeley Hills Filing 2 and the final Plat for minor subdivision to create 3 lots at 2551 W. 52nd Ave. and have no objections. This development is off the state highway system.

Thank you for the opportunity to review this referral.

#### **Steve Loeffler**

Permits Unit-Region 1



P 303.757.9891 | F 303.757.9053 2829 W. Howard Pl. 2nd Floor, Denver, CO 80204 steven.loeffler@state.co.us | www.codot.gov | www.cotrip.org

On Thu, Apr 15, 2021 at 11:49 AM Greg Barnes < GJBarnes@adcogov.org > wrote:

The Adams County Planning Commission is requesting comments on the following application: **Final Plat for a minor subdivision to create three lots and an associated tract** This request is located at 2551 W 52nd Ave. The Assessor's Parcel Number is 0182517119002.

Applicant Information:

JON CAIRNS

1335 S INCA ST

**DENVER, CO 80223** 

Please forward any written comments on this application to the Community and Economic Development Department at 4430 South Adams County Parkway, Suite W2000A Brighton, CO



October 18, 2021

Greg Barnes
Adams County Community & Economic Development Department
Transmitted via email:
GJBarnes@adcogov.org

RE: Berkeley Hills, Filing No. 2
Case no. PLT2021-00020
Part of the NE ¼ of Sec. 8, T3S, R68W, 6<sup>th</sup> P.M.
Water Division 1, Water District 7

Dear Mr. Barnes,

We have reviewed the additional information submitted on August 24, 2021 for the referral concerning the above referenced proposal to subdivide 33,364 square-feet into six lots. Our office previously commented on subdividing the subject property into 3 lots and one tract, in a letter dated May 3, 2021. This letter supersedes the previous letter.

#### Water Supply Demand

A Water Supply Information Summary Sheet was not submitted; therefore, the water supply demand for this subdivision is unknown. Waste water treatment will be provided by the Berkeley Water and Sanitation District.

#### Source of Water Supply

A letter dated August 15, 2017 ("letter") from Berkeley Water & Sanitation District ("District") stated the property was within the service area of the District and the District is provided water by Denver Water. According to information available to this office, Denver Water took over the District's water system on January 1, 2018, so the District is unable to provide a will-serve letter. Denver Water is considered to be a reliable water source. Due to the change in District's control of the water system since the letter, our office recommends that the Applicant obtain a letter from Denver Water clarifying the terms and conditions for obtaining service.

The applicant should be aware that, unless the structure can meet the requirements of a "storm water detention and infiltration facility" as defined in section 37-92-602(8), Colorado Revised Statutes, the structure may be subject to administration by this office. The applicant should review DWR's <u>Administrative Statement Regarding the Management of Storm Water Detention Facilities and Post-Wildland Fire Facilities in Colorado</u> to ensure that the notification, construction and operation of the proposed structure meets statutory and administrative requirements. The applicant is encouraged to use Colorado Stormwater Detention and Infiltration Facility Notification Portal, located at <a href="https://maperture.digitaldataservices.com/gvh/?viewer=cswdif">https://maperture.digitaldataservices.com/gvh/?viewer=cswdif</a>, to meet the notification requirements.



# State Engineer's Office Opinion

Based upon the above and pursuant to Section 30-28-136(1)(h)(I) and Section 30-28-136(1)(h)(II), C.R.S., the State Engineer's Office has not received enough information to render an opinion regarding the adequacy of the proposed water supply. Prior to further review of the subdivision water supply plan the applicant must provide the following:

- 1. The water supply demands for the subdivision.
- 2. Information if Denver Water is committed to providing water to the subdivision.

Should you, or the Applicant, have any questions please contact Ailis Thyne in this office at 303-866-3581 x8216.

Sincerely,

Joanna Williams, P.E. Water Resource Engineer

Ec: File for subdivision no. 27674



November 10, 2021

Greg Barnes
Adams County Community & Economic Development Department
Transmitted via email:
GJBarnes@adcogov.org

RE: Berkeley Hills, Filing No. 2
Case no. PLT2021-00020
Part of the NE ¼ of Sec. 8, T3S, R68W, 6<sup>th</sup> P.M.
Water Division 1, Water District 7

Dear Mr. Barnes,

We have reviewed the additional information submitted on November 2, 2021 for the referral concerning the above referenced proposal to subdivide 33,364 square-feet into six lots. Our office previously commented on subdividing the subject property into 3 lots and one tract, in letters dated May 3, 2021 and October 18, 2021. This letter supersedes the previous letters.

# **Water Supply Demand**

According to the Water Supply Information Summary Sheet the water demand for this subdivision is 300 gallons per lot (2 acre-feet per year total water demand). Waste water treatment will be provided by the Berkeley Water and Sanitation District.

#### **Source of Water Supply**

According to the letter dated November 1, 2021 from Denver Water ("letter") Denver Water states the property is eligible to receive water, however prior to proceeding with the project to verify with Berkley Water and Sanitation District ("District") to confirm the District's ability to serve the property. According to the additional materials, Denver Water took over the District's water system on January 1, 2018, so the District is unable to provide a will-serve letter. Denver Water is considered to be a reliable water source. Due to the discrepancy between Denver Water's November 1, 2021 letter and the statement from the District that they are unable to provide a will-serve letter our office recommends that the Applicant obtain a letter from Denver Water clarifying the terms and conditions for obtaining service.

The applicant should be aware that, unless the structure can meet the requirements of a "storm water detention and infiltration facility" as defined in section 37-92-602(8), Colorado Revised Statutes, the structure may be subject to administration by this office. The applicant should review DWR's Administrative Statement Regarding the Management of Storm Water Detention Facilities and Post-Wildland Fire Facilities in Colorado to ensure that the notification, construction and operation of the proposed structure meets statutory and administrative requirements. The applicant is encouraged to



Berkeley Hills, Filing No. 2 November 10, 2021 Page 2 of 2

use Colorado Stormwater Detention and Infiltration Facility Notification Portal, located at <a href="https://maperture.digitaldataservices.com/gvh/?viewer=cswdif">https://maperture.digitaldataservices.com/gvh/?viewer=cswdif</a>, to meet the notification requirements.

#### State Engineer's Office Opinion

Based on the above and pursuant to Section 30-28-136(1)(h)(II), C.R.S., it is our opinion that the proposed water supply is adequate and can be provided without causing injury to decreed water rights, as long as Denver Water and the District provides water service to the proposed development and the amount of water provided to the development is adequate to meet the water requirements of the development. Due to the discrepancy between Denver Water's November 1, 2021 letter and the statement from the District that they are unable to provide a will-serve letter our office recommends that the Applicant obtain a letter from Denver Water clarifying the terms and conditions for obtaining service.

Should you, or the Applicant, have any questions please contact Ailis Thyne in this office at 303-866-3581 x8216.

Sincerely,

Joanna Williams, P.E. Water Resource Engineer

Ec: File for subdivision no. 27674

# COLORADO GEOLOGICAL SURVEY

1801 Moly Road Golden, Colorado 80401

May 6, 2021



Karen Berry State Geologist

Greg Barnes Adams County Community & Economic Development GJBarnes@adcogov.org

**Location:** SW SE NE Section 17, T3S, R68W, 6<sup>th</sup> P.M. 39.7921, -105.0185

**Subject:** Berkeley Hills, Filing No. 2 Final Plat – PLT2021-00009

Adams County, CO; CGS Unique No. AD-21-0015

Dear Greg:

Colorado Geological Survey has reviewed the Berkeley Hills, Filing No. 2 final plat referral. I understand the applicant proposes a minor subdivision to create three lots (six residential duplex units) and a drainage/detention tract on approximately 0.77 acre, physical address 2551 W. 52<sup>nd</sup> Ave.

There are no known geologic hazards or unusual geotechnical constraints present that would preclude the proposed residential use and density. CGS therefore has no objection to approval of the plat as proposed.

Mineral resource potential. According to the Atlas of Sand, Gravel, and Quarry Aggregate Resources, Colorado Front Range Counties (Schwochow et al, Colorado Geological Survey Special Publications 5-A, Plate 2, and 5-B, Arvada Quadrangle, 1974), the site is underlain by "upland deposits" (Verdos alluvium), described as a probable aggregate resource.

A boring approximately 400 feet west-southwest of the site was logged as having 30 feet of sand beneath about 5 feet of overburden. A determination regarding the presence of an economically viable aggregate resource is outside the scope of CGS review. However, poor access and the site's very small size appear to preclude extraction of any potential aggregate resource.

Thank you for the opportunity to review and comment on this project. If you have questions or require further review, please call me at (303) 384-2643, or e-mail carlson@mines.edu.

Jill Carlson, C.E.G. **Engineering Geologist** 

From: Naso, Kela A. <Kela.Naso@denverwater.org>

**Sent:** Monday, April 26, 2021 7:29 AM

**To:** Greg Barnes

**Subject:** RE: For Review: Berkeley Hills, Filing 2 (PLT2021-00009)

#### Please be cautious: This email was sent from outside Adams County

Good Morning Greg,

Denver Water does not have any comments regarding the plat subdivision. The owner and developer should work directly with our tap sales team to discuss water connections for the new development. They can be reached at watersales@denverwater.org

Thank you,

Kela Naso | Engineering Specialist

Denver Water | t: 303-628-6302 | c: 720-517-4486

denverwater.org | denverwaterTAP.org



From: Greg Barnes <GJBarnes@adcogov.org>
Sent: Thursday, April 15, 2021 11:49 AM
To: Greg Barnes <GJBarnes@adcogov.org>

Subject: For Review: Berkeley Hills, Filing 2 (PLT2021-00009)

The Adams County Planning Commission is requesting comments on the following application: **Final Plat for a minor subdivision to create three lots and an associated tract** This request is located at 2551 W 52nd Ave. The Assessor's Parcel Number is 0182517119002.

Applicant Information: JON CAIRNS 1335 S INCA ST DENVER, CO 80223

Please forward any written comments on this application to the Community and Economic Development Department at 4430 South Adams County Parkway, Suite W2000A Brighton, CO 80601-8216 or call (720) 523-6800 by **05/07/2021** in order that your comments may be taken into consideration in the review of this case. If you would like your comments included verbatim please send your response by way of e-mail to <a href="mailtogy-gy-adadogov.org">GJBarnes@adcogov.org</a>.

Once comments have been received and the staff report written, the staff report and notice of public hearing dates may be forwarded to you upon request. The full text of the proposed request and additional colored maps can be obtained by contacting this office or by accessing the Adams County web site at <a href="https://www.adcogov.org/planning/currentcases">www.adcogov.org/planning/currentcases</a>.

Thank you for your review of this case.

From: Naso, Kela A. <Kela.Naso@denverwater.org>

**Sent:** Thursday, August 26, 2021 11:24 AM

**To:** Greg Barnes

**Subject:** RE: For Review: Berkeley Hills, Filing 2 (PLT2021-00020)

#### Please be cautious: This email was sent from outside Adams County

Good Morning Greg,

Denver Water does not have any comments regarding the plat subdivision. The owner and developer should work directly with our tap sales team to discuss water connections for the new development. They can be reached at watersales@denverwater.org

Thank you,

Kela Naso | Engineering Specialist

Denver Water | t: 303-628-6302 | c: 720-517-4486

denverwater.org | denverwater.org/TAP



From: Greg Barnes <GJBarnes@adcogov.org>
Sent: Tuesday, August 24, 2021 10:13 AM
To: Greg Barnes <GJBarnes@adcogov.org>

Subject: For Review: Berkeley Hills, Filing 2 (PLT2021-00020)

The Adams County Planning Commission is requesting comments on the following application: **Preliminary** plat for major subdivision to create six lots. You were previously notified of an application on this property to create six dwellings on three lots (PLT2021-00009). The applicant has canceled that application, and submitted the revised request to now propose six dwellings on six lots. This request is located at 2551 West 52nd Avenue. The Assessor's Parcel Number is 0182517119002.

Please forward any written comments on this application to the Community and Economic Development Department at 4430 South Adams County Parkway, Suite W2000A Brighton, CO 80601-8216 or call (720) 523-6800 by 09/17/2021 in order that your comments may be taken into consideration in the review of this case. If you would like your comments included verbatim please send your response by way of e-mail to <a href="mailtogybarnes@adcogov.org">GJBarnes@adcogov.org</a>.

Once comments have been received and the staff report written, the staff report and notice of public hearing dates may be forwarded to you upon request. The full text of the proposed request and additional colored maps can be obtained by contacting this office or by accessing the Adams County web site at <a href="https://www.adcogov.org/planning/currentcases">www.adcogov.org/planning/currentcases</a>.

Thank you for your review of this case.

From: PlatReview <PlatReview@lumen.com>
Sent: Wednesday, August 25, 2021 1:42 PM

**To:** Greg Barnes **Cc:** Chelko, Justin

**Subject:** FW: For Review: Berkeley Hills, Filing 2 (PLT2021-00020)

**Attachments:** PLT2021-00020-RFC.pdf

#### Please be cautious: This email was sent from outside Adams County

Requester,

Our engineer has reviewed this plat and their comments are: "No conflicts with any aerial or underground LUMEN services."

If you require signatures, you can contact the engineer CC'd on this email and if you have any further questions, please don't hesitate to reach out.

Thank you!

From: Rashad, Methuria L < Methuria.L.Rashad@lumen.com>

**Sent:** Tuesday, August 24, 2021 11:37 AM **To:** PlatReview <PlatReview@lumen.com>

Subject: FW: For Review: Berkeley Hills, Filing 2 (PLT2021-00020)

Thank you,

#### Methuria L. Ra\*Shad

Sr. Operations Analyst Field Operations Network Impl.

Teams: 320-316-9265 Cell: 913-302-0047 St. Cloud, MN



From: Greg Barnes < GJBarnes@adcogov.org>
Sent: Tuesday, August 24, 2021 11:13 AM
To: Greg Barnes < GJBarnes@adcogov.org>

Subject: For Review: Berkeley Hills, Filing 2 (PLT2021-00020)

The Adams County Planning Commission is requesting comments on the following application: **Preliminary** plat for major subdivision to create six lots. You were previously notified of an application on this property to create six dwellings on three lots (PLT2021-00009). The applicant has canceled that application, and submitted the revised request to now propose six dwellings on six lots. This request is located at 2551 West 52nd Avenue. The Assessor's Parcel Number is 0182517119002.

From: Clayton Woodruff <Clayton.Woodruff@RTD-Denver.com>

**Sent:** Thursday, May 6, 2021 7:19 AM

**To:** Greg Barnes

**Subject:** RE-Berkeley Hills Filing 2

# Please be cautious: This email was sent from outside Adams County

Greg,

The route on 52<sup>nd</sup> has been realigned so there is no comment from RTD

Thanks,



#### C. Scott Woodruff

#### **Engineer III**

Regional Transportation District 1560 Broadway, Suite 700, FAS-73 | Denver, CO 80202

o 303.299.2943 | m 303-720-2025 clayton.woodruff@rtd-denver.com



May 3, 2021

Greg Barnes Adams County Community and Economic Development 4430 South Adams County Parkway, Suite W2000A Brighton, CO 80601

RE: Berkeley Hills Filing 2, PLT2021-00009

TCHD Case No. 6915

Dear Mr. Barnes.

Thank you for the opportunity to review and comment on the Final Plat for a minor subdivision to create three lots and an associated tract that will each contain a duplex with attached garage for total of six units located at 2551 W 52<sup>nd</sup> Avenue. Tri-County Health Department (TCHD) staff has reviewed the application for compliance with applicable environmental and public health regulations and principles of healthy community design. After reviewing the application, TCHD has the following comments.

# Community design to support walking and bicycling

Because chronic diseases related to physical inactivity and obesity now rank among the country's greatest public health risks, TCHD encourages community designs that make it easy for people to include regular physical activity, such as walking and bicycling, in their daily routines. Because research shows that the way we design our communities can encourage regular physical activity, TCHD strongly supports community plans that incorporate pedestrian and bicycle amenities that support the use of a broader pedestrian and bicycle network. Increasing multi-modal transportation has additional cobenefits including improved air quality, which can reduce contributions to climate change and exposure to pollutants associated with a number of health problems including asthma, lung cancer, and heart disease.

#### Radon

Radon is a naturally occurring radioactive gas that is present at high levels in all parts of Colorado due to the presence of uranium in the soil. Radon can enter homes and long-term exposure causes lung cancer. In order to prevent radon from infiltrating the home, TCHD recommends designing new homes so that they are radon resistant. This includes laying a barrier beneath the flooring system, installing a gas-tight venting pipe from the gravel level through the roof, and sealing and caulking the foundation thoroughly. More information regarding radon and radon-resistant construction techniques can be found here: <a href="https://www.epa.gov/radon/building-new-home-have-you-considered-radon">https://www.epa.gov/radon/building-new-home-have-you-considered-radon</a>.

Berkeley Hills Filing 2 May 3, 2021 Page 2 of 4

# **Mosquito Control - Stormwater Facilities**

The site plan indicates that a detention area is proposed. Detention ponds can become sites for mosquito breeding. To reduce the potential for human exposures to West Nile and other mosquito-borne viruses, TCHD recommends that the applicant prepare a mosquito control plan. Elements of the plan should include proper design, construction and regular inspection and maintenance of stormwater quality facilities, and mosquito larvaciding if the insects become a problem. The applicant may submit the mosquito control plan to TCHD for review. More information is available here <a href="http://www.tchd.org/276/Mosquitoes-West-Nile-Virus">http://www.tchd.org/276/Mosquitoes-West-Nile-Virus</a>. A guidance document is attached.

Please feel free to contact me at 720-200-1537 or pmoua@tchd.org if you have any questions about TCHD's comments.

Sincerely,

Pang Moua, MPP Land Use and Built Environment Specialist

cc: Sheila Lynch, Monte Deatrich, TCHD

# Tri-County Health Department Guidance for Preparation of Mosquito Control Plan

A Mosquito Control Plan should contain the following elements:

#### 1. Designation of a management entity

This is the entity with authority/responsibility for implementing the plan. Typically, this will be a Special District or a Homeowners Association. If this is the case, the applicant shall submit a copy of the organizational Service Plan, by-laws or other legal document providing the authority for mosquito control. If the entity is the developer, this should be noted.

#### 2. Funding mechanism

A method needs to be put in place to finance the program. This could be a commitment for the Service District, HOA or developer to include adequate funds for the activities as part of its annual budgeting process, or a plan by the District or HOA to assess an annual fee on residents in the subject service area, or to fund the program in some other way, per its legal authority as noted in #1.

3. Activities that will be undertaken to prevent mosquito breeding conditions. This section places emphasis on the proper design, construction, operation and maintenance of stormwater facilities to prevent mosquitoes from breeding. In most instances, it is nothing different than is already required by the County and Volume 3 of the Urban Drainage and Flood Control District's (UDFCD) Urban Storm Drainage Criteria Manual for flood control and stormwater quality. The literature on this subject, supported by local field experience, suggests that if stormwater facilities are well-designed, built to specification, and regularly inspected and maintained to meet operating standards, stormwater facilities that are designed to completely drain in 72 hours or less are likely to do so and to prevent mosquito breeding conditions.

The likelihood or extent of mosquito breeding can also be reduced through the proper design, construction and inspection/maintenance of retention ponds or constructed wetlands that are intended to hold permanent water pools.

We have found that at the time of construction of stormwater facilities, there is often little thought given to continuity of maintenance. Requiring the applicant to think through the tasks that need to be accomplished from design through operation, who will be responsible for tasks in each phase, and a schedule for their accomplishment increases the probability that these tasks will be completed.

Ideally, before getting to this point, the applicant will have considered stormwater facility options that do not rely on extended retention or detention of stormwater without flushing over a period of 2-3 days; e.g. grass swales, porous pavements, landscape detention, reducing directly connecting impervious areas to increase infiltration. This would be

Berkeley Hills Filing 2 May 3, 2021 Page 4 of 4

coordinated through and in compliance with the requirements of the County's Engineering and/or Stormwater sections.

Suggested elements in this section include the following:

- Design review Qualified personnel review construction plans and conduct field investigation to ensure construction per specifications of UDFCD Volume 3 and County criteria.
- Operation and maintenance activities:
   This should identify who will conduct these activities (e.g., staff or contractor), and a schedule or trigger point for doing each task. Again, the UDFCD's Vol. 3 contains minimum operation and maintenance activities. If staff are to be used, this section should note if they will need training and how they will receive it.
- Regular inspections:
   Facilities that are found to retain water should be inspected regularly to ensure that no mosquito larvae are present. Facilities should be inspected once a week beginning in April and continuing through September.
- Even if inspections do not reveal larvae, a larvaciding program should be established as a preventive measure at the same time that the inspection program begins (generally May) and continue through September. Some mosquitoes lay their eggs in mud, and when rain falls later, they can hatch and present a problem. Larvacide should be applied at the recommended rate and frequency specified by the product manufacturer. Mosquito control products can be found by doing a search on the internet.

  Natural control of mosquito larva can be very effective is done properly. Consult the Colorado Department of Wildlife, Fisheries Division, for consultation on proper stocking of ponds with fish that will effectively control mosquito larvae.

<u>For Technical Assistance</u> - Contact Monte Deatrich, Tri-County Health Department's mosquito control specialist, if you have any questions about any elements of the mosquito control program. Mr. Deatrich is in Tri-County's Commerce City office; he can be reached by phone at (303) 439-5902, or by e-mail at <a href="mailto:mdeatric@tchd.org">mdeatric@tchd.org</a>.



June 10, 2021

Greg Barnes Adams County Community and Economic Development 4430 South Adams County Parkway, Suite W2000A Brighton, CO 80601

RE: Berkeley Hills Filing 2 Resubmittal, PLT2021-00009

TCHD Case No. 7016

Dear Mr. Barnes.

Thank you for the opportunity to review and comment on the Final Plat for a minor subdivision to create three lots and an associated tract that will each contain a duplex with attached garage for total of six units located at 2551 W 52<sup>nd</sup> Avenue. Tri-County Health Department (TCHD) staff previously reviewed the application for the Final Plat and responded in a letter dated May 3, 2021, with the following comments. TCHD has no further comments.

# Community design to support walking and bicycling

Because chronic diseases related to physical inactivity and obesity now rank among the country's greatest public health risks, TCHD encourages community designs that make it easy for people to include regular physical activity, such as walking and bicycling, in their daily routines. Because research shows that the way we design our communities can encourage regular physical activity, TCHD strongly supports community plans that incorporate pedestrian and bicycle amenities that support the use of a broader pedestrian and bicycle network. Increasing multi-modal transportation has additional cobenefits including improved air quality, which can reduce contributions to climate change and exposure to pollutants associated with a number of health problems including asthma, lung cancer, and heart disease.

#### Radon

Radon is a naturally occurring radioactive gas that is present at high levels in all parts of Colorado due to the presence of uranium in the soil. Radon can enter homes and long-term exposure causes lung cancer. In order to prevent radon from infiltrating the home, TCHD recommends designing new homes so that they are radon resistant. This includes laying a barrier beneath the flooring system, installing a gas-tight venting pipe from the gravel level through the roof, and sealing and caulking the foundation thoroughly. More information regarding radon and radon-resistant construction techniques can be found here: <a href="https://www.epa.gov/radon/building-new-home-have-vou-considered-radon">https://www.epa.gov/radon/building-new-home-have-vou-considered-radon</a>.

Berkeley Hills Filing 2 Resub June 10, 2021 Page 2 of 4

# **Mosquito Control - Stormwater Facilities**

The site plan indicates that a detention area is proposed. Detention ponds can become sites for mosquito breeding. To reduce the potential for human exposures to West Nile and other mosquito-borne viruses, TCHD recommends that the applicant prepare a mosquito control plan. Elements of the plan should include proper design, construction and regular inspection and maintenance of stormwater quality facilities, and mosquito larvaciding if the insects become a problem. The applicant may submit the mosquito control plan to TCHD for review. More information is available here <a href="http://www.tchd.org/276/Mosquitoes-West-Nile-Virus">http://www.tchd.org/276/Mosquitoes-West-Nile-Virus</a>. A guidance document is attached.

Please feel free to contact me at 720-200-1537 or pmoua@tchd.org if you have any questions about TCHD's comments.

Sincerely,

Pang Moua, MPP Land Use and Built Environment Specialist

cc: Sheila Lynch, Monte Deatrich, TCHD

# Tri-County Health Department Guidance for Preparation of Mosquito Control Plan

A Mosquito Control Plan should contain the following elements:

# 1. <u>Designation of a management entity</u>

This is the entity with authority/responsibility for implementing the plan. Typically, this will be a Special District or a Homeowners Association. If this is the case, the applicant shall submit a copy of the organizational Service Plan, by-laws or other legal document providing the authority for mosquito control. If the entity is the developer, this should be noted.

#### 2. Funding mechanism

A method needs to be put in place to finance the program. This could be a commitment for the Service District, HOA or developer to include adequate funds for the activities as part of its annual budgeting process, or a plan by the District or HOA to assess an annual fee on residents in the subject service area, or to fund the program in some other way, per its legal authority as noted in #1.

3. Activities that will be undertaken to prevent mosquito breeding conditions
This section places emphasis on the proper design, construction, operation and maintenance of stormwater facilities to prevent mosquitoes from breeding. In most instances, it is nothing different than is already required by the County and Volume 3 of the Urban Drainage and Flood Control District's (UDFCD) Urban Storm Drainage Criteria Manual for flood control and stormwater quality. The literature on this subject, supported by local field experience, suggests that if stormwater facilities are well-designed, built to specification, and regularly inspected and maintained to meet operating standards, stormwater facilities that are designed to completely drain in 72 hours or less are likely to do so and to prevent mosquito breeding conditions.

The likelihood or extent of mosquito breeding can also be reduced through the proper design, construction and inspection/maintenance of retention ponds or constructed wetlands that are intended to hold permanent water pools.

We have found that at the time of construction of stormwater facilities, there is often little thought given to continuity of maintenance. Requiring the applicant to think through the tasks that need to be accomplished from design through operation, who will be responsible for tasks in each phase, and a schedule for their accomplishment increases the probability that these tasks will be completed.

Ideally, before getting to this point, the applicant will have considered stormwater facility options that do not rely on extended retention or detention of stormwater without flushing over a period of 2-3 days; e.g. grass swales, porous pavements, landscape detention, reducing directly connecting impervious areas to increase infiltration. This would be coordinated through and in compliance with the requirements of the County's Engineering and/or Stormwater sections.

Suggested elements in this section include the following:

- Design review Qualified personnel review construction plans and conduct field investigation to ensure construction per specifications of UDFCD Volume 3 and County criteria.
- Operation and maintenance activities:
   This should identify who will conduct these activities (e.g., staff or contractor), and a schedule or trigger point for doing each task. Again, the UDFCD's Vol. 3 contains minimum operation and maintenance activities. If staff are to be used, this section should note if they will need training and how they will receive it.
- Regular inspections:
   Facilities that are found to retain water should be inspected regularly to ensure that no mosquito larvae are present. Facilities should be inspected once a week beginning in April and continuing through September.
- Larvacide program:

Even if inspections do not reveal larvae, a larvaciding program should be established as a preventive measure at the same time that the inspection program begins (generally May) and continue through September. Some mosquitoes lay their eggs in mud, and when rain falls later, they can hatch and present a problem. Larvacide should be applied at the recommended rate and frequency specified by the product manufacturer. Mosquito control products can be found by doing a search on the internet. Natural control of mosquito larva can be very effective is done properly. Consult the Colorado Department of Wildlife, Fisheries Division, for consultation on proper stocking of ponds with fish that will effectively control mosquito larvae.

<u>For Technical Assistance</u> - Contact Monte Deatrich, Tri-County Health Department's mosquito control specialist, if you have any questions about any elements of the mosquito control program. Mr. Deatrich is in Tri-County's Commerce City office; he can be reached by phone at (303) 439-5902, or by e-mail at <a href="mailto:mdeatric@tchd.org">mdeatric@tchd.org</a>.



September 15, 2021

Greg Barnes Adams County Community and Economic Development 4430 South Adams County Parkway, Suite W2000A Brighton, CO 80601

RE: Berkeley Hills Subdivision, Filing 2, PLT2021-00020

TCHD Case No. 7200

Dear Mr. Barnes.

Thank you for the opportunity to review and comment on the Preliminary Plat for major subdivision to create three lots, each of which will contain a duplex with attached garages for a total of six units located at 2551 West 52<sup>nd</sup> Avenue. Tri-County Health Department (TCHD) staff has reviewed the application for compliance with applicable environmental and public health regulations and principles of healthy community design. After reviewing the application, TCHD has the following comments.

# Community design to support walking and bicycling

Because chronic diseases related to physical inactivity and obesity now rank among the country's greatest public health risks, TCHD encourages community designs that make it easy for people to include regular physical activity, such as walking and bicycling, in their daily routines. Because research shows that the way we design our communities can encourage regular physical activity, TCHD strongly supports community plans that incorporate pedestrian and bicycle amenities that support the use of a broader pedestrian and bicycle network. Increasing multi-modal transportation has additional cobenefits including improved air quality, which can reduce contributions to climate change and exposure to pollutants associated with a number of health problems including asthma, lung cancer, and heart disease.

In order to promote walking and bicycling through this development, TCHD encourages the applicant to consider the inclusion of the following as they design the community.

- A system of sidewalks, bike paths and open space trail networks that are welldesigned and well-lit, safe, and attractive so as to promote bicycle and pedestrian use.
- Bicycle and pedestrian networks that provide direct connections between destinations in and adjacent to the community.
- Where public transportation systems exist, direct pedestrian access should be provided to increase transit use and reduce unnecessary vehicle trips, and

Berkeley Hills Subdivision, Filing 2 September 15, 2021 Page 2 of 5

related vehicle emissions. The pedestrian/bicycle networks should be integrated with the existing and future transit plans for the area.

- Streets that are designed to be pedestrian/bike friendly and to reduce vehicle and pedestrian/bicycle fatalities.
- Bicycle facilities and racks are provided in convenient locations.

#### Healthy building design standards:

Building design can impact health in several ways including through the materials used and the amount of volatile organic compounds (VOCs) or other harmful chemicals that they contain, the air and water quality, the amount of daylight available, and even by encouraging physical activity and social interaction. TCHD encourages the applicant to consider incorporating design standards into the development to ensure a health-promoting environment. The applicant could pursue building certifications such as LEED, WELL Building Standard, Certified Healthy, or Living Building Challenge.

#### Radon

Radon is a naturally occurring radioactive gas that is present at high levels in all parts of Colorado due to the presence of uranium in the soil. Radon can enter homes and long-term exposure causes lung cancer. In order to prevent radon from infiltrating the home, TCHD recommends designing new homes so that they are radon resistant. This includes laying a barrier beneath the flooring system, installing a gas-tight venting pipe from the gravel level through the roof, and sealing and caulking the foundation thoroughly. More information regarding radon and radon-resistant construction techniques can be found here: <a href="https://www.epa.gov/radon/building-new-home-have-you-considered-radon">https://www.epa.gov/radon/building-new-home-have-you-considered-radon</a>.

# **Mosquito Control - Stormwater Facilities**

The site plan indicates that a detention area is proposed. Detention ponds can become sites for mosquito breeding. To reduce the potential for human exposures to West Nile and other mosquito-borne viruses, TCHD recommends that the applicant prepare a mosquito control plan. Elements of the plan should include proper design, construction and regular inspection and maintenance of stormwater quality facilities, and mosquito larvaciding if the insects become a problem. The applicant may submit the mosquito control plan to TCHD for review. More information is available here <a href="http://www.tchd.org/276/Mosquitoes-West-Nile-Virus">http://www.tchd.org/276/Mosquitoes-West-Nile-Virus</a>. A guidance document is attached.

Please feel free to contact me at 720-200-1537 or pmoua@tchd.org if you have any questions about TCHD's comments.

A

Berkeley Hills Subdivision, Filing 2 September 15, 2021 Page 3 of 5

Sincerely,

Pang Moua, MPP Land Use and Built Environment Specialist

cc: Sheila Lynch, Keith Homersham, TCHD

Berkeley Hills Subdivision, Filing 2 September 15, 2021 Page 4 of 5

# Tri-County Health Department Guidance for Preparation of Mosquito Control Plan

A Mosquito Control Plan should contain the following elements:

# 1. <u>Designation of a management entity</u>

This is the entity with authority/responsibility for implementing the plan. Typically, this will be a Special District or a Homeowners Association. If this is the case, the applicant shall submit a copy of the organizational Service Plan, by-laws or other legal document providing the authority for mosquito control. If the entity is the developer, this should be noted.

#### 2. Funding mechanism

A method needs to be put in place to finance the program. This could be a commitment for the Service District, HOA or developer to include adequate funds for the activities as part of its annual budgeting process, or a plan by the District or HOA to assess an annual fee on residents in the subject service area, or to fund the program in some other way, per its legal authority as noted in #1.

3. Activities that will be undertaken to prevent mosquito breeding conditions
This section places emphasis on the proper design, construction, operation and maintenance of stormwater facilities to prevent mosquitoes from breeding. In most instances, it is nothing different than is already required by the County and Volume 3 of the Urban Drainage and Flood Control District's (UDFCD) Urban Storm Drainage Criteria Manual for flood control and stormwater quality. The literature on this subject, supported by local field experience, suggests that if stormwater facilities are well-designed, built to specification, and regularly inspected and maintained to meet operating standards, stormwater facilities that are designed to completely drain in 72 hours or less are likely to do so and to prevent mosquito breeding conditions.

The likelihood or extent of mosquito breeding can also be reduced through the proper design, construction and inspection/maintenance of retention ponds or constructed wetlands that are intended to hold permanent water pools.

We have found that at the time of construction of stormwater facilities, there is often little thought given to continuity of maintenance. Requiring the applicant to think through the tasks that need to be accomplished from design through operation, who will be responsible for tasks in each phase, and a schedule for their accomplishment increases the probability that these tasks will be completed.

Berkeley Hills Subdivision, Filing 2 September 15, 2021 Page 5 of 5

Ideally, before getting to this point, the applicant will have considered stormwater facility options that do not rely on extended retention or detention of stormwater without flushing over a period of 2-3 days; e.g. grass swales, porous pavements, landscape detention, reducing directly connecting impervious areas to increase infiltration. This would be coordinated through and in compliance with the requirements of the County's Engineering and/or Stormwater sections.

Suggested elements in this section include the following:

- Design review Qualified personnel review construction plans and conduct field investigation to ensure construction per specifications of UDFCD Volume 3 and County criteria.
- Operation and maintenance activities:
   This should identify who will conduct these activities (e.g., staff or contractor), and a schedule or trigger point for doing each task. Again, the UDFCD's Vol. 3 contains minimum operation and maintenance activities. If staff are to be used, this section should note if they will need training and how they will receive it.
- Regular inspections:
   Facilities that are found to retain water should be inspected regularly to ensure that no mosquito larvae are present. Facilities should be inspected once a week beginning in April and continuing through September.
- Larvacide program:
  - Even if inspections do not reveal larvae, a larvaciding program should be established as a preventive measure at the same time that the inspection program begins (generally May) and continue through September. Some mosquitoes lay their eggs in mud, and when rain falls later, they can hatch and present a problem. Larvacide should be applied at the recommended rate and frequency specified by the product manufacturer. Mosquito control products can be found by doing a search on the internet. Natural control of mosquito larva can be very effective is done properly. Consult the Colorado Department of Wildlife, Fisheries Division, for consultation on proper stocking of ponds with fish that will effectively control mosquito larvae.

<u>For Technical Assistance</u> - Contact Monte Deatrich, Tri-County Health Department's mosquito control specialist, if you have any questions about any elements of the mosquito control program. Mr. Deatrich is in Tri-County's Commerce City office; he can be reached by phone at (303) 439-5902, or by e-mail at <a href="mailto:mdeatric@tchd.org">mdeatric@tchd.org</a>.



1123 West 3<sup>rd</sup> Avenue Denver, Colorado 80223 Telephone: **303.571.3306** Facsimile: 303. 571.3284 donna.l.george@xcelenergy.com

May 10, 2021

Adams County Community and Economic Development Department 4430 South Adams County Parkway, 3<sup>rd</sup> Floor, Suite W3000 Brighton, CO 80601

Attn: Greg Barnes

Re: Berkeley Hills Filing No. 2, Case # PLT2021-00009

Public Service Company of Colorado's (PSCo) Right of Way & Permits Referral Desk has determined **there is a conflict** with the above captioned project. With the proposed drainage easement along the east/rear lot lines, it is unclear whether or not there is room for the electric distribution lines in this area, given the requirement for electric facilities is an 8-foot wide utility easement.

The property owner/developer/contractor must complete the application process as soon as possible to work with a Designer in order to resolve these placement issues. An application may be placed via <a href="mailto:xcelenergy.com/InstallAndConnect">xcelenergy.com/InstallAndConnect</a> for any new natural gas or electric service, or modification to the existing overhead electric distribution facilities within the subject property.

Additional easements may need to be acquired by separate document for new facilities (i.e. transformers) – be sure to contact the Designer and request that they connect with a Right-of-Way and Permits Agent in this event.

Donna George
Right of Way and Permits
Public Service Company of Colorado dba Xcel Energy



1123 West 3<sup>rd</sup> Avenue Denver, Colorado 80223 Telephone: **303.571.3306** Facsimile: 303. 571.3284 donna.l.george@xcelenergy.com

June 17, 2021

Adams County Community and Economic Development Department 4430 South Adams County Parkway, 3<sup>rd</sup> Floor, Suite W3000 Brighton, CO 80601

Attn: Greg Barnes

Re: Berkeley Hills F1 - Resubmittal, Case # PLT2021-00009

Public Service Company of Colorado's Right of Way & Permits Referral Desk has determined **there is a potential conflict** with the above captioned project. If electric distribution facilities will be located along the fronts of the lots along with natural gas distribution, the utility easements must be 10-feet wide.

It is acknowledged that there will be coordination with a Designer to resolve potential placement issues.

Additional easements may need to be acquired by separate document for new facilities (i.e. transformers) – be sure to contact the Designer and request that they connect with a Right-of-Way and Permits Agent in this event.

Donna George Right of Way and Permits Public Service Company of Colorado dba Xcel Energy



1123 West 3<sup>rd</sup> Avenue Denver, Colorado 80223 Telephone: **303.571.3306** Facsimile: 303. 571.3284 donna.l.george@xcelenergy.com

September 17, 2021

Adams County Community and Economic Development Department 4430 South Adams County Parkway, 3<sup>rd</sup> Floor, Suite W3000 Brighton, CO 80601

Attn: Greg Barnes

Re: Berkeley Hills Filing No. 2, Case # PLT2021-00020

Public Service Company of Colorado's Right of Way & Permits Referral Desk has determined **there is a conflict** with the above captioned project. If electric distribution facilities will be located along the fronts of the lots along with natural gas distribution, the utility easements must be 10-feet wide. If the electric distribution lines will be located along the east property lines, an additional 8-foot utility easements needs to be added west of the 15-foot wide drainage easement.

If the property owner/developer/contractor has already completed the application process for any new natural gas or electric service or modification to existing facilities (xcelenergy.com/InstallAndConnect), they must continue to work with the Designer assigned to the project for approval of design details.

Additional easements may need to be acquired by separate document for new facilities (i.e. transformers) – be sure to contact the Designer and request that they connect with a Right-of-Way and Permits Agent in this event.

Donna George Right of Way and Permits Public Service Company of Colorado dba Xcel Energy



1123 West 3<sup>rd</sup> Avenue Denver, Colorado 80223 Telephone: **303.571.3306** Facsimile: 303. 571. 3284 donna.l.george@xcelenergy.com

October 7, 2021

Adams County Community and Economic Development Department 4430 South Adams County Parkway, 3<sup>rd</sup> Floor, Suite W3000 Brighton, CO 80601

Attn: Greg Barnes

Re: Berkeley Hills Filing No. 2 – 2<sup>nd</sup> referral, Case # PLT2021-00020

Public Service Company of Colorado's Right of Way & Permits Referral Desk has no additional comments to what has been previously conveyed for **Berkeley Hills F2**.

Donna George
Right of Way and Permits
Public Service Company of Colorado dba Xcel Energy



1123 West 3<sup>rd</sup> Avenue Denver, Colorado 80223 Telephone: **303.571.3306** Facsimile: 303. 571.3284 donna.l.george@xcelenergy.com

September 17, 2021

Adams County Community and Economic Development Department 4430 South Adams County Parkway, 3<sup>rd</sup> Floor, Suite W3000 Brighton, CO 80601

Attn: Greg Barnes

Re: Berkeley Hills Filing No. 2, Case # PLT2021-00020

Public Service Company of Colorado's Right of Way & Permits Referral Desk has determined **there is a conflict** with the above captioned project. If electric distribution facilities will be located along the fronts of the lots along with natural gas distribution, the utility easements must be 10-feet wide. If the electric distribution lines will be located along the east property lines, an additional 8-foot utility easements needs to be added west of the 15-foot wide drainage easement.

If the property owner/developer/contractor has already completed the application process for any new natural gas or electric service or modification to existing facilities (xcelenergy.com/InstallAndConnect), they must continue to work with the Designer assigned to the project for approval of design details.

Additional easements may need to be acquired by separate document for new facilities (i.e. transformers) – be sure to contact the Designer and request that they connect with a Right-of-Way and Permits Agent in this event.

Donna George Right of Way and Permits Public Service Company of Colorado dba Xcel Energy

## **Greg Barnes**

From: Karen Dionisio <ksdionisio@hotmail.com>

**Sent:** Friday, April 23, 2021 11:46 AM

**To:** Greg Barnes

**Subject:** Case PLT2021-00009 Berkeley Hills

#### Please be cautious: This email was sent from outside Adams County

I live on Lilac Lane and have lived at this location for over 20 years. I am not pleased with the dense building that is happening in my neighborhood. The Aria apartments promised they would not build any structures more than three stories high. They have now built a structure that is at least 5 stories high. The continued building of apartments condos and duplexes in this area have created traffic congestion on 52nd avenue. The county does not maintain the north side of 52nd avenue, It is riddled with pot holes. The additional traffic has not been addressed and the Street is too narrow to accommodate additional traffic without turn lanes and maintenance. Please do not add to the problems by allowing more building without some changes being made to 52nd avenue. Because of the additional traffic and the large trucks using 52nd to avoid the roundabout on Pecos and I 70 and to get from Pecos to Federal the traffic congestion is ridiculous at times. We cannot keep building without making adjustments to the streets.

Since the Aria apartments are now fully occupied petty thievery has become a real problem. Children's toys disappear, nothing can be left out overnight because it will be gone by morning.

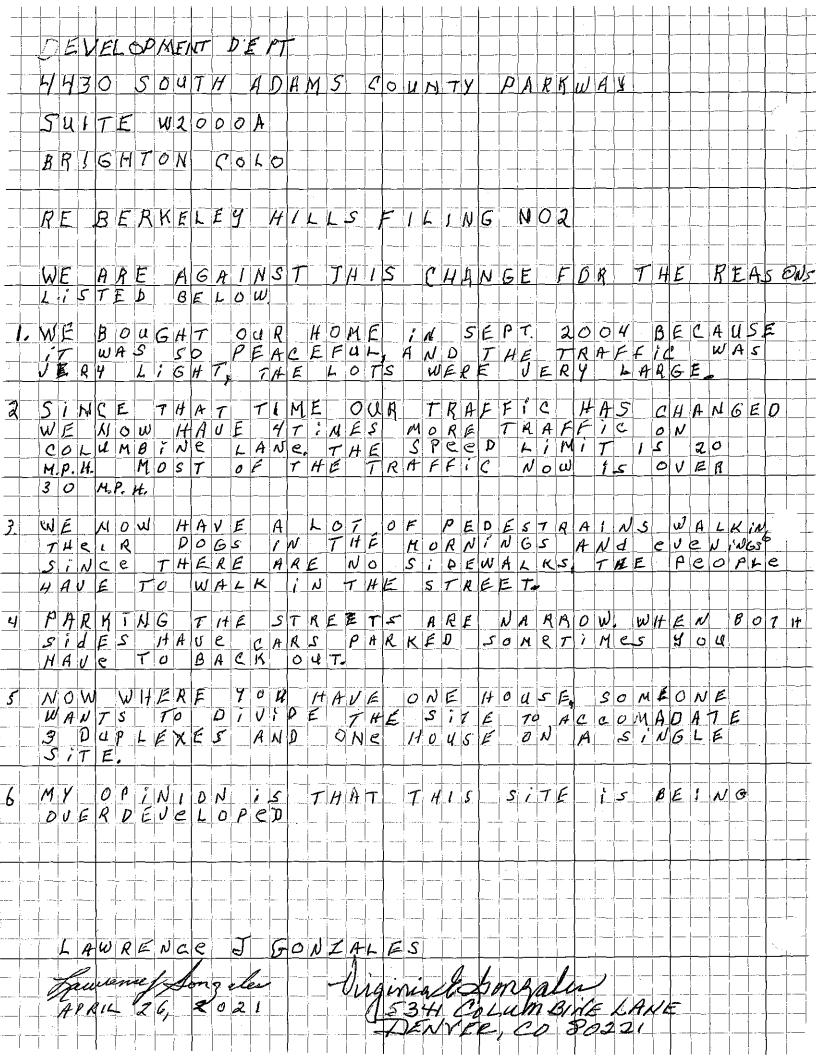
I oppose six additional duplexes at this location. We already have many condos being built at 52nd and Zuni as well as condos at the Aria apartments and condos at 52nd from Federal to Clay. I know the Aria complex is actually Denver County but it does impact our neighborhood which is adjacent to this property.

Please consider my concerns because of the impact it has on our neighborhood.

Please do not approve this request for a minor subdivision. Six units are too many for this location.

Sent from Outlook

Sent from my iPad



## **Greg Barnes**

From: Coleman Jett <jett.coleman@gmail.com>

**Sent:** Thursday, May 20, 2021 3:11 PM

**To:** Greg Barnes

**Subject:** Berkeley Hills, Filing No 2 - PLT2021-0009

#### Please be cautious: This email was sent from outside Adams County

Hi,

I received the letter about the minor subdivision only a few days ago but see the note requesting a response by 5/7/2021. Please note, as a homeowner at 5055 Bryant St, Denver, CO 80221, just a couple blocks from this location, I support the subdivision and the building of duplexes. This area lacks new development and needs some attention. I support redT's plans.

--

Thank you,

Coleman Jett 972-795-7977 jett.coleman@gmail.com

# **Greg Barnes**

**From:** Greg Barnes

Sent: Tuesday, September 21, 2021 11:34 AM

**To:** Greg Barnes

**Subject:** Public Comment: Berkeley Hills, F2

Donna Marshall called. She supports duplex living, and wants to ensure that adequate parking is being considered.



#### **Greg Barnes**

Planner III, Community and Economic Development Dept.
ADAMS COUNTY, COLORADO
4430 S. Adams County Parkway, 1st Floor, Suite W2000A
Brighton, CO 80601-8216
720.523.6853 <a href="mailto:qiparnes@adcogov.org">qiparnes@adcogov.org</a>
adcogov.org

# Beginning July 27, 2020, my work schedule is:

Monday – Alternating weeks of 7 am - 3:30 pm and off Tuesday – Friday – 7 am - 4:30 pm

Community & Economic Development Department www.adcogov.org



4430 South Adams County Parkway 1st Floor, Suite W2000B Brighton, CO 80601-8218

PHONE 720.523,6880 FAX 720.523,6967 EMAIL: epermitcenter@adcogov.org

# **Request for Comments**

Case Name: Berkeley Hills Subdivision, Filing 2, Preliminary Plat

Case Number: PLT2021-00020

August 24, 2021

The Adams County Planning Commission is requesting comments on the following application: **Preliminary plat for major subdivision to create six lots.** You were previously notified of an application on this property to create six dwellings on three lots. The applicant has revised the request to now propose six dwellings on six lots. Any comments previously provided as part of the previous application will still be included to the Planning Commission and Board of County Commissioners. This request is located at 2551 West 52nd Avenue. The Assessor's Parcel Number is 0182517119002.

Applicant Information: KEVIN WULFEKUHLER

1335 S INCA ST DENVER, CO 80223

Please forward any written comments on this application to the Community and Economic Development Department at 4430 South Adams County Parkway, Suite W2000A Brighton, CO 80601-8216 or call (720) 523-6800 by 09/17/2021 in order that your comments may be taken into consideration in the review of this case. If you would like your comments included verbatim please send your response by way of e-mail to GJBarnes@adcogov.org.

Once comments have been received and the staff report written, the staff report and notice of public hearing dates may be forwarded to you upon request. The full text of the proposed request and additional colored maps can be obtained by contacting this office or by accessing the Adams County web site at www.adcogov.org/planning/currentcases.

Thank you for your review of this case.

s Barnes

Greg Barnes Planner III Community & Economic Development Department www.adcogov.org



4430 South Adams County Parkway 1st Floor, Suite W2000B Brighton, CO 80601-8218

PHONE 720.523.6880 FAX 720.523.6967 EMAIL: epermitcenter@adcogov.org

# **Public Hearing Notification**

Case Name: Berkeley Hills Subdivision, Filing 2, Preliminary Pl.

Case Number: PLT2021-00020

Planning Commission Hearing Date: 1/13/2022 at 6:00 p.m. Board of County Commissioners Hearing Date: 2/1/2022 at 9:30 a.m.

December 16, 2021

A public hearing has been set by the Adams County Planning Commission and the Board of County Commissioners to consider the following requests:

1. Preliminary plat for major subdivision to create six lots; 2. Waiver from subdivision design standards to create lots that exceed a 3:1 lot depth-to-width-ratio.

Applicant Information: KEVIN WULFEKUHLER, 1335 S INCA ST., DENVER, CO 80223

The proposed use will be Residential. This request is located at 2551 W. 52nd Avenue on 0.6 ac. The Assessor's Parcel Number is 0182517119002.

The hearing will be held in the Adams County Hearing Room located at 4430 S. Adams County Pkwy, Brighton CO 80601. This will be a public hearing and any interested parties may attend and be heard. The Applicant and Representative's presence at these hearings is requested. If you require any special accommodations (e.g., wheelchair accessibility, an interpreter for the hearing impaired, etc.) please contact the Adams County Community and Economic Development Department at (720) 523-6800 (or if this is a long distance call, please use the County's toll free telephone number at 1-800-824-7842) prior to the meeting date.

For further information regarding this case, please contact the Community and Economic Development Department, 4430 S. Adams County Pkwy, Brighton, CO 80601, 720-523-6800. This is also the location where maps and/or text certified by the Planning Commission may be viewed. The full text of the proposed request and additional colored maps can be obtained by contacting this office or by accessing the Adams County web site at www.adcogov.org/planning/currentcases. Thank you for your review of this case.

Planner III

Greg Barnes

Planning Commission Hearing Date: 1/13/2022 at 6:00 p.m. Board of County Commissioners Hearing Date: 2/1/2022 at 9:30 a.m. Both hearings will be held at 4430 S. Adams County Pkwy, Brighton, CO 80601

Request: 1. Preliminary plat for major subdivision to create six lots; 2. Waiver from subdivision design standards to create lots that

**Public Notice** Case Name: Berkeley Hills Subdivision, Filing 2, Preliminary Plat Case Number: PLT2021-00020

exceed a 3:1 lot depth to width ratio. Location of Request: 2551 W 52nd Ave Parcel Number: 0182517119002

Legal Description:

A PARCEL OF LAND BEING A PART OF THE NORTHEAST 1/4 OF SECTION 17, TOWNSHIP 3 SOUTH, RANGE 68 WEST OF THE 6TH PRINCIPAL MERIDIAN, BEING LOT 2, BERKELEY HILLS - PLAT CORRECTION

2, BERKELEY HILLS - PLAT CORRECTION NO 1 (REC. #2021000020032), COUNTY OF ADAMS, STATE OF COLORADO, ALSO BEING MORE PARTICULARLY DESCRIBED AS FOLLOWS: COMMENCING AT THE EAST 1/4 CORNER OF SAID SECTION 17; THENCE ON THE SOUTH LINE OF THE SOUTHEAST 1/4 OF THE NORTHEAST 1/4 OF SAID SECTION 17; S89°57'58"W, A DISTANCE OF 659.00 FEET; THENCE ON THE EAST LINE OF SAID SERKELEY HILLS - PLAT CORRECTION NO. 1, AND THAT LINE EXTENDED, N00°23'30"W, 1, AND THAT LINE EXTENDED, N00°23'30"W, 1

BERKELEY HILLS - PLAT CORRECTION NO. 1, AND THAT LINE EXTENDED, NO0°23'30"W, A DISTANCE OF 280.00 FEET TO THE POINT OF BEGINNING, ALSO BEING THE SOUTHEAST CORNER OF SAID LOT 2, BERKLEY HILLS - PLAT CORRECTION NO. 1; THENCE ON THE BOUNDARY OF SAID LOT 2 THE FOLLOWING EIGHT COURSES: 1) THE FOLLOWING EIGHT COURSES: 10 SO0°67'85"W, A DISTANCE OF 165 36 EEET.

THENCE ON THE BOUNDARY OF SAID LOT 2
THE FOLLOWING EIGHT COURSES: 1)
S89°57'58"W, A DISTANCE OF 165.35 FEET;
2) A DISTANCE OF 35.66 FEET ON A
NON-TANGENT CURVE TO THE LEFT
HAVING A RADIUS OF 471.43 FEET, A DELTA
OF 04°20'02", A CHORD BEARING
N12°39'42"W AND A CHORD LENGTH OF
35.65 FEET; 3) N10°29'41"E, A DISTANCE OF
91.21 FEET; 4) A DISTANCE OF 30.33 FEET
ON A TANGENT CURVE TO THE RIGHT
HAVING A RADIUS OF 49.00 FEET, A DELTA
OF 35°27'36", A CHORD BEARING
N28°13'29"E AND A CHORD LENGTH OF
29.84 FEET; 5) N45°57'17"E, A DISTANCE OF
106.26 FEET; 6) A DISTANCE OF
106.26 FEET; 6) A DISTANCE OF
106.26 FEET; 6) TANGE OF
0N A TANGENT CURVE TO THE LEFT
WHICH HAS A RADIUS OF 77.55 FEET, A
DELTA OF 73°29'09", A CHORD BEARING
N09°12'42"E AND A CHORD LENGTH OF
92.78 FEET; 7) S72°32'15"E, A DISTANCE OF
305.60 FEET TO THE POINT OF BEGINNING;
SAID PARCEL CONTAINS 31,545 SQUARE
FEET OR 0.59 ACRES, MORE OR LESS.

Case Manager: Greg Barnes

Applicant: KEVIN WULFEKUHLER, 1335 S INCA ST, DENVER, CO 80223 Legal Notice No. NTS432

First Publication: December 30, 2021 Last Publication: December 30, 2021 Publisher: Westminster Window



# Referral Listing Case Number PLT2021-00020 Berkeley Hills Subdivision, Filing 2, Preliminary Plat

Agency	Contact Information
Adams County Assessor	Margaret Grondalsky 4430 S Adams County Pkwy C2100 Brighton CO 80601 720.523.6712 MGrondalski@adcogov.org
Adams County Attorney	Christine Fitch 4430 S Adams County Pkwy Brighton CO 80601 720-523-6352 CFitch@adcogov.org
Adams County CEDD Addressing	David Dittmer 4430 S Adams County Pkwy Brighton CO 80601 720.523.6800 ddittmer@adcogov.org
Adams County CEDD Administrative	Gina Maldonado 4430 S Adams County Pkwy Brighton CO 80601 720-523-6823 gmaldonado@adcogov.org
Adams County CEDD Building Safety	Justin Blair 4430 S Adams County Pkwy Brighton CO 80601 720-523-6825 JBlair@adcogov.org
Adams County CEDD Engineer	Devt. Services Engineering 4430 S Adams County Pkwy Brighton CO 80601 720-523-6800 Contact Person May Vary Depending on Case
Adams County CEDD Right-of-Way	David Dittmer 4430 S Adams County Pkwy. Brighton CO 80601 720-523-6837 ddittmer@adcogov.org
Adams County Constiuent Services	Matt Gorenc 4430 S Adams County Pkwy Brighton CO 80220 720.523.6997 mgorenc@adcogov.org

**Contact Information** Agency Adams County CSWB Code Compliance Officer Doug Fish 4430 S Adams County Pkwy Brighton CO 80601 720.523.6807 dfish@adcogov.org Adams County CSWB Neighborhood Services Division Gail Moon 4430 S Adams County Pkwy Brighton CO 80601 720-523-6856 gmoon@adcogov.org Adams County Fire Protection District Whitney Even 7980 Elmwood Lane Denver CO 80221 303-539-6802 303-539-6802 weven@acfpd.org Adams County Fire Protection District Carla Gutierrez 7980 Elmwood Ln. Denver CO 80221 303-539-6862 cgutierrez@acfpd.org Adams County POSCA Deputy Director Marc Pedrucci 9755 Henderson Rd Brighton CO 80601 303-637-8014 mpedrucci@adcogov.org Adams County POSCA Natural Resource Specialist Aaron Clark 9755 Henderson Rd Brighton CO 80601 (303) 637-8005 aclark@adcogov.org Adams County Public Works Construction Inspection 4430 S Adams County Pkwy Brighton CO 80601 720-523-6965 Send to Case Engineer Adams County Sheriff **Community Connections** 4430 S Adams County Pkwy Brighton CO 80601 303-655-3283 CommunityConnections@adcogov.org Adams County Sheriff Rick Reigenborn 4430 S Adams County Pkwy Brighton CO 80601 (303) 654-1850 rreigenborn@adcogov.org Adams County Treasurer Lisa Culpepper 4430 S Adams County Pkwy Brighton CO 80601 720.523-6166 lculpepper@adcogov.org

**Contact Information** Agency Wendy Carter Berkeley Neighborhood Association 4420 W 52nd Pl Denver CO 80212 (303) 888-6350 (303) 477-9669 berkeleyneighborhoodassoc@gmail.com Berkeley Sanitation District Sharon Whitehair 1600 W 12th Ave (303)628-6620 berkeleywater@gmail.com Century Link Joseph Osbourne 303.518.3360 RCUs only: joseph.osborne@centurylink.com Century Link Network Real Estate Team 303.518.3360 VSPs ONLY: relocations@centurylink.com Century Link NRE Easement 303.518.3360 PLTs ONLY: nre.easement@centurylink.com Century Link, Inc Ken Miller 5325 Zuni St, Rm 728 Denver CO 80221 303.518.3360 RCUs ONLY: kenneth.r.miller@lumen.com Colorado Department of Transportation (CDOT) Steve Loeffler 2829 W Howard Pl 2nd Floor Denver CO 80204 303-757-9891 steven.loeffler@state.co.us Colorado Division of Water Resources Joanna Williams Office of State Engineer 1313 Sherman St, Room 818 Denver CO 80203 303-866-3581 joanna.williams@state.co.us Colorado Division of Wildlife Hannah Posey 6060 Broadway St. Denver CO 80216-1000 303-947-1798 hannah.posey@state.co.us Colorado Geological Survey Jill Carlson 1500 Illinois Street Golden CO 80401 303-384-2643 303-384-2655 CGS LUR@mines.edu Colorado Geological Survey: CGS\_LUR@mines.edu Jill Carlson Mail CHECK to Jill Carlson 303-384-2643 303-384-2655

CGS LUR@mines.edu

**Contact Information** Agency COMCAST JOE LOWE 8490 N UMATILLA ST FEDERAL HEIGHTS CO 80260 303-603-5039 Denver Water Paul Peloquin 4455 W 58th Ave Unit A Arvada CO 80002 (303) 477-1914 paul.peloquin@denverwater.org Denver Water Kela Naso 4455 W 58th Ave Unit A Arvada CO 80002 303-628-6620 Kela.Naso@denverwater.org METRO WASTEWATER RECLAMATION **CRAIG SIMMONDS** 6450 YORK ST. DENVER CO 80229 303-286-3338 CSIMMONDS@MWRD.DST.CO.US North Lincoln Water and Sanitation District JORGE HINOJOS 1560 Broadway **Suite 1400** Denver CO 80202 303-861-0061 jorge.hinojos@tetratech.com North Lincoln Water and Sanitation District nlwsdistrict1@gmail.com Northridge Estates at Gold Run HOA Shane Lussier 2305 Canyon Blvd **BOULDER CO 80302** 303-693-2118 shane@cchoapros.com Public Service Company of Colorado (PSCo) dba Xcel Energy 1123 W 3rd Ave Denver CO 80223 303.571.3306 bdrco@xcelenergy.com Public Service Company of Colorado (PSCo) dba Xcel Energy 1123 W 3rd Ave Denver CO 80223 303.571.3306 bdrco@xcelenergy.com Public Service Company of Colorado (PSCo) dba Xcel Energy Donna George 1123 W 3rd Ave DENVER CO 80223 303-571-3306 Donna.L.George@xcelenergy.com

**Contact Information** Agency Public Service Company of Colorado (PSCo) dba Xcel Energy Donna George 1123 W 3rd Ave DENVER CO 80223 303-571-3306 Donna.L.George@xcelenergy.com Regional Transportation District (RTD) Paul Von Fay 1560 Broadway Suite 700 Denver CO 80202 303-299-2317 engineering@rtd-denver.com Tri-County Health Department Sheila Lynch 6162 S Willow Dr Suite 100 Greenwood Village CO 80111 720-200-1571 landuse@tchd.org Tri-County Health: Mail CHECK to Sheila Lynch Tri-County Health landuse@tchd.org United States Postal Service Jason Eddleman 303-853-6025 Jason.G.Eddleman@usps.gov WESTMINSTER SCHOOL DISTRICT #50 Jackie Peterson 7002 Raleigh Street WESTMINSTER CO 80030 720-542-5100

jpeterson@adams50.org

2018-1 IH BORROWER LP 1717 MAIN ST STE 2000 DALLAS TX 75201-4657 ARIA APARTMENTS LLC 2791 W 52ND AVE APT 1-103 DENVER CO 80221-1251

5132 ELM COURT LLC 2675 ALKIRE ST GOLDEN CO 80401 ARIA MASTER ASSOCIATION INC 1600 WYNKOOP ST STE 200 DENVER CO 80202-1157

ADAMS, GRANT S 5175 ZUNI ST DENVER CO 80221-1379 ARIA MASTER ASSOCIATION LLC 1600 WYNKOOP ST STE 200 DENVER CO 80202-1157

AERTS,BRADLEY O 5085 CLAY ST DENVER CO 80221-1221 ARIA WEINS SEVILLE LP 1298 S SANTA FE DR DENVER CO 80223-3215

ALCALA, GUADALUPE 5065 CLAY ST DENVER CO 80221-1221 ARIES,EMILIE 5120 CLAY ST DENVER CO 80221-1224

ALU,T BRYAN 2840 W PARKSIDE PL DENVER CO 80221 ARREDONDO, ELEAZAR L SR 5082 BRYANT ST DENVER CO 80221-1214

ARCHULETA ALISON 5410 BRYANT ST DENVER CO 80221-1628 AVENA ERNESTO AND AVENA RUIZ MINERVA 13990 HUDSON ST THORNTON CO 80602-7832

ARELLANO, MARIA R 5127 CLAY ST DENVER CO 80221-1223 AYDLETT,STANTON 5142 DECATUR ST DENVER CO 80221-1232

ARES,MARNA TRUST 2835 W PARKSIDE PL 309 DENVER CO 80221

BARR,MICHAEL DEAN 5170 CLAY ST DENVER CO 80221-1224

ARIA 18 LP 6279 W 38TH AVE STE 9 WHEAT RIDGE CO 80033-5068 BAUER RONALD F 10435 OXFORD RD LONGMONT CO 80504-7722 BEACH COURT BUILDERS LLC 129 SKYVIEW CT LOUISVILLE CO 80027-9409 BROWN,ROBERT A 5152 BRYANT ST DENVER CO 80221-1216

BEACH COURT LLC 2828 XAVIER ST DENVER CO 80212-1525 BROWN,SHANNON L 5115 CLAY ST DENVER CO 80221-1223

BECAY PAUL AND BECAY BARBARA 10440 W 79TH WAY ARVADA CO 80005-3730 BRUNSON, JENNIFER L 5130 CLAY ST DENVER CO 80221-1224

BECKER,TRICIA 2835 W PARKSIDE PL 1 DENVER CO 80221 BUESCHNER,LINDSEY 5175 BEACH CT DENVER CO 80221-1274

BERKELEY MUTUAL DITCH CO 5000 DECATUR ST DENVER CO 80221-1230 BURCH,BARBARA P 2835 W PARKSIDE PL 105 DENVER CO 80221

BO,E BERNICE 5091 ZUNI ST DENVER CO 80221-1377 BURIANEK, DANIEL T 5101 ALCOTT ST DENVER CO 80221-1270

BOND, HAZEL I 2835 W PARKSIDE PL UNIT 207 DENVER CO 80221 BURKE,JUDITH 2835 W PARKSIDE PL 303 DENVER CO 80221

BOYS, JANET E 2835 W PARKSIDE PL UNIT 108 DENVER CO 80221 BURKS, JESSICA HOLLAND 5155 ZUNI ST DENVER CO 80221-1379

BRABSON,SCOTT 5180 ALCOTT ST DENVER CO 80221-1271 BURN,DIANA L 5164 ELM CT DENVER CO 80221-1248

BROWN,DAVID E & GRACE B TRUST 4280 KNOX CT DENVER CO 80211-1650 BURNLEY,ADAM 5135 BRYANT ST DENVER CO 80221-1215 CABRERA, ADOLPH C & MARISELA S 5112 DECATUR ST DENVER CO 80221-1232 CHAIREZ,RUBEN 5060 CLAY ST DENVER CO 80221-1222

CALABRESE, JAMES J 5101 DECATUR ST DENVER CO 80221-1231 CHAVEZ,RICK L 5110 ALCOTT ST DENVER CO 80221-1271

CAMPBELL, COLLEEN 5085 ALCOTT ST DENVER CO 80221-1268 CHAVEZ,STELLA 5155 BRYANT ST DENVER CO 80221-1215

CANDELARIO,EDWARD L & CELIA M 5188 ELM CT DENVER CO 80221-1248 CHUANG,ANGIE 2835 W PARKSIDE PL 209 DENVER CO 80221

CAPOZZELLA,MICHAEL R 5190 CLAY ST DENVER CO 80221-1224 CIRIAN,SANDRA A 2032 17TH ST APT 1 BOULDER CO 80302-5452

CARDON,MICHELLE R 5142 BRYANT ST DENVER CO 80221-1216

CITY & COUNTY OF DENVER 201 W COLFAX AVE DEPT 401 DENVER CO 80202-5330

CARRILLO,TONY 5135 ZUNI ST DENVER CO 80221-1379 CLENDENNING, DEBORAH J 2835 W PARKSIDE PL UNIT 208 DENVER CO 80221

CASSIDY,MAUREEN P 2401 S CONGRESS AVE AUSTIN TX 78704-5511 COKER, CHARLOTTE ERIN 5170 BEACH CT DENVER CO 80221-1275

CASTILLO,ROSA EMMA 5128 ALCOTT ST DENVER CO 80221-1271 COMMUNITY PATHWAYS LLC 7305 LOWELL BLVD UNIT 200 WESTMINSTER CO 80030-1709

CAUTHON,BRANDON J 5050 CLAY ST DENVER CO 80221-1222 CONCENTRIC LLC 3201 ROUTT ST WHEAT RIDGE CO 80033-5451 COTTON, SUSAN F PO BOX 11215 DENVER CO 80211-0215 DESALVO, VALARIE CORMANY LIVING TRUST 4517 OSCEOLA ST DENVER CO 80212-2543

COULTIER, VERONICA 5133 DECATUR ST DENVER CO 80221-1231 DIAZ ERASMO AND DIAZ ESTELA 1721 W 52ND AVE DENVER CO 80221

COUNTRY HOME BUILDERS INC C/O DAVID S SIEGAL 2601 W 54TH AVE DENVER CO 80221-1603 DILLON,MICHAEL C 5151 CLAY ST DENVER CO 80221-1223

CRUZ, JOSE LUIS HERNANDEZ 5140 BEACH CT DENVER CO 80221-1275 DISANTO, CAROLYN M 5061 BRYANT ST DENVER CO 80221-1213

CUMMINS,CHAD 8100 SUNSET DR LAKEWOOD CO 80214-4415 DUGGAN,THOMAS ARTHUR 5108 BEACH CT DENVER CO 80221-1275

CUTFORTH, WILLIAM ANDREW 5075 BRYANT ST DENVER CO 80221-1213 EBNER DAVID G 5420 ALCOTT ST DENVER CO 80221-1622

DEASON,KIRK M 5162 DECATUR ST DENVER CO 80221-1232 EDDINGS,BRUCE & MONA 5103 CLAY ST DENVER CO 80221-1223

DECO DENVER LLC 2571 S SHERMAN ST DENVER CO 80210-5725 EDWARDS ERNEST E 8244 WARD LN ARVADA CO 80005-5300

DEEB,ANTHONY E 5145 BRYANT ST DENVER CO 80221-1215 EMBER DEVELOPMENT LLC 3223 W 45TH AVE DENVER CO 80211-1337

DEMOS,CONSTANDINA G 5165 BRYANT ST DENVER CO 80221-1215 FAGAN, CYNTHIA G 5078 BEACH CT DENVER CO 80221-1273 FANNING INVESTMENTS LLC 14393 W 70TH PL ARVADA CO 80004-2919 GARCIA, KATHERINE R 5160 ALCOTT ST DENVER CO 80221-1271

FENICE PARTNERS LLC 3223 W 45TH AVE DENVER CO 80211-1337 GEPPELT, ANDREW & KRISTIN 5150 CLAY ST DENVER CO 80221-1224

FERNANDEZ,MIGUEL & CEFERINA 5080 DECATUR ST DENVER CO 80221-1230 GIBBS FAMILY TRUST 833 HARMON DR MAMARONECK NY 10543-2218

FISHER, FILBERT P & BERTHA A 5125 DECATUR ST DENVER CO 80221-1231 GIFFORD DAVID ET AL 3825 OSCEOLA ST DENVER CO 80212-2140

FUENTES, RAUDEL 5130 DECATUR ST DENVER CO 80221-1232 GLAESER, JESSICA 5080 BEACH CT DENVER CO 80221-1273

FULTON, DESMOND G 9670 E 151ST PL BRIGHTON CO 80602-5666 GLOUDEMANS,LIZA KATHERINE 5179 CLAY ST DENVER CO 80221-1223

GALLARDO,ROSE MARY 5090 ALCOTT ST DENVER CO 80221-1269 GODOY ISIDRO 2346 W 53RD PL DENVER CO 80221

GAONA,MANUEL & OFELIA 5090 BEACH CT DENVER CO 80221-1273 GONZALES KENNETH J AND ORTIZ CYNTHIA M 2652 W ROSEMARY LN DENVER CO 80221-1657

GARCIA PAMELA JEANNE PO BOX 11982 DENVER CO 80211-0982 GONZALES TRUST 5176 BEACH CT DENVER CO 80221-1275

GARCIA,EFRAIN & BRENDA 4876 HOOKER ST DENVER CO 80221-1115 GONZALEZ, SANTOS 5075 BEACH CT DENVER CO 80221-1272 GRABER, SONIA M 5056 ALCOTT ST DENVER CO 80221-1269 HERRERA, DARLEEN 5146 BEACH CT DENVER CO 80221-1275

GRANDARA, MARCO A 5080 CLAY ST DENVER CO 80221-1222 HERRERA,ELOY 5172 ALCOTT ST DENVER CO 80221-1271

GREEN,SUSAN 2835 W PARKSIDE PL UNIT 103 DENVER CO 80221 HERRERA,MARIA EVA 5120 ALCOTT ST DENVER CO 80221-1271

GREENWOOD,BRAD E 5130 BRYANT ST DENVER CO 80221-1216 HISTORIC EQUITY FIVE LLC 730 17TH ST STE 200 DENVER CO 80202-3506

GRUNDY,BRANDY L 2845 W 52ND AVE DENVER CO 80221-1259 HOLLIGAN HOLDINGS LLC 2595 S WOLFF ST DENVER CO 80219-5613

GUERECA, JOSE LUIS & ROSA MARIA 5055 ALCOTT ST DENVER CO 80221-1268 HOPE,ALEXANDRA REVOCABLE TRUST 2835 W PARKSIDE PL 308 DENVER CO 80221

GUZMAN,ROSA 5096 CLAY ST DENVER CO 80221-1222 HOWES,KATHERINE 5075 ZUNI ST DENVER CO 80221-1377

HABITAT FOR HUMANITY OF METRO DENVER INC 3245 ELIOT ST DENVER CO 80211-3243

HRVATIN TROY MORGAN 1131 SPRUCE ST LOUISVILLE CO 80027-1433

HACKER,CHAD M 1553 ALICE ST PH B OAKLAND CA 94612-4129

HURLEY,MATTHEW 5176 CLAY ST DENVER CO 80221-1224

HEALY, JACOB 5136 CLAY ST DENVER CO 80221-1224 HYLAND HILLS PARK AND RECREATION DISTRICT 8801 N PECOS ST FEDERAL HEIGHTS CO 80260 ILVONEN, CAROL 2835 W PARKSIDE PL UNIT 201 DENVER CO 80221 KRONENBERG,MELANIE K 5196 CLAY ST DENVER CO 80221-1224

JACKSON & WALLACE LLC 3521 OSAGE ST DENVER CO 80211-3061 KUSKIN,NATALYA 5157 DECATUR ST DENVER CO 80221-1231

JETT,COLEMAN 5055 BRYANT ST DENVER CO 80221-1213 LAMSON,BETHANY 4753 N CLAY ST DENVER CO 80211-1138

JOERSZ,TODD E 5150 ALCOTT ST DENVER CO 80221-1271 LANFORD, JOHN P 5080 ALCOTT ST DENVER CO 80221-1269

JUAREZ MACARIA 3891 W 52ND AVE UNIT C DENVER CO 80221-7302 LANGLO,ACASSIA R 5181 ZUNI ST DENVER CO 80221-1379

JUARTA, WILLIAM JOSEPH JR 5140 ELM CT DENVER CO 80221-1248 LARA,GLORIA 5158 CLAY ST DENVER CO 80221-1224

JUHL,GINGER 2835 W PARKSIDE PL 301 DENVER CO 80221 LARM,STEVEN EUGENE 5095 ALCOTT ST DENVER CO 80221-1268

KLAMM,ZIA 2835 W PARKSIDE PL 102 DENVER CO 80221 LAWVER,JORDAN 5110 BRYANT ST DENVER CO 80221-1216

KRAPPES,ANNA L 5109 DECATUR ST DENVER CO 80221-1231 LE ATHENA NGA AND TRAN SETH THANH 39 ROGERS CT GOLDEN CO 80401-6515

KREGG,PAMELA J 2835 W PARKSIDE PL UNIT 307 DENVER CO 80202 LECLAIR,MARIANNE 2835 W PARKSIDE PL UNIT 110 DENVER CO 80221 LEIJA,JOE J 5115 BEACH CT DENVER CO 80221-1274 LSS MARYCREST LLC 14416 SPRING LAKE RD MINNETONKA MN 55345-2344

LEMON, NICHOLAS J 1440 HARDING PL APT 556 CHARLOTTE NC 28204-0045 LUCERO, REYNA 5132 BRYANT ST DENVER CO 80221-1216

LEVY,ERIC 5071 BEACH CT DENVER CO 80221-1272 LUCERO,THERESA L 5147 ALCOTT ST DENVER CO 80221-1270

LEYVA JESUS AND CHAVEZ GUADALUPE 5553 LAREDO WAY DENVER CO 80239-7019 LUJAN,FRANCISCO 5165 ZUNI ST DENVER CO 80221-1379

LIENAU, MAUREEN K 5150 DECATUR ST DENVER CO 80221-1232 MABREY,ALEXANDRIA N 5156 ELM CT DENVER CO 80221-1248

LIPPA,JASON 5194 BEACH CT DENVER CO 80221-1275

MADONNA, JULIA D TRUST 5175 ALCOTT ST DENVER CO 80221-1270

LOMBARDI,EVAN CHARLES 6720 LUPINE CIR ARVADA CO 80007-7018

MAGELKY,RODNEY D 5148 ELM CT DENVER CO 80221-1248

LONG,ANN K 2835 W PARKSIDE PL UNIT 202 DENVER CO 80221 MAGOCSI,SUSAN 2835 W PARKSIDE PL UNIT 109 DENVER CO 80221

LOVE,ANDREW 5190 ALCOTT ST DENVER CO 80221-1271 MALDONADO JOSE 1715 W BEEKMAN PL DENVER CO 80221-1520

LOYA,ELIAS II 1045 W KENT AVE THORNTON CO 80260-4910 MANGIN JEFFRY AND MANGIN ELIZABETH ZENAIDA 4528 CLAY ST DENVER CO 80211-1435 MARQUEZ,MARY E & JOSE S.L. 5171 BEACH CT DENVER CO 80221-1274 MCDONALD, CARY D & AMBER R 10870 TENNYSON CT WESTMINSTER CO 80031-2034

MARSHALL, DONNA JEAN TR 3465 S POPLAR ST APT 503 DENVER CO 80224-2928 MCGEE,DORIS 2835 W PARKSIDE PL 203 DENVER CO 80221

MARTINEZ,ELEANOR 5135 CLAY ST DENVER CO 80221-1223 MEISTER, JOHN S 2800 W PARKSIDE PL DENVER CO 80221

MARYCREST APARTMENTS LLC 4500 W 38TH AVE 200 DENVER CO 80212 MEYER,RONALD P 5115 BRYANT ST DENVER CO 80221-1215

MARYCREST LAND LLC 1600 WYNKOOP ST STE 200 DENVER CO 80202-1157 MICHEL, ISABELLA 5160 BEACH CT DENVER CO 80221-1275

MASCARENAS, SHANNON N 1614 S CHASE CT LAKEWOOD CO 80232-7226

MICKAEL, CALVIN & WHITNEY 5168 DECATUR ST DENVER CO 80221-1232

MATTHEWS,EMMA F 5184 ALCOTT ST DENVER CO 80221-1271 MIGAKI,T S LIVING TRUST 5200 W PRINCETON DR DENVER CO 80235-3127

MAULIN,CANDLE PO BOX 653 WHEAT RIDGE CO 80034-0653

MILLER, JOSEPH 5161 ZUNI ST DENVER CO 80221-1379

MAUPIN,ROSS D 250 N 10TH ST APT 318 BROOKLYN NY 11211-2821 MILLER, SANDRA L 5149 DECATUR ST DENVER CO 80221-1231

MCCOLLOM,HALLIE D 5145 ZUNI ST DENVER CO 80221-1379 MITCHELL-BRIGGS, TANNEN 4210 W 53RD AVE DENVER CO 80212 MOLLOY, CYNTHIA M 2839 W 52ND AVE DENVER CO 80221-1259 NEW ARIA TOWNHOMES LLC 6279 W 38TH AVE STE 9 WHEAT RIDGE CO 80033-5068

MOUNTAIN STATES TELEPHONE AND TELEGRAPH CO PO BOX 182757 COLUMBUS OH 43218-2757 NEWMAN,LEAH MICHELLE 5041 ALCOTT ST DENVER CO 80221-1268

MUDJITABA, JOSEPHINE LILY 5185 BEACH CT DENVER CO 80221-1274 NICHOLS,TERRI F 6325 N VILLA AVE APT 119 OKLAHOMA CITY OK 73112-7172

MULCAHY,MEAGHAN YOSHIE 2801 W 52ND AVE DENVER CO 80221-1259 NICKONOV, DANIEL BORISOVICH 5101 ZUNI ST DENVER CO 80221-1379

MULHOLLEN,KAREN DIANE 8714 MARTIN LUTHER KING BLVD DENVER CO 80238-3416 NIEMELA RONIE R PO BOX 2683 LITTLETON CO 80161

MUNOZ,FILBERTO M & MARIA R 5078 ALCOTT ST DENVER CO 80221-1269 NIXON ARDENE R 6667 S LEE CT CENTENNIAL CO 80121-2323

MYERS, SARAH JANE 5080 BRYANT ST DENVER CO 80221-1214 NYLAAN,WHITNEY LEIGH 5175 BRYANT ST DENVER CO 80221-1215

NAGLE,SETH L 5055 BEACH CT DENVER CO 80221-1272 O'ROURKE,STEPHEN 5064 BEACH CT DENVER CO 80221-1273

NAJAR,XOCHILT 5120 BEACH CT DENVER CO 80221-1275 OGAZ,DARIO 725 W 7TH AVE DENVER CO 80204-4413

NEISWANDER, DAVID W SR 9317 NORLAKE CIR KNOXVILLE TN 37922-6375 OLGUIN,RICHARD ALLEN 5189 CLAY ST DENVER CO 80221-1223 OROZCO,OSCAR S & ROSABETH 5085 BEACH CT DENVER CO 80221-1272 PURKEY MYRA 29892 TROUTDALE PARK PL EVERGREEN CO 80439-7730

PACHECO, KATHLEEN 5198 DECATUR ST DENVER CO 80221-1232 QUINONES,STEVEN A 5068 ALCOTT ST DENVER CO 80221-1269

PARKER, ZACHARY AUSTIN 5135 BEACH CT DENVER CO 80221-1274 RAE,CAMERON O 5145 BEACH CT DENVER CO 80221-1274

PASEK, STEPHANIE 5070 BRYANT ST DENVER CO 80221-1214 RAMIREZ,JOSE 5172 BRYANT ST DENVER CO 80221-1216

PAWLOWSKI,ROBERTA A 5127 ALCOTT ST DENVER CO 80221-1270 RASEY,ANDREA A 3900 BRENTWOOD ST WHEAT RIDGE CO 80033-4405

PEABODY, TEGAN M 5167 CLAY ST DENVER CO 80221-1223 REALE,KRISTEN M 15879 W 83RD PL ARVADA CO 80007-6719

PETERSON,ELISE 2835 W PARKSIDE PL 107 DENVER CO 80221

ROBERTS, JAMES W 5119 ZUNI ST DENVER CO 80221-1379

PINON, JAIME 5071 BRYANT ST DENVER CO 80221-1213 ROHR,CELESTINE & DARLENE R 5120 BRYANT ST DENVER CO 80221-1216

PLEVAK,DAVID 2835 W PARKSIDE PL 305 DENVER CO 80221 ROI PROPORTUNITIES LLC 183 S COUNTY HIGHWAY 67 SEDALIA CO 80135-9443

PROKOS, DEAN CAMERON 5123 BRYANT ST DENVER CO 80221-1215 ROSE,PEGGY E 5095 BRYANT ST DENVER CO 80221-1213 ROSTRON, DAVID 5100 DECATUR ST DENVER CO 80221-1232 SHERRARD, FRANK COE 5075 CLAY ST DENVER CO 80221-1221

ROTTMAN, VICKI 2835 W PARKSIDE PL UNIT 205

DENVER CO 80221

SHERRICK,LEONA C 5123 CLAY ST DENVER CO 80221-1223

RUIZ,MARIA DEL REFUGIO 5062 BEACH CT DENVER CO 80221-1273 SIEBEN-SCHNEIDER,JILL 5095 CLAY ST DENVER CO 80221-1221

SACK, JULIANA M 5124 ELM CT DENVER CO 80221-1248 SILVA, JOSE P & VERONICA 5115 ALCOTT ST DENVER CO 80221-1270

SALAZAR, JUANITA M & TONY 5195 BEACH CT DENVER CO 80221-1274 SIMPKINS, JOHN 5063 BEACH CT DENVER CO 80221-1272

SANDOVAL,EDWARD E & NADINE L A 5090 DECATUR ST DENVER CO 80221-1230 SISTERS OF ST FRANCIS 5314 COLUMBINE RD DENVER CO 80221-1277

SCHAEFFER,MARY 2835 W PARKSIDE PL 2 DENVER CO 80221 SISTERS OF ST FRANCIS 2851 W 52ND AVE DENVER CO 80221-1259

SCHMIDT, ERIC JAMES 5130 BEACH CT DENVER CO 80221-1275 SMITH,HOKE BROOKS 5189 DECATUR ST DENVER CO 80221-1231

SCOTT,ERICA M & JOHN P 5070 CLAY ST DENVER CO 80221-1222 SMITH,STEPANIE ALLISON PO BOX 4167 BRECKENRIDGE CO 80424-4167

SEVEDGE, JOHN W 5162 BRYANT ST DENVER CO 80221-1216 SMOCK,REBECCA L 5155 ALCOTT ST DENVER CO 80221-1270 SONTHEIMER, HENRY 2835 W PARKSIDE PL UNIT 101 DENVER CO 80221 VOLSTAD, CHERYL A 5129 ZUNI ST DENVER CO 80221-1379

STAMM ROBERTA L C/O GREGG STAMM 5300 COLUMBINE LN DENVER CO 80221-1284 WATSON,ZACHARY 5100 CLAY ST DENVER CO 80221-1224

STYRON,GERALD 5100 BEACH CT DENVER CO 80221-1275 WESTBROOKS, DENNIS 2835 W PARKSIDE PL 5 DENVER CO 80221

SULASKI,MALLORIE 2835 W PARKSIDE PL 7 DENVER CO 80221 WHITE FENCE PROPERTIES LLC PO BOX 12157 DENVER CO 80212-0157

TRAN,THINH NGOC 5085 ZUNI ST DENVER CO 80221-1377 WILLIAMS JERIAH DAVID AND WILLIAMS LAUREN CHRISTINE

4570 ZUNI ST

DENVER CO 80211-1567

TRUJILLO,PRISCILLA 5182 BRYANT ST DENVER CO 80221-1216

WILLIAMS, DAVID J 5195 ALCOTT ST DENVER CO 80221-1270

TRUJILLO,RAMON DONALD 5147 BEACH CT DENVER CO 80221-1274 WILLIAMS, EVAN 11955 PINON RD CONIFER CO 80433-7213

UNDERHILL, CLARENCE R & RUBY E 5165 DECATUR ST DENVER CO 80221-1231

WILLIAMS, JAMES R 5120 DECATUR ST DENVER CO 80221-1232

VALENZUELA,MARITZA 2835 W PARKSIDE PL 3 DENVER CO 80221 WINTERS CATLIN JEANNIE 6 AVOCET CIR THORNTON CO 80241-4106

VINING,MELVIN B 5176 DECATUR ST DENVER CO 80221-1232 WOOTEN,ALYSSA 2835 W PARKSIDE PL 8 DENVER CO 80221 WYANDOT 5251 LLC 5251 WYANDOT ST APT 4 DENVER CO 80221-1478

BILLS KEVIN B AND BILLS KAREN M OR CURRENT RESIDENT 5309 COLUMBINE RD DENVER CO 80221-1279

YAGER,NANCY THOMPSON 1710 FENTON ST LAKEWOOD CO 80214-1617 CAMPBELL,MICHAEL SCOTT OR CURRENT RESIDENT 2834 W PARKSIDE PL DENVER CO 80221

YAP,LUCYANN 4348 HILTON HEAL DR DENVER CO 80221 CASTILLO VICENTE LUIS AND CASTILLO DOLORES OR CURRENT RESIDENT 2421 W 54TH AVE DENVER CO 80221-1606

Z53 LP 600 S CHERRY ST STE 220 GLENDALE CO 80246-1704 CLEPPE JAMES OR CURRENT RESIDENT 5300 ZUNI ST DENVER CO 80221-1455

ZIMBELMAN MARY SUE AND ZIMBELMAN DANIEL E 2601 W 52ND AVE DENVER CO 80221-1255 CONIGLIARO, MICHAEL OR CURRENT RESIDENT 2843 W 52ND AVE DENVER CO 80221-1259

ZUNDEL,PAMELA 9125 W 10TH AVE LAKEWOOD CO 80215-4852 CORTEZ JAMES HERNANDEZ AND CORTEZ MAIRA MIRANDA OR CURRENT RESIDENT 2285 W 52ND AVE DENVER CO 80221-1404

ALCARO FAMILY TRUST THE OR CURRENT RESIDENT 5353 COLUMBINE LN DENVER CO 80221-1285

COVILLO LOUIS OR CURRENT RESIDENT 5330 ZUNI ST DENVER CO 80221-1455

ALU,T BRYAN OR CURRENT RESIDENT 2840 W PARKSIDE PL DENVER CO 80221 DEHERRERA JOELLA AND DEHERRERA RUTH D AND DEHERRERA JOSEPH W OR CURRENT RESIDENT 5407 ALCOTT STREET DENVER CO 80221

BECKER WILLIAM ANTHONY AND BECKER LAURA M OR CURRENT RESIDENT 5336 COLUMBINE LN DENVER CO 80221-1284 DEHERRERA JOLEEN OR CURRENT RESIDENT 5401 ALCOTT STREET DENVER CO 80221

BENAVIDEZ ADRIENNE H OR CURRENT RESIDENT 5303 COLUMBINE LN DENVER CO 80221-1285 DIONISIO KAREN S OR CURRENT RESIDENT 5211 LILAC LANE DENVER CO 80221 DYSON DONNALEE OR CURRENT RESIDENT 5272 LILAC LANE DENVER CO 80221

EBNER DAVID G OR CURRENT RESIDENT 5420 ALCOTT ST DENVER CO 80221-1622

ESCOBEDO JESUS AND ESCOBEDO EVANGELINA AND VERA URBANO AND VERA SUSAN OR CURRENT RESIDENT 5271 WYANDOT ST DENVER CO 80221-1449

FITZPATRICK DINA OR CURRENT RESIDENT 2305 W 52ND AVE DENVER CO 80221-1402

FRAZZINI KAREN M AND FRAZZINI JOSHUA A OR CURRENT RESIDENT 5241 WYANDOT ST DENVER CO 80221-1477

FRESQUEZ THERESA A AND FRESQUEZ ALICIA OR CURRENT RESIDENT 5423 COLUMBINE LN DENVER CO 80221-1200

GARCIA,DAVID OR CURRENT RESIDENT 2580 W 52ND AVE DENVER CO 80221-1254

GOEBEL DARRIN J AND GOEBEL KELLY C OR CURRENT RESIDENT 2551 W 52ND AVE DENVER CO 80221-1645

GOEBEL KELLY C OR CURRENT RESIDENT 2551 W 52ND AVE DENVER CO 80221-1645

GOLDSBERRY KARAN L AND TIERNEY CRAIG C OR CURRENT RESIDENT 5312 ROSEMARY LN DENVER CO 80221 GONZALES LAWRENCE J AND GONZALES VIRGINIA E OR CURRENT RESIDENT 5341 COLUMBINE LN DENVER CO 80221

GONZALEZ LUIS LEONARDO ACUNA AND STORMONT SARAH ANNE OR CURRENT RESIDENT 2295 W 52ND AVE DENVER CO 80221-1404

GRAU THOMAS J OR CURRENT RESIDENT 5340 COLUMBINE LN DENVER CO 80221

GRAVES TODD JASON OR CURRENT RESIDENT 5441 BEACH COURT DENVER CO 80221

GRIMM ELIZABETH MARIE AND DEEGAN LUKE JOSEPH OR CURRENT RESIDENT 5365 COLUMBINE LN DENVER CO 80221-1285

GRUNDY,BRANDY L OR CURRENT RESIDENT 2845 W 52ND AVE DENVER CO 80221-1259

HACK DIXIE LEE OR CURRENT RESIDENT 2691 W 52ND AVE DENVER CO 80221-1257

HANZ, JEFFREY JOHN II OR CURRENT RESIDENT 2821 W 52ND AVE DENVER CO 80221-1259

HAUER DANIE AND CHAU CHRISTINA OR CURRENT RESIDENT 5396 COLUMBINE RD DENVER CO 80221-1277

HENNIGAN TIMOTHY J OR CURRENT RESIDENT 5301 WYANDOT ST DENVER CO 80221-1462 HERNANDEZ KARLA OR CURRENT RESIDENT 5260 ZUNI ST DENVER CO 80221-1453 LUCERO SAMUEL D OR CURRENT RESIDENT 5321 COLUMBINE LN DENVER CO 80221-1285

HIEMANN MATTHEW OR CURRENT RESIDENT 5291 WYANDOT ST DENVER CO 80221-1449 LUCERO SONRISA OR CURRENT RESIDENT 5225 LILAC LN DENVER CO 80221-1283

JACKSON, STACEY MICHELLE OR CURRENT RESIDENT 2818 W PARKSIDE PL DENVER CO 80221 LUERSSEN M MARIE AND LUERSSEN BRAD A AND LUERSSEN KAREN R OR CURRENT RESIDENT 5400 BEACH CT DENVER CO 80221-1626

JOHNSON JOSEPH EDWARD/ DARLENE MARIE JOINT L IVING TRUST DARLENE MARIE JOHNSON TRUSTEE OR CURRENT RESIDENT 5206 LILAC LN DENVER CO 80221-1282 LUONG NGUYET ANH AND VU HUNG QUOC OR CURRENT RESIDENT 5236 LILAC LN WESTMINSTER CO 80221-1282

JONES KEITH CONNER AND JONES SYLVIA MICHELLE OR CURRENT RESIDENT 2315 W 52ND AVE DENVER CO 80221-1402 MACVITTIE,NICHOLE OR CURRENT RESIDENT 2814 W PARKSIDE PL DENVER CO 80221

KELLEY BETTY OR CURRENT RESIDENT 5380 ROSEMARY LN DENVER CO 80221-1661 MACWILLIAMS,MARY OR CURRENT RESIDENT 2600 W 52ND AVE DENVER CO 80221-1256

KILE TOM M OR CURRENT RESIDENT 5220 LILAC LANE DENVER CO 80221 MARTINEZ DANIEL OR CURRENT RESIDENT 5351 WYANDOT STREET DENVER CO 80221

KOCHENBERGER,NICK D OR CURRENT RESIDENT 2804 W PARKSIDE PL DENVER CO 80221 MARTINEZ RAYMOND AND MARTINEZ FRANCES V OR CURRENT RESIDENT 5321 WYANDOT ST DENVER CO 80221-1462

KRENKE CALVIN LEE OR CURRENT RESIDENT 5225 COLUMBINE LN DENVER CO 80221-1276 MARWAHA,AMIT OR CURRENT RESIDENT 2820 W PARKSIDE PL DENVER CO 80221

LAFRAMBOISE FAMILY TRUST OR CURRENT RESIDENT 5262 ZUNI ST DENVER CO 80221-1453 MCMILLAN,KELSEY L TRUST OR CURRENT RESIDENT 2815 W 52ND AVE DENVER CO 80221-1259 MEDINA ROBIN A LIVING TRUST THE OR CURRENT RESIDENT 5375 COLUMBINE LN DENVER CO 80221-1285 REVELES JENIFER ROBIN OR CURRENT RESIDENT 5410 ALCOTT STREET DENVER CO 80221

MEISTER, JOHN S OR CURRENT RESIDENT 2800 W PARKSIDE PL DENVER CO 80221 RIZO RAQUEL A OR CURRENT RESIDENT 5405 ALCOTT STREET DENVER CO 80221

MOLLOY, CYNTHIA M OR CURRENT RESIDENT 2839 W 52ND AVE DENVER CO 80221-1259 ROMERO MARLENE E AND ROMERO DENNIS A OR CURRENT RESIDENT 5308 COLUMBINE LN DENVER CO 80221

MULCAHY, MEAGHAN YOSHIE OR CURRENT RESIDENT 2801 W 52ND AVE DENVER CO 80221-1259 ROYBAL JOSEPH J SR AND ROYBAL DEBRA OR CURRENT RESIDENT 5254 ZUNI ST DENVER CO 80221-1453

NGEIGER,ZACHARY J OR CURRENT RESIDENT 2808 W PARKSIDE PL DENVER CO 80221 RUBIO ISAAC OR CURRENT RESIDENT 5210 LILAC LN DENVER CO 80221-1282

OCHOA JOSE LUIS OR CURRENT RESIDENT 5351 COLUMBINE LANE DENVER CO 80221 SANTOS JOSE L OR CURRENT RESIDENT 5425 COLUMBINE LN DENVER CO 80221-1287

PARKIN, JAMIE OR CURRENT RESIDENT 2831 W 52ND AVE DENVER CO 80221-1259 SCHMITZ DALE J OR CURRENT RESIDENT 5230 LILAC LN DENVER CO 80221-1282

PEREZ ABRAHAM AND PEREZ IRMA OR CURRENT RESIDENT 5355 COLUMBINE LN DENVER CO 80221 SCHMITZ ERNEST FREDERICK III AND ARCHULETA ALLISON OR CURRENT RESIDENT 5410 BRYANT ST DENVER CO 80221-1628

RAINES MARY LOU AND SCHAFER CHADLEY W OR CURRENT RESIDENT 5221 LILAC LN DENVER CO 80221-1283 SHELL SYDNEY LEE OR CURRENT RESIDENT 5421 BRYANT ST DENVER CO 80221-1627

RAMIREZ MARIA DELOSANGELES OR CURRENT RESIDENT 5328 COLUMBINE LN DENVER CO 80221-1284 SHOEMAKER,APRIL OR CURRENT RESIDENT 2620 W 52ND AVE DENVER CO 80221-1256 SMITH,STACY M OR CURRENT RESIDENT 2809 W 52ND AVE DENVER CO 80221-1259 VALLADARES,RHONDA OR CURRENT RESIDENT 2811 W 52ND AVE DENVER CO 80221-1259

SOK RATHA AND CHEA SOTHARY OR CURRENT RESIDENT 5350 ZUNI ST DENVER CO 80221-1461 VILLALVA DAVID AND VILLALVA LORRAINE B OR CURRENT RESIDENT 5350 ROSEMARY LN DENVER CO 80221-1661

SOLANO MOSES A OR CURRENT RESIDENT 2650 ROSEMARY LN DENVER CO 80221-1657 VROOMAN CHRISTINA E OR CURRENT RESIDENT 5340 ROSEMARY LN DENVER CO 80221-1661

SOLANO ROBERT D OR CURRENT RESIDENT 5312 COLUMBINE LN DENVER CO 80221 WELLER, JEFFREY FITZPATRICK OR CURRENT RESIDENT 2841 W 52ND AVE DENVER CO 80221-1259

STAMM ELIZABETH R REVOCABLE TRUST C/O GREG L STAMM OR CURRENT RESIDENT 5300 COLUMBINE LANE DENVER CO 80221 WINKLER PATRICK J AND BRIGGS TESSA R OR CURRENT RESIDENT 2275 W 52ND AVE DENVER CO 80221-1404

SWALLEN, SCOTT JACOB OR CURRENT RESIDENT 2838 W PARKSIDE PL DENVER CO 80221 WONG, JESSICA C OR CURRENT RESIDENT 2807 W 52ND AVE DENVER CO 80221-1259

TALAVERA, MARIA L OR CURRENT RESIDENT 2559 W 51ST AVE DENVER CO 80221-1263 WUEST MARY AGNES OR CURRENT RESIDENT 5240 LILAC LN DENVER CO 80221-1282

THOMAS,BENJAMIN OR CURRENT RESIDENT 2805 W 52ND AVE DENVER CO 80221-1259 WYANDOT 5251 LLC OR CURRENT RESIDENT 5251 WYANDOT ST APT 4 DENVER CO 80221-1478

TRIPP, JASON J OR CURRENT RESIDENT 2828 W PARKSIDE PL DENVER CO 80221 ZAMORA DOMINGA AND MENDOZA ARTHUR OR CURRENT RESIDENT 5240 ZUNI ST DENVER CO 80221-1453

TRUJILLO JOSEPH L SR OR CURRENT RESIDENT 5217 LILAC LN DENVER CO 80221-1283 ZIMBELMAN MARY SUE AND ZIMBELMAN DANIEL E OR CURRENT RESIDENT 2601 W 52ND AVE DENVER CO 80221-1255 ZOELLNER, ANDREW OR CURRENT RESIDENT 2824 W PARKSIDE PL DENVER CO 80221

CURRENT RESIDENT 2791 W 52ND AVE BLDG 1 UNIT 202 DENVER CO 80221

ZORRERO HERNANDEZ JOSE H OR CURRENT RESIDENT 5290 ZUNI ST DENVER CO 80221-1453 CURRENT RESIDENT 2791 W 52ND AVE BLDG 1 UNIT 203 DENVER CO 80221

CURRENT RESIDENT 2750 W 51ST AVE DENVER CO 80221 CURRENT RESIDENT 2791 W 52ND AVE BLDG 1 UNIT 204 DENVER CO 80221

CURRENT RESIDENT 2777 W PARKSIDE PL DENVER CO 80221 CURRENT RESIDENT 2791 W 52ND AVE BLDG 1 UNIT 205 DENVER CO 80221

CURRENT RESIDENT 2791 W 52ND AVE DENVER CO 80221 CURRENT RESIDENT 2791 W 52ND AVE BLDG 10 DENVER CO 80221

CURRENT RESIDENT 2791 W 52ND AVE BLDG 1 DENVER CO 80221 CURRENT RESIDENT 2791 W 52ND AVE BLDG 10 UNIT 101 DENVER CO 80221

CURRENT RESIDENT 2791 W 52ND AVE BLDG 1 UNIT 101 DENVER CO 80221 CURRENT RESIDENT 2791 W 52ND AVE BLDG 10 UNIT 102 DENVER CO 80221

CURRENT RESIDENT 2791 W 52ND AVE BLDG 1 UNIT 102 DENVER CO 80221 CURRENT RESIDENT
2791 W 52ND AVE BLDG 10 UNIT 103
DENVER CO 80221

CURRENT RESIDENT 2791 W 52ND AVE BLDG 1 UNIT 103 DENVER CO 80221 CURRENT RESIDENT 2791 W 52ND AVE BLDG 10 UNIT 201 DENVER CO 80221

CURRENT RESIDENT 2791 W 52ND AVE BLDG 1 UNIT 201 DENVER CO 80221 CURRENT RESIDENT 2791 W 52ND AVE BLDG 10 UNIT 202 DENVER CO 80221 CURRENT RESIDENT 2791 W 52ND AVE BLDG 10 UNIT 203 DENVER CO 80221 CURRENT RESIDENT 2791 W 52ND AVE BLDG 2 UNIT 204 DENVER CO 80221

CURRENT RESIDENT 2791 W 52ND AVE BLDG 10 UNIT 204 DENVER CO 80221 CURRENT RESIDENT 2791 W 52ND AVE BLDG 2 UNIT 205 DENVER CO 80221

CURRENT RESIDENT 2791 W 52ND AVE BLDG 10 UNIT 205 DENVER CO 80221 CURRENT RESIDENT 2791 W 52ND AVE BLDG 2 UNIT 206 DENVER CO 80221

CURRENT RESIDENT 2791 W 52ND AVE BLDG 2 DENVER CO 80221 CURRENT RESIDENT 2791 W 52ND AVE BLDG 3 DENVER CO 80221

CURRENT RESIDENT 2791 W 52ND AVE BLDG 2 UNIT 101 DENVER CO 80221 CURRENT RESIDENT 2791 W 52ND AVE BLDG 3 UNIT 101 DENVER CO 80221

CURRENT RESIDENT 2791 W 52ND AVE BLDG 2 UNIT 102 DENVER CO 80221

CURRENT RESIDENT 2791 W 52ND AVE BLDG 3 UNIT 102 DENVER CO 80221

CURRENT RESIDENT 2791 W 52ND AVE BLDG 2 UNIT 103 DENVER CO 80221 CURRENT RESIDENT 2791 W 52ND AVE BLDG 3 UNIT 103 DENVER CO 80221

CURRENT RESIDENT 2791 W 52ND AVE BLDG 2 UNIT 201 DENVER CO 80221 CURRENT RESIDENT 2791 W 52ND AVE BLDG 3 UNIT 201 DENVER CO 80221

CURRENT RESIDENT 2791 W 52ND AVE BLDG 2 UNIT 202 DENVER CO 80221 CURRENT RESIDENT 2791 W 52ND AVE BLDG 3 UNIT 202 DENVER CO 80221

CURRENT RESIDENT 2791 W 52ND AVE BLDG 2 UNIT 203 DENVER CO 80221 CURRENT RESIDENT 2791 W 52ND AVE BLDG 3 UNIT 203 DENVER CO 80221 CURRENT RESIDENT 2791 W 52ND AVE BLDG 3 UNIT 204 DENVER CO 80221 CURRENT RESIDENT 2791 W 52ND AVE BLDG 4 UNIT 205 DENVER CO 80221

CURRENT RESIDENT 2791 W 52ND AVE BLDG 3 UNIT 205 DENVER CO 80221 CURRENT RESIDENT 2791 W 52ND AVE BLDG 5 DENVER CO 80221

CURRENT RESIDENT 2791 W 52ND AVE BLDG 4 DENVER CO 80221 CURRENT RESIDENT 2791 W 52ND AVE BLDG 5 UNIT 101 DENVER CO 80221

CURRENT RESIDENT 2791 W 52ND AVE BLDG 4 UNIT 101 DENVER CO 80221 CURRENT RESIDENT 2791 W 52ND AVE BLDG 5 UNIT 102 DENVER CO 80221

CURRENT RESIDENT 2791 W 52ND AVE BLDG 4 UNIT 102 DENVER CO 80221 CURRENT RESIDENT 2791 W 52ND AVE BLDG 5 UNIT 103 DENVER CO 80221

CURRENT RESIDENT 2791 W 52ND AVE BLDG 4 UNIT 103 DENVER CO 80221

CURRENT RESIDENT 2791 W 52ND AVE BLDG 5 UNIT 201 DENVER CO 80221

CURRENT RESIDENT 2791 W 52ND AVE BLDG 4 UNIT 201 DENVER CO 80221 CURRENT RESIDENT 2791 W 52ND AVE BLDG 5 UNIT 202 DENVER CO 80221

CURRENT RESIDENT 2791 W 52ND AVE BLDG 4 UNIT 202 DENVER CO 80221 CURRENT RESIDENT 2791 W 52ND AVE BLDG 5 UNIT 203 DENVER CO 80221

CURRENT RESIDENT 2791 W 52ND AVE BLDG 4 UNIT 203 DENVER CO 80221 CURRENT RESIDENT 2791 W 52ND AVE BLDG 5 UNIT 204 DENVER CO 80221

CURRENT RESIDENT 2791 W 52ND AVE BLDG 4 UNIT 204 DENVER CO 80221 CURRENT RESIDENT 2791 W 52ND AVE BLDG 5 UNIT 205 DENVER CO 80221 CURRENT RESIDENT 2791 W 52ND AVE BLDG 5 UNIT 206 DENVER CO 80221 CURRENT RESIDENT 2791 W 52ND AVE BLDG 7 DENVER CO 80221

CURRENT RESIDENT 2791 W 52ND AVE BLDG 6 DENVER CO 80221 CURRENT RESIDENT 2791 W 52ND AVE BLDG 8 DENVER CO 80221

CURRENT RESIDENT 2791 W 52ND AVE BLDG 6 UNIT 101 DENVER CO 80221 CURRENT RESIDENT 2791 W 52ND AVE BLDG 8 UNIT 101 DENVER CO 80221

CURRENT RESIDENT 2791 W 52ND AVE BLDG 6 UNIT 102 DENVER CO 80221 CURRENT RESIDENT
2791 W 52ND AVE BLDG 8 UNIT 102
DENVER CO 80221

CURRENT RESIDENT 2791 W 52ND AVE BLDG 6 UNIT 103 DENVER CO 80221 CURRENT RESIDENT 2791 W 52ND AVE BLDG 8 UNIT 103 DENVER CO 80221

CURRENT RESIDENT 2791 W 52ND AVE BLDG 6 UNIT 201 DENVER CO 80221 CURRENT RESIDENT 2791 W 52ND AVE BLDG 8 UNIT 201 DENVER CO 80221

CURRENT RESIDENT 2791 W 52ND AVE BLDG 6 UNIT 202 DENVER CO 80221 CURRENT RESIDENT 2791 W 52ND AVE BLDG 8 UNIT 202 DENVER CO 80221

CURRENT RESIDENT 2791 W 52ND AVE BLDG 6 UNIT 203 DENVER CO 80221 CURRENT RESIDENT 2791 W 52ND AVE BLDG 8 UNIT 203 DENVER CO 80221

CURRENT RESIDENT 2791 W 52ND AVE BLDG 6 UNIT 204 DENVER CO 80221 CURRENT RESIDENT 2791 W 52ND AVE BLDG 8 UNIT 204 DENVER CO 80221

CURRENT RESIDENT 2791 W 52ND AVE BLDG 6 UNIT 205 DENVER CO 80221 CURRENT RESIDENT 2791 W 52ND AVE BLDG 8 UNIT 205 DENVER CO 80221 CURRENT RESIDENT 2791 W 52ND AVE BLDG 9 DENVER CO 80221 CURRENT RESIDENT 2801 W 53RD AVE UNIT 101 DENVER CO 80221

CURRENT RESIDENT 2791 W 52ND AVE BLDG 9 UNIT 101 DENVER CO 80221 CURRENT RESIDENT 2801 W 53RD AVE UNIT 102 DENVER CO 80221

CURRENT RESIDENT 2791 W 52ND AVE BLDG 9 UNIT 102 DENVER CO 80221 CURRENT RESIDENT 2802 W 53RD AVE DENVER CO 80221

CURRENT RESIDENT 2791 W 52ND AVE BLDG 9 UNIT 103 DENVER CO 80221 CURRENT RESIDENT 2803 W 52ND AVE DENVER CO 80221

CURRENT RESIDENT 2791 W 52ND AVE BLDG 9 UNIT 201 DENVER CO 80221 CURRENT RESIDENT 2804 W 53RD AVE DENVER CO 80221

CURRENT RESIDENT 2791 W 52ND AVE BLDG 9 UNIT 202 DENVER CO 80221 CURRENT RESIDENT 2805 W 53RD AVE DENVER CO 80221

CURRENT RESIDENT 2791 W 52ND AVE BLDG 9 UNIT 203 DENVER CO 80221 CURRENT RESIDENT 2805 W 53RD AVE UNIT 101 DENVER CO 80221

CURRENT RESIDENT 2791 W 52ND AVE BLDG 9 UNIT 204 DENVER CO 80221 CURRENT RESIDENT 2805 W 53RD AVE UNIT 102 DENVER CO 80221

CURRENT RESIDENT 2800 COLUMBINE RD DENVER CO 80221 CURRENT RESIDENT 2805 W PARKSIDE PL DENVER CO 80221

CURRENT RESIDENT 2801 W 53RD AVE DENVER CO 80221 CURRENT RESIDENT 2806 W 53RD AVE DENVER CO 80221 CURRENT RESIDENT 2807 W 53RD AVE DENVER CO 80221 CURRENT RESIDENT 2810 W PARKSIDE PL DENVER CO 80221

CURRENT RESIDENT 2807 W 53RD AVE UNIT 101 DENVER CO 80221

CURRENT RESIDENT 2811 W 53RD AVE DENVER CO 80221

CURRENT RESIDENT 2807 W 53RD AVE UNIT 102 DENVER CO 80221

CURRENT RESIDENT 2811 W 53RD AVE UNIT 101 DENVER CO 80221

CURRENT RESIDENT 2807 W PARKSIDE PL DENVER CO 80221 CURRENT RESIDENT 2811 W 53RD AVE UNIT 102 DENVER CO 80221

CURRENT RESIDENT 2808 W 53RD AVE DENVER CO 80221 CURRENT RESIDENT 2811 W PARKSIDE PL DENVER CO 80221

CURRENT RESIDENT 2809 W 53RD AVE DENVER CO 80221

CURRENT RESIDENT 2812 W 53RD AVE DENVER CO 80221

CURRENT RESIDENT 2809 W 53RD AVE UNIT 101 DENVER CO 80221

CURRENT RESIDENT 2813 W 53RD AVE DENVER CO 80221

CURRENT RESIDENT 2809 W 53RD AVE UNIT 102 DENVER CO 80221

CURRENT RESIDENT 2813 W 53RD AVE UNIT 101 DENVER CO 80221

CURRENT RESIDENT 2809 W PARKSIDE PL DENVER CO 80221 CURRENT RESIDENT 2813 W 53RD AVE UNIT 102 DENVER CO 80221

CURRENT RESIDENT 2810 W 53RD AVE DENVER CO 80221 CURRENT RESIDENT 2813 W PARKSIDE PL DENVER CO 80221 CURRENT RESIDENT 2815 W PARKSIDE PL DENVER CO 80221 CURRENT RESIDENT 2825 W 53RD AVE UNIT 102 DENVER CO 80221

CURRENT RESIDENT 2816 W 53RD AVE DENVER CO 80221 CURRENT RESIDENT 2825 W 53RD AVE UNIT 103 DENVER CO 80221

CURRENT RESIDENT 2819 W 53RD AVE DENVER CO 80221 CURRENT RESIDENT 2827 W 53RD AVE DENVER CO 80221

CURRENT RESIDENT 2819 W 53RD AVE UNIT 101 DENVER CO 80221 CURRENT RESIDENT 2827 W 53RD AVE UNIT 101 DENVER CO 80221

CURRENT RESIDENT 2819 W 53RD AVE UNIT 102 DENVER CO 80221 CURRENT RESIDENT 2827 W 53RD AVE UNIT 102 DENVER CO 80221

CURRENT RESIDENT 2820 W 53RD AVE DENVER CO 80221 CURRENT RESIDENT 2827 W 53RD AVE UNIT 103 DENVER CO 80221

CURRENT RESIDENT 2824 W 53RD AVE DENVER CO 80221 CURRENT RESIDENT 2827 W 53RD AVE UNIT 104 DENVER CO 80221

CURRENT RESIDENT 2825 W 52ND AVE DENVER CO 80221 CURRENT RESIDENT 2828 W 53RD AVE DENVER CO 80221

CURRENT RESIDENT 2825 W 53RD AVE DENVER CO 80221 CURRENT RESIDENT 2829 W 53RD AVE DENVER CO 80221

CURRENT RESIDENT 2825 W 53RD AVE UNIT 101 DENVER CO 80221 CURRENT RESIDENT 2829 W 53RD AVE UNIT 101 DENVER CO 80221 CURRENT RESIDENT 2829 W 53RD AVE UNIT 102 DENVER CO 80221 CURRENT RESIDENT 2835 W PARKSIDE PL DENVER CO 80221

CURRENT RESIDENT 2829 W 53RD AVE UNIT 103 DENVER CO 80221

CURRENT RESIDENT 2835 W PARKSIDE PL UNIT 01 DENVER CO 80221

CURRENT RESIDENT 2829 W 53RD AVE UNIT 104 DENVER CO 80221

CURRENT RESIDENT 2835 W PARKSIDE PL UNIT 02 DENVER CO 80221

CURRENT RESIDENT 2830 W PARKSIDE PL DENVER CO 80221 CURRENT RESIDENT 2835 W PARKSIDE PL UNIT 03 DENVER CO 80221

CURRENT RESIDENT 2831 W 53RD AVE DENVER CO 80221 CURRENT RESIDENT 2835 W PARKSIDE PL UNIT 05 DENVER CO 80221

CURRENT RESIDENT 2831 W 53RD AVE UNIT 101 DENVER CO 80221 CURRENT RESIDENT 2835 W PARKSIDE PL UNIT 07 DENVER CO 80221

CURRENT RESIDENT 2831 W 53RD AVE UNIT 102 DENVER CO 80221 CURRENT RESIDENT 2835 W PARKSIDE PL UNIT 08 DENVER CO 80221

CURRENT RESIDENT 2831 W 53RD AVE UNIT 103 DENVER CO 80221 CURRENT RESIDENT 2835 W PARKSIDE PL UNIT 101 DENVER CO 80221

CURRENT RESIDENT 2832 W 53RD AVE DENVER CO 80221 CURRENT RESIDENT 2835 W PARKSIDE PL UNIT 102 DENVER CO 80221

CURRENT RESIDENT 2835 W 52ND AVE DENVER CO 80221 CURRENT RESIDENT 2835 W PARKSIDE PL UNIT 103 DENVER CO 80221 CURRENT RESIDENT 2835 W PARKSIDE PL UNIT 105 DENVER CO 80221 CURRENT RESIDENT 2835 W PARKSIDE PL UNIT 208 DENVER CO 80221

CURRENT RESIDENT 2835 W PARKSIDE PL UNIT 107 DENVER CO 80221 CURRENT RESIDENT 2835 W PARKSIDE PL UNIT 209 DENVER CO 80221

CURRENT RESIDENT 2835 W PARKSIDE PL UNIT 108 DENVER CO 80221

CURRENT RESIDENT 2835 W PARKSIDE PL UNIT 301 DENVER CO 80221

CURRENT RESIDENT 2835 W PARKSIDE PL UNIT 109 DENVER CO 80221 CURRENT RESIDENT 2835 W PARKSIDE PL UNIT 302 DENVER CO 80221

CURRENT RESIDENT 2835 W PARKSIDE PL UNIT 110 DENVER CO 80221 CURRENT RESIDENT 2835 W PARKSIDE PL UNIT 303 DENVER CO 80221

CURRENT RESIDENT 2835 W PARKSIDE PL UNIT 201 DENVER CO 80221 CURRENT RESIDENT 2835 W PARKSIDE PL UNIT 305 DENVER CO 80221

CURRENT RESIDENT 2835 W PARKSIDE PL UNIT 202 DENVER CO 80221 CURRENT RESIDENT 2835 W PARKSIDE PL UNIT 307 DENVER CO 80221

CURRENT RESIDENT 2835 W PARKSIDE PL UNIT 203 DENVER CO 80221 CURRENT RESIDENT 2835 W PARKSIDE PL UNIT 308 DENVER CO 80221

CURRENT RESIDENT 2835 W PARKSIDE PL UNIT 205 DENVER CO 80221 CURRENT RESIDENT 2835 W PARKSIDE PL UNIT 309 DENVER CO 80221

CURRENT RESIDENT 2835 W PARKSIDE PL UNIT 207 DENVER CO 80221 CURRENT RESIDENT 2836 W 53RD AVE DENVER CO 80221

CURRENT RESIDENT	CURRENT RESIDENT
2840 W 53RD AVE	2868 W PARKSIDE PL
DENVER CO 80221	DENVER CO 80221
CURRENT RESIDENT	CURRENT RESIDENT
2844 W 53RD AVE	2870 W PARKSIDE PL
DENVER CO 80221	DENVER CO 80221
CURRENT RESIDENT	CURRENT RESIDENT
2848 W 53RD AVE	2874 W PARKSIDE PL
DENVER CO 80221	DENVER CO 80221
CURRENT RESIDENT	CURRENT RESIDENT
2849 W 52ND AVE	2878 W PARKSIDE PL
DENVER CO 80221	DENVER CO 80221
CURRENT RESIDENT	CURRENT RESIDENT
2850 W PARKSIDE PL	2880 W PARKSIDE PL
DENVER CO 80221	DENVER CO 80221
CURRENT RESIDENT	CURRENT RESIDENT
2854 W PARKSIDE PL	2884 W PARKSIDE PL
DENVER CO 80221	DENVER CO 80221
CURRENT RESIDENT	CURRENT RESIDENT
2858 W PARKSIDE PL	2888 W PARKSIDE PL
DENVER CO 80221	DENVER CO 80221
CURRENT RESIDENT	CURRENT RESIDENT
2859 W PARKSIDE PL	2890 W PARKSIDE PL
DENVER CO 80221	DENVER CO 80221
CURRENT RESIDENT	CURRENT RESIDENT
2861 W 52ND AVE	5041 N ALCOTT ST
DENVER CO 80221	DENVER CO 80221

CURRENT RESIDENT 5050 N BEACH CT DENVER CO 80221

CURRENT RESIDENT 2864 W PARKSIDE PL DENVER CO 80221 **CURRENT RESIDENT CURRENT RESIDENT** 5050 N BRYANT ST 5064 N BEACH CT DENVER CO 80221 DENVER CO 80221 **CURRENT RESIDENT CURRENT RESIDENT** 5055 N ALCOTT ST 5065 N ALCOTT ST DENVER CO 80221 DENVER CO 80221 **CURRENT RESIDENT CURRENT RESIDENT** 5055 N BEACH CT 5065 N CLAY ST DENVER CO 80221 DENVER CO 80221 **CURRENT RESIDENT CURRENT RESIDENT** 5055 N BRYANT ST 5068 N ALCOTT ST DENVER CO 80221 DENVER CO 80221 **CURRENT RESIDENT CURRENT RESIDENT** 5056 N ALCOTT ST 5070 N BRYANT ST DENVER CO 80221 DENVER CO 80221 **CURRENT RESIDENT CURRENT RESIDENT** 5060 N BRYANT ST 5070 N CLAY ST DENVER CO 80221 DENVER CO 80221 **CURRENT RESIDENT CURRENT RESIDENT** 5060 N CLAY ST 5070 N ZUNI ST DENVER CO 80221 DENVER CO 80221 **CURRENT RESIDENT CURRENT RESIDENT** 5061 N BRYANT ST 5071 N BEACH CT

DENVER CO 80221 DENVER CO 80221

**CURRENT RESIDENT CURRENT RESIDENT** 5062 N BEACH CT 5071 N BRYANT ST DENVER CO 80221 DENVER CO 80221

**CURRENT RESIDENT CURRENT RESIDENT** 5075 N ALCOTT ST 5063 N BEACH CT DENVER CO 80221 DENVER CO 80221

CURRENT RESIDENT 5075 N BEACH CT DENVER CO 80221

CURRENT RESIDENT 5080 N DECATUR ST DENVER CO 80221

CURRENT RESIDENT 5075 N BRYANT ST DENVER CO 80221 CURRENT RESIDENT 5082 N BRYANT ST DENVER CO 80221

CURRENT RESIDENT 5075 N CLAY ST DENVER CO 80221 CURRENT RESIDENT 5085 N ALCOTT ST DENVER CO 80221

CURRENT RESIDENT 5075 N ZUNI ST DENVER CO 80221 CURRENT RESIDENT 5085 N BEACH CT DENVER CO 80221

CURRENT RESIDENT 5078 N ALCOTT ST DENVER CO 80221 CURRENT RESIDENT 5085 N BRYANT ST DENVER CO 80221

CURRENT RESIDENT 5078 N BEACH CT DENVER CO 80221 CURRENT RESIDENT 5085 N CLAY ST DENVER CO 80221

CURRENT RESIDENT 5080 N ALCOTT ST DENVER CO 80221 CURRENT RESIDENT 5085 N ZUNI ST DENVER CO 80221

CURRENT RESIDENT 5080 N BEACH CT DENVER CO 80221 CURRENT RESIDENT 5090 N ALCOTT ST DENVER CO 80221

CURRENT RESIDENT 5080 N BRYANT ST DENVER CO 80221 CURRENT RESIDENT 5090 N BEACH CT DENVER CO 80221

CURRENT RESIDENT 5080 N CLAY ST DENVER CO 80221 CURRENT RESIDENT 5090 N BRYANT ST DENVER CO 80221 CURRENT RESIDENT 5090 N CLAY ST DENVER CO 80221

CURRENT RESIDENT 5100 N BEACH CT DENVER CO 80221

CURRENT RESIDENT 5090 N DECATUR ST DENVER CO 80221 CURRENT RESIDENT 5100 N BRYANT ST DENVER CO 80221

CURRENT RESIDENT 5091 N ZUNI ST DENVER CO 80221

CURRENT RESIDENT 5100 N CLAY ST DENVER CO 80221

CURRENT RESIDENT 5095 N ALCOTT ST DENVER CO 80221 CURRENT RESIDENT 5100 N DECATUR ST DENVER CO 80221

CURRENT RESIDENT 5095 N BEACH CT DENVER CO 80221 CURRENT RESIDENT 5100 N ZUNI ST DENVER CO 80221

CURRENT RESIDENT 5095 N BRYANT ST DENVER CO 80221 CURRENT RESIDENT 5101 N ALCOTT ST DENVER CO 80221

CURRENT RESIDENT 5095 N CLAY ST DENVER CO 80221

CURRENT RESIDENT 5101 N BRYANT ST DENVER CO 80221

CURRENT RESIDENT 5096 N CLAY ST DENVER CO 80221 CURRENT RESIDENT 5101 N DECATUR ST DENVER CO 80221

CURRENT RESIDENT 5096 N DECATUR ST DENVER CO 80221 CURRENT RESIDENT 5101 N ZUNI ST DENVER CO 80221

CURRENT RESIDENT 5100 N ALCOTT ST DENVER CO 80221 CURRENT RESIDENT 5103 N CLAY ST DENVER CO 80221 **CURRENT RESIDENT CURRENT RESIDENT** 5108 N BEACH CT **5115 N ZUNI ST** DENVER CO 80221 DENVER CO 80221 **CURRENT RESIDENT CURRENT RESIDENT** 5109 N DECATUR ST 5117 N DECATUR ST DENVER CO 80221 DENVER CO 80221 **CURRENT RESIDENT CURRENT RESIDENT** 5110 N ALCOTT ST 5119 N ZUNI ST DENVER CO 80221 DENVER CO 80221 **CURRENT RESIDENT CURRENT RESIDENT** 5110 N BRYANT ST 5120 N ALCOTT ST DENVER CO 80221 DENVER CO 80221 **CURRENT RESIDENT CURRENT RESIDENT** 5110 N CLAY ST 5120 N BEACH CT DENVER CO 80221 DENVER CO 80221 **CURRENT RESIDENT CURRENT RESIDENT** 5112 N DECATUR ST 5120 N BRYANT ST DENVER CO 80221 DENVER CO 80221 **CURRENT RESIDENT CURRENT RESIDENT** 5115 N ALCOTT ST 5120 N CLAY ST DENVER CO 80221 DENVER CO 80221 **CURRENT RESIDENT CURRENT RESIDENT** 5115 N BEACH CT 5120 N DECATUR ST

DENVER CO 80221 DENVER CO 80221

**CURRENT RESIDENT CURRENT RESIDENT** 5115 N BRYANT ST **5120 N ZUNI ST** DENVER CO 80221 DENVER CO 80221

**CURRENT RESIDENT CURRENT RESIDENT** 5115 N CLAY ST 5123 N ALCOTT ST DENVER CO 80221 DENVER CO 80221

**CURRENT RESIDENT CURRENT RESIDENT** 5123 N BRYANT ST 5130 N BRYANT ST DENVER CO 80221 DENVER CO 80221 **CURRENT RESIDENT CURRENT RESIDENT** 5123 N CLAY ST 5130 N CLAY ST DENVER CO 80221 DENVER CO 80221 **CURRENT RESIDENT CURRENT RESIDENT** 5124 N ELM CT 5130 N DECATUR ST DENVER CO 80221 DENVER CO 80221 **CURRENT RESIDENT CURRENT RESIDENT** 5125 N BEACH CT 5132 N BRYANT ST DENVER CO 80221 DENVER CO 80221 **CURRENT RESIDENT CURRENT RESIDENT** 5125 N DECATUR ST 5132 N ELM CT DENVER CO 80221 DENVER CO 80221 **CURRENT RESIDENT CURRENT RESIDENT** 5127 N ALCOTT ST 5133 N DECATUR ST DENVER CO 80221 DENVER CO 80221 **CURRENT RESIDENT** CURRENT RESIDENT 5127 N CLAY ST 5135 N BEACH CT DENVER CO 80221 DENVER CO 80221

CURRENT RESIDENT
5128 N ALCOTT ST
DENVER CO 80221

CURRENT RESIDENT
5135 N BRYANT ST
DENVER CO 80221

CURRENT RESIDENT
5129 N ZUNI ST
DENVER CO 80221

CURRENT RESIDENT
5135 N CLAY ST
DENVER CO 80221

CURRENT RESIDENT
5130 N BEACH CT
5135 N ZUNI ST
DENVER CO 80221

CURRENT RESIDENT
5135 N ZUNI ST
DENVER CO 80221

**CURRENT RESIDENT CURRENT RESIDENT** 5136 N ALCOTT ST 5145 N BEACH CT DENVER CO 80221 DENVER CO 80221 **CURRENT RESIDENT CURRENT RESIDENT** 5136 N CLAY ST 5145 N BRYANT ST DENVER CO 80221 DENVER CO 80221 **CURRENT RESIDENT CURRENT RESIDENT** 5136 N DECATUR ST 5145 N ZUNI ST DENVER CO 80221 DENVER CO 80221 **CURRENT RESIDENT CURRENT RESIDENT** 5139 N ALCOTT ST 5146 N BEACH CT DENVER CO 80221 DENVER CO 80221 **CURRENT RESIDENT CURRENT RESIDENT** 5140 N BEACH CT 5147 N ALCOTT ST DENVER CO 80221 DENVER CO 80221 **CURRENT RESIDENT CURRENT RESIDENT** 5140 N CLAY ST 5147 N BEACH CT DENVER CO 80221 DENVER CO 80221 **CURRENT RESIDENT CURRENT RESIDENT** 5140 N ELM CT 5147 N CLAY ST DENVER CO 80221 DENVER CO 80221 **CURRENT RESIDENT CURRENT RESIDENT** 5141 N DECATUR ST 5148 N ELM CT DENVER CO 80221 DENVER CO 80221

CURRENT RESIDENT 5142 N BRYANT ST DENVER CO 80221 CURRENT RESIDENT 5149 N DECATUR ST DENVER CO 80221

CURRENT RESIDENT 5142 N DECATUR ST DENVER CO 80221 CURRENT RESIDENT 5150 N ALCOTT ST DENVER CO 80221 CURRENT RESIDENT 5150 N CLAY ST DENVER CO 80221

CURRENT RESIDENT 5157 N DECATUR ST DENVER CO 80221

CURRENT RESIDENT 5150 N DECATUR ST DENVER CO 80221 CURRENT RESIDENT 5158 N CLAY ST DENVER CO 80221

CURRENT RESIDENT 5151 N CLAY ST DENVER CO 80221 CURRENT RESIDENT 5160 N ALCOTT ST DENVER CO 80221

CURRENT RESIDENT 5152 N BEACH CT DENVER CO 80221 CURRENT RESIDENT 5160 N BEACH CT DENVER CO 80221

CURRENT RESIDENT 5152 N BRYANT ST DENVER CO 80221 CURRENT RESIDENT 5161 N ALCOTT ST DENVER CO 80221

CURRENT RESIDENT 5153 N BEACH CT DENVER CO 80221 CURRENT RESIDENT 5161 N ZUNI ST DENVER CO 80221

CURRENT RESIDENT 5155 N ALCOTT ST DENVER CO 80221

CURRENT RESIDENT 5162 N BRYANT ST DENVER CO 80221

CURRENT RESIDENT 5155 N BRYANT ST DENVER CO 80221 CURRENT RESIDENT 5162 N DECATUR ST DENVER CO 80221

CURRENT RESIDENT 5155 N ZUNI ST DENVER CO 80221 CURRENT RESIDENT 5163 N BEACH CT DENVER CO 80221

CURRENT RESIDENT 5156 N ELM CT DENVER CO 80221 CURRENT RESIDENT 5163 N CLAY ST DENVER CO 80221 CURRENT RESIDENT 5164 N ELM CT DENVER CO 80221

CURRENT RESIDENT 5172 N ALCOTT ST DENVER CO 80221

CURRENT RESIDENT 5165 N BRYANT ST DENVER CO 80221

CURRENT RESIDENT 5172 N BRYANT ST DENVER CO 80221

CURRENT RESIDENT 5165 N DECATUR ST DENVER CO 80221 CURRENT RESIDENT 5172 N ELM CT DENVER CO 80221

CURRENT RESIDENT 5165 N ZUNI ST DENVER CO 80221 CURRENT RESIDENT 5173 N DECATUR ST DENVER CO 80221

CURRENT RESIDENT 5167 N CLAY ST DENVER CO 80221 CURRENT RESIDENT 5175 N ALCOTT ST DENVER CO 80221

CURRENT RESIDENT 5168 N DECATUR ST DENVER CO 80221 CURRENT RESIDENT 5175 N BEACH CT DENVER CO 80221

CURRENT RESIDENT 5170 N BEACH CT DENVER CO 80221 CURRENT RESIDENT 5175 N BRYANT ST DENVER CO 80221

CURRENT RESIDENT 5170 N CLAY ST DENVER CO 80221 CURRENT RESIDENT 5175 N ZUNI ST DENVER CO 80221

CURRENT RESIDENT 5171 N ALCOTT ST DENVER CO 80221 CURRENT RESIDENT 5176 N BEACH CT DENVER CO 80221

CURRENT RESIDENT 5171 N BEACH CT DENVER CO 80221 CURRENT RESIDENT 5176 N CLAY ST DENVER CO 80221 **CURRENT RESIDENT CURRENT RESIDENT** 5176 N DECATUR ST 5185 N ALCOTT ST DENVER CO 80221 DENVER CO 80221 **CURRENT RESIDENT CURRENT RESIDENT** 5179 N CLAY ST 5185 N BEACH CT DENVER CO 80221 DENVER CO 80221 **CURRENT RESIDENT CURRENT RESIDENT** 5180 N ALCOTT ST 5188 N ELM CT DENVER CO 80221 DENVER CO 80221 **CURRENT RESIDENT CURRENT RESIDENT** 5180 N BEACH CT 5189 N CLAY ST DENVER CO 80221 DENVER CO 80221 **CURRENT RESIDENT CURRENT RESIDENT** 5180 N ELM CT 5189 N DECATUR ST DENVER CO 80221 DENVER CO 80221 **CURRENT RESIDENT CURRENT RESIDENT** 5181 N DECATUR ST 5190 N ALCOTT ST DENVER CO 80221 DENVER CO 80221 **CURRENT RESIDENT CURRENT RESIDENT** 

5181 N ZUNI ST 5190 N CLAY ST DENVER CO 80221 DENVER CO 80221

**CURRENT RESIDENT CURRENT RESIDENT** 5182 N BRYANT ST 5190 N DECATUR ST DENVER CO 80221 DENVER CO 80221

**CURRENT RESIDENT CURRENT RESIDENT** 5183 N CLAY ST 5191 N ZUNI ST DENVER CO 80221 DENVER CO 80221

**CURRENT RESIDENT CURRENT RESIDENT** 5184 N ALCOTT ST 5194 N BEACH CT DENVER CO 80221 DENVER CO 80221

CURRENT RESIDENT 5195 N ALCOTT ST DENVER CO 80221

CURRENT RESIDENT 5259 N ELIOT ST DENVER CO 80221

CURRENT RESIDENT 5195 N BEACH CT DENVER CO 80221 CURRENT RESIDENT 5260 N ELIOT ST DENVER CO 80221

CURRENT RESIDENT 5196 N CLAY ST DENVER CO 80221

CURRENT RESIDENT 5262 N ELIOT ST DENVER CO 80221

CURRENT RESIDENT 5198 N DECATUR ST DENVER CO 80221 CURRENT RESIDENT 5264 N ELIOT ST DENVER CO 80221

CURRENT RESIDENT 5201 N ELIOT ST DENVER CO 80221 CURRENT RESIDENT 5270 N FEDERAL BLVD DENVER CO 80221

CURRENT RESIDENT 5221 N ELIOT ST DENVER CO 80221 CURRENT RESIDENT 5273 N DECATUR ST DENVER CO 80221

CURRENT RESIDENT 5228 N ELM CT DENVER CO 80221 CURRENT RESIDENT 5277 N DECATUR ST DENVER CO 80221

CURRENT RESIDENT 5229 N DECATUR ST DENVER CO 80221 CURRENT RESIDENT 5280 N FEDERAL BLVD DENVER CO 80221

CURRENT RESIDENT 5256 N FEDERAL BLVD DENVER CO 80221 CURRENT RESIDENT 5283 N DECATUR ST DENVER CO 80221

CURRENT RESIDENT 5258 N ELIOT ST DENVER CO 80221 CURRENT RESIDENT 5284 N DECATUR ST DENVER CO 80221 CURRENT RESIDENT 5302 COLUMBINE RD DENVER CO 80221 CURRENT RESIDENT 5201 LILAC LN WESTMINSTER CO 80221-1283

CURRENT RESIDENT 5312 COLUMBINE RD DENVER CO 80221 CURRENT RESIDENT 5205 LILAC LN WESTMINSTER CO 80221-1283

CURRENT RESIDENT 5314 COLUMBINE RD DENVER CO 80221

CURRENT RESIDENT 5231 LILAC LN WESTMINSTER CO 80221-1283

CURRENT RESIDENT 5316 COLUMBINE RD DENVER CO 80221 CURRENT RESIDENT 5304 COLUMBINE LN DENVER CO 80221-1284

CURRENT RESIDENT 5318 COLUMBINE RD DENVER CO 80221 CURRENT RESIDENT 5320 COLUMBINE LN DENVER CO 80221-1284

CURRENT RESIDENT 5320 COLUMBINE RD DENVER CO 80221 CURRENT RESIDENT 5332 COLUMBINE LN DENVER CO 80221-1284

CURRENT RESIDENT 5322 COLUMBINE RD DENVER CO 80221 CURRENT RESIDENT 5344 COLUMBINE LN DENVER CO 80221-1284

CURRENT RESIDENT 5324 COLUMBINE RD DENVER CO 80221 CURRENT RESIDENT 5327 COLUMBINE LN DENVER CO 80221-1285

CURRENT RESIDENT 5326 COLUMBINE RD DENVER CO 80221 CURRENT RESIDENT 5331 COLUMBINE LN DENVER CO 80221-1285

CURRENT RESIDENT 5273 COLUMBINE LN DENVER CO 80221-1276 CURRENT RESIDENT 2325 W 52ND AVE DENVER CO 80221-1402 CURRENT RESIDENT 2381 W 52ND AVE DENVER CO 80221-1402 CURRENT RESIDENT 5360 ZUNI ST APT 4A DENVER CO 80221-1468

CURRENT RESIDENT 2343 W 53RD PL DENVER CO 80221-1424 CURRENT RESIDENT 5360 ZUNI ST APT 4B DENVER CO 80221-1468

CURRENT RESIDENT 2324 W 53RD PL DENVER CO 80221-1426 CURRENT RESIDENT 5360 ZUNI ST APT 6A DENVER CO 80221-1468

CURRENT RESIDENT 2344 W 53RD PL DENVER CO 80221-1426 CURRENT RESIDENT 5360 ZUNI ST APT 6B DENVER CO 80221-1468

CURRENT RESIDENT 5281 WYANDOT ST DENVER CO 80221-1449 CURRENT RESIDENT 5360 ZUNI ST APT 4C DENVER CO 80221-1469

CURRENT RESIDENT 5230 ZUNI ST DENVER CO 80221-1453 CURRENT RESIDENT 5360 ZUNI ST APT 6C DENVER CO 80221-1469

CURRENT RESIDENT 5296 ZUNI ST DENVER CO 80221-1453 CURRENT RESIDENT 5360 ZUNI ST APT 1A DENVER CO 80221-1471

CURRENT RESIDENT 5360 ZUNI ST APT 2A DENVER CO 80221-1468 CURRENT RESIDENT 5360 ZUNI ST APT 1B DENVER CO 80221-1471

CURRENT RESIDENT 5360 ZUNI ST APT 2B DENVER CO 80221-1468 CURRENT RESIDENT 5360 ZUNI ST APT 1C DENVER CO 80221-1471

CURRENT RESIDENT 5360 ZUNI ST APT 2C DENVER CO 80221-1468 CURRENT RESIDENT 5360 ZUNI ST APT 3A DENVER CO 80221-1471 CURRENT RESIDENT 5360 ZUNI ST APT 3B DENVER CO 80221-1471 CURRENT RESIDENT 5251 WYANDOT ST APT 7 DENVER CO 80221-1488

CURRENT RESIDENT 5360 ZUNI ST APT 5A DENVER CO 80221-1471 CURRENT RESIDENT 5325 ZUNI ST DENVER CO 80221-1499

CURRENT RESIDENT 5360 ZUNI ST APT 5B DENVER CO 80221-1471 CURRENT RESIDENT 2699 W 54TH AVE DENVER CO 80221-1603

CURRENT RESIDENT 5360 ZUNI ST APT 3C DENVER CO 80221-1472 CURRENT RESIDENT 2543 W 54TH AVE DENVER CO 80221-1605

CURRENT RESIDENT 5360 ZUNI ST APT 5C DENVER CO 80221-1472 CURRENT RESIDENT 2555 W 54TH AVE DENVER CO 80221-1605

CURRENT RESIDENT 5251 WYANDOT ST APT 1 DENVER CO 80221-1478 CURRENT RESIDENT 5403 ALCOTT ST DENVER CO 80221-1621

CURRENT RESIDENT 5251 WYANDOT ST APT 2 DENVER CO 80221-1478 CURRENT RESIDENT 5411 ALCOTT ST DENVER CO 80221-1621

CURRENT RESIDENT 5251 WYANDOT ST APT 3 DENVER CO 80221-1478 CURRENT RESIDENT 5410 BEACH CT DENVER CO 80221-1626

CURRENT RESIDENT 5251 WYANDOT ST APT 5 DENVER CO 80221-1478 CURRENT RESIDENT 5430 BRYANT ST DENVER CO 80221-1628

CURRENT RESIDENT 5251 WYANDOT ST APT 6 DENVER CO 80221-1478 CURRENT RESIDENT 2541 W 52ND AVE DENVER CO 80221-1645 CURRENT RESIDENT 2652 ROSEMARY LN DENVER CO 80221-1657

CURRENT RESIDENT 5390 ROSEMARY LN DENVER CO 80221-1661

#### **CERTIFICATE OF POSTING**



I, J. Gregory Barnes do hereby certify that I posted the property associated with Berkeley Hills, Filing 2 on December 17, 2021 in accordance with the requirements of the Adams County Development Standards and Regulations.

J. Gregory Barnes

## Berkeley Hills, Filing No. 2 PLT2021-00019

Community & Economic Development Department
January 13, 2021

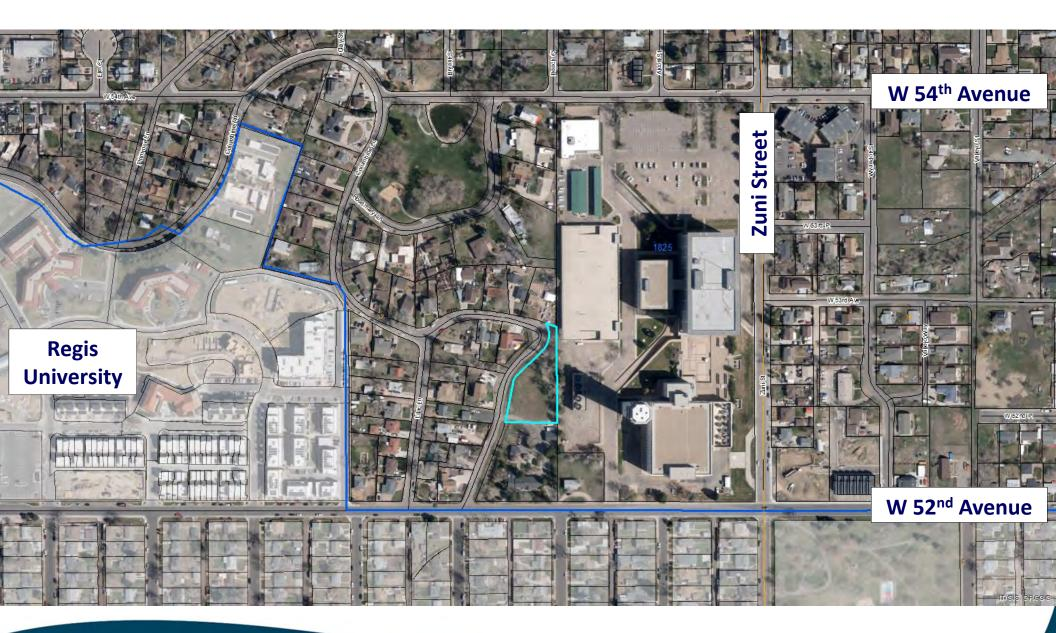
Presented by: Greg Barnes, Planner III



### Request

- Preliminary Plat for Major Subdivision:
  - Create 6 lots and 1 tract
  - 31,545 sq. ft.
  - Two-Family Residential Dwellings
- Waiver from Subdivision Design Standards:
  - Lot Depth-to-Width Ratio

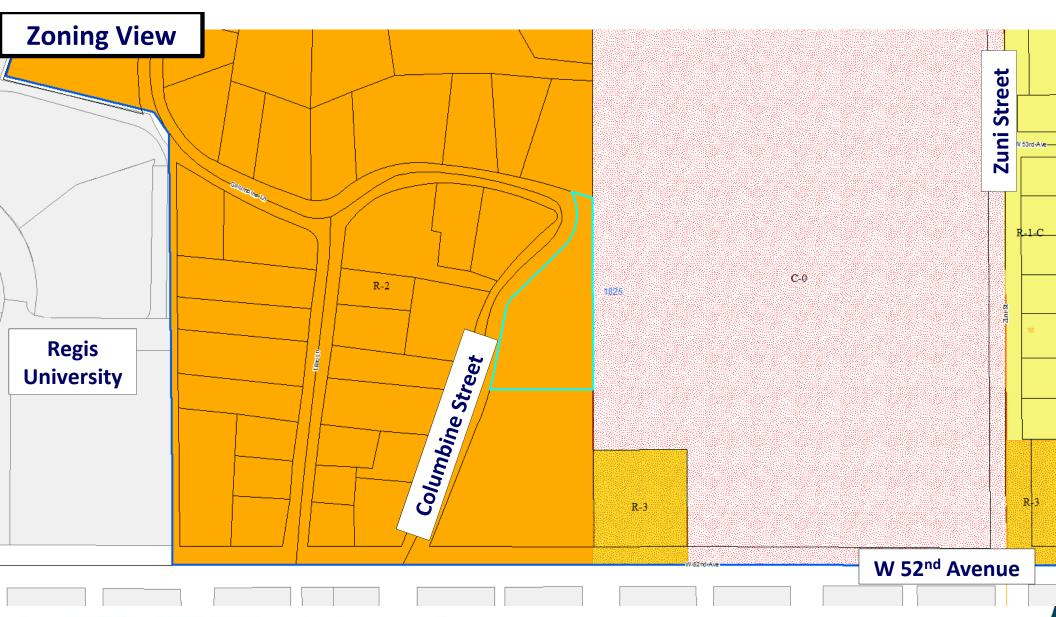


















## Criteria for Major Subdivision Preliminary Plat Approval

- Consistent with Comprehensive Plan
- Consistent with Purpose of Standards
- Conforms to Subdivision Design Standards
- Sufficient Water Supply
- Evidence of Sewage Disposal System
- Identification of Topographical Hazards
- Adequate Drainage Improvements
- Conformance with Density Standards
- Compatible & Harmonious



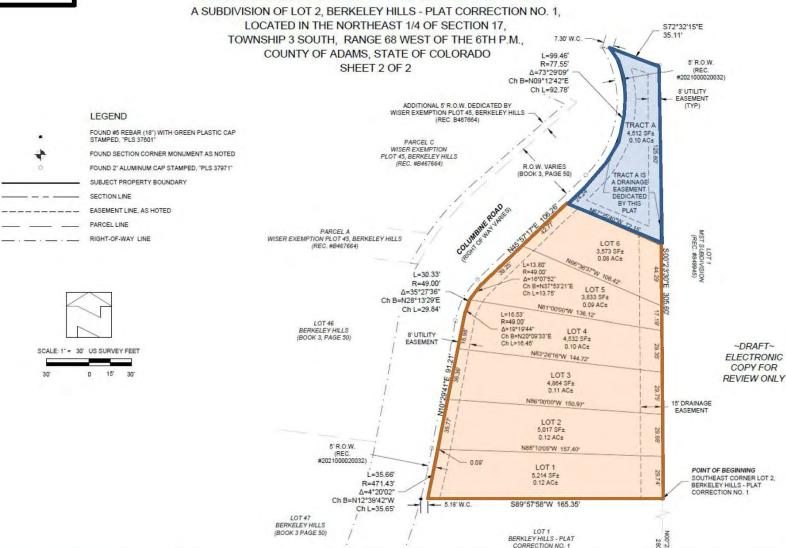
# Criteria for Waiver from Subdivision Design Standards

- Existence of Hardships or Practical Difficulties
- Purpose of Standards served to Greater Extent
- Does Not Nullify the Purpose of Standards



#### **Preliminary Plat**

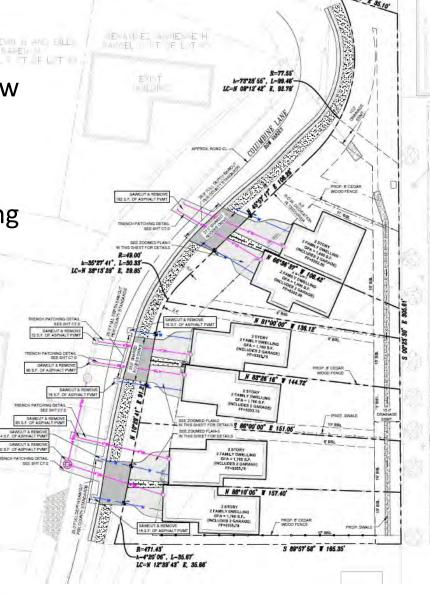
#### BERKELEY HILLS FILING NO. 2 MAJOR SUBDIVISION - PRELIMINARY PLAT





#### **Conceptual Site Plan**

- Site Plan is Conceptual only, and not a part of this application review
- 3 Duplex Structures
- 6 Dwelling Units
- Concept includes 2 outdoor parking spaces and attached 2-car garage
- Structures anticipated to be 2stories
- Three access points from Columbine Street





### Development Standards

#### R-2 Zone District

- Minimum Lot Size:
  - 3,500 sq. ft. (required)
  - 3,573(min. proposed)
- Minimum Lot Width:
  - 35 ft. (required)
  - 35 ft. (proposed)
- Maximum Dwelling Height
  - 25 feet

- Minimum Accessory Building Height:
  - 16 feet
- Minimum Dwelling Setbacks:
  - 20 ft. (front)
  - 5 ft.\* (side)
    \* When an attached garage is constructed
  - 15 ft. (rear)



## Additional Analysis & Services

- Water & Sewer Services:
  - Denver Water
  - Berkeley Sanitation District
- Electric Services:
  - Xcel Energy
- Topographic Analysis:
  - No geologic hazards
  - No geotechnical constraints





E A S T



W E S T







N

R

Н

0

U

Н

#### **Referral Comments**

- Public Notices:
  - Notification Radius: 1,000 feet
  - Notifications Mailed: 680
  - Comments Received: 4
    - Favorable: 2
    - Opposed: 2 (Increased Density, Increased Parking Demand, Crime)
- Referral Agents:
  - Notification Radius: 2,640 feet
  - No concerns or objections



## **Planning Commission**

- Public Hearing:
  - January 13, 2021
  - Only the Preliminary Plat
  - No public comment



#### PC & Staff Recommendation

PLT2021-00020 Berkeley Hills, Filing No. 2

- Consistent with Comprehensive Plan
- Complies with minimum zone district standards
- Compatible with surrounding area
- Water, Sewage, & Electric Service Provided

**Approval** of the preliminary plat with 12 findings-of-fact and 8 notes



## Recommended Findings-of-Fact

- 1. The preliminary plat is consistent with the Adams County Comprehensive Plan and any available area plan.
- 2. The preliminary plat is consistent with the purposes of these standards and regulations.
- 3. The preliminary plat is in conformance with the subdivision design standards and any approved sketch plan.
- 4. The applicant has provided evidence that a sufficient water supply has been acquired in terms of quantity, quality, and dependability for the type of subdivision proposed, as determined in accordance with the standards set forth in the water supply standards.
- 5. The applicant has provided evidence that a public sewage disposal system has been established and, if other methods of sewage disposal are proposed, adequate evidence indicating that such system complies with state and local laws and regulations.
- 6. The applicant has provided evidence to show all areas of the proposed subdivision, which may involve soil or topographical conditions presenting hazards or requiring special precautions, have been identified by the applicant and the proposed uses of these areas are compatible with such conditions.
- 7. The applicant has provided evidence that adequate drainage improvements comply with these standards and regulations.
- 8. The overall density of development within the proposed subdivision conforms to the zone district density allowances.



# Recommended Findings-of-Fact

- 9. The proposed subdivision is compatible with the surrounding area, harmonious with the character of the neighborhood, not detrimental to the immediate area, not detrimental to the future development of the area, and not detrimental to the health, safety, or welfare of the inhabitants of the area and the County. The proposed subdivision has established an adequate level of compatibility by:
  - a. Incorporating natural physical features into the development design and providing sufficient open spaces considering the type and intensity of use;
  - b. Incorporating site planning techniques to foster the implementation of the County's plans, and encourage a land use pattern to support a balanced transportation system, including auto, bike, and pedestrian traffic, public or mass transit, and the cost-effective delivery of other services consistent with adopted plans, policies and regulations of the County;
  - c. Incorporating physical design features in the subdivision to provide a transition between the project and adjacent land uses through the provision of an attractive entryway, edges along public streets, architectural design, and appropriate height and bulk restrictions on structures;
  - d. Incorporating identified environmentally sensitive areas, including but not limited to, wetlands and wildlife corridors, into the project design; and
  - e. Incorporating public facilities or infrastructure, or cash-in-lieu, reasonably related to the proposed subdivision so the proposed subdivision will not negatively impact the levels of service of the County services and facilities.
- 10. Extraordinary hardships or practical difficulties result from strict compliance with these standards and regulations.
- 11. The purpose of these standards and regulations are served to a greater extent by the alternative proposal.
- 12. The waiver does not have the effect of nullifying the purpose of these standards and regulations.



# Recommended Notes

- 1. The preliminary plat approval shall expire on February 1, 2024, if a final plat application is not submitted to the Adams County Community and Economic Development Department.
- 2. The applicant shall comply with all building, zoning, fire, engineering, and health codes and regulations during the development of the subject site.
- 3. The applicant is required to obtain a separate grading permit prior to importing any amount of inert fill material onto the subject property, which includes demonstrating the fill material meets the definition of inert fill material.
- 4. The applicant shall submit to the Adams County Community and Economic Development Department a final drainage analysis and report for review and approval with any application for a final plat.
- 5. The applicant shall submit to the Adams County Community and Economic Development Department a final traffic impact study for review and approval with any application for a final plat.
- 6. A Subdivision Improvements Agreement and collateral shall be submitted with the final plat application.
- 7. A public land dedication fee for parks and schools shall be paid to Adams County prior to final plat approval. This fee shall be determined by the fee structure specified in Section 5-05 of the Adams County Development Standards and Regulations.
- 8. All utilities shall be located underground pursuant to the Adams County Development Standards and Regulations.



Community & Economic Development Department www.adcogov.org



4430 South Adams County Parkway 1st Floor, Suite W2000B Brighton, CO 80601-8218

PHONE 720.523.6880 FAX 720.523.6967 EMAIL: epermitcenter@adcogov.org

# Memorandum

To: Board of County Commissioners From: J. Gregory Barnes, Planner III

Subject: Berkeley Hills, Filing 2 (PLT2021-00020)

Date: January 21, 2022

If the Board of County Commissioners does not concur with the Staff recommendation of Approval, the following findings may be adopted as part of a decision of Denial:

### ALTERNATIVE RECOMMENDED FINDINGS FOR DENIAL

- 1. The preliminary plat is inconsistent with the Adams County Comprehensive Plan and any available area plan.
- 2. The preliminary plat is inconsistent with the purposes of these standards and regulations.
- 3. The preliminary plat is not in conformance with the subdivision design standards and any approved sketch plan.
- 4. The applicant has not provided evidence that a sufficient water supply has been acquired in terms of quantity, quality, and dependability for the type of subdivision proposed, as determined in accordance with the standards set forth in the water supply standards.
- 5. The applicant has not provided evidence that a public sewage disposal system has been established and, if other methods of sewage disposal are proposed, adequate evidence indicating that such system complies with state and local laws and regulations.
- 6. The applicant has not provided evidence to show all areas of the proposed subdivision, which may involve soil or topographical conditions presenting hazards or requiring special precautions, have been identified by the applicant and the proposed uses of these areas are not compatible with such conditions.
- 7. The applicant has not provided evidence that adequate drainage improvements comply with these standards and regulations.
- 8. The overall density of development within the proposed subdivision does not conform to the zone district density allowances.
- 9. The proposed subdivision is incompatible with the surrounding area, inharmonious with the character of the neighborhood, detrimental to the immediate area, detrimental to the future development of the area, and detrimental to the health, safety, or welfare of the inhabitants of the area and the County. The proposed subdivision has not established an adequate level of compatibility by:

- a. Incorporating natural physical features into the development design and providing sufficient open spaces considering the type and intensity of use;
- b. Incorporating site planning techniques to foster the implementation of the County's plans, and encourage a land use pattern to support a balanced transportation system, including auto, bike and pedestrian traffic, public or mass transit, and the cost-effective delivery of other services consistent with adopted plans, policies and regulations of the County;
- c. Incorporating physical design features in the subdivision to provide a transition between the project and adjacent land uses through the provision of an attractive entryway, edges along public streets, architectural design, and appropriate height and bulk restrictions on structures;
- d. Incorporating identified environmentally sensitive areas, including but not limited to, wetlands and wildlife corridors, into the project design; and
- e. Incorporating public facilities or infrastructure, or cash-in-lieu, reasonably related to the proposed subdivision so the proposed subdivision will not negatively impact the levels of service of the County services and facilities.



# COMMUNITY AND ECONOMIC DEVELOPMENT DEPARTMENT

CASE NO.: PLN2021-00011

**CASE NAME: Square Lake Subarea Plan** 

### TABLE OF CONTENTS

# **EXHIBIT 1 – BoCC Staff Report**

# **EXHIBIT 2- Maps**

- 2.1 Aerial Map
- 2.2 Zoning Map
- 2.3 Future Land Use Map

# **EXHIBIT 3- Draft**

3.1 Subarea Plan Document

# **EXHIBIT 4- Referral Comments**

- 4.1 Referral Comments (ADCO Fire and Rescue)
- 4.2 Referral Comments (Arapahoe County)
- 4.3 Referral Comments (CDOT)
- 4.4 Referral Comments (CDPHE)
- 4.5 Referral Comments (City of Westminster)
- 4.6 Referral Comments (City of Thornton)
- 4.7 Referral Comments (Denver Water)
- 4.8 Referral Comments (DIA)
- 4.9 Referral Comment (DPW)
- 4.10 Referral Comments (DWR)
- 4.11 Referral Comments (Lumen)
- 4.12 Referral Comments (Metro Water Recovery)
- 4.13 Referral Comments (MFHD)
- 4.14 Referral Comments (North Pecos W&S)
- 4.15 Referral Comments (RTD)
- 4.16 Referral Comments (TCHD)
- 4.17 Referral Comments (United Power)

# **EXHIBIT 5- Public Comments**

- 5.1 Public Comment (Fiore)
- 5.2 Public Comment (Hill)
- 5.3Public Comment (Howland)
- 5.4 Public Comment (Miles)

# **EXHIBIT 6- Associated Case Materials**

- 6.1 Request for Comments
- 6.2 Newspaper Publication6.3 Public Hearing Notice6.4 Referral Agency Labels6.5 Property Owner Labels



# COMMUNITY AND ECONOMIC DEVELOPMENT DEPARTMENT

### STAFF REPORT

# **Board of County Commissioners**

**February 1, 2022** 

CASE No.: PLN2021-00011 CASE NAME: Square Lake Subarea Plan			
Location of Requests:	West 52nd Avenue to the south, Sheridan Boulevard to the west,		
	West 60th Avenue to the north, and Tennyson Boulevard to the		
	east		
Nature of Request:	Amendment to the Adams County Comprehensive Plan for creation of the Square Lake Subarea Plan.		
Hearing Date(s):	PC: January 13, 2022 / 6:00 pm		
	BoCC: February 1, 2022 / 9:30 am		
Report Date:	January 14, 2022		
Case Manager:	Layla Bajelan		
Staff Recommendation:	APPROVAL with 3 Findings-of-Fact		

# SUMMARY OF APPLICATIONS

# **Background:**

In 2019, the City of Arvada and Adams County met with property owners within the Square Lake Subarea to discuss development within the area. As a result of the meeting, the City and County saw an opportunity to collaborate on a long range planning document to provide consistency in land use and zoning between the City and the County. A significant portion of the Square Lake subarea is undeveloped, which provides for future development opportunities in this urban area of Adams County.

In order to best plan for development that is consistent with the visions of both jurisdictions, the Adams County Community & Economic Development Department has been working to develop the Square Lake Subarea Plan (the Plan) with the help from the consultant group MIG, who was brought on board in September 2020.

The Square Lake Subarea boundaries are West 60<sup>th</sup> Avenue to the north, Tennyson Boulevard to the east, West 52<sup>nd</sup> Avenue to the south, and Sheridan Boulevard to the west, and consists of lands both within the City of Arvada and unincorporated Adams County. This area borders multiple jurisdictions, including the City and County of Denver, unincorporated Jefferson County, unincorporated Adams County, and the City of Arvada. Additionally, there are some lands within the Plan that are owned or maintained by CDOT (I-76) and RTD (Arvada Gold Strike Station), which requires careful collaboration and planning to ensure that goals within the Plan are in line with the planning efforts of multiple jurisdictions.

The Subarea contains three separate character areas, which include the G-Line Area, the Central Area, and the Southern Area. The G-Line Area boundaries are from West 60<sup>th</sup> Avenue on the north to the RTD tracks on the south. This area is entirely within the City of Arvada municipal boundaries and contains single family homes along West 60<sup>th</sup> Avenue, the Arvada Gold Strike Station, and several commercial/industrial businesses. The Central Area boundaries are the RTD tracks on the north and Interstate-76 on the south. This area is a mix of the City of Arvada and unincorporated Adams County and contains several industrial businesses and large swaths of undeveloped land. The Southern Area boundaries are from Interstate-76 on the north to West 52<sup>nd</sup> Avenue on the south. This area is entirely within unincorporated Adams County and consists of the Berkley Village Mobile Home Park, a large commercial shopping center and a mix of residential and commercial businesses along West 52<sup>nd</sup> Avenue. The east boundary for all character areas is Tennyson Street with the west boundary for all character areas being Sheridan Boulevard.

The Square Lake Subarea Plan sets the vision and goals for Future Land Use, Complete Streets, Parks and Open Space Connections, and Environmental Mitigation decisions for the subarea and serve as a guide for public and private investment within the area. The Plan also provides a list of priorities for the subarea that were developed from the recommendations, as well as opportunities and challenges. It lays out a roadmap for future development that can capitalize on the proximity to the light rail, the City and County of Denver and I-76, while also balancing goals of existing residents and business owners and taking into consideration the many environmental constraints within the area.

# **The Planning Process:**

The planning process for the Plan began with an inventory of the existing conditions, which provided a framework of opportunities and constraints that the subarea is currently facing. In order to best understand the area, the Consultants held a virtual site visit with County and City Staff, the Stakeholders, and the Technical Advisory Committee and an in-person site visit was held with both County and City employees. During the virtual meetings, the Consultants completed a S.W.O.T exercise that looked at the Strengths, Weaknesses, Opportunities, and Threats within the Subarea boundaries. An online survey was also conducted to better understand how individuals currently view the Subarea and how they desire to use the area.

The Plan also incorporates and is supported by recommendations of previous plans and studies for the area. The following plans were incorporated within the subarea plan, and any updates to these plans should incorporate and refine recommendations for the subarea:

# Adams County

- 2012 Imagine Adams County Comprehensive Plan
- 2020 Advancing Adams Comprehensive Plan (currently in progress)
- Adams County Balanced Housing Plan (2018)
- Adams County Berkeley Neighborhood Plan (2008)
- Adams County Clear Creek Corridor Masterplan (2018)
- Adams County Making Connections (2016)
- Southwest Adams County Framework Plan (2005)

# City of Arvada

- Arvada Clear Creek Corridor Plan (2019)
- Arvada Comprehensive Plan (2014)
- Arvada Transit Station Framework Plan (2007)
- Imagine Arvada Parks, Trails, and Open Space Master Plan (2016)

Additional pieces of the planning process include recommendations on Future Land Use, Complete Streets, Parks and Open Space Connections, and Environmental Mitigation. From these recommendations, a priority list was created to outline the top 10 Priority recommendations for both the City of Arvada and Adams County, which describes the types of implementation goals and priorities for the short-term and long-term success of the area.

# **Future Land Use Plan**

One of the planning processes was centered on working with the community and stakeholders to create a Future Land Use (FLU) Plan for the area. The starting point for the Future Land Use Plan looked at previously adopted plans for the area, and how best to incorporate those visions as well. Adams County is currently working on Advancing Adams, which is an update to the Adams County Comprehensive Plan. The Advancing Adams effort includes updates to the 2012 Imagine Adams Comprehensive Plan, the Parks, Open Space, and Trails Master Plan, and the 2012 Transportation Plan. Future Land Use Planning within the Subarea took into consideration FLU designations proposed within Advancing Adams, development around the Gold Strike Station and desire to preserve the Berkley Village Mobile Home Park within the Subarea.

The FLU designations were established with input from both the Stakeholder Advisory Committee, Technical Advisory Committee, and staff, and a preferred land use scenario was developed.

# **Outreach:**

The Square Lake Subarea Plan process included many opportunities for input from a variety of stakeholder groups, in addition to the community-at-large. A Stakeholder Advisory Committee and a Technical Advisory Committee were created to help craft the goals, provide information regarding opportunities, and give advice regarding the planning process. Stakeholder Advisory Committee members were also essential for the success of the plan's community outreach by helping inform the process and spread the word about the plan. A total of five Stakeholder Advisory Committee meetings and five Technical Advisory Committee meetings were held over the course of the planning process.

These meetings were critical in the collaboration between multiple jurisdictions/referral agencies, environmental concerns, and multiple adopted Plans. Stakeholder Committee members included residents, property owners, and business owners within the Plan boundaries. Technical Advisory Committee Members included representatives from the following organizations:

- Adams County Public Works, CEDD, and Parks and Open Space Department
- City of Arvada
- Mile High Flood District (MHFD)
- Colorado Department of Transportation (CDOT)
- Berkeley Sanitation District
- Colorado Department of Public Health and Environment (CDPHE)

• Regional Transportation District (RTD)

Three Community Open House meetings were held to work directly with residents, business owners, and landowners within the Subarea. The first Community Open House meeting was held virtually due to the ongoing COVID-19 pandemic, while the second and third were held in outdoor settings. The initial Community Open House meeting was held to help identify the strengths, weaknesses, opportunities, and threats within each character area of the subarea. The second Community Open House was held at the Clear Creek Valley Park and was attended by roughly 20 community members. Several stations were set up to invite feedback on the project overview, Environmental/Floodplain, Future Land Use Scenarios, Catalytic Site Opportunities, Transportation & Mobility Improvements, and Connections to Nearby Open Space and Clear Creek Trail Amenities. The final Community Open House meeting was held at the Arvada Days Festival where we were able to interact with over 75 residents, local business owners, and frequent visitors from across the Subarea surrounding areas. Several stations were set up to invite feedback on the project overview, Environmental/Floodplain, Future Land Use Scenarios, Mixed-Use Development along Sheridan, TOD and Gold Strike Station Access, Transportation and Mobility, Regional and Local Parks and Open Space, and Underpass and intersection improvements. Adams County advertised all meetings in English and Spanish to encourage participation from all individuals within the Subarea.

Finally, the Subarea Plan also had a designated website, which aided in conducting a survey to gauge public feedback in the beginning of the process. The website was frequently updated with public outreach meeting announcements and materials being presented at meetings.

# **Priorities**

The recommendations outlined within the Plan allowed for the formation of priorities for the Subarea that aim to best leverage and utilize existing assets, while better connecting the people in the area to neighborhoods and destinations.

# TOD at the Gold Strike Station

The Regional Transportation District (RTD) has recently approved a policy encouraging development of affordable housing on RTD property adjacent to Stations. The parcel just north of the Arvada Gold Strike Station is owned by RTD and would serve as short-term implementation of that policy. Concepts within the Plan include structured parking to replace the surface parking lot, higher density multifamily residential development, small nodes of commercial to serve the residents and commuters, and townhome development along the north edge to transition to the existing single-family homes along W. 62nd Avenue.

# Gold Strike Station Access

Currently, access to the Gold Strike Station is limited and is only accessible from the north. Proposed improvements include a vertical connection to Sheridan, a rail trail to Tennyson, a multiuse trial to Sheridan, and a pedestrian bridge that could help to increase connectivity for bikes and pedestrians, to the station from Sheridan, Tennyson and the Central Area.

# I-76 Underpass

Existing underpasses on Sheridan Boulevard. and Tennyson St. have little to no safe, comfortable space for bikes or pedestrians. By enhancing these areas, people can move more safely and easily from neighborhoods south of I-76 up to the Arvada Gold Strike Station. The Plan suggests restructuring the underpasses to allow for additional space to provide a buffer for pedestrians. Lighting, public art, and landscaping are also suggested to enhance the pedestrian environment and bring more eyes to a public space, increasing safety.

# Ralston Road Intersection

The intersection of Ralston Road and Sheridan Boulevard. was identified early in the planning process as a significant concern. Spacing times between the intersection causes an issue due to W. 58th Avenue and two private roads east of the intersection. The Plan provides a short-term and long-term solution to allow for enough stacking and provide additional connectivity within the Subarea.

Sheridan Pedestrian Crossing An important safety priority within the Plan is the enhancement of the Sheridan pedestrian crossings of I-76 ramps. Two of the existing crossings are in dangerous locations where it is more challenging for drivers exiting I-76 and merging on Sheridan to see bicyclists and pedestrians crossing. Relocating the crossings so they are in the direct line of sight of motor vehicles approaching the turn will provide greater visibility to people using the crossings. Rapid flashing beacons, additional signage, pedestrian lighting, and more visible crosswalk striping are some ideas suggested in the Plan that would also improve safety at these crossings.

# Clear Creek Trail **Corridor Improvements**

The Clear Creek Trail is an important amenity for both Adams County and the City of Arvada. Throughout the planning process, feedback from the public suggested that there was no interest in new parks or open space within the area, instead improvements to existing amenities and connections to nearby parks was the priority. The Plan suggests improvements to the Clear Creek Trail in the Square Lake Subarea that includes lighting, naturalized Creek access, wayfinding and rules signage. These improvements will enhance the corridor, which would allow for individuals to feel more comfortable using the trail to access adjacent parks.

# Strategies to Stabilize the Berkeley Village Mobile Home Park

A top priority of the Adams County Commissioners is to retain the naturally occurring affordable housing that existing within the Berkeley Village Mobile Home Park. The Plan suggests several investment and programmatic strategies to help encourage preservation of the mobile home park.

Mixed Use Development along Sheridan Boulevard.

The property along Sheridan Boulevard in the southern area serves as a gateway into Adams County from the City and County of Denver, unincorporated Jefferson County, and the City of Arvada. Particular attention should be given to these areas to enhance the gateway image of the County. The property along Sheridan is developed with a commercial shopping center with a large surface parking lot, which serves as two of the three main entry points for the Berkeley Village Mobile Home Park. The location of the property along Sheridan Boulevard, a major arterial, provides the opportunity for increased height and density than currently exists. Community and stakeholder outreach has indicated a desire for mixed-use development here that steps down in height towards the neighborhood to the east.

From this list of Priorities, the Plan proposes Action Items for both the City of Arvada and Adams County to achieve the improvements within the Subarea. The Action Items include a priority order, key stakeholders, a suggested time frame, and financing resources.

# **Development Standards and Regulations:**

Section 2-02-15 of the Adams County Development Standards and Regulations details the procedures for amendments to the Adams County Comprehensive Plan. In the case of a Comprehensive Plan amendment, the Planning Commission shall make a decision on the amendment and the matter will be referred to the Board of County Commissioners to ratify the decision at a public hearing.

Section 2-02-15-06-03 of the Development Standards and Regulations lists three criteria for reviewing amendments to the Comprehensive Plan. The first criterion requires consistency with the goals and policies of the Adams County Comprehensive Plan. The second criterion requires the amendment to be consistent or compatible with the land use, transportation, and open space maps in the Adams County Comprehensive Plan. The third criterion requires the amendment advances the health, safety, and welfare of the citizens and property owners of Adams County.

# STAFF RECOMMENDATION

Staff believes the proposed Square Lake Subarea Plan demonstrates a more proactive forward-thinking approach to planning for the area. The Plan also demonstrates a collaboration between the City of Arvada and Adams County, creating a lasting partnership between multiple jurisdictions. Therefore, staff is recommending approval based on the following findings of fact and condition of approval.

# **Staff Recommendation:**

Based upon the application, the criteria for approval, and several site visits, staff recommends approval of adoption of this request with 3 findings-of-fact:

# **Recommended Findings-of-Fact:**

- 1. The Comprehensive Plan amendment is consistent with the goals and policies of the Adams County Comprehensive Plan.
- 2. The Comprehensive Plan amendment is consistent and/or compatible with the land use, transportation, and open space maps in the Adams County Comprehensive Plan.
- 3. The Comprehensive Plan amendment advances the health, safety, and welfare of the citizens and property owners of Adams County.

# **COUNTY AGENCY COMMENTS**

The Adams County Public Works Department, Parks and Open Space Department, and the Community and Economic Development Department have reviewed the proposed Square Lake Plan and support the efforts outlined within the Plan.

# **CITIZEN COMMENTS**

As of writing this report, Staff has received four public comments on the Plan. One comment was in concern for the Activity Center FLU for the parcel along Sheridan in the Central Area. After further conversations with the Board of County Commissioners and Planning Commission, Staff has changed the FLU on the parcel to now reflect an Employment Mixed Use designation. Another comment was received in support of the plan and the priority recommendations. One comment was in concern for the proposed height of the TOD on the RTD parcel. Finally, the last comment was in support of the plan and expressed excitement over the bike lane proposal along W. 52<sup>nd</sup> Avenue, but suggested it go on the north side of the road.

### REFERRAL AGENCY COMMENTS

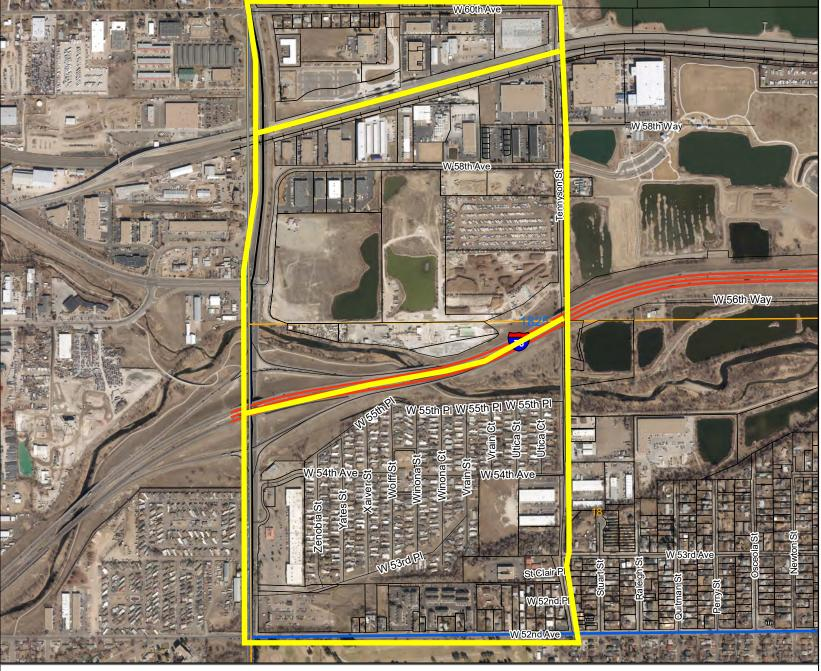
All Adams County Referral Agencies were notified of the request. As of writing this report, Staff has received 17 referral agency comments. No Referral Agencies have indicated concern with the proposed Square Lake Subarea Plan. Several Referral Agencies noted that they would like to comment on any proposed development within the Plan boundaries. All land use approvals will still need go through the noticing requirements for both the public and the referral agencies.

# **PC UPDATE**

This case was heard at the Planning Commission (PC) on January 13, 2022 and the PC adopted the Square Lake Subarea Plan and forwarded a recommendation of approval (7-0) with 3 findings-of-fact. The PC had minor questions on the proposed TOD on the RTD parcel, and no concerns were identified. The PC mostly expressed support for the collaboration between the City and the County and for the goals within the Plan.

There were a total of three members of the public who spoke during the hearing. One member of the public simply noted that they represented a property owner in the Central Area and Staff has addressed all of their concerns. The other two public comments were in reference to the proposed TOD on the RTD parcel. One member of the public lives along W. 60<sup>th</sup> Avenue and requested that the buildings be 2-story in height and the other member of the public noted that the single-family homes sit much higher than the RTD parcel, so the proposed height in the Plan would not have a significant impact on the views from the homes. Staff was able to address the questions/concerns and noted that

the plans shows in the Subarea Plan are on conceptual and any development on the site would need to go through land use approvals through the City of Arvada.				



**Square Lakes Plan Boundary** 

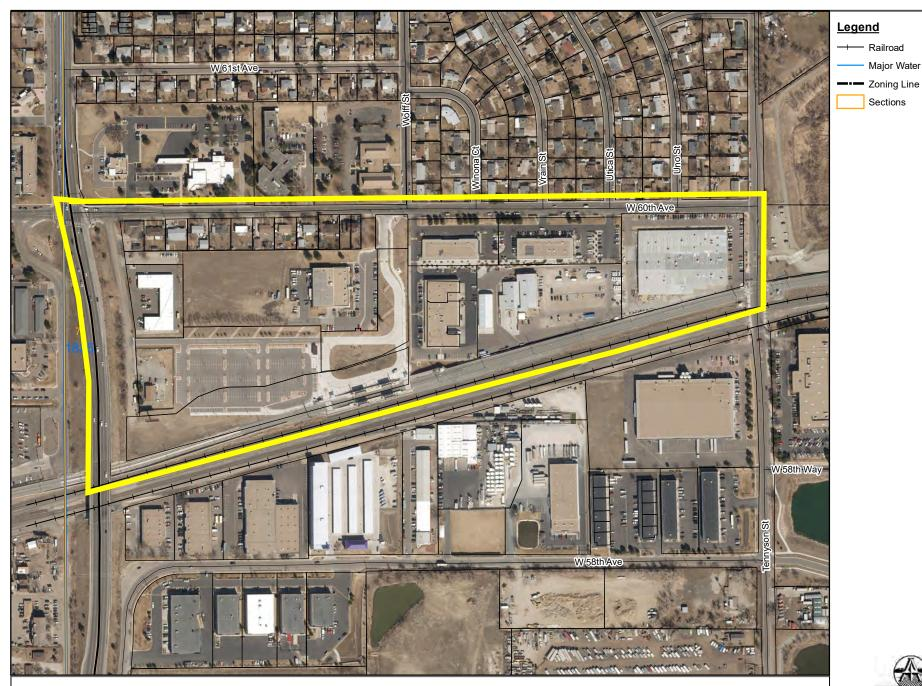


For display purposes only.



Major Water

Zoning Line
Sections



**Square Lakes Plan Boundary** G-Line Area





Major Water

Sections



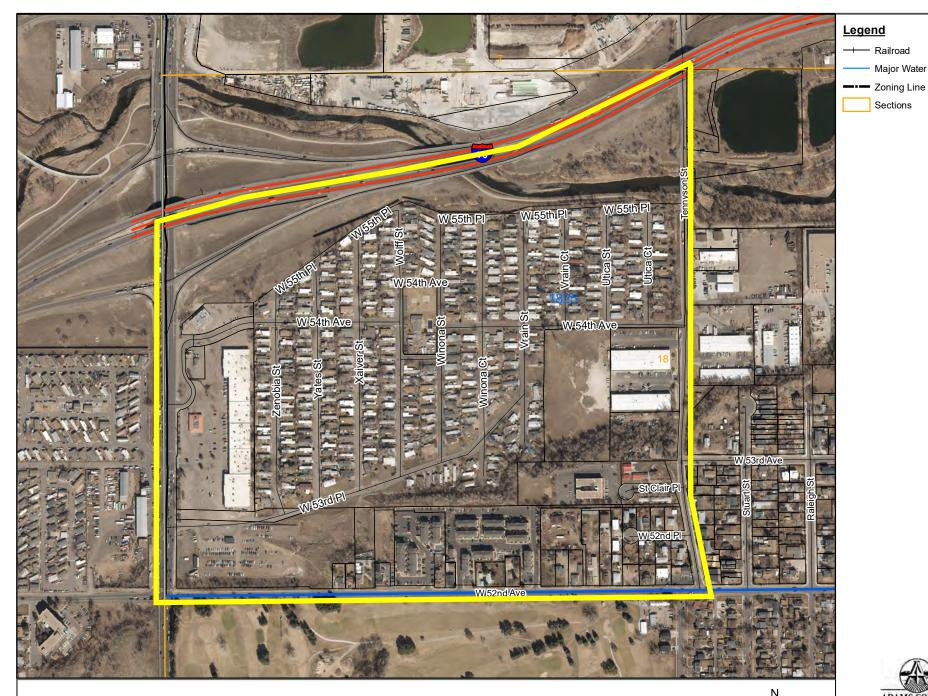
**Square Lakes Plan Boundary Central Area** 





---- Railroad

Major Water --- Zoning Line Sections



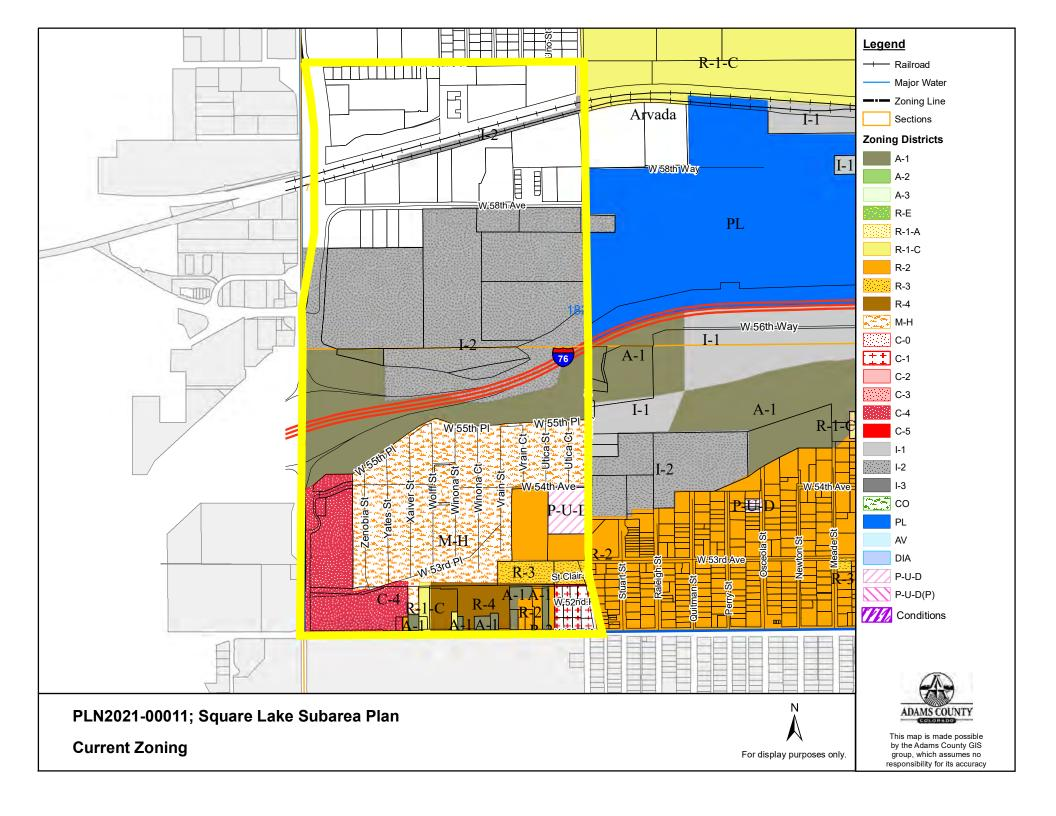
**Square Lakes Plan Boundary Southern Area** 

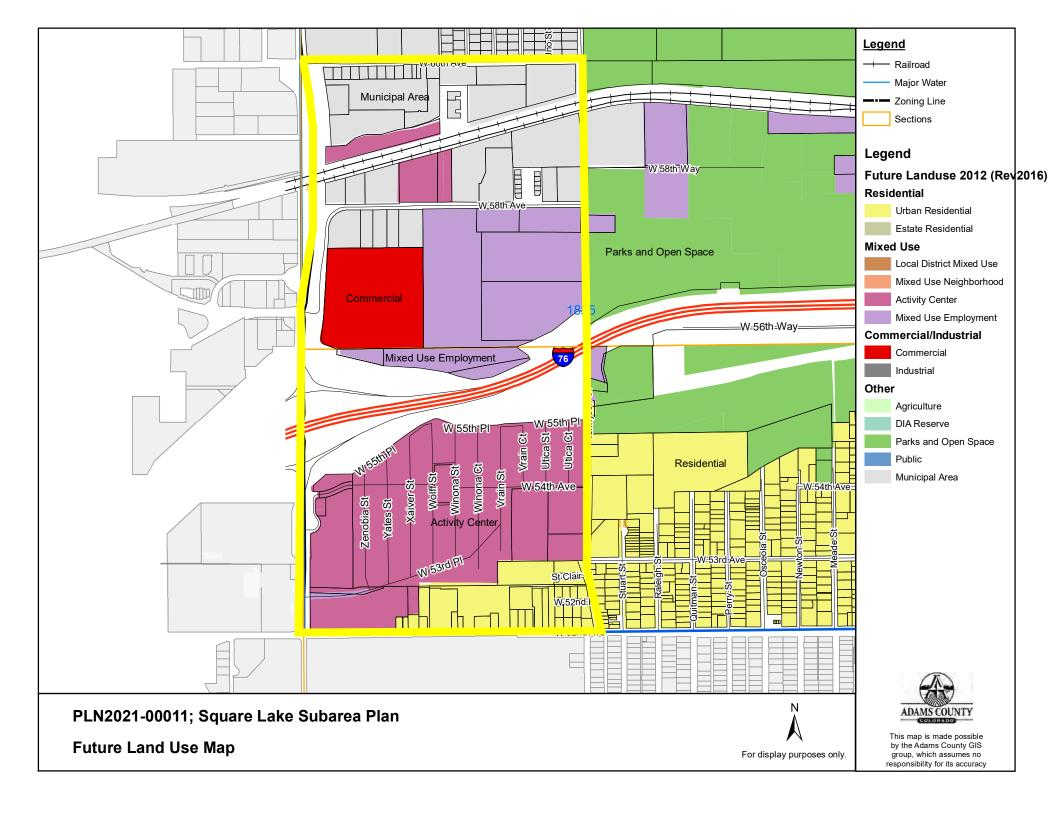





Major Water

Sections







# **ACKNOWLEDGMENTS**



**Alex Schatz** 

Brannan Sand and Gravel Plant 11

**Ben Kelly** 

**Drywall Partitions** 

**Bill Hillen** 

Homeowner

**Christine Howland** 

Homeowner

**David Kline** 

Homeowner

**Doug Magee** 

City of Arvada Planning

Commissioner

**Gene Baumgartner** 

**WANCO** 

**Gloria Rudden** 

**Property Owner** 

**Helen Miles** 

Berkeley Village Mobile

Home Resident

**Jamie Biesemeier-Wilkins** 

Biesemeier Industrial Park

**Jettie Krantz** 

Homeowner

Jim White

JFW Corp. Trucking and

Excavating

**Karen Rusan** 

Credit Union

**Laura Hartman** 

AAA Boat Camper RV

Storage

**Lee Norton** 

Mark VII Equipment Inc.

**Marc Bugard** 

Mathews Family LLC

**Matthew S. Hill** 

Homeowner

**Mike Fiore** 

**Property Owner** 

Mike Rudden

**Property Owner** 

**Moni Wilson** 

Grandma's Frozen Noodles

**Richard Perry** 

Homeowner/West Urban

Development Resources LLT

**Rick Hartley** 

RAH Enterprises Mountain

View Medical Supply

**Rita Tsalyuk** 

Berkeley Village Center

**Robert Wilson II** 

Industrial Chemical Corp.

**Roger Carter** 

Homeowner/Property

Owner

Roxy Vendena Sr.

**Scott Farrar** 

Homeowner

**Sharon McGalliard** 

Berkeley Village Mobile

Home Resident

Steve Larson

C&D Printing Inc.


**Thomas Murphy** 

· •

**Business Owner** 









# **Adams County**

Aaron Clark

Chris Chovan

Greg Labrie

Katie Keefe

Max Daffron

Miles Buescher

# **City of Arvada**

Adam Lind

Andy Stewart

Darin Delay

John Firouzi

# **Berkeley Sanitation Distict**

Sharon Whitehair

# Colorado Department of Transportation (CDOT)

JoAnn Mattson

Jordan Rudel

# Colorado Department of Public Health and Environment (CDPHE)

Andy Todd

# Mile High Flood District (MHFD)

**Brooke Seymour** 

Dan Hill

# Regional Transportation District (RTD)

Charlie Stanfield

**Chessy Brady** 



# **Adams County**

Layla Bajelan

Jen Rutter

Jenni Grafton Hall

Ryan Nalty

# **City of Arvada**

Patty McCartney

MIG, Inc.

N



Jay Renkens

Andy Rutz

Elly Schaefer

Lauren Oertel

**Evan Lanning** 

### Otak

Cliff Lind

Ann Nguyen







# **TABLE OF CONTENTS**

1	INTRODUCTION	01
2	COMMUNITY & STAKEHOLDER ENGAGEMENT	09
3	EXISTING CONDITIONS	17
4	RECOMMENDATIONS	33
5	PRIORITIES	49
6	CONCLUSION	61





# INTRODUCTION

Adams County and the City of Arvada have worked together to create a subarea plan that envisions future development and redevelopment opportunities, transportation and mobility improvements, and public realm enhancements within the Square Lake Subarea.

# **PURPOSE OF THE PLAN**

The Square Lake Subarea Plan envisions development, redevelopment, and revitalization opportunities to ensure this gateway into Adams County and the City of Arvada is thoughtfully planned. The Plan builds on a foundation that evaluated opportunities and constraints, existing land use, and existing transportation infrastructure. Context-sensitive recommendations in the Plan envision vibrant future land use, build upon community character, enhance quality of life, improve transportation and mobility infrastructure, identify opportunities for economic development, and propose enhanced open space and trail connections.

This introductory chapter sets the stage for recommendations and priorities that follow, providing key background information from related planning efforts, promoting an understanding of the subarea as a whole, and defining the three unique character areas within this eclectic planning area. It also provides the vision and guiding principles developed with community stakeholders through this planning process.

# RELATED PLANNING EFFORTS

Several adopted plans were referenced in the development of the Square Lake Subarea Plan, carrying forth existing recommendations and policy guidance that are relevant to this subarea. Readers of this plan are encouraged to read through the referenced plans in further detail, however, the following pages contain a brief summary of each plan's applicable guidance, as it pertains to the Square Lake Subarea.

Chapter 1: Introduction



### **ADAMS COUNTY:**

# Advancing Adams Comprehensive Plan

At the time of this Subarea Plan, an update to Adams County's Comprehensive Plan is also underway and scheduled for adoption in 2022. This Plan was done in coordination with that effort and the goals of the new Comprehensive Plan.

# Adams County Balanced Housing Plan (2018)

The Plan's vision statement of "A balance of housing for all types of families and people, at all stages of life and income levels," is reinforced through a detailed Housing Needs Assessment. Policies such as "Promote the preservation of the County's current housing stock," and recommendations around expanding resources, maintaining housing stock and decreasing the affordability gap are particularly applicable to the Southern Square Lake Character Area in this plan.

# Adams County Berkeley Neighborhood Plan (2008)

A plan developed by the Berkeley Neighborhood, along with Adams County, the Berkeley Neighborhood Plan points out where action is needed within the mixed-use neighborhood located in the southwest corner of Adams County, which includes the Southern Square Lake Character Area in this planning effort. Goals 1 through 5 of the plan all speak to an emphasis on maintaining land uses within the neighborhood, while promoting improvements to the visual appearance of the area, safety, and functionality of streets and public amenities, and improved transit opportunities.



# Adams County Clear Creek Corridor Master Plan (2018)

An amendment and update to the 2012 Open

Space, Parks, and Trails Master Plan, as well as the Comprehensive Plan, this plan serves as a guide to making improvements along the Clear Creak Corridor. The plan highlights basic safety, access, and stewardship needs, and promotes safer connections to and from the Ralston Creek Confluence and Gold Strike Park via Sheridan Boulevard and Tennyson Street.



# Imagine Adams County -Comprehensive Plan (2012)

In addition to the detailed Future Land Use map, Long Range Transportation map, and Open Space, Trails, and Parks Master Plan, which all provide guidance to the Square Lake Subarea, some of the Key

Goals for a More Sustainable and Resilient Adams County have great applicability in this plan. Those include: Protect the Health, Safety, and Welfare of Adam's County's Inhabitants; Promote Economic Vitality; and Protect the County's Natural Resources.



# Adams County Making Connections (2016)

The Plan summarizes recommendations from previous plans, studies, and reports and prioritizes strategic land and infrastructure investments, including within portions of the Square Lake

Subarea, which falls within the plan's "Triangle of Opportunity." Applicable guidance included in the 10 implementation-focused "Projects" within the plan consists of establishing a Complete Streets Policy/Standard, targeted improvements to sidewalks, parks and trails, an emphasis on affordable housing, and enhanced connections to the G-Line along Sheridan Boulevard to the Berkeley neighborhood, as well as along the Clear Creek Corridor.

### Southwest Adams County Framework Plan (2005)

The framework plan is an outline for future planning and redevelopment efforts in southwest Adams County. Included within the plan is an identification of capital needs, economic conditions and community needs, and within the Square Lake Subarea, it provides information about some of the issues and challenges within the unincorporated

areas within the County. The plan also identifies several environmental constraints in the area, including the Flammable Gas Overlay, landfills and floodplains that impact development potential for this subarea.


### **CITY OF ARVADA:**



# Arvada Clear Creek Corridor Plan (2019)

This plan provides Guiding Principles that are applicable to this subarea, such as

"Increase access to/through regional trails," and "Improve the overall health of the river corridor." The subarea was studied and evaluated through this process, and public input was gained on it as an opportunity site, however, specific recommendations for the area were not developed in the plan. The plan does emphasize enhancements and better connections to/from Gold Strike Park (along Tennyson Street and from G-Line Area).



# Arvada Comprehensive Plan (2014)

The Comprehensive Plan articulates a 20-year vision for Arvada that, "Arvada will be a great community, honoring its unique history, and small town feeling while directing appropriate changes to

create a distinctive, forward-looking future." Specific goals that apply to this subarea include, "Goal L-4: Promote mixed-use, transit-oriented development" (with a specific reference to adopted Plan guidance from the Arvada Station Area Framework Plan); "Goal ED-4: Redevelop and revitalize existing commercial and industrial areas;" and "Goal T-2: Strengthen the linkage between land use and transportation in Arvada."



# Arvada Transit Station Framework Plan (2007)

The framework plan includes detailed station area plans for three stations within Arvada, including the G-Line

Gold Strike Station (called the "Sheridan Station" in the plan). The station area within this subarea is identified as one of few industrial areas in Arvada and offers substantial employment opportunities. It envisions the area as a major employment center that is paired with a high intensity, transit-oriented employment/mixed-use district northwest of the station, an industrial district northeast and south of the station, and a commercial district at Ralston Road and Sheridan Boulevard.

# Imagine Arvada Parks, Trails and Open Space Master Plan (2016)

An update to the 2001 Master Plan, this plan's vision is to "Connect our Park, Open Space and Trail System with Green Spines." To achieve that vision citywide, the plan emphasizes expanding existing open space spines, providing connections for every resident with routes designed for active transportation, and improving ecological health of open space network and waterways. Within this subarea, connections north along Tennyson Street to the Clear Creek Trail and Ralston Creek Trail are recommended, as well as exploring connections to smaller, neighborhood parks, such as Tennyson Knolls Parks to and from the G-Line Station.

### ADAMS COUNTY/ CITY OF ARVADA:

### 2008 Major Drainageway Plan (MDP)

This Plan was completed by ICON Engineering, Inc. in partnership with Mile High Flood District. It proposed formalizing the "North Overflow" through the Square Lake Subarea, which is necessary to safely convey major flood flows.



# SUBAREA AND CHARACTER AREAS

The Square Lake Subarea is located partially within unincorporated Adams County and partially within the City of Arvada. The intersection of Sheridan Boulevard and 52nd Avenue marks the corner of Adams County, Jefferson County, and the City and County of Denver.

The site is well connected regionally due to the direct access to I-76, the RTD G-Line, and the Clear Creek Trail, but these assets also create barriers for north-south travel.

Due to these barriers and the varied existing conditions from north to south, the subarea was segmented into three character areas during this planning process, as identified below.

# **G-LINE AREA**

The G-Line area is wholly within the City of Arvada and contains the Gold Strike RTD Rail station. The area has limited direct access from the west, east, and south. Existing land uses consist of mostly light industrial, commercial, and surface parking, with some single-family residential along 60th Avenue.

### **CENTRAL AREA**

The Central Area is between the rail lines and I-76. This area has one main public road (58th Avenue) running through it. Existing land uses include heavy and light industrial and vacant land. It is largely within the Clear Creek floodway where it is mostly undevelopable, at present.

### **SOUTHERN AREA**

The Southern Area is separated from the rest of the Subarea by I-76 and contains a large amount of residential uses (within a manufactured housing neighborhood and on a plateau along 52nd Avenue), commercial, a node of light industrial, and vacant land. There is limited connectivity across this area due to a lack of multimodal facilities, public roadways, and steep topography.









# Clean Safety Commerce TOD Mixed-USE Growing Residence Attractive Potential Affordable Activation Potential Development Development Home Revitalization Suburban Functional Better Industrial Community Better Beautiful Develop Clean Density Neighborhood

# **COMMUNITY VISION**

The community's vision for the Square Lake Subarea recognizes existing assets such as local businesses, industrial uses, neighborhoods, affordability, and community. At the same, the public identified the potential for improvement within the subarea such as opportunities for improved safety, increased density, economic development, revitalization, cleanup, and activation. This Plan aims to create new community destinations and amenities while preserving, enhancing, and better connecting the places that give the Square Lake Subarea its unique character today.

The visioning word cloud above was generated in the first Public Open House and followup online survey.

Chapter 1: Introduction

# **GUIDING PRINCIPLES**

These Guiding Principles were developed through community input and then refined by the Stakeholder Advisory Committee to serve as a guide for the recommendations that were developed throughout the rest of the planning process.



IMPROVE AND
LEVERAGE TRANSIT
ACCESS



PROTECT AND BEAUTIFY NATURAL ASSETS



REVITALIZE
NEIGHBORHOODS
WHILE PRESERVING
AFFORDABILITY



PROVIDE
OPPORTUNITIES FOR
BUSINESS RETENTION
& ENHANCEMENT



MAINTAIN A DIVERSE MIX OF USES



CONNECT SAFELY TO ADJACENT AMENITIES & NEIGHBORHOODS









# COMMUNITY & STAKEHOLDER ENGAGEMENT

The project team worked to encourage and promote broad, meaningful input, and sustained participation throughout the planning process through continued outreach to residents, businesses, property owners, and other interested community members.

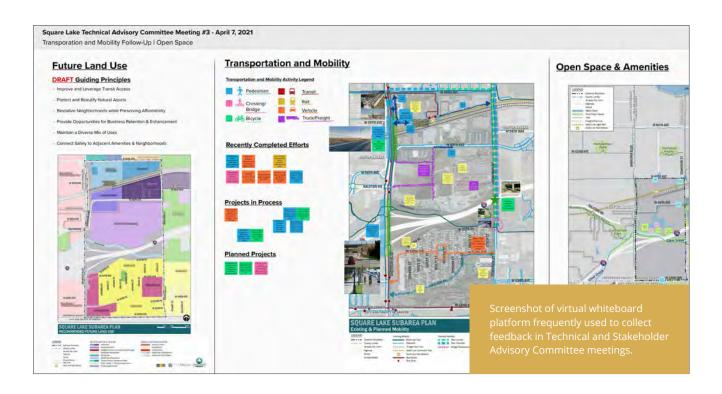
# **ENGAGEMENT SUMMARY**

This planning process took place amidst varying restrictions related to the COVID-19 pandemic. The project team leveraged experience with high-tech and virtual platforms to engage with stakeholders in a time when they are paying extra attention to their local surroundings. Special attention went into promotion and outreach to community members who may not have easy access to a computer or experience in a virtual meeting setting. A combination of tools were used to keep virtual meetings and outreach inviting and engaging. The virtual engagement had an added benefit of convenience for people to participate without travel to and from the comfort of their own homes or workplaces.

Two outdoor public open houses were able to be conducted as the pandemic risk and restrictions were reduced over time. These meetings provided opportunities to have meaningful conversations with stakeholders of the subarea and reach new community members who had not yet been engaged in the process.

The project team provided Spanish translation of outreach and engagement materials, and offered interpreters for meetings and events, as needed.

Ultimately, the community, the Stakeholder Advisory Committee and the Technical Advisory Committee played extremely valuable roles throughout the planning process, helping to shape recommendations that should serve Adams County and the City of Arvada well for decades to come.



# **TECHNICAL ADVISORY COMMITTEE**

The Technical Advisory Committee (TAC) assembled for this effort included representatives from a number of departments at the City of Arvada and Adams County, as well as staff from the Colorado Department of Transportation (CDOT), the Regional Transportation District (RTD), the Mile High Flood District (MHFD), and the Berkeley Water and Sanitation District. The TAC met five times throughout the planning process, including a hybrid site tour that included a virtual and in-person option. All other meetings of the group were convened online due to restrictions and safety precautions related to the COVID-19 pandemic.

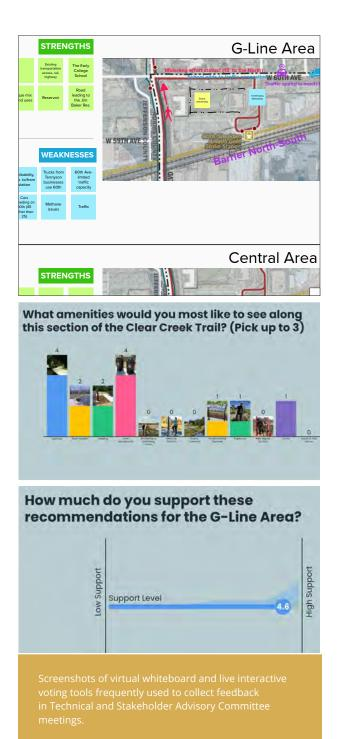
Coordination with the TAC was essential to ensure that the Subarea Plan acknowledged and built upon recent efforts and upcoming plans and projects in and near the planning area. The TAC participated in brainstorming efforts related to identifying the best solutions to address issues and concerns raised by stakeholders and the broader community. The TAC also provided critical feedback on analysis and interim deliverables throughout the planning process, as well as the draft and final Subarea Plan.

#### STAKEHOLDER COMMITTEE

The Stakeholder Advisory Committee (SAC) for the Subarea Plan effort included 32 members comprised of residents, property owners, and business owners in and near the subarea. The SAC convened five times throughout the planning process and played a variety of critical roles that contributed to the recommendations included in the final Subarea Plan. These roles included:

- Serving as the "eyes and ears" on the ground to contribute to the project team's understanding of the area and the interests of existing residents, businesses, employees, and property owners;
- Providing insight into a tactical way of bridging the past, present, and future of the subarea and ensuring that the Plan's recommendations build on area assets while addressing the most pressing issues and concerns;
- Ensuring that the recommendations in the Plan reflect the unique character of the Square Lake Subarea;
- Reviewing and discussing key issues and opportunities related to topics including land use, transportation, parks and open space, flooding and other environmental concerns, and placemaking; and
- Providing important feedback on interim deliverables and the draft Subarea Plan to ensure it accurately reflects stakeholder and community input gathered throughout the planning process.

Although many SAC members attended one or both outdoor community events held during the summer of 2021, all of the SAC meetings were convened virtually throughout the planning process due to restrictions and safety precautions related to the COVID-19 pandemic.



#### **COMMUNITY OUTREACH**

The project team hosted three Public Open Houses during the planning process using both virtual and in-person formats. Public Open House #1 introduced the project and established a project vision. Public Open House #2 sought feedback on draft recommendations before delving into the strategies to implement them. Public Open House #3 presented the priority recommendations and solicited feedback.

# COMMUNITY OPEN HOUSE #1/ ONLINE COMMUNITY SURVEY

Due to health and safety protocols associated with the COVID-19 pandemic, the first Community Open House was conducted as an online meeting on February 9, 2021. In order to provide additional opportunities for community participation, a Square Lake Subarea Plan virtual open house was created to gather input related to the community's vision for this area and identify what improvements are needed. The virtual open house took the form of an online survey with embedded educational/instructional videos recorded by the project team. The virtual open house was promoted via social media, mailers, e-newsletters, and on the project website.

This survey went live immediately following the Community Open House on February 9th, and closed in late April 2021. A total of 72 responses were collected with a 65% average completion

rate. A total of 235 open-ended comments were received and provided to the project team and project committees to inform recommendation development and decision-making.

Square Lake Subarea Plan - Virtual Community Open House #1

Station #4 G-Line Area



Screenshot of informational video



# **Community Survey Results**

#### Which ways do you use this subarea?

71% live within or near the subarea

41% use the Clear Creek Trail 24% shop within the subarea

# What destinations and community amenities are needed in/near this subarea?

Transportation
Amenities:

Sidewalks

lanes

Trails

Protected bike

Transit connections

Cleaned up Clear

Better roads for

Safe bus stops

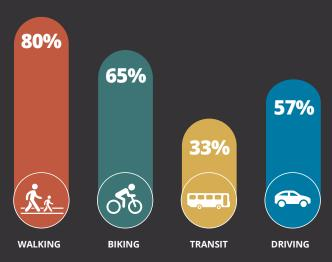
Creek Trail

trucking

#### **Destinations:**

- Restaurants
- Shopping/retail
- Gas station
- Parks, open space
- Entertainment
- Breweries
- Gym
- Recreation center
- Childcare facility
- Medical services
- Supermarket
- Dog park
- Archery park

## How would you like to move around this area?



80% of respondents indicated that they would like to walk around the subarea. This is an interesting result given the somewhat minimal amount of pedestrian facilities, let alone safe and comfortable facilities. Second to walking was biking with 65% of respondents. These two responses, in addition to the high Clear Creek trail user response rate, indicates that community members likely desire better bike and pedestrian connections to and from the trail.

### What are the greatest assets and most needed improvements in each character area?

#### **G-Line Area:**

- Community Assets:
   Gold Strike station, access to station from 60th Avenue
- Needed Improvements: access to station from other directions, surface parking

#### **Central Area:**

- Community Assets: Clear creek trail corridor, detention ponds
- Needed Improvements: vacant areas between 58th Avenue and I-76, Ralston Road/Sheridan Boulevard intersection

#### Southern Area:

 Both Assets and Needed Improvements: commercial along Sheridan, Clear Creek corridor



#### **COMMUNITY OPEN HOUSE #2**

At the second community open house, members of the public were invited to join the project team in-person, outdoors at Clear Creek Valley Park. It was held on June 23, 2021. The focus of the open house was to get feedback about draft recommendations before assembling the draft Subarea Plan. Attendees of the open house included residents, employees, and business owners from across the subarea.

Stations at the open house included a project overview, information about environmental conditions and the floodplain, future land use scenarios, catalytic site opportunities, potential transportation and mobility improvements, connections to nearby open space, and possibilities for new Clear Creek trail amenities.

Major takeaways from community feedback at the second open house included:

- A desire to maintain existing land uses including light and heavy industrial
- Preference for multifamily TOD development over mixed-use due to the limited visibility of that site
- Preference for neighborhood-serving uses such as a park or community garden on vacant land in the southern area
- Need for better connections to Sheridan Boulevard and to the commuter rail station
- Personal safety and security issues throughout the subarea
- Desire for lighting, trash receptacles, and seating along the Clear Creek Trail

#### **COMMUNITY OPEN HOUSE #3**

The third community open house took place inperson, outdoors as a booth at the Arvada Days Festival in Clear Creek Valley Park on August 21, 2021. The project team was able to have conversations with about 75 community members including residents, local business owners, and frequent visitors to the subarea.

This open house included the same informational stations about the project, floodplain, and environment as the second open house, but also included priority recommendations for participants to react to. The community expressed broad support for the Plan and priority recommendations, including streetscape improvements, TOD development, mixed-use along Sheridan Boulevard, improved access to the Gold Strike Station, underpass and intersection improvements, and cleanup/amenitization of the Clear Creek trail.







Chapter 2: Community & Stakeholder Engagement





## **EXISTING CONDITIONS**

Each of the three character areas within the Square Lake Subarea has distinct land uses, transportation assets and barriers, and community character. The subarea serves an important role both locally and regionally with local businesses, affordable housing options, environmental considerations, and major transportation infrastructure.

#### **OVERVIEW**

This chapter provides a detailed review of the existing physical and regulatory conditions within the Square Lake Subarea including:

- Existing Land Use
- Built Form
- Transportation and Connectivity
- Infrastructure
- Environmental Conditions

An analysis of strengths, weaknesses, opportunities and threats was done during the planning process through community and stakeholder feedback and an in-person walking tour of the subarea.

Overall, the Square Lake Subarea provides a unique mix of uses and valuable assets to both

the City of Arvada and Adams County. The existing land uses provide important jobs and housing, despite not being seamlessly connected to each other or at a density to truly leverage the high capacity transit. Built form is also varied based on use, and is primarily functional in design. Transportation infrastructure in the subarea provides some internal barriers, yet includes multiple regional connections for various modes of travel. The environmental conditions within the subarea are significant, including major floodway/ floodplain coverage, historic landfills, a flammable gas overlay, and significant topographical changes. The subarea has a strong existing community of residents, employees, and business owners who have a great appreciation for the subarea's existing assets and the community character.

**Chapter 3: Existing Conditions** 



#### **EXISTING LAND USE**

In an already developed area like the Square Lake Subarea, it is especially important to understand the existing land use patterns. It is critical to envisioning a future that builds on existing assets and facilitates more desirable adjacencies and transitions.

#### **RESIDENTIAL**

The southern portion of the subarea is predominantly residential. It includes single-family detached and multi-family residential along 52nd Avenue, 52nd Place, and St. Clair Place, as well as the Berkeley Village Mobile Home Park from West 53rd Place north to I-76 and the Clear Creek Trail. A row of single-family homes and duplexes also exists along 60th Avenue.

#### COMMERCIAL

South of I-76, commerical areas include a range of permanent and temporary retail uses, as well as several service-oriented businesses. North of I-76, the commercial is primarily a mix of services and commercial offices.

#### **INDUSTRIAL**

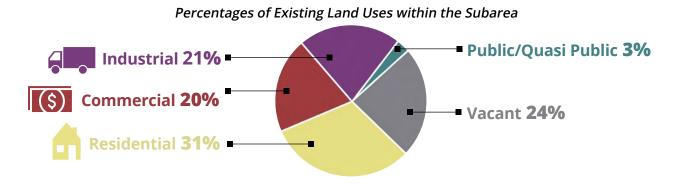
Industrial uses in the subarea are primarily along Tennyson north of I-76 and along the Clear Creek Corridor. These uses include manufacturing/ production, warehousing, and distribution facilities with the most intense examples between I-76 and the rail line.

#### **PUBLIC/QUASI PUBLIC**

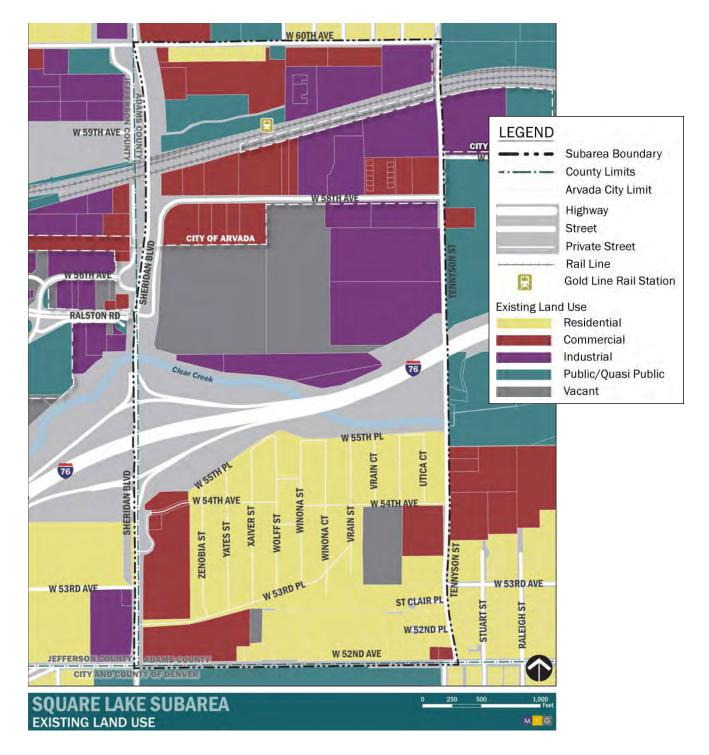
Public/Quasi Public land uses currently occur at the 60th and Sheridan Arvada Gold Strike Station Park-n-Ride and associated entrance from West 60th Avenue. The Park-n-Ride facility includes a raised station platform, large parking area, bus transfer area, access drives, and drainage areas.

#### **VACANT**

A large portion of the Central Area is currently vacant, along with two smaller parcels within the Southern Area.



**Chapter 3: Existing Conditions** 



Chapter 3: Existing Conditions

#### **BUILT FORM**

Comprised of three distinct character areas, the built form of the subarea varies greatly in scale, building type, and topography across a relatively small geographic area. There is variety in built form that, when coupled with the natural and man-made barriers, it lacks cohesion across the subarea. Understanding the existing context, and acknowledging its strengths and opportunities, is critical to ensuring that as the vision for the Square Lake Subarea is being realized, it allows the character areas to retain their unique identities, as desired, while more intentionally complementing each other.






#### **G-LINE AREA**

Defined largely by RTD's Gold Strike Station and the corresponding rail line, the character area has a roughly 30' grade change from 60th Avenue down to the rail line, which can contribute to the station seeming hidden from the perimeter roadways. The topography change and lack of adequate sidewalk facilities make walking around the character area challenging.

Buildings across the area maintain a 1-2 story building height but vary greatly in type and use. Residential buildings - primarily single-family, ranch style homes - are located along the western half of 60th Avenue, and most have front-loaded garages. Light industrial and commercial uses in the area are typically large footprint facilities that are set back from the street 80' or more, contributing to a more campus-like appearance. The Credit Union building is an exception to this characteristic, as it anchors an otherwise residential block face at the corner of 60th Avenue and Sheridan Boulevard.



Chapter 3: Existing Conditions



Chapter 3: Existing Conditions



#### **CENTRAL AREA**

The Central Area's composition of primarily commercial and heavy and light industrial land uses lends itself to a character defined by 1-2 story, large footprint buildings that are organized around needed parking, storage, circulation, and loading. Buildings on the east and west sides of the area orient themselves internally and are set back 80' or more from the frontages along Sheridan Boulevard and Tennyson Street.

The topography in this character area slopes down more gently north to south. While Sheridan Boulevard, Tennyson Street, the rail line and Clear Creek generally meet the rest of the area at-grade, the middle of the area has notable depressions that are impacted by the floodplain and landfill.





Chapter 3: Existing Conditions

#### **SOUTHERN AREA**

From a built form perspective, the Southern Area is the most diverse of the character areas, due largely to the variety of land uses across it. Most of the land area is made up of the Berkeley Village Mobile Home community, which has a single-story character with homes sited on narrow lots. The building frontage along Sheridan Boulevard is a 1-2 story commercial strip center-style development, with an expansive surface parking located between the buildings and the street. There is one recently developed retail building infilling that parking

lot. Along Tennyson Street, the light industrial uses occupy single-story warehouse buildings.

The southeast portion of the area, along 52nd Avenue and Tennyson Street, is up on a plateau that physically and visually isolates it from the rest of the character area. The built form here is made up of 1-2 story single family homes along 52nd Avenue and part of Tennyson Street, as well as some 2-3 story multifamily residential buildings set back from 52nd Avenue. A single-story commercial node occupies the corner of 52nd Avenue and Tennyson Street, set back from the street and fronted by surface parking.



**Chapter 3: Existing Conditions** 

#### TRANSPORTATION AND CONNECTIVITY

#### **OVERVIEW**

The Square Lake Subarea is well connected to regional transportation infrastructure options. These options provide excellent diversity in transportation choices including I-76, the G-Line Commuter Rail, and the Clear Creek Trail. However, these regional transportation facilities create barriers to internal or local connectivity. The subarea lacks internal north/south connectivity options, relying on the perimeter roads to provide all modes of local transportation. East/west connectivity within the study area is also very limited internally, with West 58th Avenue being the only clear connection. Perimeter roads provide the primary east/west connectivity, as well.



Undersized sidewalk on 60th Avenue.

#### WALKING

The subarea currently offers a variety of experiences for pedestrians. New sidewalks built to access the Gold Strike Station and the Clear Creek Trail are examples of the area's best facilities. Sheridan Boulevard offers consistent sidewalks and crossing treatments that provide a minimum level of safety, paired with an experience of being too close and largely unprotected from fast moving vehicles.

Tennyson offers a patchwork of pedestrian facilities ranging from a small shoulder in the roadway to detached sidewalks.

On the south end of the subarea, West 52nd Avenue has an adequate sidewalk on the north side of the street. On the south side of 52nd Avenue there is a short sidewalk from Sheridan Boulevard to a bus stop, but there is another bus stop near Tennyson Street without sidewalk access.

On the north end of the subarea, West 60th Avenue offers sidewalks of varying widths, but most of this section includes small attached sidewalks with roll curbs.

Internally, sidewalks are primarily found along newer development on West 58th Avenue and the access drive to the Gold Strike Station. Adams County and the City of Arvada have projects planned or in progress to upgrade some of the pedestrian facilities on Tennyson Street and West 60th Avenue. The extent of these planned improvements is shown on the Existing and Planned Mobility diagram on the following page.



Chapter 3: Existing Conditions

#### **BIKING**

The biking facilities and experiences within the Square Lake Subarea need significant improvement. Other than the Clear Creek Trail and a narrow unprotected striped bike lane on West 52nd Avenue, bicyclists are required to ride with automotive traffic or on sidewalks that might not offer enough width for bicyclists and pedestrians to safely pass. The planned and inprogress projects by Adams County and Arvada will provide bicycle facilities on Tennyson Street north of Clear Creek and on West 60th Avenue from Tennyson Street to the Gold Strike Station entrance. Improving the Tennyson Street bridge over Clear Creek is another planned project, and the new bridge will provide much needed connectivity from the north to the Clear Creek Trail on the south side of the bridge.

#### **RIDING TRANSIT**

The Gold Strike Station is an important transportation asset for the Square Lake Subarea. Due to limited connectivity to the south, pedestrians and bicyclists are most likely to be commuting to the north side of the commuter and freight rail right-of-way. People seeking transit that are south of the rail and I-76 are served by the RTD 51 bus route that travels north/south on Sheridan Boulevard, with a stop at the Gold Strike Station. Due to absent or poor-quality facilities, bicyclists and pedestrians are less likely to access the station from the south. The planned improvements for biking and walking on Tennyson Street will provide better access to the station from the south, but the minimum travel distance

of nearly a mile from the closest residence in Berkeley Village reduces the likelihood of significant use. The south end of the subarea also has three stops on both sides of West 52nd Avenue for the RTD 52 bus. This route extends west to Arvada and southeast to Downtown Denver and ends at Alameda Station.

#### **DRIVING**

Motor vehicles are the primary form of transportation in and around the Square Lake Subarea. The roads surrounding the study area are engineered to prioritize automobile and large vehicle use and offer excellent connectivity to regional routes facilitating travel in all directions. Driving within the subarea is limited by the same three barriers that affect all modes of north/ south travel; the rail corridor, Clear Creek, and I-76. Considering the light industrial character often found in the area, heavy truck traffic can be expected. This is especially true on Sheridan Boulevard, but also common on Tennyson Street. The intersection of Sheridan Boulevard (Colorado Highway 95) and I-76 is a major interchange with north and south on/off ramps with signalized intersections. Sheridan Boulevard below I-76 contains a total of three northbound lanes and four southbound lanes, making it larger than the interstate above. This suggests the importance of Sheridan as a north/south connection, and the likelihood that I-76 is the primary connection point in the area for many drivers.

#### **ACCESSIBILITY AND SAFETY**

The Square Lake Subarea offers challenges to accessibility due to man-made landforms associated with regional transportation infrastructure as well as natural topography. The area most impacted by man-made landforms is Sheridan Boulevard where it is raised over the rail right-of-way near the Gold Strike Station. This requires a less direct accessible route, especially for anyone traveling south on Sheridan. There are also steep slopes due to natural landforms near the southern end of the subarea. These landforms create steep sections of the sidewalks along West 52nd Avenue and Tennyson Street that are difficult for people with mobility issues to navigate.

There are several safety issues associated with the transportation system around the Square Lake Subarea. The east side of the intersection at Ralston Road and Sheridan Boulevard present problems for large vehicles trying to turn from Ralston Road onto Sheridan Boulevard. The primary issue is stacking room, and clear definition for left turn, straight, and right turn lanes. The condition of the roadway is also a concern.

The lack of sidewalks or bike facilities on Tennyson Street, and especially the bridge over Clear Creek, are significant safety concerns. Planned projects aim to address these concerns. The long distance with minimal intersections on West 52nd Avenue encourages excessive speeds, and stray golf balls from Willis Case Golf Course are another safety concern.

The design of the sidewalks along Sheridan through the I-76 interchange are also a significant concern. The location of crossings at each of the free-right (non-signalized) turn lanes combined with high vehicular speeds entering and exiting the interstate can combine to create dangerous pedestrian crossings. If these crossings are used by bicyclists, then the danger is compounded by the speed at which the bike is moving. These crossings and the entirety of the bike/pedestrian facilities along Sheridan would benefit from improvements focused on safety.





Chapter 3: Existing Conditions

#### **ENVIRONMENTAL FACTORS**

#### **FLOOD ZONES**

#### 100 Year Floodway

A "regulatory floodway" is the portion of a river channel and the adjacent land area needed to discharge the base flood without increasing the water surface elevation more than a designated height. Adams County and the City of Arvada place restrictions on development and uses within the regulatory floodway. Future development must be engineered so that it does not cause any rise in the water surface elevation of the base flood. The 100 year floodway impacts a large portion of the Central Area.

#### 100 Year Floodplain

A floodplain use permit must be must be obtained for any manmade activity proposed within the 100-year floodplain, regardless of increases or decreases in excess of 0.3 feet. The 100 year floodplain impacts a significant portion of the Central Area and a corner of the Southern Area.

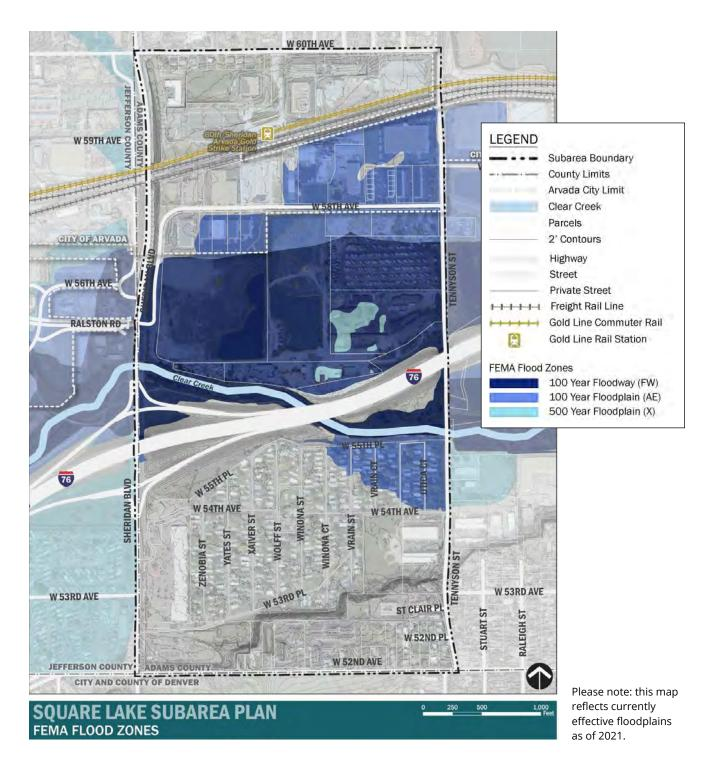
#### 500 Year Floodplain

There are no floodplain-related requirements in this area, but property owners in the 500 Year Floodplain can choose to have flood insurance.



#### MILE HIGH FLOOD DISTRICT

The Mile High Flood District (MHFD) completed the Major Drainageway Plan (MDP) in 2008, which proposed an overflow channel to mitigate flood impacts in this area. MHFD completed an updated Flood Hazard Area Delineation (FHAD) for Clear Creek in November 2021 to update the flood mapping in partnership with Adams County, the City of Arvada, and multiple other communities. Mapping is available from the MHFD website at http://www.mhfd.org. The Colorado Water Conservation Board (CWCB) should have state designation of the study within 3 to 4 months. At that point local governments (i.e. Arvada and Adams County) will regulate to the more restrictive floodplain between FHAD and effective mapping until FEMA's Physical Map Revision (PMR) is complete, which should take 2-4 years. The MHFD is currently working through the schedule for when they will revisit the MDP with newer, lower flows. Even with the lower flows, there are still significant challenges at Sheridan Boulevard and downstream. The overflow channel proposed in the previous MDP will remain, but even when optimized based on lower flows it is not anticipated to result in a large decrease in the footprint.



Chapter 3: Existing Conditions

#### FLAMMABLE GAS OVERLAY

The Flammable Gas Overlay (FGO) is a zoning district overlay within Chapter 3 - Zone District Regulations of the Adams County Development Standards and Regulations. The purpose of the overlay is to establish reasonable and uniform limitations, safeguards, and controls over uses of land designated as and/or adjacent to (within 1,000 feet) an operating or former solid waste disposal site. Berkeley Village Mobile Home Park is explicitly identified within the boundaries of a known flammable gas hazard area due to two on-site historic solid waste landfills (discussed in more detail later in this section). As such, (re) development within the FGO has the potential for significant costs and will have to follow the requirements outlined in the zoning district overlay including:

- Obtaining any and all required building and/or construction permits
- Conducting a flammable gas investigation prior to site improvements or new construction
- Designing and installing a flammable gas control system
- Complying with stated safety requirements during construction
- Ensuring post-construction operations and maintenance for existing and new flammable gas control systems



The zoning requirements for proposed new developments or redevelopments are very clear regarding the review responsibilities of Tri-County Health Department, the applicable Fire District, Adams County Community and Economic Development Department, and the Colorado Department of Public Health and Environment. No new residential zoning shall be considered or approved unless the property owner demonstrates flammable gas is not present, and there is no potential for flammable gas to build up to explosive levels.

#### HISTORIC LANDFILLS

As is often the case, lowland or flood prone areas along rivers and creeks have historically been used for legal (and often illegal) land filling. In Colorado, particularly along Clear Creek in the subarea, sand and gravel mining operations have created even more attractive "holes to fill" leading local and state governments to grant permits, post-mining operations, for landfills. The map on this page shows several historic landfills in orange within and near the Square Lake Subarea. Based on a records review, these landfills operated



Chapter 3: Existing Conditions

from the 1950s to as late as the late 1990s. The majority of them were permitted to receive inert fill (typically construction debris); however, at least two were permitted to receive solid waste (the two on which Berkeley Village was constructed and which comprise the FGO described above).

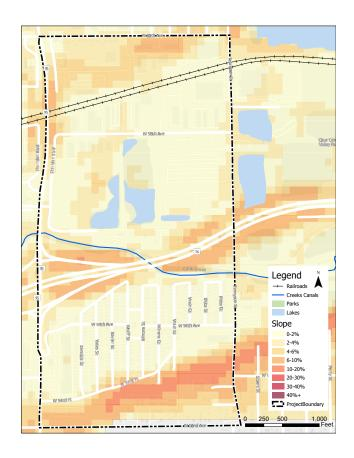
Solid waste landfills often produce landfill gas (methane and other dangerous gases) and contaminated leachate, which can impact surface water. Without an effective cap and active or passive landfill gas recovery or venting systems, landfill gas is left to find the path of least resistance and vent into the atmosphere or through the foundations of buildings. Another challenge of building on a former landfill that has been reported by current property owners within the subarea is subsidence caused by poorly placed and compacted fill. In addition, poor and inconsistent soils or larger buried debris can make excavation and installing utilities or parking lots/ structures particularly challenging often requiring over-excavating, disposing of the substandard materials, and importing and placing more suitable soils and/or aggregates.

# NATURAL RESOURCE CONSERVATION OVERLAY DISTRICT

This overlay district is applied to important wildlife habitat areas, designated floodplains, riparian, and wetland areas. Development within this overlay is reduced based on the presence of valuable resources. The specific amount of the reduced development is set by factors in the Adams County Development Standards and Regulations. These factors, multiplied by the amount of property occupied by each resource, are used to define a reduced area to be applied in the maximum density calculations. Transfer of development rights from areas within this zoning overlay could potentially be used to offset any loss in property development value resulting from the presence of valuable resources. Adams County is currently working on an incentive policy that could incentivize development within this overlay.

#### **TOPOGRAPHY**

The topography of the Square Lake Subarea is primarily defined by landforms created by Clear Creek, and more recent man-made structures. Most of the subarea, from the railroad tracks to the north and West 53rd Place to the south, is located within the historic floodway of Clear Creek. North of the railroad tracks and south of West 53rd Place is a transition to a dry terrace overlooking the extents of the natural waterway. Evidence of this landform can still be seen today after extensive development, but man-made features are equally dramatic within today's landscape. The raised I-76 roadway is bounded by steep slopes and cuts across the subarea just below the center. Sheridan Boulevard is raised over the railroad tracks, which also creates a significant topographic form. Both of these manmade structures in the historic floodway impact modern stormwater and floodplain characteristics.



Chapter 3: Existing Conditions





## RECOMMENDATIONS

Successful revitalization and redevelopment of any subarea cannot be achieved by a single streetscape design, open space improvement, or catalytic redevelopment alone, but rather by a series of efforts over time that increase vibrancy through a complementary mix of uses, better connect land uses through safe transportation connections, and remediate environmental hazards for current and future users of the subarea.

#### **OVERVIEW**

This chapter provides overarching recommendations for the subarea including:

- Future Land Use
- Complete Streets
- Parks and Open Space Connections
- · Environmental Mitigation

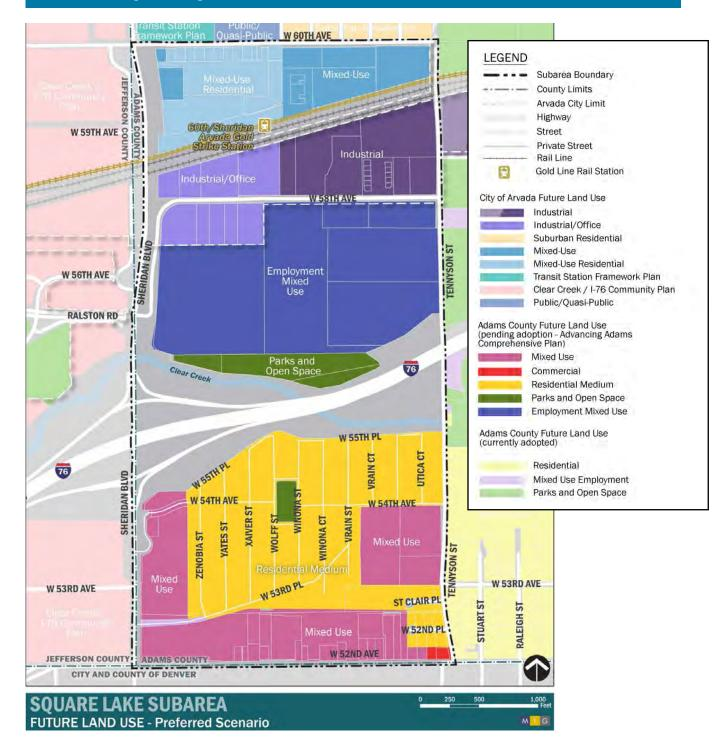
Future land use in the subarea is envisioned to maintain existing affordable housing options and local businesses while increasing density and adding vibrancy through increased vertical and horizontal mixed-use development where feasible. Recommendations for enhanced transportation connections utilize a

complete streets approach, with the goal of more safely connecting residents and employees both internally within neighborhoods and employment areas, and to major destinations such as the G-Line station and the Clear Creek Trail.

Parks and open space recommendations are focused around improved connections to the many high-quality parks and open space assets near the study area. Specific improvements to the Clear Creek Trail are included as a priority in Chapter 5. Lastly, best practice recommendations for environmental mitigation are intended to improve public health, safety, and development potential within the subarea.

#### **HOW FUTURE LAND USE RELATES TO ZONING**

Future land use is a planning tool, rather than a regulatory tool. It captures the community's vision for land use in an area if it were to redevelop. Once adopted into a Plan, it enables property owners to seek zoning or entitlement changes that align with this vision, if desired.



Chapter 4: Recommendations

#### **FUTURE LAND USE**

The Future Land Use Map describes the community's envisioned future for redevelopment in the subarea if new development or redevelopment occurs over the life of the Subarea Plan.

#### **RESIDENTIAL MEDIUM**

The Berkeley Village Mobile Home Park and mixed residential areas along St. Clair Place and 52nd Place are designated as Residential Medium. The intent is to support the existing development in the area and facilitate compatible infill and redevelopment moving forward.



#### **COMMERCIAL**

The southeast corner of the subarea beginning at the intersection of West 52nd Avenue and Tennyson Street and extending west one parcel is designated as commercial. The intent is to support existing neighborhood-serving commercial at and near this intersection.



#### **PARKS AND OPEN SPACE**

There are two primary areas designated as Parks and Open Space in the Preferred Scenario. These include the central park-like amenity along 54th Avenue in the Berkeley Village Mobile Home Park and a liner greenway amenity envisioned along the north side of Clear Creek north of I-76.



#### **INDUSTRIAL**

A handful of parcels abutting the rail corridor are designated as industrial. The intent is to support these existing uses as valuable industrial businesses and properties within Arvada.



Chapter 4: Recommendations

MIXED-USE RESIDENTIAL - The Mixed-Use Residential area designated north and west of the 60th and Sheridan Arvada Gold Strike Station is intended to promote higher intensity residential neighborhoods that may also include retail, offices, and light trade. Residential housing types can range from single-family residences to apartments, condominiums, and live-work units.







**MIXED-USE (NORTH) -** The Mixed-Use designation along 60th Avenue between the Park-n-Ride and Tennyson Street is intended to promote a range of uses, including retail, office, light industrial, live-work, and medium and higher density residential. This designation should be predominantly non-residential, but higher intensity housing is appropriate.







**INDUSTRIAL/OFFICE** - The area along the western portion of 58th Avenue is designated as Industrial/ Office. The City of Arvada describes this land use as encouraging industrial and office uses that will minimally affect surrounding properties. Outdoor storage is limited, and supporting uses may include retail, open space, and recreation.







Chapter 4: Recommendations

**EMPLOYMENT MIXED-USE** - The Employment Mixed-Use designation between I-76 and 58th Avenue is intended to include a mixture of employment uses, including offices, and flex space with clean, indoor manufacturing, distribution, warehousing, and airport and technology uses.







**MIXED-USE (SOUTH) -** The Mixed-Use area south of I-76 is in unincorporated Adams County along Sheridan Boulevard, much of 52nd Avenue and a large pocket along Tennyson Street. This Mixed-Use designation envisions a mix of medium to higher intensity residential development along with neighborhood and destination retail, restaurants, and services.







#### **COMPLETE STREETS**

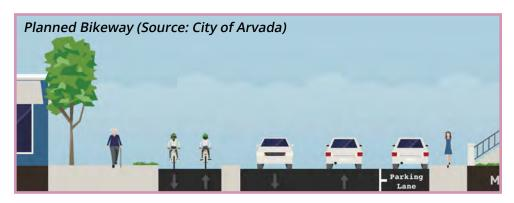
The streets in and around the Square Lake Subarea have a diverse group of users with an equally diverse set of needs. The goal for a complete street is simply that it serves all users with a focus on safety, comfort, and access. Every complete street will be unique to its context, but all need to provide sidewalks, bike facilities, comfortable and accessible transit stops, and safe crossings, in addition to the motor vehicle requirements. An important part of ensuring safety for all users is reducing the speeds of motor vehicles. Reduced motor vehicle speeds combined with a greater focus on ideas like separation of modes, lighting, and street trees, will help create a more livable community for a broader spectrum of users.

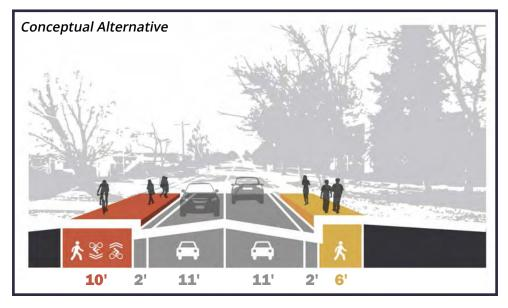
Please note: Street section graphics in this chapter are color coded to the map below through colored outlines and text. W 62ND AVE W 60th Bikeway Project TENNYSON W 60th, 42' ROW W 60TH AVE Tennyson, 67' ROW Sheridan, 84' ROW Clear Creek Valley Park W 58TH AVE RALSTONRO ton Creek Open Tennyson, 32' to 40' ROW Gold Strike Clear Creek 76 Park Sheridan, 108' ROW Carl Park Community Center 76 W 53RD AVE Sheridan, 136' ROW W 52ND AVE **ADAMS COUNTY** JEFFERSON COUNTY YEAR CREEK DR CITY AND COUNTY OF DENVER Camp 52nd Ave, 52' ROW Rollendet Please note, the street sections within this document represent planning level, conceptual design guidance based on community input. Actual design and construction of roadways will be required to abide by applicable street design standards and traffic capacity requirements.

#### 60TH AVENUE (42' ROW)

- 60th Street existing conditions are car-centric, with 17' wide two-way traffic lanes and less generous 3-5' sidewalks on either side.
- There are current plans from the City of Arvada for a bikeway project that propose a two-way protected bikeway, narrower traffic lanes, a parking lane, landscape areas, and sidewalks on either side of the road. This condition is proposed from Wolff Street to Tennyson Street.
- 60th Street becomes narrower as it approaches Sheridan Boulevard, approximately 42' ROW. The conceptual design for this section continues the protected bikeway by providing a 10' multi-use raised concrete path. The traffic lanes are reduced to 11' widths to allow more space for a comfortable sidewalk on both sides of the street.







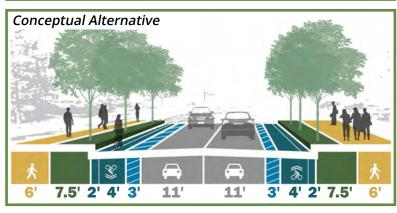
Chapter 4: Recommendations

#### TENNYSON STREET (67' ROW)



- This stretch of Tennyson Street currently has sidewalks, landscape areas, and parking on both sides of the street as well as two traffic lanes. Tennyson is not intended to carry truck traffic.
- The conceptual design replaces the existing on-street striped parking area with bike lanes and protective buffers. The conceptual design also provides a larger landscape area that will allow enough space for healthy street trees.

## 



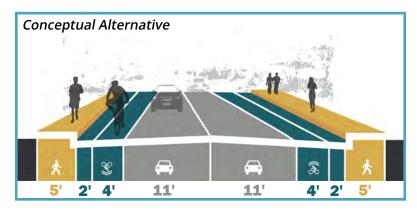
#### **TENNYSON STREET (32'-40' ROW)**



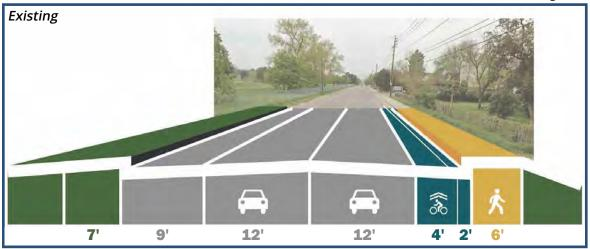
- The ROW along this section of Tennyson Street ranges from 32'-40'. The existing section shows 32' ROW with a sidewalk on only one side of the street.
- The conceptual design reduces the width of the traffic lanes to allow extra space for multimodal uses.
- The conceptual design contemplates an expanded ROW in order to create a continuous bicycle facility from the north, which would require acquisition agreements between the County and private property owners.

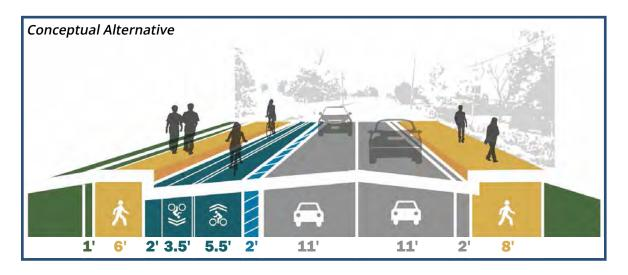
Looking North





Chapter 4: Recommendations





- This section of 52nd Avenue includes a bike lane for cyclists going west, a sidewalk on one side of the street, two wide traffic lanes, and a large shoulder on the south side of the street.
- The conceptual design utilizes the large shoulder to allow for sidewalks on both sides of the street and protected bike lanes.
- In the conceptual design, bike lanes are located on the south side of the street to avoid vehicular and cyclist conflicts on the north side of the street where cars are accessing residential driveways.



Chapter 4: Recommendations

#### **SHERIDAN BOULEVARD (84' ROW)**

Looking North



- Conceptual Alternative

  2' 5' 2' 5' 12' 12' 6' 12' 12' 2' 2' 10' 2'
- This part of Sheridan Boulevard currently has four traffic lanes, 5' shoulders, an 8' center raised concrete median, and 5' sidewalks with fence barriers.
  - The conceptual design prioritizes improvements along the east side of the road. The large shoulder on the east side of the road is reduced to 2' to allow for a jersey barrier and 10' multi-use concrete path.
- The center median was also reduced from 8' to 6' in the conceptual design.

#### **SHERIDAN BOULEVARD (108' ROW)**

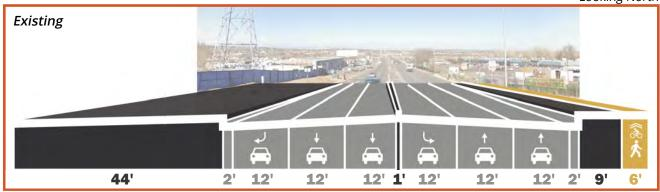
Looking North

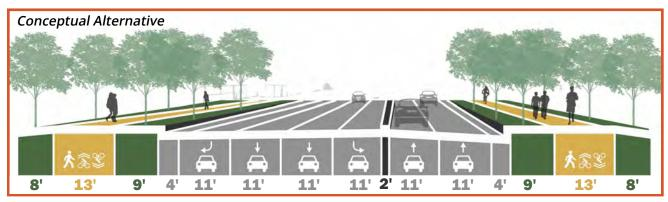


- Conceptual Alternative

  8' 4' 2' 12' 12' 12' 12' 5' 12' 12' 12' 2' 4' 8'
- This segment of Sheridan Boulevard passes under the I-76 bridge. It has seven traffic lanes and 7.5' sidewalks on either side of the road.
- The conceptual design expands the sidewalks to 8' on both sides of the road and creates 4' landscape barriers to create for a more comfortable pedestrian environment. This design would require cutting into the concrete support.
- A raised median should also be included on the portion of Sheridan Boulevard between the eastbound I-76 ramp and Ralston Road.

Chapter 4: Recommendations





- This is the widest segment of Sheridan Boulevard. The ROW is 136' and 44' of it is mostly gravel.
- The existing condition includes six 12' traffic lanes
- and sidewalks on only the east side of the road.
- The conceptual design reduces the 12' traffic lanes to 11'.
- The conceptual design creates a 13' multi-use concrete path between a 9' landscape buffer and 8' landscape area on both sides of the road.



Chapter 4: Recommendations

#### PARKS AND OPEN SPACE CONNECTIONS

The only public open space within the Square Lake Subarea is the Clear Creek Trail corridor. Proposed improvements to this corridor are detailed in Chapter 5. Near the subarea are a number of valuable public parks and open space assets, including Clear Creek Valley Park, Carl Park, Lowell Ponds, Willis Case Municipal Golf Course, Berkeley Lake Park, Inspiration Point Park, Camp Rollendet, Gold Strike Park, the Ralston Creek Open Space, Homestead Park, Tennyson Knolls Park, Hidden Lake Park, and Jim Baker Reservoir.

Given the proximity of multiple parks and open space amenities, the community did not desire any additional parks and open space within this area. Rather, there are opportunities to increase safe and direct connections from the subarea to these assets, as outlined on the next page.







# IMPROVING CONNECTIONS TO NEARBY PARKS AND OPEN SPACE

- 60th Avenue &
   Wolff Street: planned
   RRFB crossing
- 60th Avenue & Tennyson Street: planned RRFB and pedestrian refuge island
- 58th Avenue & Tennyson Street: improved crossing needed
- Clear Creek Trail & Tennyson Street: existing at-grade unmarked crossing with RRFB, trail underpass needed
- 52nd Avenue & Tennyson Street: intersection and crossing improvements needed
- Ralston Road & Sheridan Boulevard: intersection, and crossing improvements needed

#### **ENVIRONMENTAL MITIGATION**

Environmental factors must be considered now and in the future as the subarea vision is implemented. The following are some "best practices" and environmental mitigation approaches that will need to be considered relating to future improvements as they are planned and brought to fruition throughout the subarea.

#### (RE)DEVELOPMENT AND TRANSIT-ORIENTED DEVELOPMENT

With a variety of existing industrial, commercial, and residential uses and promising parcels available to (re)develop throughout the subarea, all stakeholders should work together, conducting critical comprehensive environmental analysis and developing alternatives up front in the planning stage of each project.

Determining potential critical issues, early in the process and engaging in timely, open, and productive dialogue with pertinent stakeholders (e.g. Tri-County Health, CDPHE, Adams County Environmental Programs, Colorado Parks and Wildlife (CPW), and Army Corps of Engineers, Mile High Flood District, etc.) is crucial. Potential important topics to discuss may include:

- Mass excavation, underground parking, significant sub-structures, etc. within the FGO or other identified landfill sites in the subarea
- Implementing the North Overflow proposed in the 2008 Major Drainageway in order to alleviate significant floodway and floodplain challenges, providing additional development opportunities.

Existing environmental conditions do not have to be an impediment to future (re)development in the subarea if they are studied, planned for, factored into designs and construction methods, and addressed holistically throughout the process.

#### **RECREATIONAL AMENITIES**

Areas or portions of properties deemed unsuitable for development and/or within the identified floodways and floodplains would be suitable for recreational use and could be permitted and designed to be resilient, lasting amenities to be enjoyed by all users. Linking or connecting the recreational amenities proximate to the subarea to those existing or future within the subarea would draw people to and naturally through this area. Close coordination with Adams County, the City of Arvada, Mile High Flood District, and other stakeholders will be necessary throughout the planning, permitting, and construction process of any new recreational amenities.

# MULTIMODAL INFRASTRUCTURE IMPROVEMENTS

There are multiple opportunities to create or improve the existing street, sidewalk, and trail networks, improve access to existing businesses, and capitalize on the G-line commuter rail connection for residents, commuters, and employees of local businesses. Careful planning and consideration of the impacts and permitting requirements related to the identified floodways, floodplains, and Flammable Gas Overlay (FGO) will be important as these infrastructure improvements are conceived and planned.

#### **CLEAR CREEK CLEANUP**

Throughout the subarea planning process, it was noted by stakeholders and the community that this portion of Clear Creek is in need of cleanup and contains a large amount of debris and litter. Community cleanup events can be hosted by the County in coordination with non-profits and community groups. The County may also consider exploring new technology for trash collection and removal within the river on a regional scale in coordination with adjacent jurisdictions along Clear Creek.

#### STORMWATER MANAGEMENT

Stormwater management should be analyzed and planned for throughout the subarea, especially with any new development. The use of natural drainage features such as curb cuts, bioswales, and enhanced wetlands are encouraged. These practices are becoming more critical in building urban landscapes in a changing climate.

#### **ECOSYSTEM SERVICES**

Ecosystem services currently provided by any wetland or upland habitat not already developed within the subarea's urban environment should be protected. Green spines that will connect across Arvada and Adams County create spaces for the community and habitat for natural wildlife.





Chapter 4: Recommendations





### **PRIORITIES**

Quality of life and development opportunities exist throughout the subarea, especially within existing commercial areas, near the commuter rail station, and along the project area perimeter roadways. The priority projects presented in this chapter seek to best leverage and utilize existing assets, while better connecting people in the area to neighborhoods and destinations.

#### **OVERVIEW**

While a series of efforts over time will help this subarea reach its full envisioned potential, projects outlined in this chapter are identified as the highest priorities to improve daily life and leverage existing assets. These priorities include:

- Transit-Oriented Development at Gold Strike Station
- Gold Strike Station Access
- I-76 Underpasses
- Ralston Road Intersection
- Sheridan Boulevard Pedestrian Crossings of I-76 Ramps
- Clear Creek Trail Corridor Improvements

- Strategies to Stabilize Berkeley Village Mobile Home Park
- Mixed-Use Development along Sheridan Boulevard

These priority projects have been identified through stakeholder and community feedback as well as Technical Advisory Committee and project team expertise. Infill and redevelopment projects focus on increasing density near major transportation infrastructure, providing community benefits, and increasing vibrancy and activity in the subarea. Transportation projects focus on creating safer and more direct connections for all users and modes.

Chapter 5: Priorities

#### TRANSIT-ORIENTED DEVELOPMENT (TOD) AT GOLD STRIKE STATION

Transit Oriented Development (TOD) is compact, walkable, mixed-use development located close to high quality, high-capacity transit. Density is often higher in TOD areas than in surrounding areas to get more people near the transit. TOD areas serve as activity centers that provide a range of benefits to local residents, employees, students, and visitors.

The parcel just north of the Gold Strike Station is owned by the Regional Transportation District (RTD) and serves as an opportunity for TOD. RTD's website states: "RTD's TOD mission is to help facilitate TOD opportunities that increase ridership or enhance transit investments throughout the District through station design and close coordination with local jurisdictions and developers." In February 2021, RTD approved a policy that encourages development of affordable housing on RTD property, and this area is a great candidate for short-term implementation of that policy. One approach to achieving the vision for TOD at this location is a Joint Development agreement between RTD and the City of Arvada or a private developer. RTD has pursued joint development at six Denver metro RTD stations since 2010. This agreement can include land sales, land lease, land trust, or other initiatives that promote development aligned with TOD principles on property that RTD currently owns.

Right now, the area south of the rail lines is not directly connected to the station and not within a half mile walkshed. Therefore, the central area of the Square Lake Subarea is not yet considered an opportunity for TOD unless a pedestrian connection across the rail was created. See page 52 for more information about this potential connection.







#### **KEY CONCEPTS**

- Structured parking to replace capacity from surface parking lot and to serve private uses. Shared parking may be a viable option. As this concept is further developed, adequate RTD parking supply will need to be ensured.
- High density (approximately 5 stories) multifamily residential development
- 3-story townhome development along north edge of site

- Height focused along rail and Sheridan Boulevard with a sensitive transition down in height towards the north (as a transition to existing single family development)
- Possible node of retail, such as a coffee shop or restaurant, to serve both commuters and residents
- Multi-use path through site providing safe connections for pedestrians and bicyclists
- Increased safety with more people in the area at all times of day

- Retention of existing RTD bus pickup/drop-off area
- Shared community open space throughout the site to serve residents
- Opportunity for affordable and/or senior housing, especially to serve transitdependent populations
- Convenient commuter access to downtown Denver and Olde Town Arvada for those living in the area

Chapter 5: Priorities



#### **GOLD STRIKE STATION ACCESS**

The Gold Strike G-Line Commuter Rail Station is currently difficult to access from all directions except from the north. The following projects can increase connectivity for bikes and pedestrians to the station from Sheridan, Tennyson, and the Central Area. Streetscape and mobility improvements shown in the conceptual street sections in chapter 4 also play a key role in improving access to the station from across the subarea.



# VERTICAL CONNECTION TO SHERIDAN BOULEVARD

A significant hill separates Sheridan Boulevard from

the station. Vertical connectivity should include both stairs and an ADA accessible alternative.



#### MULTI-USE TRAIL

A multi-use trail can provide a safe and direct connection between the station and the

vertical connection to Sheridan Boulevard. This trail should be incorporated into any TOD that may be developed in the future at this location.



#### RAIL TRAIL TO TENNYSON STREET

In the longterm, a rail trail could be feasible between the station

and Tennyson Street. Easement purchases or development agreements should be considered by the City of Arvada to make space for this trail as redevelopment occurs.



#### PEDESTRIAN BRIDGE

If TOD in the central area is a goal of Adams County at this station location,

a pedestrian bridge

(somewhere in the general vicinity of the arrow below) will be necessary to extend the station walkshed into the Central Area to create a truly transit-oriented place.



#### **I-76 UNDERPASSES**

Existing underpasses on Sheridan Boulevard and Tennyson Street have little to no safe, comfortable space for bikes and pedestrians. By enhancing these key connections for both bikes and pedestrians, people can more safely and easily travel from neighborhoods south of I-76 up to the Gold Strike Station and other destinations.

Both underpasses could be reconstructed in a similar way, by truncating the existing sloped retaining wall and capping it with a vertical retaining wall. A space is then created between the vertical wall and the structural columns, which can serve as a dedicated, buffered zone for bikes and pedestrian. The columns can land in a landscaped zone, which would provide trees and vegetation to both help buffer the sidewalk and to improve aesthetics within the underpasses. As this concept is further developed, a specific engineering study will be required.

Specific attention should be paid to personal safety in these locations. High quality lighting at both the vehicular and pedestrian scale is essential. Public art can also deter crime and bring more eyes into a public space.

See recommended streetscape improvements for Sheridan Boulevard on page 42 for more detail.









Chapter 5: Priorities

#### RALSTON ROAD INTERSECTION

The intersection of Ralston Road and Sheridan Boulevard was identified early in the planning process as a significant concern. The primary issue with this intersection is the private roads (A and B) and 58th form another intersection just east of Sheridan. This does not allow for appropriate spacing between intersections. A near-term solution could be to formally extend Ralston into the subarea and adjust the alignment of 58th and the private road so that they connect with this new road approximately 300' east of Sheridan. This would allow for enough stacking and will maximize the motor vehicle throughput with the existing signal timing. A long-term solution will be to build out a grid within the central part of the subarea. This would provide a more robust version of the near-term solution as well as formalize additional access to Tennyson.

#### **Existing**







Near-Term Intersection Reconfiguration



Long-Term Central Area Connectivity



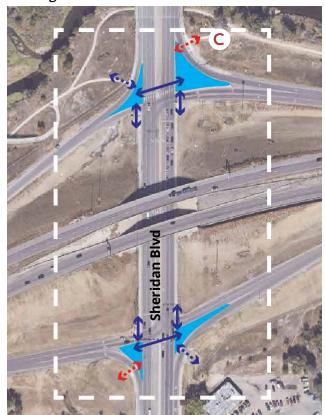
Chapter 5: Priorities

# SHERIDAN PEDESTRIAN CROSSINGS OF I-76 RAMPS

Improving the bike/pedestrian crossings of the I-76 ramps is an important safety upgrade. Two of the existing crossings (shown in red on the existing diagram) are in dangerous locations where it is more challenging for drivers exiting I-76 and merging on Sheridan to see bicyclists and pedestrians crossing. Relocating the crossings so they are in the direct line of sight for motor vehicles approaching the turn will provide greater visibility to people using the crossings. Additional improvements at all four uncontrolled right turns at the I-76 ramps should be considered. Rapid flashing beacons, additional signage, pedestrian lighting, and more visible crosswalk striping are some ideas that would also improve safety at these crossings.

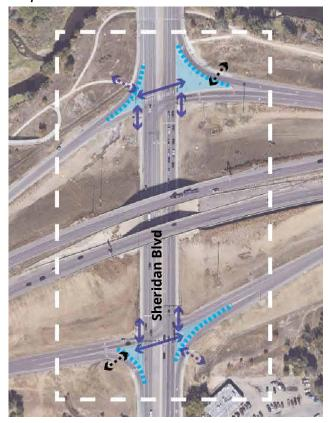


#### Existing



- existing raised concrete median
- existing signaled crossings
- existing no signal crossing
- existing no signal crossing, dangerous alignment

#### Proposed



- existing raised concrete median
- existing signaled crossings
- existing no signal crossing
- ••• proposed realignment of crossing
- proposed buffer zone

# CLEAR CREEK TRAIL CORRIDOR IMPROVEMENTS

The Clear Creek Trail runs between the Southern and Central areas of the Square Lake Subarea and crosses underneath I-76. This is a valuable community amenity that can be improved through safety, cleanup, amenities, and beautification. It also provides east-west bike and pedestrian connectivity across the subarea where the other nearest direct connections would be 52nd Avenue or 60th Avenue.





#### **DESIRED TRAIL AMENITIES**

Along this portion of the Clear Creek Trail, community members were most interested in the amenities shown to the right and in the rendering above. Concerns about encampments and safety resulted in minimal desire for gathering spaces and amenities that could be vandalized, such as interpretive signage.

Naturalized creek access







Wayfinding & rules signage

Lighting

Trash/recycling receptacles

# STRATEGIES TO STABILIZE BERKELEY VILLAGE MOBILE HOME PARK

During the planning process, Adams County
Commissioners expressed interest in retaining
naturally occurring affordable housing (NOAH).
To do so in the Square Lake Subarea, despite
environmental constraints, a number of small
scale investments can be implemented to
demonstrate the long-term vision of retaining
and supporting the Berkeley Village Mobile Home
Park and its residents, set local examples for
preserving and improving other NOAH in the form
of manufactured home neighborhoods in Adams
County, and improve the quality of life for people
living in this neighborhood. Examples of these
investment and programmatic strategies include:

- Continue to implement recommendations from 2018 Balanced Housing Plan, with particular attention to recommendations relevant to this subarea
- Purchasing vacant property at 54th Avenue and Vrain Court or entering into a temporary use agreement with the property owner to create a neighborhood-serving use such as community garden or play area
- Improve noise barrier between I-76 and neighborhood with sound wall and increased vegetative buffer
- Explore grant program to replace single pane with double pane windows in homes to increase noise buffering
- Develop air quality monitoring program accessible to residents (potential because of highway adjacency and landfill)
- Investment in multimodal, maintenance, and safety improvements to internal streets through either purchase of a private roadway(s) or an agreement with property owner
- County-produced manufactured home owner's handbook providing education, technical assistance, and guidance about rights, lease agreements, etc.

- Public investment in or purchase of existing central community park space
- Consider allowing other types of prefabricated homes in R-MHP zoning, such as tiny homes, to diversify the housing stock
- Use of phrase "manufactured home neighborhood" in County matters rather than the sometimes-stigmatized phrases "mobile home park" or "trailer park"
- Explore programs incentivizing subdivision of manufactured home neighborhoods to enable land ownership for residents
- Explore low-interest loan program to support land purchase of subdivided lots and/or to improve existing manufactured homes
- Consider pursuing a strategic plan to address stabilizing naturally occurring affordable housing county-wide





Top: Community garden, Bottom: Sidewalks within a manufactured home neighborhood



Examples of development types and streetscape design for the properties along Sheridan Boulevard.





the property along Sheridan Boulevard south of I-/6 currently contains strip-style and pad site commercial development and a large surface parking lot. Despite being two of three main entry points to the Berkeley Village Mobile Home Park, there is no formal, safe access for bicycles and pedestrians. The location of the property along Sheridan Boulevard, a major arterial, provides the opportunity for increased height and density than currently exists. Community and stakeholder outreach has indicated a desire for mixed-use development here that steps down in height towards the neighborhood to the east.







#### **KEY CONCEPTS**

- Gateway opportunity at County boundaries
- Higher density, mixed-use buildings along Sheridan Boulevard
- Enhanced direct access to Berkeley Village
- Facade and public realm improvements to strip-style building frontage
- Formalizing of intersection at West 53rd Avenue
- Right-in/right-out intersections north and south of 53rd Avenue
- Internal walkable and bikeable circulation and pedestrian-friendly environment
- Landscaped buffer providing increased pedestrian comfort along Sheridan

<sup>\*</sup>Buildings south of 53rd Place may need to be set back from existing transmission lines





### **CONCLUSION**

This plan was driven by stakeholder and community feedback, with significant input from those who live, work, and play in the Square Lake Subarea every day. The guiding principles developed early in this process identified key values of protecting and retaining existing assets and uses while curating strategic revitalization opportunities and better connecting these important places to each other.

Through public feedback at key points in the process, technical expertise, and local knowledge, this plan provides a holistic vision for the subarea and includes elements of connectivity, land use, infill and redevelopment, revitalization, and preservation. This vision can be realized through implementation of the many tactical recommendations and priority improvements for the subarea. Recommendations and priorities in this plan are intended to be specific, yet flexible, in order for the vision for each to be achieved through a variety of methods, when funding is available, or at a time when the political and economic climate can best support them.


While this plan is an important first step in the transformation of an area critical to the City of Arvada and Adams County, additional work will have to be done to update policies, create regulatory changes, and implement public/private projects to make the community's vision a reality.

Key categories of recommendations and next steps are outlined in the list below. Additional detail regarding initial prioritization, key stakeholders, and implementation time frames can be found in the Implementation Appendix of this plan.


- **Future Land Use Implementation:** Pursue regulatory/zoning changes.
- Catalytic Developments: Identify development partners; consider financing incentives; pursue public-private partnerships; streamline review and approvals process.
- Roadway and Trail Designs: Identify funding sources; prioritize segments; complete traffic/capacity studies; preliminary design; complete design and engineering; construction.
- Right of Way Acquisition: Establish land value; identify funding sources; collaborate with property owners.
- Neighborhood Stabilization: Conduct outreach with residents; prioritize recommendations; pursue regulatory changes; consider social programs; conduct County-wide affordable housing study.
- Environmental Mitigation: Study environmental impacts on neighborhoods; implement recommendations from 2008 Major Drainageway Plan; implement programming to clean up Clear Creek.

Chapter 6: Conclusion









#### **IMPLEMENTATION APPENDIX**

The action items that follow are organized by jurisdiction and then ordered by priority. The project team collaboratively prioritized these action items with input from both the Stakeholder and Technical Advisory Committees. The Character Area column indicates the distribution of action items across the subarea. Suggested responsible parties are listed to identify potential champions and partnerships. The time frame column anticipates how long it will take to fully complete implementation of the listed action item, but does not prohibit the action item from being started or finished at an earlier or later time.

#### **CITY OF ARVADA** (includes G-Line and Central character areas)

PRIORITY ORDER	ACTION ITEM	CHARACTER AREA	KEY STAKEHOLDERS	TIME FRAME
1	Vertical Connection to Sheridan Boulevard - Gold Strike Station Access	G-Line	City of Arvada, RTD	Near-Term (1-3 years)
2	Multi-Use Trail - Gold Strike Station Access	G-Line	City of Arvada, RTD	Near-Term (1-3 years)
3	Rail Trail - Gold Strike Station Access	G-Line	City of Arvada, private developers	Long-Term (6+ years)
4	TOD at Gold Strike Station	G-Line	RTD	Mid-Term (3-5 years)
5	Sheridan Boulevard Complete Street	G-Line & Central	City of Arvada, CDOT	Mid-Term (3-5 years)
6	Tennyson Street Complete Street	G-Line & Central	City of Arvada	Near-Term (1-3 years)
7	Central Area Connectivity	Central	City of Arvada, Adams County, private property owners/ developers	Mid-Term (3-5 years)
8	Connections to Nearby Parks and Open Space	G-Line & Central	City of Arvada	Near-Term (1-3 years)
9	Pedestrian Bridge to Gold Strike Station	G-Line & Central	Adams County, City of Arvada, RTD, UP & BNSF railroads, private property owners	Long-Term (6+ years)
10	60th Avenue Complete Street	G-Line	City of Arvada	Near-Term (1-3 years)

#### **ADAMS COUNTY** (includes Central and Southern character areas)

PRIORITY ORDER	ACTION ITEM	CHARACTER AREA	KEY STAKEHOLDERS	TIME FRAME
1	Ralston Road Intersection Reconfiguration	Central	Adams County, CDOT	Near-Term (1-3 years)
2	Tennyson Street Complete Street	Central & Southern	Adams County	Near-Term (1-3 years)
3	I-76 Underpass Improvements	Central & Southern	Adams County, CDOT	Mid-Term (3-5 years)
4	Mixed-Use Development along Sheridan	Southern	Private property owners/ developers	Long-Term (6+ years)
5	Clear Creek Trail Corridor Improvements	Central & Southern	Adams County, other agencies	Near-Term (1-3 years)
6	Strategies to Stabilize Berkeley Village Mobile Home Park	Southern	Adams County, private property owners, other partners	Near-Term (1-3 years)
7	Central Area Connectivity	Central	Adams County, City of Arvada, private property owners/developers	Mid-Term (3-5 years)
8	Sheridan Boulevard Complete Street	Central & Southern	Adams County, CDOT	Mid-Term (3-5 years)
9	Sheridan Boulevard Pedestrian Crossings of I-76 Ramps	Central & Southern	Adams County, CDOT	Near-Term (1-3 years)
10	52nd Avenue Complete Street	Southern	Adams County, City and County of Denver	Near-Term (1-3 years)

From: <u>Carla Gutierrez</u>

To: <u>Nick Eagleson</u>; <u>Layla Bajelan</u>

**Subject:** RE: PLN2021-00011; Square Lake Subarea Plan- Request for Comments

**Date:** Friday, January 7, 2022 4:40:06 PM

**Attachments:** E5090130E057499F9B0C52C37A2A1534[44777231].png

Please be cautious: This email was sent from outside Adams County

Good afternoon.

At this time, the Fire District has no questions or concerns regarding the comprehensive plan amendments.

Thank you!

Carla Gutierrez
Deputy Fire Marshal
Adams County Fire Rescue
7980 Elmwood Lane
Denver, Colorado 80221



Sent from Mail for Windows 10

From: Nick Eagleson

Sent: Friday, December 17, 2021 12:51 PM

To: Nick Eagleson

**Subject:** PLN2021-00011; Square Lake Subarea Plan- Request for Comments

**CAUTION:** This email originated from outside of the organization. Do not click links or open attachments unless you recognize the sender and know the content is safe.

Good Afternoon – Please see the following:

# **Request for Comments**

From: Nick Eagleson
To: Layla Bajelan

Subject: FW: AC Case No O21-310 re: ADAMS REF / PLN2021-00011 / SQUARE LAKE SUBAREA PLAN - REQUEST FOR

COMMENTS

**Date:** Monday, January 3, 2022 1:54:14 PM

Attachments: image002.png

#### **Nick Eagleson**

Senior Strategic Planner, *Community & Economic Development*ADAMS COUNTY, COLORADO
4430 South Adams County Parkway, 1st Floor, Suite W2000A
Brighton, CO 80601

**0:** 720.523.6878 | NEagleson@adcogov.org | www.adcogov.org

Adams County new operating hours: Tuesday through Friday, 7 a.m. to 5:30 p.m. (Closed on Mondays)

From: Terri Maulik < TMaulik@arapahoegov.com >

**Sent:** Monday, January 3, 2022 1:19 PM **To:** Nick Eagleson < NEagleson@adcogov.org> **Cc:** Referrals < Referrals@arapahoegov.com>

Subject: AC Case No O21-310 re: ADAMS REF / PLN2021-00011 / SQUARE LAKE SUBAREA PLAN -

**REQUEST FOR COMMENTS** 

#### Please be cautious: This email was sent from outside Adams County

Nick,

Thank you for the opportunity to review and comment on this project. The Arapahoe County Planning Division has no comments; however, other departments and/or divisions may submit comments.



#### **TERRI MAULIK**

Planning Technician | Public Works and Development - Planning Division 6924 S Lima St., Centennial Co 80112 O: 720-874-6840 | M: 720-874-6650 arapahoegov.com | Facebook | Twitter | Instagram | Nextdoor



#### Elly Schaefer <eschaefer@migcom.com>

#### **Draft Square Lake Subarea Plan for Review**

Mattson - CDOT, JoAnn < joann.mattson@state.co.us>

Fri, Nov 12, 2021 at 12:30 PM

To: Elly Schaefer <eschaefer@migcom.com>, Layla Bajelan <LBajelan@adcogov.org>, Andrew Rutz <arutz@migcom.com>, Patty McCartney <pmccartney@arvada.org>, Jay Renkens <jayr@migcom.com>

Cc: Danny Herrmann - CDOT <danny.herrmann@state.co.us>, Tony Brindisi - CDOT <Tony.Brindisi@state.co.us>, "Kiene -CDOT, Benjamin" <benjamin.kiene@state.co.us>, Greg Marcuson - CDOT <Greg.Marcuson@state.co.us>, "Siegel - CDOT, Tristan" <tristan.siegel@state.co.us>

Hi Elly and team,

Thank you for the opportunity to comment on the Square Lake Subarea Plan Draft document.

The CDOT comments at this time are:

#### From Planning, regarding pages 62 and 63:

- Please change "Responsible Party" to "Key Stakeholders" or something similar to avoid confusion.
- Similarly, please consider identifying Tiers rather than time frames. Perhaps separately state that Tier 1 is ideally targeted for 1-3 years. If a member of the public picked this up today, it could read as though the responsible party will implement these changes in the listed time frame. That may provide unrealistic expectations.

#### From Traffic:

- Page 42: CDOT Traffic requests inclusion of a raised median in the ultimate cross section of the portion of Sheridan Blvd. where there is currently a gap in the physical median between the EB I-76 ramp and Ralston Road.
- Page 43: The segment of Sheridan Blvd. between 52nd Ave. and I-76 currently has a raised median that should be reflected in the existing condition cross section. CDOT Traffic requests a standard width median be incorporated into the ultimate cross section by reducing the width of features outside of the shared use paths.

#### From Bridge:

- The Ped bridge does not seem to be over CDOT ROW, so CDOT involvement with that may be limited unless federal or state funds are used, then there may be other typical requirements.
- Both Tennyson and Sheridan bridges underpass safety improvements would need to look at both foundations of the pier and abutment to ensure that a likely soil nail wall along/under our ROW would not negatively affect or conflict with the bridge structures foundation stability/durability. At the very least the proposal would have to go through the permit process if not the LA process depending on funding alt. etc. This would likely include at a minimum Calculations/drawing not only for the walls but to also show that the wall does not cause an adverse effect on the bridge itself.
- This is still a very high up view and other structural requirements may be needed depending on what may be done on the project itself.

Thanks, JoAnn

[Quoted text hidden]

JoAnn Mattson, PMP **CDOT Region 1 Planning** 



P 303.757.9866

2829 West Howard Place, 2nd Floor, Denver CO, 80204 JoAnn.Mattson@state.co.us | codot.gov | cotrip.org

From: Nick Eagleson
To: Layla Bajelan

Subject: Fwd: PLN2021-00011; Square Lake Subarea Plan- Request for Comments

**Date:** Friday, January 7, 2022 5:53:53 PM

#### Get Outlook for iOS

**From:** Henderson - CDPHE, Jerry <jerry.henderson@state.co.us>

**Sent:** Friday, January 7, 2022 4:32:54 PM **To:** Nick Eagleson < NEagleson@adcogov.org>

Subject: PLN2021-00011; Square Lake Subarea Plan- Request for Comments

Please be cautious: This email was sent from outside Adams County

Hi Nick,

This request was forwarded to the Solid Waste Permitting Unit at CDPHE and I am responding on the unit's behalf.

The unit is aware of at least two historic landfills within the plan subarea boundary. It seems that this is a conceptual plan at this point, so it is too early to give specific input on any changes in land use that might occur adjacent to, or located on these landfills. However, to the extent that development is slated to occur in proximity to one of these sites, we encourage you to require the applicant to work with the CDPHE Solid Waste Permitting Unit to ensure that the planned development properly mitigates the risks associated with development near or on an historic landfill. Such risks can include explosive gases, excavation into asbestos or other toxic materials, and indoor air impacts caused by groundwater contamination. These concerns are not present in every case, but should be mitigated as necessary based on site characterization or review of known site characteristics.

Thank you for the opportunity to comment. Feel free to contact me with any questions.

Sincerely,

Jerry

From: Nick Eagleson < NEagleson@adcogov.org >

Date: Fri, Dec 17, 2021 at 12:51 PM

Subject: PLN2021-00011; Square Lake Subarea Plan- Request for Comments

To: Nick Eagleson < NEagleson@adcogov.org >

Good Afternoon – Please see the following:

From: Spurgin, Andrew
To: Layla Bajelan

Subject: RE: [EXTERNAL] PLN2021-00011; Square Lake Subarea Plan- Request for Comments

**Date:** Tuesday, December 21, 2021 12:17:43 PM

Attachments: <u>image006.png</u>

#### Please be cautious: This email was sent from outside Adams County

Layla,

Thank you for the opportunity to comment. The Plan's northern boundary is approximately 1 mile from the City of Westminster boundary and outside of Westminster's Sphere of Influence areas identified in Chapter 2 of the Westminster Comprehensive Plan. Westminster staff offers the following comments:

- The Plan is commendable for stitching together disparate interests and issues into a
  framework to guide future investment in the area. A similar Plan would be helpful for the
  Lowell corridor from the City of Westminster boundary south to Denver's boundary at 52<sup>nd</sup>
  Avenue given the amount of development pressure in the area and similar existing conditions
  to the Square Lakes area.
- 2. The Activity Center and Mixed Use designations described on pp. 36-37 appear very general and may not offer sufficient detail to understand more specific allowable uses, thus future evaluation of traffic, water supply, and related impacts may be difficult. Caution should be exercised to ensure no single type of land use dominates the mixed use areas, therefore differentiating primary and secondary uses or percentages of different uses would be helpful. If the allowed land uses and building scales cannot be further defined, perhaps correlating the Plan's land use designations with associated zoning that supports the Plan's intent in both Arvada and Adams County could be added through a reference table. This would better facilitate future interpretation of the proposed Plan at the time of development review. Recommendations on transitions between uses, for example industrial to residential, would also be helpful for future reference.
- 3. The Complete Streets discussion is useful, but also noting the streets preferred for freight traffic to differentiate from streets recommended for walking/biking would be useful given the presence of the many industrial uses in the area.
- 4. Greater discussion of first mile/final mile connections to the 60<sup>th</sup>/Sheridan G-Line station (aka "Gold Strike") is warranted given the gaps in connectivity in this area, and how such multimodal connections interface as a mobility hub, including transportation network companies (Uber, Lyft); car sharing (Car2Go, ZipCar); and other services such as bike share, scooters, etc While the Complete Streets section helps address how multi-modal traffic traverses through the area, consideration should be given to the destinations of such traffic. Again mindfulness of freight traffic circulation is also suggested.
- 5. The discussion of the naturally occurring affordable housing ("NOAH") at the Berkeley Village Mobile Home Park is commendable.
- 6. It is understood the Plan is a consensus document of the many disparate interests who participated, however should the Plan include recommendations on sustainability related provisions such as development designed for LEED certification, carbon reduction strategies, or other related considerations?
- 7. It is not clear within the document how the Plan will be administered. Is plan compliance mandatory with new development or is the Plan intended to be advisory?

Andrew Spurgin, AICP | Principal Planner City of Westminster Community Development <a href="mailto:aspurgin@cityofwestminster.us">aspurgin@cityofwestminster.us</a> 303.658.2127



4800 West 92<sup>nd</sup> Avenue, Westminster, CO 80031 Monday – Thursday, 7am to 6pm (Closed Friday)

From: Planning

Sent: Monday, December 20, 2021 7:31 AM

**To:** Spurgin, Andrew <aspurgin@CityofWestminster.us>; McConnell, John

<jmcconne@CityofWestminster.us>

Subject: FW: [EXTERNAL] PLN2021-00011; Square Lake Subarea Plan- Request for Comments



Jennifer Baden, APC

Associate Planner
City of Westminster Planning Division
Community Development Department
4800 West 92<sup>rd</sup> Avenue
Westminster, Colorado 80031
jbaden@cityofwestminster.us / 303.658,2097

City Hall is open from 7:00AM to 6:00PM, Monday through Thursday. City Hall is closed every Friday, Saturday, and Sunday.

From: Nick Eagleson < NEagleson@adcogov.org>
Sent: Friday, December 17, 2021 12:52 PM
To: Nick Eagleson < NEagleson@adcogov.org>

Subject: [EXTERNAL] PLN2021-00011; Square Lake Subarea Plan- Request for Comments

CAUTION: This email originated from outside of the organization. Do not click links or open attachments unless you recognize the sender and know the content is safe.

Good Afternoon – Please see the following:

## **Request for Comments**

December 17, 2021

Case Name: Square Lake Subarea Plan

Case Number: PLN2021-00011



City Hall 9500 Civic Center Drive Thornton, Colorado 80229-4326 City Development Department 303-538-7295 FAX 303-538-7373 www.thorntonco.gov

January 7, 2022

Nick Eagleson Senior Strategic Planner Adams County Community and Economic Development Department 4430 South Adams County Parkway Brighton, CO 80602

RE: Request for comments for Square Lake Subarea Plan PLN2021-00011

Mr. Eagleson:

City of Thornton staff have reviewed the proposal and do not have any comments pertaining to the referenced application.

Please feel free to contact me at 303-538-7301, or via e-mail at <a href="mailto:erinn.rogowski@thorntonco.gov">erinn.rogowski@thorntonco.gov</a> for questions related to this response.

Sincerely,

Erinn Rogowski

Planner I

cc: Warren Campbell, Current Planning Manager

V:\PLANNING DIVISION\Outside Referrals\Adams County\Adams County 2021\Adams County Square Lake Subarea Plan PLOSR202102206

From: Nick Eagleson
To: Layla Bajelan

Subject: FW: [EXTERNAL]: PLN2021-00011; Square Lake Subarea Plan- Request for Comments

Date: Wednesday, December 22, 2021 8:29:14 AM

Attachments: image004.png

#### **Nick Eagleson**

Senior Strategic Planner, *Community & Economic Development* ADAMS COUNTY, COLORADO 4430 South Adams County Parkway, 1st Floor, Suite W2000A Brighton, CO 80601

**0:** 720.523.6878 | NEagleson@adcogov.org | www.adcogov.org

Adams County new operating hours: Tuesday through Friday, 7 a.m. to 5:30 p.m. (Closed on Mondays)

**From:** Naso, Kela A. <Kela.Naso@denverwater.org> **Sent:** Wednesday, December 22, 2021 8:28 AM **To:** Nick Eagleson <NEagleson@adcogov.org>

Subject: RE: [EXTERNAL]: PLN2021-00011; Square Lake Subarea Plan- Request for Comments

#### Please be cautious: This email was sent from outside Adams County

Good Morning Nick,

Denver Water has no comments regarding the Amendment to the Adams County Comprehensive Plan for the creation of the Square Lake Subarea Plan.

Thank you,

Kela Naso | Engineering Specialist Denver Water | t: 303-628-6302 | c: 720-517-4486 denverwater.org | denverwater.org/TAP



From: Nick Eagleson < NEagleson@adcogov.org>
Sent: Friday, December 17, 2021 12:52 PM
To: Nick Eagleson < NEagleson@adcogov.org>

Subject: [EXTERNAL]: PLN2021-00011; Square Lake Subarea Plan- Request for Comments

CAUTION: This email originated from outside of the organization. Do not click links or open attachments unless you recognize the sender and know the content is safe.

From: Nguyen, Lisa - DEN
To: Layla Bajelan

 Cc:
 Brenninkmeyer, Elise - DEN; Gruber, Rachel - DEN

 Subject:
 DEN Referral Comments: Square Lake Subarea Plan

 Date:
 Thursday, December 23, 2021 11:22:32 AM

Attachments: <u>image001.png</u>

Please be cautious: This email was sent from outside Adams County

Hello,

Thank you for submitting a referral for the **Square Lake Subarea Plan** project.

DEN Planning and Real Estate have no comments. Thank you for the continued opportunity to review and provide comments.



#### Lisa Nguyen, PE

Senior Airport Transportation Planner **Denver International Airport** 

Planning + Design Airport Office Building | 7<sup>th</sup> Floor 8500 Peña Boulevard | Denver, CO 80249-6340 (303) 342-4105 | Cell (970) 260-1460 Visit DEN on social media! <u>Click here</u> From: Posey - DNR, Hannah
To: Layla Bajelan

Subject: RE: PLN2021-00011; Square Lake Subarea Plan- Request for Comments

**Date:** Thursday, December 30, 2021 2:13:49 PM

Please be cautious: This email was sent from outside Adams County

Ms. Bajelan,

Thank you for the opportunity to comment on the Square Lake Subarea Plan. This plan focuses on envisions for future development in the area between 52nd Ave and 60th Ave, and between Sheridan Blvd and Tennyson St.

At this point, the large scope of The Square Lake Subarea Plan makes it difficult for Colorado Parks and Wildlife (CPW) to comment on the project as a whole. There are areas within the outlined project that CPW has designated as high priority habitat, such as aquatic native species conservation water and aquatic sportfish management waters. Some of these areas are outlined in The Square Lake Subarea Plan in Chapter 3 as Natural Resource Conservation Overlay District.

As this plan progresses, CPW may be interested in commenting and providing recommendations for wildlife on specific development projects as they come up. Thank you for keeping us updated on future development of The Square Lake Subarea Plan.

--

Hannah Posey District Wildlife Manager - Brighton



P 303.291.7132

6060 Broadway, Denver, CO 80216

hannah.posey@state.co.us | cpw.state.co.us

From: Nick Eagleson
To: Layla Bajelan

Subject: FW: PLN2021-00011; Square Lake Subarea Plan- Request for Comments

**Date:** Monday, December 20, 2021 9:42:43 AM

#### **Nick Eagleson**

Senior Strategic Planner, *Community & Economic Development* ADAMS COUNTY, COLORADO 4430 South Adams County Parkway, 1st Floor, Suite W2000A Brighton, CO 80601

**0:** 720.523.6878 | <u>NEagleson@adcogov.org</u> | <u>www.adcogov.org</u>

Adams County new operating hours: Tuesday through Friday, 7 a.m. to 5:30 p.m. (Closed on Mondays)

From: Williams - DNR, Joanna <joanna.williams@state.co.us>

**Sent:** Monday, December 20, 2021 9:37 AM **To:** Nick Eagleson < NEagleson@adcogov.org>

**Subject:** Re: PLN2021-00011; Square Lake Subarea Plan- Request for Comments

Please be cautious: This email was sent from outside Adams County

Good Morning Nick, Our office does not have any comments on the proposal. Thanks

Joanna Williams, P.E. Water Resource Engineer

P 303.866.3581 x 8265

1313 Sherman Street, Room 821, Denver, CO 80203

<u>Joanna.Williams@state.co.us</u> | <u>www.colorado.gov/water</u>

On Fri, Dec 17, 2021 at 12:51 PM Nick Eagleson < <a href="mailto:NEagleson@adcogov.org">NEagleson@adcogov.org</a>> wrote:

Good Afternoon – Please see the following:

From: Chelko, Justin

To: <u>Layla Bajelan</u>; <u>Miller, Kenneth R</u>; <u>Nick Eagleson</u>

Cc: <u>Devine, Andy</u>

Subject: RE: follow up -PLN2021-00011; Square Lake Subarea Plan- Request for Comments

**Date:** Tuesday, December 21, 2021 10:15:32 AM

#### Please be cautious: This email was sent from outside Adams County

Layla, Thank you so much for your quick response, I have provided a map we can also get closer up documents of our services based on your project areas in which anything needs to be removed/relocated. Don't hesitate to reach out to me moving forward as I am the Engineer for these areas

#### **Justin Chelko**

Local Network OSP Engineer II 5325 Zuni St. Suite 728 Denver, Co. 80221 tel: 720-738-2804 | cell: 404-554-7846

Justin.Chelko1@lumen.com

From: Layla Bajelan < LBajelan@adcogov.org> Sent: Tuesday, December 21, 2021 10:04 AM

To: Chelko, Justin <Justin.Chelko1@lumen.com>; Miller, Kenneth R <Kenneth.R.Miller@lumen.com>;

Subject: RE: follow up -PLN2021-00011; Square Lake Subarea Plan- Request for Comments

Hi Justin,

Thank you for your email. The Plan itself will only help guide development within the subarea. All land use cases and building permits will still have to individually get approval/review from all of our referral agencies. Hope that helps explain things a little better.

Thanks,

#### Layla Bajelan

Long Range Planner II, *Community and Economic Development*ADAMS COUNTY, COLORADO
4430 S. Adams County Parkway, 1st Floor, Suite W2000A

Brighton, CO 80601

720.523.6863 | LBajelan@adcogov.org | www.adcogov.org

\*\* New Schedule: Tuesday-Friday 7 a.m. to 5:30 p.m.\*\*

County operating hours: Tuesday through Friday, 7 a.m. to 5:30 p.m.

From: Chelko, Justin < Justin.Chelko1@lumen.com>

Sent: Tuesday, December 21, 2021 9:30 AM

To: Miller, Kenneth R < Kenneth.R.Miller@lumen.com >; Nick Eagleson < NEagleson@adcogov.org >

**Cc:** Layla Bajelan < LBajelan@adcogov.org>; Devine, Andy < Andy.Devine@lumen.com> **Subject:** RE: follow up -PLN2021-00011; Square Lake Subarea Plan- Request for Comments

Please be cautious: This email was sent from outside Adams County

Nick,

That is correct nothing specific, We have a lot of services throughout this area. Are you guys plan on having sub categories, area break downs for construction to take place, who will be the PM onsite for the project? Do we wont to work as we go kind of situation? CPA Andy Devine and myself are happy to meet, like to stay on top of this to make sure we are delivering white glove services.

#### **Justin Chelko**

Local Network OSP Engineer II 5325 Zuni St. Suite 728 Denver, Co. 80221 tel: 720-738-2804 | cell: 404-554-7846 Justin.Chelko1@lumen.com

**From:** Miller, Kenneth R < <u>Kenneth.R.Miller@lumen.com</u>>

Sent: Tuesday, December 21, 2021 9:14 AM

To: Nick Eagleson <NEagleson@adcogov.org>; Chelko, Justin <Justin.Chelko1@lumen.com>

Cc: Layla Bajelan < LBajelan@adcogov.org>

Subject: RE: follow up -PLN2021-00011; Square Lake Subarea Plan- Request for Comments

Justin,

Please review, appears the area spans from the Denver North exchange into Westminster exchanges

From: Nick Eagleson < NEagleson@adcogov.org>
Sent: Tuesday, December 21, 2021 8:48 AM

**To:** Miller, Kenneth R < <u>Kenneth.R.Miller@lumen.com</u>>

Cc: Layla Bajelan < LBajelan@adcogov.org>

Subject: RE: follow up -PLN2021-00011; Square Lake Subarea Plan- Request for Comments

Hi Ken,

I went ahead and attached the draft version. You can also find it on our website through the link provided in the original email. The boundary for the Subarea Plan is quite large, so I don't think Lumen will have any specific comments.

Thanks,



Case Name: Square Lake Subarea Plan

Case Number: PLN2021-00011

January 5, 2022

#### Good afternoon,

Upon review of the Square Lake Subarea Plan, Metro would like the following comments taken into consideration:

- 1. Please include Metro on future concept and development plans. Please label all existing Metro infrastructure on plans.
- Metro has multiple interceptor lines that lie near/within proposed construction limits (Picture Attached). These shall be potholed, identified, and protected in place prior to any subgrade preparation or construction activities that may require excavation deeper than the existing top of pipe.
- 3. Metro requests that all trees be placed a minimum of 10 feet off the centerline of existing sanitary sewer pipe.
- 4. Due to the proximity of the work adjacent to the 48" sanitary sewer depending on the methods and equipment used to complete the intersection and crossing improvements at Sheridan Blvd. and Ralston Rd., Metro may require a pre and post video during work to ensure no damage is done to the existing sanitary line.
- 5. If a connection to a Metro line is desired, a connection request letter will need to be sent to William J. "Mickey" Conway, CEO of Metro Water Recovery from the local sewage service provider, and the proposed connection will need to be reviewed and approved by Metro Water Recovery staff. Mark Hofmeister can be contacted at 303-638-1049 or <a href="mailto:mhofmeister@metrowaterrecovery.com">mhofmeister@metrowaterrecovery.com</a> for more information on the connection approval process. A map showing the proposed connection will need to accompany the connection request letter. Further details may be provided upon request.
- 6. Any grade adjustments of Metro manholes will be performed per Metro specifications (a detail can be provided). Note: The maximum height of grade rings including any proposed rings shall not exceed 18 inches. If the height is greater, the contractor shall remove the cone, install a new barrel section, and then reinstall the cone.

Thank you,

#### **Myles Howard**

Engineer Associate
Office & Fax: 303.286.3397
Cell: 720.703.3627

Office Hours: M-Th 7-5

MetroWaterRecovery.com



From: <u>Dan Hill</u>
To: <u>Layla Bajelan</u>

Cc: Elly Brophy (ebrophy@migcom.com); Andrew Stewart; Greg Labrie; bseymour; Charlie Pajares; Nick Eagleson

Subject: RE: PLN2021-00011; Square Lake Subarea Plan- Request for Comments

Date: Thursday, January 6, 2022 2:44:16 PM

Attachments: MHFD-MainLoqo-RGB-Color\_dc850310-e98b-4e51-9ccb-9e6ba9e6d393.pnq

SocialLink Facebook 32x32 dddf4d22-a17b-4b5e-a60e-a0d1c141aee6.pnq SocialLink Instagram 32x32 a5cf709f-423e-42d0-9b21-63116bf8f89c.png SocialLink Linkedin 32x32 b7a2051d-355d-4a7b-b923-ebe2177ea89b.png SocialLink Twitter 32x32 a6576c8a-bc49-4df2-8e65-1ec629178a82.png

#### Please be cautious: This email was sent from outside Adams County

Hi Layla,

Thanks for providing this updated version of the Square Lake Subarea Plan to us for review. I have no more comments beyond those I provided in November, Elly and the MIG team addressed everything I had. Thank you again for involving MHFD in this process to ensure we capture the significant floodplain challenges in this area!

Dan Hill, P.E., CFM (He, Him, His)

Watershed Manager
MILE HIGH FLOOD DISTRICT

2480 W. 26th Ave Suite 156-B | Denver, Colorado 80211 Office: 303-455-6277 | Direct: 303-749-5427 | www.mhfd.org

Protecting People, Property, and our Environment





From: Nick Eagleson < NEagleson@adcogov.org>

Sent: Friday, December 17, 2021 12:52

To: Nick Eagleson < NEagleson@adcogov.org>

**Subject:** PLN2021-00011; Square Lake Subarea Plan- Request for Comments

You don't often get email from neagleson@adcogov.org. Learn why this is important

**CAUTION:** This email originated from outside your organization. Exercise caution when opening attachments or clicking links, especially from unknown senders.

Good Afternoon – Please see the following:

From: Nick Eagleson
To: Layla Bajelan

Subject: Fwd: PLN2021-00011; Square Lake Subarea Plan- Request for Comments

**Date:** Tuesday, December 21, 2021 4:19:54 PM

#### Get Outlook for iOS

**From:** Courtney Salazar <ar@northpecoswater.org> **Sent:** Tuesday, December 21, 2021 4:12:40 PM **To:** Nick Eagleson <NEagleson@adcogov.org>

Subject: RE: PLN2021-00011; Square Lake Subarea Plan- Reguest for Comments

Please be cautious: This email was sent from outside Adams County

Hi Nick -

The entirety of this project is outside of the North Pecos Water & Sanitation District boundaries, therefore, we do not have any comments.

I hope you have a wonderful and joy filled holiday season!

#### **Courtney Salazar**

**Accounts Receivable & Project Coordinator** 

North Pecos Water & Sanitation District 6900 Pecos Street Denver, Colorado 80221 (303) 429-5770

**From:** Nick Eagleson < NEagleson@adcogov.org> **Sent:** Friday, December 17, 2021 12:52 PM **To:** Nick Eagleson < NEagleson@adcogov.org>

**Subject:** PLN2021-00011; Square Lake Subarea Plan- Request for Comments

Good Afternoon – Please see the following:

### **Request for Comments**

December 17, 2021

Case Name: Square Lake Subarea Plan

Case Number: PLN2021-00011

The Adams County Planning Commission is requesting comments on the following application: Amendment to the Adams County Comprehensive Plan for the creation of the Square Lake Subarea Plan. This request pertains to all of the Square Lake Subarea.



#### Elly Schaefer <eschaefer@migcom.com>

# **Draft Square Lake Subarea Plan for Review**

Charlie Stanfield <charlie.stanfield@rtd-denver.com>

Tue, Nov 9, 2021 at 12:08 PM

To: Elly Schaefer <eschaefer@migcom.com>

Cc: Andrew Rutz <arutz@migcom.com>, Chessy Brady <chessy.brady@rtd-denver.com>

Hi Elly,

Sorry for the delay in our feedback. We think the TOD section generally looks good. Thanks for including the TOD mission and mentioning our equitable TOD policy.

One point of feedback that I wanted to reiterate is that the TOD concept at the Park-n-Ride would likely not be financially viable as pictured. RTD would want to retain at least some of the parking at the station, and the cost of structuring that parking generally requires higher land values and fairly dense development.



Please let me know if you have any questions or need more info.

Thanks!

Charlie

### **Charlie Stanfield**

Planning Project Manager

Planning Department

he | him

o. 303.299.6901

charlie.stanfield@rtd-denver.com rtd-denver.com



Regional Transportation District 1660 Blake Street, BLK-21

Denver, CO 80202

#### We make lives better through connections.

[Quoted text hidden]



January 7, 2022

Layla Bajelan Adams County Community and Economic Development 4430 South Adams County Parkway, Suite W2000A Brighton, CO 80601

RE: Square Lake Subarea Plan, PLN2021-00011

TCHD Case No. 7426

Dear Ms. Bajelan,

Thank you for the opportunity to review and comment on the request to amend the Adams County Comprehensive Plan for the creation of the Square Lake Subarea Plan pertaining to all of the Square Lake Subarea. Tri-County Health Department (TCHD) staff has reviewed the application for compliance with applicable environmental and public health regulations and principles of healthy community design. After reviewing the draft plan, TCHD has the following comments.

### **Preserving Affordability**

Access to safe, attainable housing is directly associated with positive physical and mental health outcomes and underlies one's ability to access jobs, food, medical services, and other essentials that are vital to well-being. Studies have shown that those living in unaffordable housing, often defined as spending 30% or more of household income on rent, are more likely to report health outcomes including hypertension, depression, and arthritis.¹ Households that spend a significant percent of their income on housing have less money to spend on essentials like food and healthcare leading to higher rates of food insecurity, cost-related healthcare and prescription non-adherence, and poor mental health.² Unfortunately in the Denver Metro, the cost of housing has increased rapidly and wages have not kept up. According to the 2019 American Community Survey 5-Year estimates, 55% of occupied rental units in Adams County paid 30% or more of their household income on rent.³

As such, TCHD commends the County for incorporating a value centered on preserving affordability. Housing diversity and buildings with multiple units, including forms like townhomes, duplexes, courtyard buildings, multiplexes, and fourplexes, can help achieve a spectrum of housing options that meet the needs of the diverse residents of Adams County and contribute to walkable neighborhoods. Thus, TCHD supports the recommendation to maintain medium density to preserve existing development and support infill development. Additionally, the County could consider density bonuses for developments along Sheridan Boulevard that provide community benefits, including affordable housing units.

<sup>&</sup>lt;sup>1</sup> Pollack, CE, Griffin, BA, and J Lynch. 2010. Housing Affordability and Health Among Homeowners and Renters. American Journal of Preventive Medicine, Volume 39, Issue 6, 515-521.

<sup>&</sup>lt;sup>2</sup> Maqbool, N, Viveiros, J., M Ault. 2015. The Impacts of Affordable Housing on Health: A Research Summary. Center for Housing Policy.

<sup>&</sup>lt;sup>3</sup> United States Census. 2021. American Community Survey, Selected Housing Characteristics 2019 ACS 5-Year Estimates, Table IDDP04. Accessed 1/6/22. https://data.census.gov/cedsci/table?g=0500000US08001&tid=ACSDP5Y2019.DP04.

Square Lake Subarea Plan January 7, 2022 Page 2 of 2

## Strategies to Stabilize Berkeley Village Mobile Home Park

Manufactured home communities provide an important opportunity for affordable homeownership in our community yet they are particularly vulnerable to displacement. TCHD is encouraged by the best practice recommendations in this section of the plan. TCHD is eager to support these recommendations, including exploring an air monitoring program within the neighborhood. We will follow-up with our partners at the County to discuss these strategies and how TCHD can support.

#### **Complete Streets**

Creating safe, accessible multi-modal transportation options is vital to community well-being and access to opportunity. TCHD supports the Plan's recommendation to incorporate Complete Streets practices within the sub-area. Complete Streets Policies are one best practice to ensure the transportation system promotes all forms of transportation; one key component of Complete Streets Policies is also ensuring equity is at the root of the transportation network, beginning with equitable community engagement and metrics to both evaluate and guide investments and engagement.

### **Environmental Mitigation - Flammable Gas Overlay and Historic Landfills**

Per the recommendation, TCHD is happy to engage in ongoing dialogue with Adams County and other stakeholders regarding environmental health topics, including those related to the Flammable Gas Overlay (FGO) and historic landfills located within the planning area.

Please feel free to contact me at 720-200-1585 or aheinrich@tchd.org if you have any questions.

Sincerely,

Annemarie Heinrich Fortune, MPH/MURP Land Use and Built Environment Specialist

cc: Sheila Lynch, Keith Homersham, TCHD

From: United Power Plat Referral

To: <u>Layla Bajelan</u>

Subject: FW: PLN2021-00011; Square Lake Subarea Plan- Request for Comments

Date: Monday, December 20, 2021 3:08:59 PM

Attachments: image002.png

image004.png image005.png image006.png image007.png image008.png

PLN2021-00011; Square Lake Subarea Plan- Request for Comments.pdf

Please be cautious: This email was sent from outside Adams County

Good afternoon,

Thank you for inviting United Power, Inc. to review and comment on case# PLN2021-00011, Square Lake Subarea Plan. Unfortunately, this is outside our service territory and we are unable to comment.

Sincerely,



## **Zayda Vargas**

Right of Way Administrative Assistant

Office: 303-637-1389 | zvargas@unitedpower.com

Working Hours: Monday-Friday 8:00-4:30

**United Power** | <u>www.unitedpower.com</u> 500 Cooperative Way Brighton, CO 80603

Powering Lives, Powering Change, Powering the Future—The Cooperative Way

**From:** Nick Eagleson < NEagleson@adcogov.org> **Sent:** Friday, December 17, 2021 12:52 PM **To:** Nick Eagleson < NEagleson@adcogov.org>

Subject: PLN2021-00011; Square Lake Subarea Plan- Request for Comments

CAUTION: This email originated from outside of United Power. Do not click links or open attachments unless you recognize the sender and know the content is safe.

Good Afternoon – Please see the following:

# **Request for Comments**

December 17, 2021

Case Name: Square Lake Subarea Plan

Case Number: PLN2021-00011



#### Elly Schaefer <eschaefer@migcom.com>

# **Draft Square Lake Subarea Plan for Review**

Mike Fiore <mike@fioreandsons.com>

Mon, Nov 1, 2021 at 11:17 AM

To: Elly Schaefer <eschaefer@migcom.com>

Cc: Layla Bajelan < LBajelan@adcogov.org>, Patty McCartney < pmccartney@arvada.org>, Andrew Rutz <arutz@migcom.com>, Jay Renkens <jayr@migcom.com>

Good morning,

Thank you for sharing this with me.

I am the current owner of a 20 acre parcel that is zoned Industrial 2 on the west end of the Square Lakes area at 56<sup>th</sup> & Sheridan frontage road.

I'm still curious about why this site continues to be shown as an activity center.

I've participated in every meeting and shared the feedback that this designation is not consistent with our intended use of the property.

Yet it continues to be designated as an activity center.

Could you please explain why?

Thank you

Mike Fiore

From: Elly Schaefer <eschaefer@migcom.com> Sent: Thursday, October 28, 2021 4:21 PM

Cc: Layla Bajelan <LBajelan@adcogov.org>; Patty McCartney <pmccartney@arvada.org>; Andrew Rutz <arutz@migcom.com>; Jay Renkens <jayr@migcom.com>

[Quoted text hidden]

[Quoted text hidden]



#### Elly Schaefer <eschaefer@migcom.com>

## **Draft Square Lake Subarea Plan for Review**

Matt Hill <matt@premierrem.com>

Sun, Nov 14, 2021 at 11:35 AM

To: Elly Schaefer <eschaefer@migcom.com>

Cc: Layla Bajelan <a href="mailto:Layla Bajelan">Layla Bajelan</a> (Bajelan @adcogov.org</a>, Patty McCartney <a href="mailto:pmccartney@arvada.org">pmccartney@arvada.org</a>, Andrew Rutz <arutz@migcom.com>, Jay Renkens <jayr@migcom.com>

Thank you for everyone's hard work on this plan, I think it will bring a lot of improvements to the area. My only concern is the 52nd ave road plan in regards to removing the North side bike lane and shortening the North side sidewalk.



It would make it impossible for me to safely back out of my driveway, see picture attached. Currently the end of my truck extends into the bike lane in order for me to see past the telephone pole and retaining walls to view oncoming traffic. With the new plan I would be encroaching in the traffic lane everytime I back out to see if traffic is coming.

Myself and all the other residents on 52nd would also not be able to use the bike lanes on the South side of 52nd without walking down to Sheridan or jaywalking. As a result the bike lanes would not connect this neighborhood with the remaining Square Lakes neighborhood. I suggest putting the bike lanes on the North side or at least extending the sidewalk to 8 ft plus 2ft buffer. Or ideally leave this part of the road exactly how it is and just shorten the lanes to 11 ft wide.

Thank you so much for your time and I hope further changes can be made to the proposed plan.

Sincerely,

Matthew S. Hill Managing Broker, Owner Realtor, CRS, CNE, CDPE, RMPC

Premier Real Estate Management 501 S. Cherry St, Suite 1100 Denver, CO 80246

(720) 280-4033 Cell (303) 999-9915 Office (888) 805-1720 Fax

[Quoted text hidden]



20211114 105108.jpg 2391K

From: gabngabby@aol.com
To: Layla Bajelan

Cc: pmccartney@arvada.org

Subject: Re: Square Lake Subarea Plan- Virtual Planning Commission Hearing

Date: Thursday, January 13, 2022 1:59:09 PM

Please be cautious: This email was sent from outside Adams County

Hello Layla,

I am planning to attend tonight's meeting via phone. But just in case of connection issues, I do have a couple of questions:

1) The apartment height at the Gold Strike stop - 5 stories will be 6 stories with garage parking, making this structure to high, blocking our view of the mountains. Can this be adjusted to two story structure? with parking it would be 3 levels high. Personally, if this unit is meant to be for senior and/or ADA living, this needs to be lower for accessibility.

FYI - There is an apartment structure like this already built at Ralston and Wadsworth. The Arvada citizens have complained about how it looks - deters from Old Town's design, has parking issues in the neighborhood, blocks the view of the mountains from those on the East side of Wadsworth. It really doesn't fit the neighborhood. I do not how many apartments are rented out, but I don't think it is at full capacity in the two years it has been open.

2) The proposed future planning design for the Gold Strike Lite Rail Stop doesn't have any parking for people to use the stop. RTD originally proposed this lot for over 300 parking spaces. Where are people suppose to park in this future plan?

Thank you, and I look forward to tonight.

Christine Howland

----Original Message-----

From: Layla Bajelan <LBajelan@adcogov.org>
To: Layla Bajelan <LBajelan@adcogov.org>
Cc: Patty McCartney <pmccartney@arvada.org>

Sent: Thu, Jan 13, 2022 11:39 am

Subject: Square Lake Subarea Plan- Virtual Planning Commission Hearing

Good morning,

In light of the recent spike in COVID-19 cases, all Planning Commission and Board of County Commissioner Hearings and Study Sessions through the month of January will be held virtually.

Please use the link below for the Planning Commission Hearing.

Join Zoom Meeting

https://us06web.zoom.us/j/82533186474

Meeting ID: 825 3318 6474

Dial by your location

+1 253 215 8782 US (Tacoma)



#### Elly Schaefer <eschaefer@migcom.com>

# **Draft Square Lake Subarea Plan for Review**

Eliane Kilo <helhed66@yahoo.com> To: Elly Schaefer <eschaefer@migcom.com> Mon, Nov 15, 2021 at 10:33 AM

Greetings, Elly. Thank heavens I reminded myself to read the SLSP TODAY, as tomorrow is deadline.

I actually ENJOYED reading through... the entire thing. For me, it is interesting to see all that any such plan entails, including detailed actions, cooperating entities, time line. It reminds me of project proposals from Peace Corps Training Days.

The script is succinct, correct yet generic vocabulary (I believe I understood everything).

The blending of writing, actual photos and imagined drawings both enhanced my understanding and brought out important details.

I particularly appreciate the FGO information and the extensive action proposals (on page 57) to stabilize & 'Do Right' for the land and PEOPLE in the Manufactured Home area of this plan.

Helen Miles

Sent from my iPad

[Quoted text hidden]

<SquareLakeSubareaPlan DRAFT 102021-reduced.pdf>

Community & Economic Development Department www.adcogov.org



4430 South Adams County Parkway 1st Floor, Suite W2000B Brighton, CO 80601-8218

PHONE 720.523.6880 FAX 720.523.6967 EMAIL: epermitcenter@adcogov.org

# **Request for Comments**

Case Name: Square Lake Subarea Plan

Case Number: PLN2021-00011

October 27, 2021

The Adams County Planning Commission is requesting comments on the following application: **Amendment to the Adams County Comprehensive Plan for the creation of the Square Lake Subarea Plan.** The boundaries of the Plan are W. 60th Ave.to the north, Tennyson St. to the east, W 52nd Ave. to the south, and Sheridan Blvd. to the west. This is a joint effort with the City of Arvada.

Applicant Information: Adams County Community and Economic Development Department

4430 S. Adams County Parkway

Brighton, Colorado 80601

Please forward any written comments on this application to the Community and Economic Development Department at 4430 South Adams County Parkway, Suite W2000A Brighton, CO 80601-8216 or call (720) 523-6800 by 11/23/2021 in order that your comments may be taken into consideration in the review of this case. If you would like your comments included verbatim please send your response by way of e-mail to LBajelan@adcogov.org.

Once comments have been received and the staff report written, the staff report and notice of public hearing dates may be forwarded to you upon request. The full text of the proposed request and additional colored maps can be obtained by contacting this office or by accessing the Adams County web site at www.adcogov.org/planning/currentcases.

Thank you for your review of this case.

Kayla Bajelan

Layla Bajelan Planner II

### **PUBLICATION REQUEST**

Case Name: Square Lake Subarea Plan Case Number: PLN2021-00011

Planning Commission Hearing Date: 01/13/2022 at 6 p.m.

**Board of County Commissioners Hearing Date:** 02/01/2022 at 9:30 a.m.

Case Manager: Layla Bajelan, Long-Range Planner II, <u>LBajelan@adcogov.org</u> 720.523.6863 Request: Amendment to the Adams County Comprehensive Plan for the creation of the Square Lake

Subarea Plan

**Parcel Number (s):** Square Lake Subarea-West 52nd Avenue to the south, Sheridan Boulevard to the west, West 60th Avenue to the north, and Tennyson Boulevard to the east

**Applicant:** Adams County Community and Economic Development Department 4430 S. Adams County

Parkway Brighton, Colorado 80601

Public Hearings Location: 4430 S. Adams County Pkwy., Brighton, CO 80601

Please visit <a href="http://www.adcogov.org/bocc">http://www.adcogov.org/bocc</a> for up to date information. The full text of the proposed request and additional colored maps can be obtained by accessing the Adams County Community and Economic Development Department website at <a href="https://www.adcogov.org/planning/currentcases">www.adcogov.org/planning/currentcases</a>.

Community & Economic Development Department www.adcogov.org



4430 South Adams County Parkway 1st Floor, Suite W2000B Brighton, CO 80601-8218

PHONE 720.523.6880 FAX 720.523.6967 EMAIL: epermitcenter@adcogov.org

# **Public Hearing Notification**

Case Name: Square Lake Subarea Plan

Case Number: PLN2021-00011

Planning Commission Hearing Date: 01/13/2022 at 6:00 p.m. Board of County Commissioners Hearing Date: 02/01/2022 at 9:30 a.m.

December 16, 2022

A public hearing has been set by the Adams County Planning Commission and the Board of County Commissioners to consider the following request: Amendment to the Adams County Comprehensive Plan for the creation of the Square Lake Subarea Plan. The Square Lake Subarea is located at: West 52nd Avenue to the south, Sheridan Boulevard to the west, West 60th Avenue to the north, and Tennyson Boulevard to the east

Applicant Information: Adams County Community and Economic Development Department 4430 S. Adams County Parkway Brighton, Colorado 80601

The hearing will be held in the Adams County Hearing Room located at 4430 South Adams County Parkway, Brighton CO 80601-8216. This will be a public hearing and any interested parties may attend and be heard. The Applicant and Representative's presence at these hearings is requested. If you require any special accommodations (e.g., wheelchair accessibility, an interpreter for the hearing impaired, etc.) please contact the Adams County Community and Economic Development Department at (720) 523-6800 (or if this is a long distance call, please use the County's toll free telephone number at 1-800-824-7842) prior to the meeting date.

For further information regarding this case, please contact the Department of Community and Economic Development, 4430 S Adams County Parkway, Brighton, CO 80601, 720-523-6800. This is also the location where maps and/or text certified by the Planning Commission may be viewed.

The full text of the proposed request and additional colored maps can be obtained by contacting this office or by accessing the Adams County web site at www.adcogov.org/planning/currentcases.

Thank you for your review of this case.

Layla Bajelan, Long Range Planner II

bayla Bajelan

Case Manager

Organization Name	Last Name	First Name	Address Line 1	City State	Zip Code E-mail
Adams County CEDD Customer Service Manager Adams County POSCA Natural Resource Specialist	Berg Clark	Andrea	4430 S Adams County Pkwy 9755 Henderson Rd	Brighton CO Brighton CO	80601 aberg@adcogov.org 80601 aclark@adcogov.org
Brantner Extension Ditch Company	Clark	Aaron Aaron	9755 Henderson Rd	Brighton CO	80601 aclark@adcogov.org
Colorado Agriculture Ditch Lower Clear Creek Ditch Company	Clark Clark	Aaron Aaron	9755 Henderson Rd 9755 Henderson Rd	Brighton CO Brighton CO	80601 aclark@adcogov.org 80601 aclark@adcogov.org
Oliver Ditch	Clark	Aaron	9755 Henderson Rd	Brighton CO	80601 aclark@adcogov.org
Cavanaugh Hills & Cavanaugh Heights Home Owners Association Regional Economic Advancement Partnership	Brown Iturreria	Daryl Julio	37909 E 149th Pl PO Box 711	Keenesbur CO Strasburg CO	80643 admin@darylbrown.net 80136 admin@i-70reap.com
Sable Altura Fire District City of Westminster	Williams Gan	Hope Alexander	26900 E. Colfax Ave Public Works & Utilities	Aurora CO Westminst CO	80018 admin@sablealturafire.org agan@cityofwestminster.us
Adams County CSWB Animal Management	Lerch	Annette	4430 S Adams County Pkwy	Brighton CO	80601 alerch@adcogov.org
South Adams County Water & San Dist North Kiowa Bijou Groundwater	Moreno McClary	Abel Andrew	10200 E 102nd Ave PO Box 597	Henderson CO Fort Morga CO	80022 amoreno@sacwsd.org 80701 andy@mcclarylaw.com
STRASBURG PARKS AND REC DIST. North Pecos Water & Sanitation District	Graf Salazar	Angie Courtney	P.O. BOX 118 6900 Pecos St	STRASBURI CO Denver CO	80136 angle@strasburgparks.org 80221 ar@northpecoswater.org
City of Aurora	Tibbs	Aja	15151 E Alameda Pkwy	Aurora CO	80012 atibbs@auroragov.org
F.E.M.A. REGION VIII DENVER REGIONAL COUNCIL OF GOV	FITZPATRICK BRODERICK	BARB BILL	DFC; BLDG 710A; BOX 25267 1290 BROADWAY	DENVER CO DENVER CO	80225-026 barb.fitzpatrick@fema.gov 80203 bbroderick@drcog.org
Deer Trail School District 26J	Buchmann	BJ	PO Box 129	Deer Trail CO	80105 bbuchmann@dt26j.com
North Washington Water Users Association CASTLE ROCK DEVELOPMENT SERVICES	Chameroy	Bruce	PO Box 508 100 NORTH WILCOX STREET	Eastlake CO CASTLE RO CO	80614-050 bchameroy@yahoo.com 80104 bdetweiler@crgov.com
Public Service Company of Colorado (PSCo) dba Xcel Energy Berkeley Neighborhood Association	- Carter	- Wendy	1123 W 3rd Ave 4420 W 52nd Pl	Denver CO Denver CO	80223 bdrco@xcelenergy.com 80212 berkeleyneighborhoodassoc@gmail.com
Berkeley Sanitation District	Whitehair	Sharon	1600 W 12th Ave	Denver CO	berkeleywater@gmail.com
Rocky Mountain Rail Park Metropolitan District Adams County POSCA Director	Fallin Fanning	Brian Byron	Rail Land Company LLC 9755 Henderson Rd	Denver CO Brighton CO	80237 bfallin@rockymountainindustrials.com 80601 bfanning@adcogov.org
Hi-Land Acres Water & Sanitation District CORE Electric Cooperative	Begeman Kaufman	Gabby	10086 E 159th Ave PO Box Drawer A	Brighton CO Sedalia CO	80601 bigwind111@yahoo.com 80135 BKaufman@core.coop
Boulder Valley Conservation District	McKracken	Brooks Vanessa	9595 Nelson Rd	Longmont CO	80501 BLDRVALLEYANDLONGMONTCDS@GMAIL.COM
Adams County CSWB Code Compliance Officer Colorado Department of Transportation (CDOT)	Pettry Sheehan	Brooke Bradley	4430 S Adams County Pkwy 2829 W Howard Pl	Brighton CO Denver CO	80601 bpettry@adcogov.org 80204 bradley.sheehan@state.co.us
CITY OF NORTHGLENN	Svoboda	Brook	11701 COMMUNITY CENTER DRIVE	NORTHGLE CO	80233-806 bsvoboda@northglenn.org
Bennett Fire Protection District #7  Adams County Public Works Transportation & Mobility Planner	Connor Chovan	Captain Caleb J Chris	355 4th St 4430 S Adams County Pkwy	Bennett CO Brighton CO	80102 CalebConnor@BennettFireRescue.org 80601 cchovan@adcogov.org
Colorado Department of Public Health & Environment (CDPHE) Colorado Department of Public Health & Environment (CDPHE) - Air Pollution Control Division	Hackett Coffin	Sean Richard	4300 S Cherry Creek Dr 4300 Cherry Creek Drive S	Denver CO Denver CO	80246 cdphe_localreferral@state.co.us 80246-153 cdphe localreferral@state.co.us
Colorado Department of Public Health & Environment (CDPHE) - Hazardous Materials/Waste Management	Johannes	Caren	4300 Cherry Creek Drive South	Denver CO	80246-153 cdphe_localreferral@state.co.us
Colorado Department of Public Health & Environment (CDPHE) - Solid Waste Unit Colorado Department of Public Health & Environment (CDPHE) - Water Quality Protection District	Johannes Icenogle	Caren Bret	4300 Cherry Creek South Dr 4300 Cherry Creek Drive South	Denver CO Denver CO	80246-153 cdphe_localreferral@state.co.us 80246-153 cdphe_localreferral@state.co.us
Colorado Department of Public Health & Environment (CDPHE) - Watershed	Parachini	Dick	4300 Cherry Creek Drive South	Denver CO	80246-153 cdphe_localreferral@state.co.us
Colorado Department of Public Health & Environment (CDPHE) Hazardous Materials/Waste Management Division Colorado Department of Public Health & Environment (CDPHE) Radiation Serv Program	Johannes Weaver	Caren Kenneth	4300 Cherry Creek Drive South 4300 Cherry Creek Drive South	Denver CO Denver CO	80246-153 cdphe_localreferral@state.co.us 80246-153 cdphe_localreferral@state.co.us
Adams County Attorney Colorado Geological Survey	Fitch Carlson	Christine Jill	4430 S Adams County Pkwy 1500 Illinois Street	Brighton CO Golden CO	80601 CFitch@adcogov.org 80401 CGS LUR@mines.edu
Colorado Geological Survey: CGS_LUR@mines.edu	Carlson	Jill	Mail CHECK to Jill Carlson	со	CGS_LUR@mines.edu
Adams County Fire Protection District US Army Program Manager	Gutierrez Scharmann	Carla Charles T.	7980 Elmwood Ln. Rocky Mountain Arsenal, Building 129	Denver CO Commerce CO	80221 cgutierrez@acfpd.org 80022 charles.t.scharmann.civ@mail.mil
Mapleton School District #1 US EPA	Ciancio Christensen	Charlotte Stan	7350 N Broadway 1595 Wynkoop Street	Denver CO DENVER CO	80221 charlotte@mapleton.us 80202 christensen.stanley@epa.gov
Elbert County Community & Development Services	Stanton	Christina	215 Comanche Street	Kiowa CO	80107 christina.stanton@elbertcounty-co.gov
WEST ADAMS SOIL CONSERVATION DISTRICT Eastern Slope Rural Telephone Association	Einspahr Felzien	Cindy Clint	57 W BROMLEY LN PO Box 397	BRIGHTON CO Hugo CO	80601 cindy.einspahr@co.usda.gov 80821 clintf@esrta.com
Adams County Sheriff	Connections	Community	4430 S Adams County Pkwy	Brighton CO	80601 CommunityConnections@adcogov.org
Adams County CEDD Engineer Colorado 811 - Utility Notification Center	Engineering Sanchez	Devt. Services Carla	4430 S Adams County Pkwy 16361 Table Mountain Pkwy	Brighton CO Golden CO	80601 Contact Person May Vary Depending on Case 80403 csanchez@co811.org
METRO WASTEWATER RECLAMATION Intermountain Rural Electric Association (IREA)	SIMMONDS Contact	CRAIG Customer	6450 YORK ST. 5496 N US Hwy 85	DENVER CO Sedalia CO	80229 CSIMMONDS@MWRD.DST.CO.US 80135 customercontact@irea.coop
Adams County Fire Rescue	Wilder	Chris	3365 W. 65TH AVE.	DENVER CO	80221 cwilder@acfpd.org
PERL MACK NEIGHBORHOOD GROUP Town of Erie	MICEK - PRESIDENT Bachelder	DAN Debra	7294 NAVAJO ST. PO Box 750	DENVER CO Erie CO	80221 DANMICEK54@COMCAST.NET 80516 dbach@erieco.gov
Columbine Ranches Property Owners Association	Beaver	Dan	PO Box 1023	Brighton CO	80601 dbeaver@coloradohazard.com
Washington County HORSE CREEK METROPOLITAN DISTRICT	Chavez	Denise	150 Ash Avenue 12000 N WASHINGTON ST #100	Akron CO THORNTO! CO	80720 dchavez@co.washington.co.us 80241 ddfinley@juno.com
HORSE CREEK METROPOLITAN DISTRICT Adams County CEDD Right-of-Way	C/O FINLEY AND CO. INC. Dittmer	David	12000 N WASHINGTON ST. 4430 S Adams County Pkwy.	THORNTON CO Brighton CO	80241 ddfinley@juno.com 80601 ddittmer@adcogov.org
Deer Trail Soil Conservation District	McGhin	Tiffany	133 W Bijou Ave	Byers CO	80103 deertraileastadams@gmail.com
East Adams Soil Conservation District Denver International Airport Planning & Design	McGhin Hilaire	Tiffany Jeannette	133 W Bijou Ave 8500 Peña Boulevard	Byers CO Denver CO	80103 deertraileastadams@gmail.com 80249 denolanningreferrals@flydenver.com
Tri-Lakes Project Office	Downing	Kiel	9307 S Wadsworth Blvd	Littleton CO	80128-690 DenverRegulatoryMailbox@usace.army.mil
City & County of Denver City & County of Denver	Nurmela Nurmela	Sarah Sarah	201 W Colfax Ave 201 W Colfax Ave	Denver CO Denver CO	80202 Development.Services@denvergov.org 80202 Development.Services@denvergov.org
City of Thornton  Adams County CSWB Code Compliance Officer	Campbell Fish	Warren Doug	9500 Civic Center Dr 4430 S Adams County Pkwy	Thornton CO Brighton CO	80229 developmentsubmittals@cityofthornton.net 80601 dfish@adcogov.org
Bennett Parks & Recreation District	Schaub	Leila	455 S 1st Street	Bennett CO	80102-037 director@bennettrec.org
TODD CREEK METRO DISTRICT #2 Town of Bennett	Merkle	Deb	141 UNION BLVD 355 4th St	LAKEWOO CO Bennett CO	80228 dmccoy@sdmsi.com 80102 dmerkle@bennett.co.us
UNITED WATER Todd Creek Village Metropolitan District	HALFFIELD Summers	DON Don	4653 TABLE MOUNTAIN DR. 10450 E. 159th Ct.	GOLDEN CO BRIGHTON CO	80403 don.halffield@xcelenergy.com 80602 don@toddcreekvillage.org
Public Service Company of Colorado (PSCo) dba Xcel Energy	George	Donna	1123 W 3rd Ave	DENVER CO	80223 Donna.L.George@xcelenergy.com
TODD CREEK FARMS HOA/ HOMESTEAD MANAGEMENT Colorado Air and Space Port	Pepper Ruppel	Dana Dave	1499 W 121ST AVE 5200 Front Range Airport	WESTMINS CO Watkins CO	80234 dpepper@associacolorado.com 80137-713 druppel@adcogov.org
Bennett Fire Protection District #7	Cumley	Chief Earl	355 4th St	Bennett CO	80102 earlcumley@bennettfirerescue.org
Adams County POSCA Extension Office Denver International Airport	Hammond Brenninkmeyer	Eric Elise	9755 Henderson Rd 8500 Peña Blvd.	Brighton CO Denver CO	80601 ehammond@adcogov.org 80249 elise.brenninkmeyer@flydenver.com
Regional Transportation District (RTD) United States Postal Service	Von Fay Martinez	Paul Erlinda	1560 Broadway 7500 E 53rd Pl Ste 2222	Denver CO Denver CO	80202 engineering@rtd-denver.com 80266 Erlinda.J.Martinez@USPS.gov
Burlington Ditch Reservoir & Land Company	Craven	Eve	80 S 27th Ave	Brighton CO	80601 eve@farmersres.com
Farmers Reservoir & Irrigation Company O'Brien Canal/Burlington Ditch	Craven Craven	Eve Eve	80 S 27th Avenue 80 S 27th Ave	Brighton CO Brighton CO	80601 eve@farmersres.com 80601 eve@farmersres.com
Thornton Fire Department NORTH METRO FIRE DISTRICT	Harpring	Stephanie	9500 Civic Center Dr	Thornton CO Broomfield CO	80229-432 firedept@cityofthornton.net 80020 fireprevention@northmetrofire.org
HIGH FIVE PLAINS FOUNDATION	DOYLE - PRESIDENT	FRANK	155 NCR 157	STRASBURI CO	80136 frankdoyle@tds.net
Colorado Interstate Gas Company, L.L.C. Colorado Interstate Gas Company, L.L.C.	Zieska Zieske	Garry Garry	2 N Nevada Ave 2 N Nevada Ave	Colorado S CO Colorado S CO	8.09E+09 garry_zieske@kindermorgan.com 80903 garry_zieske@kindermorgan.com
Fisher Ditch Company	Brienza	Ruth & Gene	2030 E 68th Avenue 2030 E 68th Avenue	Denver CO	80229 gb173@outdrs.net
Fisher Ditch Company Denver Regional Council of Governments	Brienza Chiapella	Giovanni Geoffrey	1001 17th St. Suite 700	Denver CO Denver CO	80229 GBRIENZA@live.com 80202 GChiapella@drcog.org
Adams County CEDD Administrative Adams County CSWB Neighborhood Services Division	Maldonado Moon	Gina Gail	4430 S Adams County Pkwy 4430 S Adams County Pkwy	Brighton CO Brighton CO	80601 gmaldonado@adcogov.org 80601 gmoon@adcogov.org
Guardian Angel Neighborhood  Colorado Division of Wildlife	Alcaro	Greg	5353 Columbine St	Denver CO	80229 grgalcaro@aol.com
Sturgensweller	Posey Sturgenweller	Hannah Gherwin	555 Happy Canyon Road	Denver CO Brighton CO	80216-100 hannah.posey@state.co.us 80601 hausenberger@blingfoo.com
Welch's Hilltop Acres Architectural Control Committee HAZELTINE HEIGHTS WATER & SANITATION	Baca SABIN	Henry KEITH	15271 Parkview Dr P.O. BOX 38	Brighton CO HENDERSO CO	80603 henrygo1125@gmail.com 80640 hhw_sd@comcast.net
Division of Mining and Reclamation Safety	Ebert	Jared	Colorado Department of Natural Resources	Denver CO	80203 jared.ebert@state.co.us
TDS Telecommunications, dba Strasburg Telephone Co United States Postal Service	Pahl Eddleman	Jared Jason	63070 Nels Anderson Rd	Bend OR	97703 Jared.Pahl@tdstelecom.com Jason.G.Eddleman@usps.gov
Adams County CEDD Building Safety	Blair	Justin	4430 S Adams County Pkwy	Brighton CO	80601 JBlair@adcogov.org 80601 ibradford@brightonco.gov
City of Brighton Planning Tri-State Generation and Transmission Association, Inc.	Bradford Davis	Jason Jon P	500 S 4th Ave 1100 W 116th Ave	Brighton CO Westminst CO	80234 jdavis@tristategt.org
ADAMS ARAPAHOE SCHOOL DISTRICT 28J Colorado Department of Agriculture	Hensley Gurr	Joshua Jenifer	15701 E 1ST AVE STE 206 305 Interlocken Pkwy	AURORA CO Broomfield CO	80011 jdhensley@aurorak12.org 80012 jenifer.gurr@state.co.us
Farmers & Gardners Ditch Company	Barela	Geri	Denver Water Board	Denver CO	80254 jerry.foster@denverwater.org
Westminster Fire Department Riverdale Farms Homeowners Association	Gagliano Hunt	Lt. Jim Jonah G	9110 Yates St 3250 E 85th Ave	Westminst CO Thornton CO	80031 jgaglian@cityofwestminster.us 80229 jhunt@ochhoalaw.com
City of Thornton Todd Creek Village Metropolitan District	Kaiser Ogé	James Jimmy	12450 Washinton St Equinox Land Group	Thornton CO BRIGHTON CO	80241 jim.kaiser@thorntonco.gov 80602 jimmy@equinoxland.com
Community Resource Services	Baird	Ellis	7995 E Prentice Ave	Greenwooi CO	80111-271 jmeggers@crsofcolorado.com
South Adams County Water & Sanitation District Colorado Division of Water Resources	Jeff Williams	Nelson Joanna	10200 E 102nd Avenue Office of State Engineer	Henderson CO Denver CO	80640 jnelson@sacwsd.org 80203 joanna.williams@state.co.us
Fulton Ditch Company Signal Ditch	Crowley	Jody Jody	Law Offices of Brice Steele, PC Law Offices of Brice Steele, PC	Brighton CO Brighton CO	80601-317 jody@steelepc.com 80601 jody@steelepc.com
DEPT OF NATURAL RESOURCES /CWCB	Crowley HAUCK	KEVIN	721 STATE CENTENNIAL BLDG	DENVER CO	80203 joe.busto@state.co.us
Colorado Oil & Gas Conservation C	Crowley		1120 Lincoln St #801	Denver CO	80203 joe.busto@state.co.us 80203-213 john.noto@state.co.us 80249-636 john.sweeney@faa.gov
Colorado Oli & Gas Conservation C FEDERAL AVIATION ADMINISTRATION North Lincoli Water and Sanitation District	Crowley HAUCK Noto Sweeney HINOJOS	KEVIN John John JORGE	1120 Lincoln St #801 26805 E 68TH AVENUE, #224 1560 Broadway	Denver CO DENVER CO Denver CO	80203-213 john.noto@state.co.us 80249-636 john.sweeney@faa.gov 80202 jorge.hinojos@tetratech.com
Colorado Oil & Gas Conservation C FEDERAL AVIATION ADMINISTRATION	Crowley HAUCK Noto Sweeney	KEVIN John John	1120 Lincoln St #801 26805 E 68TH AVENUE, #224	Denver CO DENVER CO	80203-213 john.noto@state.co.us 80249-636 john.sweeney@faa.gov
Colorado OII & Gia Conservation C FEDERAL AVANTON ADMINISTRATION North Lincoln Water and Sanitation District Colorado State Leitricial Board WESTRINISTER SCHOOL DISTRICT ISO DENNER POSTRIATERS CHOOL DISTRICT ISO DENNER POSTRIATERS OFFICE	Crowley HAUCK Noto Sweeney HINOJOS Young Peterson RODRIQUEZ	KEVIN John John JORGE Joyce Jackie JOSE	1120 Lincoln St #801 26805 E 68TH AVENUE, #224 1560 Broadway 1560 Broadway 7002 Raleigh Street 7300 53PL RM 1108	Denver CO DENVER CO Denver CO Denver CO WESTMINS CO DENVER CO	80203-213 john.noto@state.co.us 80204-956 john.sweney@flaa.gov 80202 jorge.hinojos@eteratech.com 80202 jorge.young@state.co.us 80030 jpeterson@adams50.org 80266 jrodriqu@email.usps.gov
Colorado OII & Gia Conservation C FEDERAL, AVANTON ADMINISTRATION North Lincoln Water and Sanitation District Colorado State Lectrical Board WESTMINISTER SCHOOL DISTRICT #50 DENNER POSTMASTERS OFFICE Creekide South Estates Metro District Regional Economic Advancement Partnership	Crowley HAUCK Noto Sweeney HINOJOS Young Peterson RODRIQUEZ Ankele Tanaka Waldron Iturreria	KEVIN John John JORGE Joyce Jackie JOSE White Bear Julio	1120 Lincoln St #801 26805 E 68TH AVENUE, #224 1560 Broadway 1560 Broadway 7002 Raleigh Street 7300 S3PL RM 1108 2154 East Commons Avenue, Suite 2000 PO Box 711	Denver CO DENVER CO Denver CO Denver CO WESTMINS CO DENVER CO Centennial CO Strasburg CO	80039-131 John.noto@state.co.us 80020-131 John.noto@state.co.us 80020 Jorge.hinojos@steratech.com 80020 Jorge.young@state.co.us 80030 Jpeterson@sdams50.org 80026 Jording@email.usps.gov 80122 Janaka@wbapc.com 80136 Julio.turersi@iP.Toresp.com
Colorado OII & Gia Conservation C FEDERAL, AVANTON ADMINISTRATION North Lincoln Water and Sanitation District Colorado State Lectrical Board WESTMINISTER SCHOOL DISTRICT #50 DENNER POSTMASTERS OFFICE Creekside South Estates Metro District Regional Economic Advancement Partnership JEFFERSON COUNTY Denver Water	Crowley HAUCK Noto Sweeney HINOJOS Young Peterson RODRIQUEZ Ankele Tanaka Waldron	KEVIN John John JORGE Joyce Jackie JOSE White Bear	1120 Lincoln St #801 26805 E 68TH AVENUE, #224 1560 Broadway 1560 Broadway 7002 Raleigh Street 7300 S3PL RM 1108 2154 East Commons Avenue, Suite 2000	Denver CO DENVER CO Denver CO Denver CO WESTMINS CO DENVER CO Centennial CO	82023-213 John.noto@state.co.us 80249-636 John.sveeney@faa.gov 80202 Jorge.hinojos@state.co.us 80202 Jorge.young@state.co.us 80303 Jorgesson@adams50.org 80266 Jordriqu@email.usps.gov 80212 Jjanaka@wbapc.com
Colorado OII & Gas Conservation C FEBREAL AVAITON ADMINISTRATION North Liscoln Water and Sanitation District Colorado State Electrical Board WESTMINISTR'S CHOOL DISTRICT ISSO DENVER POSTMASTER'S OFFICE Creekide South Estates Metro District Regional Economic Advancement Partnership JEFFERSON COUNTY Denver Water Denver Water Denver Water	Crowley HAUCK Noto Sweeney HINCIOS Young Peterson KODRIQUEZ Ankele Tanaka Waldron Iturreria WULFORTH Naso	KEVIN John John JORGE Joyce Jackie JOSE White Bear Julio JOHN Kela	1120 Lincoln St #801 28805 E 6811 AVENUE, #224 1508 Broad-way 1560 Broad-way 1560 Broad-way 1560 Broad-way 1560 Broad-way 1215 E ast Commons Avenue, Suite 2000 PD Box 711 100.IFFERSON CO PKWY STE 3550 4455 W. 58th Ave 4455 W. 58th Ave	Denver CO DENVER CO Denver CO Denver CO WESTMINS CO DENVER CO Centennial CO Strasburg CO GOLDEN CO Arvada CO	8003-2-13 John notol@state cous 8004-545 John sweeney@fisa.gov 80020 Jorge hinglosg fetratech.com 80020 Jorge hinglosg fetratech.com 80030 Jorge sweeney@fisa.gov 80030 Jorge sweeney@fisa.gov 80121 Zanska@wbapc.com 80135 Julio.tureriage?-Tireap.com 80136 Julio.tureriage?-Tireap.com 80140 Jordinofige/fic.ous 80000 Kela.Naso@deneverwater.org 80000 Kela.Naso@deneverwater.org
Colorado OII & Gas Conservation C FEBERAL AVARIONA (ADMINISTRATION North Lincoln Water and Sanitation District Colorado State Electrical Board WESTMINISTER SCHOOL DISTRICT ISSO DENVER POSTMASTER'S OFFICE Creekside South Estates Metro District Regional Economic Advancement Partnership IEFFERSON COUNTY Denver Water Adms County CSWB Code Compliance Officer Addms County CSWB Code Compliance Officer	Crowley HAUCK Noto Sweeney HINOJOS Young Peterson RODROULEZ Ankele Tanaku Waldron WOLFORTH Naso Gress Gress Gress	KEVIN John John JORGE Joyce Jackie JOSE White Bear Julio JOHN Kela Kerry Katie	1120 Lincoln St #801 28805 E 68TH AVENUE, #224 1508 Broadway 7002 Ralegh Street 7300 53PL RM NOT SWEET BOOD 7100 53PL RM NOT SWEET BOOD 710 802 711 100 51 SWEET BOOD SWEET BOOD 100 51 SWEET BO	Denver CO DENVER CO Denver CO Denver CO WESTMINS CO DENVER CO Centennial CO Strasburg CO GOLDEN CO Arvada CO Arvada CO Brighton CO Westminst CO	80003-13 John notol@state.co.us 80024-536 John sweeney@fisa.gov 80020. Jorge hinglosg@stratech.com 80020 Jorge hinglosg@stratech.com 80030 Jpeterson@adams50.org 80026 Jorden@email.usps.gov 801012 Janshas@whopc.com 80136 Julio.ltureriage!-Tireap.com 80136 Julio.ltureriage!-Tireap.com 801020 Kela.Naso@deneverwater.org 80000 Kela.Naso@deneverwater.org 80000 Kela.Naso@deneverwater.org 80000 Kela.Naso@deneverwater.org 80000 Kela.Naso@deneverwater.org 80000 Kela.Naso@deneverwater.org 80000 Kela.Raso@deneverwater.org 80000 Kela.Raso@deneverwater.org 80001 kgress@adcogov.org
Colorado OII & Gia Conservation C FEDERAL, AVANTONA ADMINISTRATION North Lincoln Water and Sanitation District Colorado State Lectrical Board WESTRINISTER SCHOOL DISTRICT #50 DENNER POSTRIASTERS OFFICE Creekside South Estates Metro District Regional Economic Advancement Partnership JEFFERSON COUNTY Denver Water Denver Water Adms County CSWB Code Compliance Officer	Crowley HAUCK Noto Sweeney HINOJOS Young Petenson RODRIQUEZ Ankele Tanaka Waldron Itureria WOLFORTH Naso Gress	KEVIN John John JORGE Joyce Jackie JOSE White Bear Julio JOHN Kela Kela Kerry	1120 Lincoin St #801 2809 E 681 AVENUE, #224 1500 Broadway 7002 Raleigh Street 7300 S3PL RM 1108 2154 East Commons Avenue, Suite 2000 P0 8oz 711 100 IEFFERSON CO PKWY STE 3550 4455 W 58th Ave 4455 W 58th Ave 4450 S Adams County Pkwy	Denver CO DENVER CO Denver CO Denver CO Denver CO DENVER CO CENTERNIA CO GOLDEN CO Arvada CO Arvada CO Brighton CO	8003-13 John.noto@state.co.us 80249-536 John.sweeney@flaa.gov 80202 Jorge.hinglosgletratech.com 80203 Jorge-young@state.co.us 80303 Jeeterson@adams50.org 80205 Jordengelemail.usps.gov 80122 Janaka@whapc.com 80131 Julio.tureria@ji-70rap.com 80139 Julio.tureria@ji-70rap.com 80139 Julio.tureria@ji-70rap.com 80139 Julio.tureria@ji-70rap.com 80139 Julio.sweeneyeeneyeeneyeeneyeeneyeeneyeeneyeen
Colorado Oil & Gia Conservation C FEDERAL AVANTON ADMINISTRATION North Lincoln Water and Sanitation District Colorado State Electrical Board WESTMINISTER SCHOOL DISTRICT #50 DENNER POSTMASTERS OFFICE Creekside South Estates Metro District Regional Economic Advancement Partnership JEFFERSON COUNTY Denver Water Denver Water Adams County Human Services Adams County Ruman Services Adams County R	Crowley HAUCK Noto Sweeney HINOJOS Young Petenson RODRIQUEZ Ankele Tanaka Waldron Itureria WOLFORTH Naso Gress Grego Keele LLYOD MARTENS	KEVIN John John JORGE Joyce Jackie JOSE White Bear Julio JOHN Kela Kela Kerry Katie Katie KEN KEVIN	1120 Lincoin St #801 2880 E 681 AVENUE, #224 1560 Broadway 7002 Raleigh Street 7300 S3PL RM 1108 2154 East Commons Avenue, Suite 2000 PD 8ox 711 100 IFFERSON CO PKWY STE 3550 4455 W S8th Ave 4455 W S8th Ave 4455 W S8th Ave 11860 Pecos St 4305 A dams County Pkwy 11860 Pecos St 4305 A dams County Pkwy 1454 MARKET ST. #260 P.O. 80X 738	Denver CO Denver CO Denver CO Denver CO Denver CO DENVER CO Centennial CO Strasburg CO GOLDEN CO Arvada CO Brighton CO Brighton CO DENVER CO DENVER CO DENVER CO FORT MORC CO	8003-13 John.noto@state.co.us 80204-936 John.sweeney@flaa.gov 80202 Jorge.hinglosgletratech.com 80203 Jorge-young@state.co.us 80003 Jeeterson@adams50.org 80206 Jorden@email.usps.gov 80122 Janaka@wabgo.com 80139 Julio.tureria@jv.Torap.com 80149 Jwolfon@jeffc.ous 80002 Kela Naso@denewrater.org
Colorado Oil & Gia Conservation C FEDERAL AVANTON ADMINISTRATION North Lincoln Water and Sanitation District Colorado State Electrical Board WESTRINISTER SCHOOL DISTRICT #30 UNESTRINISTER SCHOOL DISTRICT #30 UNENER POSTRIANETERS OFFICE Creekside South Estates Metro District Creekside South Estates Metro District Regional Economic Advancement Partnership JEFFESON COUNTY DEPORT WHITE Denore Water Adms County CSWB Code Compliance Officer Adams County CEOD Environmental Services Division REGIONAL AND ROUNTY COUNCIL	Crowley HAUCK Noto Sweeney HINOJOS Young Peterson HODROUGEZ Ankele Tanaka Waldron HUMPOHTH NASO Gress Gress Gress Gresp Keefe LLYOD	KEVIN John John JORGE Joyce Jackie JOSE White Bear Julio JOHN Kela Kerry Katie Katie KEN	1120 Lincoln St #801 28805 E 6811 AVENUE, #224 1508 Broadway 7002 Ralegh Street 7300 5391 EM NOT ST WARD ST WARD 7002 Ralegh Street 7300 5391 EM NOT ST WARD ST WARD 700 ST WARD ST WARD ST WARD ST WARD 700 ST WARD ST WARD ST WARD 4300 5 Adams County Placy 11800 Pecos St 4430 5 Adams County Placy 11800 Pecos St 4430 5 Adams County Placy 1455 MARC ST WARD ST WARD 1455 WARD ST WARD S	Denver CO DENVER CO Denver CO Denver CO WESTMINIS CO DENVER CO Centennial CO Strasburg CO GOLDEN CO Arvada CO Brighton CO Westminst CO Brighton CO DENVER CO DENVER CO	80029-133 John.noto@state.co.us 80029-536 John.weenengeffaa.gov 80020 Jorge.hinglogs@steratech.com 80020 Jorge.hinglogs@steratech.com 80020 Jorge.young@state.co.us 80030 Jorderson@sdamisSo.org 80026 Jordeng@email.usps.gov 80122 Jannka@whogo.com 80130 Jordeng@email.usps.gov

Tri-County Health Department					
	Lynch	Sheila	6162 S Willow Dr	Greenwooi CO	80111 landuse@tchd.org
Adams County Treasurer	Culpepper	Lisa	4430 S Adams County Pkwy	Brighton CO	80601 lculpepper@adcogov.org
City of Brighton - Urban Renewal Authority Strasburg Fire Protection District #8	Hines	Liz	22 S 4th Ave, 3rd Floor PO Box 911	Brighton CO Strasburg CO	80601   Igonzales@brightonco.gov 80136   Ihines@svfd8.org
Mile High Water Company	Stone	Harry	PO Box 434	Broomfield CO	80038 lionconsult1@centurylink.net
Greatrock Water District	Johnson	Lisa	Clifton Larson Allen, LLP	Greenwooi CO	80111 lisa.johnson@claconnect.com
Riverdale Peaks Metro District Adams County School District 14	Johnson Rodriguez	Lisa	141 Union Blvd, Suite 150 4211 E 68th Ave	Lakewood CO Commerce CO	80228 ljohnson@sdmsi.com 80022 lrodriguez@adams14.org
Crestview Water & Sanitation District	Terry	Leo Mitchell	PO Box 666	Westminst CO	80032 Irodriguez@adams14.org 80036 manager@crestviewwater.com
Henrylynn Irrigation District	Baumgartner	Rodney	29490 Rd 14	Keenesbur CO	80643 manager@henrylyn.com
CREEKSIDE SOUTH ESTATES	MARTIN - PRESIDENT	STEVE	10700 E. 157TH CT.	BRIGHTON CO	80602 martinccinc@msn.com
WELD COUNTY SCHOOL DIST. RE-3J ADAMS 12 FIVE STAR SCHOOLS	WADE SCHAEFER - PLANNING MANAGER	MARVIN MATT	P.O. BOX 269 1500 E. 128TH AVENUE	KEENESBU CO THORNTO! CO	80643 marvin@rebel-net.tec.co.us 80241 matt.schaefer@adams12.org
City of Aurora - Aurora Water	Brown	Marshall	15151 E Alameda Pkwy	Aurora CO	80012 mbrown@auroragov.org
Adams County CEDD Economic Development	Daffron	Max	4430 S Adams County Pkwy	Brighton CO	80601 mdaffron@adcogov.org
North Washington Street Water & San Dist	DeMattee	Mike	3172 E 78th Ave	Denver CO	80229 mdemattee@nwswsd.com
Byers Fire Protection District Adams County Constiuent Services	Disher Gorenc	Chief Michael Matt	PO Box 85 4430 S Adams County Pkwy	Byers CO Brighton CO	80103 mdisher@byersfire.org 80220 mgorenc@adcogov.org
Adams County Assessor	Grondalsky	Margaret	4430 S Adams County Pkwy	Brighton CO	80601 MGrondalski@adcogov.org
Barr Lake State Park	Seubert	Michelle	13401 Piccadilly Rd	Brighton CO	80603 michelle.seubert@state.co.us
Eastern Adams County Metropolitan District	Serra, III	Mike	270 St. Paul Street, Suite 300	Denver CO	80206 mike.serra@paulscorp.com
Eastern Adams County Metropolitan District Sand Creek Metropolitan District	Serra, III Serra III	Mike Mike	270 St. Paul Street 100 St Paul Street	Denver CO Denver CO	80206 mike.serra@paulscorp.com 80206 mike.serra@paulscorp.com
Strasburg School District 31J	Johnson	Monica	56729 E Colorado Ave	Strasburg CO	80136 mjohnson@strasburg31j.com
Pecos Park Logistics Park Metro District	Mitchell	Matt	4221 Brighton Blvd	Denver CO	8.02E+08 mmitchell@westfield-co.com
Adams County POSCA Deputy Director	Pedrucci	Marc	9755 Henderson Rd	Brighton CO	80601 mpedrucci@adcogov.org
Allen Ditch Adams County CEDD Community Development	Pedrucci	Marc Melissa	9755 Henderson Rd 4430 S Adams County Pkwy	Brighton CO Brighton CO	80601 mpedrucci@adcogov.org 80601 mscheere@adcogov.org
COLORADO DEPT OF TRANSPORTATION	Scheere HAYES	PATRICIA	2000 S. HOLLY	Brighton CO DENVER CO	80222 nashat.sawaged@dot.state.co.us
Adams County Budget & Finance Director	Duncan	Nancy	4430 S Adams County Pkwy	Brighton CO	80601 nduncan@adcogov.org
Welby Citizen Group	Frank	Norma	7401 Race St	Denver CO	80229 nfrank@coloradolighting.com
COLORADO STATE FOREST SERVICE	HALL	NORLAND	PO BOX 368	FORT MOR CO	80701-363 nhall@lamar.colostate.edu
El Paso County North Lincoln Water and Sanitation District	Ruiz -	Nina -	2880 International Cir	Colorado S CO CO	80910 ninaruiz@elpaso.com nlwsdistrict1@gmail.com
Hawk Ridge Subdivision (Northside Mgmt%	Steve	Blackwood	P.O. Box 1324	Eastlake CO	80614 nsmcommunity@gmail.com
City of Commerce City	Yusuf	Omar	7887 E 60th Ave	Commerce CO	80022 oyusuf@c3gov.com
Eastern Slope Rural Telephone Association Denver Water	White Peloquin	Patricia Paul	403 3rd Ave 4455 W 58th Ave	Hugo CO Arvada CO	80821 patw@esrta.com 80002 paul.peloquin@denverwater.org
Denver Water	Peloquin	Paul	4455 W 58th Ave	Arvada CO	80 paul.peloquin@denverwater.org
Morgan County	Cherry	Pam	231 Ensign Street	Fort Morga CO	80701 pcherry@co.morgan.co.us
Strasburg Fire Protection District #8	Conroy	Patrick	PO Box 911	Strasburg CO	pconroy@svfd.org
Aloha Beach City of Broomfield	Gillan Bertanzetti	Perditta Anna	3124 W 62nd Ave 1 Decomes Dr	Denver CO Broomfield CO	80221 perditta@comcast.net 80020 planning@broomfield.org
CITY OF WESTMINSTER	McConnell	Rita	4800 W 92ND AVE.	WESTMINS CO	80031 planning@cityofwestminster.us
Douglas County	Gates	CI	100 Third St	Castle Roci CO	80104 PlanReferralRequest@douglas.co.us
South Adams County Fire District	Division	Fire Prevention	6050 Syracuse St	Commerce CO	80022 planreview@sacfd.org
BRIGHTON FIRE DISTRICT East Cherry Creek Valley (ECCV)	Bednarcik Felipe	Elizabeth Brandon	500 S 4th Ave 6201 South Gun Club Rd	Brighton CO Aurora CO	80601 planreviews@brightonfire.org 80016 planreviews@eccv.org
United Power	Riblett	Samantha	500 Cooperative Way	Aurora CO Brighton CO	80016 planreviews@eccv.org 80603 platreferral@unitedpower.com
Century Link	Easement	NRE		со	PLTs ONLY: nre.easement@centurylink.com
Century Link	Osbourne	Joseph		co	RCUs only: joseph.osborne@centurylink.com
Century Link, Inc Adams County CSWB Code Compliance Officer	Miller	Ken	5325 Zuni St, Rm 728 4430 S Adams County Pkwy	Denver CO Brighton CO	80221 RCUs ONLY: kenneth.r.miller@lumen.com 80601 rdodge@adcogov.org
Eagle Shadow Metropolitan District No 1	Dodge Dvkstra	Ryan Russell W	Spencer Fane	Denver CO	80203 rdykstra@spencerfane.com
Arapahoe Couny	Yeckes	Jan	6924 S Lima St	Centennial CO	80112 referrals@arapahoegov.com
Eastern Slope Rural Telephone Association	Koch	Renae	403 3rd Ave	Hugo CO	80821 renaek@esrta.com
Deer Trail Fire Department	Loveless	Chief Richard	PO Box 257	Deer Trail CO	80105 rloveless.dtfire@gmail.com
WIGGINS SCHOOL DIST. RE50J WELBY HERITAGE FOUNDATION	LITTLE O'DORISIO	DR. SHAROL ROBIN	320 CHAPMAN ST 7403 RACE ST	WIGGINS CO DENVER CO	80654 miller@wiggins50.k12.co.us 80229 robinodo@vahoo.com
BENNETT SCHOOL DISTRICT 29J	Purdy	Robin	615 7TH ST.	BENNETT CO	80102 robinp@bsd29j.com
HAZARDOUS WASTE MGMT	ROTHENMEYER, P.E.	WILLIAM H.	1595 WYNKOOP ST 8EPR-B	DENVER CO	80202 rothenmeyer.william@epa.gov
Central Colorado Water Conservancy District	Ray	Randy	3209 W 28th Street	Greeley CO	80634 rray@ccwcd.org
Adams County Sheriff Adams County CSWB Code Compliance Officer	Reigenborn Martinez	Rick Rudy	4430 S Adams County Pkwy 4430 S Adams County Pkwy	Brighton CO Brighton CO	80601 rreigenborn@adcogov.org 80601 rrmartinez@adcogov.org
Union Pacific Railroad	Carroll	Rod	1400 Douglas St Stop 1690	Omaha NE	68179 rscarroll@up.com
Quail Hill Homeowners Association	Settergren	Randy	14602 Kalamath Ct	Westminst CO	80020 rsettergren@msn.com
City of Arvada	Smetana	Rob	8101 Ralston Rd	Arvada CO	80002 rsmetana@arvada.org
City of Federal Heights South Adams County Fire District	Stavros Weigum	Renae Randall	2380 W 90th Ave 6050 Syracuse St	Federal He CO Commerce CO	80260 rstavros@fedheights.org 80022 rweigum@sacfd.org
Sunset Vista Estates Homeowners Association	Quillen	Sarah	15955 Jackson St	Brighton CO	80602 sarah@boulderauto.com
Aurora Fire Rescue	Wright	Steven	15151 E Alameda Pkwy	Aurora CO	80012-155 sdwright@auroragov.org
Adams County Public Works Construction Inspection	-	-	4430 S Adams County Pkwy	Brighton CO	80601 Send to Case Engineer
Adcom911 North Metro Fire District	Gerhardt Gosselin	Scott Steve	7321 Birch St 101 Spader Way	Commerce CO Broomfield CO	80022 sgerhardt@adcom911.org 80020 sgosselin@northmetrofire.org
North Metro Fire District  Northridge Estates at Gold Run HOA	Lussier	Shane	2305 Canyon Blvd	BOULDER CO	80302 shane@cchoapros.com
GOAT HILL	WHITEHAIR	SHARON	2901 W 63RD	DENVER CO	80221 sharonwhitehair@gmail.com
South Adams County Water & San Dist	Maier	Sharleen	10200 E 102nd Avenue	Henderson CO	80022 smaler@sacwsd.org
Colorado Department of Transportation (CDOT)	Loeffler	Steve	2829 W Howard Pl	Denver CO	80204 steven.loeffler@state.co.us
Colorado Department of Transportation (CDOT)  Arvada Fire Department	Loeffler Parker	Steve Steven	2829 W Howard PI 7903 Alison Way	Denver CO Arvada CO	80204 steven.loeffler@state.co.us 80005 steven.parker@arvadafire.com
Mile High Water Company	Stone	Harry	PO Box 434	Broomfield CO	80038 stoneracing40@aol.com
Strasburg Water & Sanitation Dist	Griffin	Tracy	PO Box 596	Strasburg CO	80136 strawatemsan@tds.net
Mile High Flood District	Mehan Vander Wall	Kelsey	2480 W 26th Ave Seter & Vander Wall. P.C.	Denver CO	80211 submittals@mhfd.org
Aberdeen Metropolitan District, No. 1 Aspen Hills Metropolitan District	Vander Wall Vander Wall	Barbara Barbara	Seter & Vander Wall, P.C. Seter & Vander Wall, P.C.	Greenwooi CO Greenwooi CO	80111 svw@svwpc.com 80111 svw@svwpc.com
Eagle Creek Metropolitan District	Vander Wall	Barbara	Seter & Vander Wall, P.C.	Greenwooi CO	80111 svw@svwpc.com
WRIGHT FARMS METRO DISTRICT	SETER, ESQ.	KIM J.	7400 E ORCHARD RD STE 3300	GREENWO CO	80111 svw@svwpc.com
	Wilde	Stephanie			
Adams County Riverdale Animal Shelter	ALLEN		12155 Park Blvd	Brighton CO	80601 swilde@adcogov.org
Adams County Riverdale Animal Shelter ADAMS COUNTY ECONOMIC DEV. Southeast Weld Fire Protection District	ALLEN Beach	TRICIA	12155 Park Blvd 12000 N. PECOS ST., STE 100 95 W Broadway Ave	WESTMINS CO	80234-349 tallen@adamscountyed.com
ADAMS COUNTY ECONOMIC DEV.	ALLEN Beach Larson		12000 N. PECOS ST., STE 100		
ADAMS COUNTY ECONOMIC DEV. Southeast Wed Fire Protection District Box Elder Estates Home Owners Association Eastern Slope Rauf Telephone Asso, Inc	Beach Larson Simmons	TRICIA Chief Tom Todd Tobe	12000 N. PECOS ST., STE 100 95 W Broadway Ave 3190 S. Vaughn Way PO Box 397	WESTMINS CO Keenesbur CO Aurora CO Hugo CO	80234-349 tallen@adamscountyed.com 80643 tbeach@seweldfire.org 8.02E+09 tlarson@servicepluscm.com 80821 tobes@esrta.com
ADMAS COUNTY ECONOMIC DEV. Southeast Weld Fire Protection District But Elef States Home Owners Association Eastern Slope Rural Telephone Asso, inc Weld County	Beach Larson Simmons Parko	TRICIA Chief Tom Todd Tobe Tom	12000 N. PECOS ST., STE 100 95 W Broadway Ave 3190 S. Vaughn Way PO Box 397 1555 N 17th Ave	WESTMINS CO Keenesbur CO Aurora CO Hugo CO Greeley CO	80234-349 tallen@adamscountyed.com 80643 theach@seweldfire.org 8.02E+09 tlarson@servicepluscm.com 80821 tobes@esrta.com 80631 tparko@weldgov.com
ADMAS COUNTY ECONOMIC DEV. Southeast Med Fire Protection District Box Elder Estates Home Owners Association Eastern Slope Rural Telephone Asso, inc Well County BYENS SCHOOL IDSTRICT 32/ City of Federal Heights	Beach Larson Simmons	TRICIA Chief Tom Todd Tobe Tom TOM Tim	12000 N, PECOS ST., STE 100 95 W Broadway Ave 3190 S. Vaughn Way PO Box 397 1555 N 17th Ave 444 E FRONT ST 2380 W 90th Ave	WESTMINS CO Keenesbur CO Aurora CO Hugo CO	8033-4-34 tallen@adamscountyed.com 90631 beach@seweldfie.org 8.02E+09 tlarson@servicepluscm.com 80821 tobes@esta.com 80631 tparko@weldgov.com 80103 turrell.tom@byers.k12.co.us 80260 twilliams@fedhegbist.org
ADAMS COUNTY ECONOMIC DEV. Southeast Wed if per Potection District Box Elder Estates Home Owners Association Eastern Sippe Rigard Telephone Asso, Inc Weld County BYERS SCHOOL DISTRICT 32! City of Federal Heights Commerce City North Infra GID	Beach Larson Simmons Parko TURRELL Williams Wilson	TRICIA Chief Tom Todd Tobe Tom TOM TIM Tim Theresa	12000 N. PECOS ST., STE 100 95 W Broadway Ave 3190 S. Vaughn Way PO Box 397 1555 N 17th Ave 444 E FRONT ST 2380 W 90th Ave 7887 E 60th Ave	WESTMINS CO Keenesbur CO Aurora CO Hugo CO Greeley CO BYERS CO Federal He CO Commerce CO	80334-349 tallen@adamscountyed.com 80543 beach@seweldfier org 8.02£409 tlarson@servicepluscm.com 805811 tboss@estria.com 80581 tparko@weldgov.com 80581 tparko@weldgov.com 80503 tbuffl.com@bysr.ki2.co.us 802050 twilliams@fedheights.org 80022 twilliams@fedheights.org
ADMAS COUNTY ECONOMIC DEV.  Southeast Weld Fire Potection District Box Elder Estates Home Owners Association Eastern Slope Rural Telephone Asso, inc Weld County BYERS SCHOOL DISTRICT 32) City of Federal Heights Commerce City North Infra GID VANNER SCHOPORT CORP.	Beach Larson Simmons Parko TURRELL Williams Wilson Gann	TRICIA Chief Tom Todd Tobe Tom TOM Tim Theresa Becky	12000 N. PECOS ST., STE 100 95 W Broadway Ave 3190 S. Vaughn Way PO Box 397 1555 N 17th Ave 444 E FRONT ST 2380 W 90th Ave 7887 E 60th Ave PO BOX 55	WESTMINS CO Keenesbur CO Aurora CO Hugo CO Greeley CO BYERS CO Federal He CO Commerce CO BRIGHTON CO	8023-434 Inlien@adamscountyed.com 80643 Thes-fibe-sevedifie org 8021-09 Itanon@sevir.cepluscm.com 80821 Ibbes@serta.com 80831 tohes@serta.com 80831 tohes@serta.com 80830 tohes@
ADAMS COUNTY ECONOMIC DEV. Southeast Wed if per Potection District Box Elder Estates Home Owners Association Eastern Sippe Rigard Telephone Asso, Inc Weld County BYERS SCHOOL DISTRICT 32! City of Federal Heights Commerce City North Infra GID	Beach Larson Simmons Parko TURRELL Williams Wilson	TRICIA Chief Tom Todd Tobe Tom TOM TIM Tim Theresa	12000 N. PECOS ST., STE 100 95 W Broadway Ave 3190 S. Vaughn Way PO Box 397 1555 N 17th Ave 444 E FRONT ST 2380 W 90th Ave 7887 E 60th Ave	WESTMINS CO Keenesbur CO Aurora CO Hugo CO Greeley CO BYERS CO Federal He CO Commerce CO	80334-349 tallen@adamscountyed.com 80543 beach@seweldfier org 8.02£409 tlarson@servicepluscm.com 805811 tboss@estria.com 80581 tparko@weldgov.com 80581 tparko@weldgov.com 80503 tbuffl.com@bysn.ki2.co.us 802050 twilliams@fedheights.org 80022 twilliams@fedheights.org
ADAMS COUNTY ECONOMIC DEV. Southeast Weld Fire Protection District Bo Eider Estates Home Owners Association Eastern Sippe Rigard Telephone Asso, Inc Weld County BYERS SCHOOL DISTRICT 32! City of Federal Heights Commerce Gity North Infra GID VANAIRE SKYPORT CORP. VANAIRE SKYPORT CORP. Century Link WADLEY FARMS HOA	Beach Larson Simmons Parko TURRELL Williams Wilson Gann Gann Team	TRICIA Chief Tom Todd Tobe Tom TOM Tim Theresa Becky Becky Network Real Estate Bob	12000 N. PECOS ST., STE 100 95 W Broadway Ava 3190 S. Vaughn Way PO Box 397 1555 N. 17th Ave 444 E FRONT ST 2380 W 90th Ave PO BOX 55 THIS ENTRY CREATED TO ADD PEOPLE IN PO BOX 1208	WESTMINS CO Keenesbur CO Aurora CO Hugo CO Greeley CO BYERS CO Federal He CO Commerce CO BRIGHTON CO	8033-496 Inlien@adamscountyed.com 80643 Theofhesevedfire.org 8021-090 Stancon@servicepluscm.com 80631 Topafo@wedlgov.com 80631 Topafo@wedlgov.com 80631 Topafo@wedlgov.com 80630 Stancon@servicepluscm.com 80630 Stancon@servicepluscm.com 80630 Wedlams@fiden@spk.com 80630 Wedlams@fiden@spk.com 80630 Wedlams@fiden@stancong 80631 Wanaire@comcast.net vanaire@comcast.net v5Ps ONUT: relocations@ecturuyrink.com 80634 Wedlerfarmshoo@msm.com
ADMAS COUNTY ECONOMIC DEV. Southeast Weld Fire Potection District Bot Elder Estates Home Owners Association Eastern Slope Rural Telephone Asso, Inc Weld County BYERS SCHOOL DISTRICT 32] City of Federal Heights Commerce City North Infra GID VANAURE SKYPORT CORP. WAGE STAMMS SOLIC ONSERVATION DISTRICT-westadams.cd@gmail.com	Beach Larson Simmons Parko TURRELL Williams Wilson Gann Gann Team Olivier Email	TRICIA Chief Tom Todd Tobe Tom TOM Tim Theresa Becky Becky Network Real Estate Bob	12000 K. PECOS ST., STE 100 95 W BIOSAMAY AV 3190 S. Vaughn Way PO 100x 397 155S N 1711 AVe 444 E FRONT ST 1230 W 901h Ave PO 100X 53 THIS ENTRY CREATED TO ADD PEOPLE IN PO 100X 1208 Mail CHECK LO KEN Koebel	WESTMINS CO Keenesbur CO Aurora CO Hugo CO Greeley CO BYERS CO Federal He CO Commerce CO BRIGHTON CO CO EASTLAKE CO	80324-349 tallen@adamscountyed.com 80643 Thes-fibe-sevedifie org 8.021-09 tarcon@sevir.cepluscm.com 80831 togselbestrat.com 80831 togselbestrat.com 80831 typario@weldgov.com 80103 turnelt.tum@byess.kiz.co.us 80205 twilliam@fetcheights.org 80202 twisson@cagov.org 80202 twisson@cagov.org 80201 togselbestratet vanaive@comcast.net vanaive@comcast.net vanaive@comcast.net 80514 wadleyfarmshoe@msn.com 80514 wadleyfarmshoe@msn.com westadamscd@gmail.com
ADAMS COUNTY ECONOMIC DEV. Southeast Weld Fire Protection District Bo Eider Estates Home Owners Association Eastern Sippe Rauf Telephone Asso, Inc Weld County BYERS SCHOOL DISTRICT 32! City of Federal Heights Commerce Gity North Infra GID VANAIRE SKYPORT CORP. VANAIRE SKYPORT CORP. Century Link WADLEY FARMS HOA WEST ADAMS SOIL CONSERVATION DISTRICT-westadamscd@gmail.com Adams County Fire Protection District	Beach Larson Simmons Parko TURRELL Williams Wilson Gann Team Olivier Email	TRICIA Chief Tom Todd Tobe Tom TOM Tim Tim Theresa Becky Becky Network Real Estate Bob Referral Whitney	12000 N. PECOS ST., STE 100 55 W Broadway Ava 3190 S. Vaughn Way PO Box 397 155S N. 17th Ave 444 E FRONT ST 2380 W 90th Ave PO BOX 55 THIS ENTRY CREATED TO ADD PEOPLE IN PO BOX 158 Mail Crieck to Ken Evebel 7880 Elimonou Lane	WESTMINS CO Keenesbur CO Aurora CO Hugo CO Greeley CO BYERS CO Federal He CO COmmerce CO BRIGHTON CO CO EASTLAKE CO Denver CO	8033-496 Inlien@adamscountyed.com 80643 These/Besvedfifte.org 8.021-09 disncon@service/pluscm.com 80631 tops/sele-serta.com 80631 tops/sele-serta.com 80631 tops/sele-serta.com 80631 tops/sele-serta.com 80632 tovs/sele-serta.com 80632 tovs/sele-serta.com 80632 tovs/sele-serta.com 80632 tovs/sele-serta.com 80632 tovs/sele-serta.com 80632 tovs/sele-ge-comcast.net vaniare/ge-comcast.net vani
ADMAS COUNTY ECONOMIC DEV. Southeast Weld Fire Potection District Bot Elder Estates Home Owners Association Eastern Slope Rural Telephone Asso, Inc Weld County BYERS SCHOOL DISTRICT 32] City of Federal Heights Commerce City North Infra GID VANAURE SKYPORT CORP. WAGE STAMMS SOLIC ONSERVATION DISTRICT-westadams.cd@gmail.com	Beach Larson Simmons Parko TURRELL Williams Wilson Gann Gann Team Olivier Email	TRICIA Chief Tom Todd Tobe Tom TOM Tim Theresa Becky Becky Network Real Estate Bob	12000 K. PECOS ST., STE 100 95 W BIOSAMAY AV 3190 S. Vaughn Way PO 100x 397 155S N 1711 AVe 444 E FRONT ST 1230 W 901h Ave PO 100X 53 THIS ENTRY CREATED TO ADD PEOPLE IN PO 100X 1208 Mail CHECK LO KEN Koebel	WESTMINS CO Keenesbur CO Aurora CO Hugo CO Greeley CO BYERS CO Federal He CO Commerce CO BRIGHTON CO CO EASTLAKE CO	80324-349 tallen@adamscountyed.com 80643 Thes-fibe-sevedifie org 8.021-09 tarcon@sevir.cepluscm.com 80831 togselbestrat.com 80831 togselbestrat.com 80831 typario@weldgov.com 80103 turnelt.tum@byess.kiz.co.us 80205 twilliam@fetcheights.org 80202 twisson@cagov.org 80202 twisson@cagov.org 80201 togselbestratet vanaive@comcast.net vanaive@comcast.net vanaive@comcast.net 80514 wadleyfarmshoe@msn.com 80514 wadleyfarmshoe@msn.com westadamscd@gmail.com
ADAMS COUNTY ECONOMIC DEV. Southeast Wed if Per Potection District Box Eider Estates Home Owners Association Eastern Stope Rauf Telephone Asso, Inc Weld County SWERS SCHOOL DISTRICT 32/ Exty of Tederal Heights Commerce City Worth Infra GID VANAME SKYPORT CORP. EXECUTED ASSOCIATION OF THE COUNTY	Beach Lanson Simmons Parko TURRELL Williams Wilson Gann Team Glover Email Even PEHR White	TRICIA Chief Tom Todd Tobe Tom Tom Tom Tom Tim Theresa Becky Network Real Estate Bob Referral Whitney DAVE Zachary Zachary	12000 K. PECOS ST., STE 100 95 W Broadway Aw 3190 S. Vaughn Way PO Box 397 155 N 17th Awe 444 E FRONT ST 2380 W 90th Awe PO BOX 37 HIS ENTIR CREATED TO ADD PEOPLE IN THIS ENTIR CREATED TO ADD PEOPLE IN PO BOX 1208 MAIL CREEK TO KEEN KEEPE 7580 E Imwood Lane 8787 TURNPINE ORWER 2280 2154 E Commons Awe 2154 E Commons Awe 2154 E Commons Ave 2154 E Commons Ave 5154 E COMMONS AVE, STE 2000	WESTMINS CO Keenesbur CO Keenesbur CO Hugo CO Hugo CO BYERS CO Federal He CO Commerce CO BRIGHTON CO CO EASTLAKE CO Denver CO WESTMINS CO Centennial CO Centennial CO	8023-496 tallen@adamscountyed.com 80648 thes-fibseweldfire.org 8.02E-109 tlancn@servicepluscrn.com 80621 tobe#Servita.com 80631 toparko@weldgov.com 80631 toparko@weldgov.com 80631 toparko@weldgov.com 80620 twillams@feetheights.org 80600 twillams@feetheights.org 80601 variatiegConcast.net 80622 twillows@feetheights.org 80601 variatiegConcast.net 80622 wellows@feetheights.org 80624 wellows@feetheights.org 80625 variatiegConcast.net 80622 wellows@feetheights.org 80622 tween@cdp.org 80620 variatiegConcast.net 80622 verein@cdp.org 80
ADMAS COUNTY ECONOMIC DEV.  Southeast Weld Fire Protection District  Bo Elder Estates Home Owners Association Eastern Sippe Rauf Telephone Asso, Inc Weld County  WERS CHOOLO DISTRICT 321  City of Federal Heights Commerce Gity North Infra GID  VANAIRE SKYPORT CORP.  VANAIRE SKYPORT CORP.  Century Link  WADLEY FARMS HOA  WEST ADAMS SOIL CONSERVATION DISTRICT-westadamscd@gmail.com Adams County Fire Protection District  KERSHAW DITCH COMPANY  Pomponio Terrace Metropolitian District  TODO CREEK FARMS HERD DIST 12  ARREDEEN NETROPOULTAN DISTRICT NO 2	Beach Lanson Simmons Parko TURRELL Williams Wilson Gann Gann Gann Gen Earn Were Wille Wille Williams Under Williams Will	TRICIA Chief Tom Todd Tobe Tom TOM TOM TOM TOM Tom Theresa Becky	12000 N. PECOS ST., STE 100 59 W Broadway Ava 3190 S. Vaughn Way PO Box 397 1555 N. 17th Ave 444 E FRONT ST 2380 W 90th Ave PO BOX 55 THIS ENTRY CREATED TO ADD PEOPLE IN PO BOX 1208 Mail CHECK to Ken Koebel 7890 Elmwood Lane 8787 TURNPIKE DRIVE 2820 2154 E. Commons Ave 2155 E. Commons Ave 2155 E. Commons Ave 2156 E. Commons Ave 2156 E. Commons Ave 2157 E. Commons Ave 2157 E. Commons Ave 2157 E. Commons Ave 2158 E. Commons	WESTMINS CO Aurora CO Aurora CO Hugo CO Greeley CO BYERS CO Federal He CO Commerce CO BRIGHTON CO CO EASTLAKE CO Denver CO Centennial CO Centennial CO Centennial CO CEREENWO CO	8033-496 Inlien®adamscountyed.com 80641 Bbed-Bewedffire.org 8.02E1-09 flancon@servicepluscm.com 80631 topafso@servicepluscm.com 80631 topafso@wedlgov.com 80631 topafso@wedlgov.com 80631 topafso@wedlgov.com 80632 topafso@elagov.com 80632 topafso@elagov.org 80601 vanaire@comcast.net vanaire@comcast.net vanaire@comcast.net vanaire@comcast.net vanaire@comcast.net 8061 wander@comcast.net vanaire@comcast.net 8061 wander@comcast.net
ADAMS COUNTY ECONOMIC DEV. Southeast Wed fire Protection District Box Elder Estates Home Owners Association Eastern Sippe Rajard Telephone Asso, Inc Weld County BYERS SCHOOL DISTRICT 32/ City of Federal Heights Commerce City Worth Infra GID VANAIRE SKYPORT CORP. VEST ADAMS SOUL CONSERVATION DISTRICT-westadamscd @gmail.com Adams County Fire Protection District KERSHAW DIFF. COMPANY Pomponio Terrace Metropolitan District TODO CREEK FARMS METRO DIST 92 ARREDEEN METROPOLITAN DISTRICT NO 2 Adams East Development Co., LLC	Beach Lanson Simmons Parko TURRELL Williams Wilson Gann Team Gliver Email Even PEHR White White VANDER Finley	TRICIA Chief Tom Todd Tobe Tom Tom Tom Tom Tim Tim Theresa Becky B	12000 K. PECOS ST., STE 100 95 W Broadway Aw 3190 S. Vaughn Way PO 180x 397 155S N. 17th Awe 444 E FRONT ST 2380 W 90th Awe PO 80X SS 1185 E SOTH AWE PO 80X SS 1881 E SOTH AWE PO 80X SS 1881 E SOTH AWE PO 80X SS 1882 E SOTH AWE PO 80X SS 1883 E SOTH AWE PO 80X SS 1884 E COMMON SW 1885 E SOTH AWE 1885 E COMMON SW 1885 E COMMON SW 25S	WESTMINS CO Keenesbur CO Aurora CO Hugo CO Greeley CO BYERS CO Federal He CO Commerce CO CO EASTLAKE CO Denver CO WESTMINS CO Centennial CO GREENWO CO EASTLAKE CO	80234-345 tallen@adamscountryet.com 80543 thes-fipseweldfire.org 8.02E1-09 tlanson@servicepluscrn.com 80621 topsel-Beersta.com 80631 topsrlo@weldgov.com 80631 topsrlo@weldgov.com 80631 topsrlo@weldgov.com 80626 twillsams@fecheights.org 80605 twillsams@fecheights.org 80605 twillsams@fecheights.org 80605 twillsams@fecheights.org 80605 twillsams@fecheights.org 80601 variatiegCommcsta.tret 80612 verwint@commcsta.tret 80122 verwint@wsbpc.com 80111 80614
ADMAS COUNTY ECONOMIC DEV.  Southeast Weld Fire Protection District  Bo Elder Estates Home Owners Association Eastern Sippe Rauf Telephone Asso, Inc Weld County  WERS CHOOLO DISTRICT 321  City of Federal Heights Commerce Gity North Infra GID  VANAIRE SKYPORT CORP.  VANAIRE SKYPORT CORP.  Century Link  WADLEY FARMS HOA  WEST ADAMS SOIL CONSERVATION DISTRICT-westadamscd@gmail.com Adams County Fire Protection District  KERSHAW DITCH COMPANY  Pomponio Terrace Metropolitian District  TODO CREEK FARMS HERD DIST 12  ARREDEEN NETROPOULTAN DISTRICT NO 2	Beach Lanson Simmons Parko TURRELL Williams Wilson Gann Gann Gann Gen Earn Were Wille Wille Williams Under Williams Will	TRICIA Chief Tom Todd Tobe Tom TOM TOM TOM TOM Tom Theresa Becky	12000 N. PECOS ST., STE 100 59 W Broadway Ava 3190 S. Vaughn Way PO Box 397 1555 N. 17th Ave 444 E FRONT ST 2380 W 90th Ave PO BOX 55 THIS ENTRY CREATED TO ADD PEOPLE IN PO BOX 1208 Mail CHECK to Ken Koebel 7890 Elmwood Lane 8787 TURNPIKE DRIVE 2820 2154 E. Commons Ave 2155 E. Commons Ave 2155 E. Commons Ave 2156 E. Commons Ave 2156 E. Commons Ave 2157 E. Commons Ave 2157 E. Commons Ave 2157 E. Commons Ave 2158 E. Commons	WESTMINS CO Aurora CO Aurora CO Hugo CO Greeley CO BYERS CO Federal He CO Commerce CO BRIGHTON CO CO EASTLAKE CO Denver CO Centennial CO Centennial CO Centennial CO CEREENWO CO	8033-496 Inlien®adamscountyed.com 80641 Bbed-Bewedffire.org 8.02E1-09 flancon@servicepluscm.com 80631 topafso@servicepluscm.com 80631 topafso@wedlgov.com 80631 topafso@wedlgov.com 80631 topafso@wedlgov.com 80632 topafso@elagov.com 80632 topafso@elagov.org 80601 vanaire@comcast.net vanaire@comcast.net vanaire@comcast.net vanaire@comcast.net vanaire@comcast.net 8061 wander@comcast.net vanaire@comcast.net 8061 wander@comcast.net
ADAMS COUNTY ECONOMIC DEV.  Southeast Weld Fire Protection District  Bo Elder Estates Home Owners Association Eastern Sippe Rauf Telephone Asso, Inc Weld County  BYERS SCHOOL DISTRICT 321 City of Federal Heights Commerce Gity North Infra GID VANAIRE SKYPORT CORP. VANAIRE SKYPORT CORP. VANAIRE SKYPORT CORP. Century Link WADLEY FARMS HOA WEST ADAMS SOIL CONSERVATION DISTRICT-westadamscd@gmail.com Adams County Fire Protection District KERSHAW DITCH COMPANY Pomponio Terrace Metropolitan District TODO. CREEK FARMS METRO DIST II? ABREDEEN IN ETROPOLITAN DISTRICT NO 2 Adams East Development Co., LLC Adams East Development Co., LLC Adams East Development Co., LLC Adams East Metropolitan District ADCO CONSULTING AMBER CREEK METROPOLITAN DISTRICT ADCO CONSULTING AMBER CREEK METROPOLITAN DISTRICT	Beach Lanson Simmons Parko TURRELL Williams Wilson Gann Gann Team Ollover Email Even Wiltin Wiltin Wiltin Wiltin Wiltin Wiltin Wiltin Wiltin Finder F	TRICIA Chief Tom Todd Tobe Tom Tom Tom Tom Tom Tim Theresa Becky Network Real Estate Bob Referral Whitney DAVE Zachary Zachary Zachary BABBARA MS. ROIN AUENUE Robbert	12000 N. PECOS ST., STE 100 59 W Broadway Are 3190 S. Vaughn Way PO Box 397 1555 N. 17th Ave 444 E FRONT ST 2380 W 90th Ave PO BOX 55 THIS ENTRY CREATED TO ADD PEOPLE IN PO BOX 1208 Mail CHECK to Ken Koebel 7890 Elmwood Lane 8787 TURAPINE DRIVE 2820 2154 E. Commons Ave, STE 2000 7400 E ORCHAND RO SUITE 3300 P. O. Box 551 5460 S QUEBEC STREET SUITE 110 2600 E. 104TH AVE, #202	WESTMINS CO Aurora Greeley CO Hugo CO Greeley CO BYERS OFEDER FEDER CO DENTER CO CO EASTLAKE CO Denver CO MESTMINS CO Centennial CO Centennial CO Centennial CO GREENWO CO EAST LAKE CO THORNTO CO EAST LAKE CO THORNTO CO GREENWO CO THORNTO CO GREENWO CO GREENWO CO	8033-496 Inlien®adamscountyed.com 80641 Bbed-Bewedfifte.org 8.02E109 tlanson@servicepluscm.com 80631 topafso@servicepluscm.com 80631 topafso@wedgov.com 80631 topafso@wedgov.com 80631 topafso@wedgov.com 80632 topafso@elegov.org 80605 twillsom@elegov.org 80601 vanaire@comcast.net vanaire@comcast.net vanaire@comcast.net vanaire@comcast.net 8061 wander@comcast.net 8061 wander@comcast.net 8061 wander@comcast.net 8061 wander@comcast.net 8061 wander@comcast.net 8061 vanaire@comcast.net 8061 vanaire@comcast.net 8070 viviiiiiiiiiiiiiiiiiiiiiiiiiiiiiiiii
ADAMS COUNTY ECONOMIC DEV.  Southeast Wed fire Protection District Box Elder Estates Home Owners Association Eastern Sippe Rajurd Telephone Asso, Inc Weld County WERD SCHOOL DISTRICT 322 City of Federal Heights Commerce Oil Worth Infra GID VANAUE SKYPORT CORP.	Beach Lanson Simmons Parko TURRELL Williams Wilson Gann Team Glivier Emnail Even PEHR White VANDER Finley HOLDINGS LIC Fleming VANDER SCHMOTINE	TRICIA Chief Ton Todd Tobe Tom Tom Tom Tom Tom Tom Tom Tom Teresa Becky Network Real Estate Bock Reierral Withiney DAVE Zachary Zachary BABBARA Ms. Ronna 160TH AVENUE Robert BABBARA BABARA DAVE BABBARA BOBT BABBARA BOBT BABBARA BOBT BABBARA BOBT BABBARA BOBT BABBARA BOBT BABBARA BODAY	12000 N. PECOS ST., STE 100 95 W Broadway Ave 3190 S. Vaughn Way PO 180x 397 155 N. 17th Ave 444 E FRONT ST 2380 W 90th Ave PO 80X ST 1887 E 60th Ave PO 80X ST 1887 E 60th Ave PO 80X ST 1887 E 180th Ave 1887 E 180th Av	WESTMINS CO Aurora CO Aurora CO Hugo CO Greeley CO BRIGHTON CO COMMERCE CO EASTLAKE CO Denver CO COREENIAL CO COREENIAL CO CORTENIAL CO CO EASTLAKE CO CO CORTENIAL CO CORTENIAL CO GREENWO	8033-496 tallen@adamscountyed.com 80543 thes-fipsewelffire.org 8.02E-09 tlanson@sevincepluscin.com 80631 toparloo@weldgov.com 80631 toparloo@weldgov.com 80631 toparloo@weldgov.com 80630 tallentiom@byens.k12.co.us 80500 twilliams@fichel@pits.org 80500 twilliams@fichel@pits.org 80500 vanaive@comcast.net vanaive@comcast.net vanaive@comcast.net 6051 vanaive@comcast.net vanaive@comcast.net 80501 vanaive@comcast.net
ADMAS COUNTY ECONOMIC DEV.  Southeast Weld Fire Protection District Boe Elder Estates Home Owners Association Eastern Sippe Rauf Telephone Asso, Inc Weld County BYERS SCHOOL DISTRICT 321 City of Federal Heights Commerce Gity North Infra GID VANAIRE SKYPORT CORP. VANAIRE SKYPORT CORP. VANAIRE SKYPORT CORP. Century Link WADLEY FARMS HOA WEST ADAMS SOIL CONSERVATION DISTRICT-westadamscd@gmail.com Adams County Fire Protection District KERSHAW DITCH COMPANY Pomponio Terrace Metropolitan District TODO CREEK FARMS METRO DIST 92 Adams East Development Co., LLC Adams East Metropolitan District ADCD CONSULTING AMBER CREEK METROPOLITAN DISTRICT NO Adams East Metropolitan District ADCD CONSULTING AMBER CREEK METROPOLITAN DISTRICT APEX AUBIGNA POST OFFICE	Reach Lanson Simmons Parko TURRELL Williams Wilson Gann Team Olivier Email Even Email Even Hiller Wiltie Wiltie Wiltie Wiltie Wiltie VANDER Finley LANDER Finley LANDER SCHMINGLILE Fleming VANDER SCHMINGLINE ROSS	TRICIA Chief Tom Todd Tobe Tom Tom Tom Tom Tom Tim Theresa Becky Network Real Estate Bob Referral Whitney DAVE Zachary Zachary Zachary BARBARA MS. ROMON ROM	12000 N. PECOS ST., STE 100 59 W Broadway Ave 3190 S. Vaughn Way PO Box 397 1555 N. 17th Ave 444 E FRONT ST 2380 W 90th Ave PO BOX 55 THIS ENTRY CREATED TO ADD PEOPLE IN PO BOX 1208 Mail CHECK to Ken Koebel 7890 Elmwood Lane 8787 TURAPINE DRIVE 2820 2154 E. Commons Ave 2155 E. Commons Ave 2154 E. Commons Ave 2154 E. Commons Ave 2155 E. Commons Ave 2155 E. Commons Ave 2156 E. Commons Ave 2156 E. Commons Ave 2157 E. Commons Ave 2157 E. Commons Ave 2158 E. Commons	WESTMINS CO AUROTA CO AUROTA CO AUROTA CO GREENV CO GREENV CO BRIGHTON CO CO EASTLAKE CO Denver CO WESTMINS CO Centennial CO Centennial CO CEREENVO CO EASTLAKE CO CO CO THORNTON CO C	8033-496 Inlien®adamscountyed.com 80643 These/Besvedfifte.org 8.02E1-09 flancon@servicepluscm.com 80631 topafso@wedlgov.com 80631 topafso@wedlgov.com 80631 topafso@wedlgov.com 80631 topafso@wedlgov.com 80632 topafso@elegov.com 80605 twillsom@elegov.com 80605 twillsom@elegov.com 80605 twillsom@elegov.org 80601 vanaire@comcast.net vanaire@comcast.net vanaire@comcast.net 8061 wadelf-geromcast.net 8061 wadelf-geromcast.net 8061 vanaire@comcast.net 8061 vanaire@comcast.net 8061 vanaire@comcast.net 8061 vanaire@comcast.net 8061 vanaire@comcast.net 8061 vanaire@comcast.net 80701 vinite@comcast.net 80702 vinite@wedlgov.com 807012 vinite@wedlgov.com 807012 vinite@wedlgov.com 807011 806013 807011 807012
ADAMS COUNTY ECONOMIC DEV.  SOUtheast Weld Fire Protection District Box Effer Estates Home Owners Association Eastern Stope Rain Telephone Asso, Inc Weld County WERS SCHOOL DISTRICT 32] City of Federal Heights Commerce City Worth Infa GID Commerce	Beach Lanson Simmons Parko TURRELL Williams Wilson Gann Team Glivier Emnail Even PEHR White VANDER Finley HOLDINGS LIC Fleming VANDER SCHMOTINE	TRICIA Chief Ton Todd Tobe Tom Tom Tom Tom Tom Tom Tom Tom Teresa Becky Network Real Estate Bock Reierral Withiney DAVE Zachary Zachary BABBARA Ms. Ronna 160TH AVENUE Robert BABBARA BABARA DAVE BABBARA BOBT BABBARA BOBT BABBARA BOBT BABBARA BOBT BABBARA BOBT BABBARA BOBT BABBARA BODAY	12000 N. PECOS ST., STE 100 95 W Broadway Ave 3190 S. Vaughn Way PO 180x 397 155 N. 17th Ave 444 E FRONT ST 2380 W 90th Ave PO 80X ST 1887 E 60th Ave PO 80X ST 1887 E 60th Ave PO 80X ST 1887 E 180th Ave 1887 E 180th Av	WESTMINS CO Aurora CO Aurora CO Hugo CO Greeley CO BRIGHTON CO COMMERCE CO EASTLAKE CO Denver CO COREENIAL CO COREENIAL CO CORTENIAL CO CO EASTLAKE CO CO CORTENIAL CO CORTENIAL CO GREENWO	8033-496 tallen@adamscountyed.com 80543 thes-fipsewelffire.org 8.02E-09 tlanson@sevincepluscin.com 80631 toparloo@weldgov.com 80631 toparloo@weldgov.com 80631 toparloo@weldgov.com 80630 tallentiom@byens.k12.co.us 80500 twilliams@fichel@pits.org 80500 twilliams@fichel@pits.org 80500 vanaive@comcast.net vanaive@comcast.net vanaive@comcast.net 6051 vanaive@comcast.net vanaive@comcast.net 80501 vanaive@comcast.net
ADAMS COUNTY ECONOMIC DEV.  Southeast Wed if ire Protection District Box Elder Estates Home Owners Association Estaten Sippe Rairal Telephone Asso, inc Weld County Weld County WERS SCHOOL DISTRICT 322 City of Federal Heights Commerce Gity North Infra GID VANAIRE SKYPORT CORP. VANAIRE SKYPORT SKYPORT CORP. VANAIRE SKYPORT SKYPORT CORP. VANAIRE SKYPORT	Beach Lanson Simmons Parko TURRELL Williams Wilson Gann Team Glivier Emnail Even PEHR White VANDER Finley HOLDINGS LIC Fleming VANDER SCHMOTINE ROSS FOGG - TOGG - TOGG - TOGG - Vander Wall	TRICIA Chief Tom Todd Tobe Tom Tobe Tom Tom Tom Tom Tom Tom Tom Teresa Becky Network Real Estate Bob Referral Withiney Zachary Zachary Zachary BARBARA MS. Ronna 160TH AVENUE Robert BARBARA DAVE RICK PETE - Barbara	12000 N. PECOS ST., STE 100 95 W Broadway AP 3190 S. Vaughn Way PO 180x 397 155 N. 17th Ave 444 E FRONT ST 2380 W 95th Ave PO 80X 53 1155 N. 17th Ave 1445 E FRONT ST 2380 W 95th Ave PO 80X 1208 MAIL OFFICK TO Ken Koebel 7380 E HIMMORD LANGE STEAD 8375 T LANGE STEAD 970 D 80X 513 5400 S QUEBEC STREET SUITE 110 2000 E 100114 NUE, 1202 7400 E GRICHARD RD, SUITE 3300 495 S E, 7411 NUE, 1202 7400 E GRICHARD RD, SUITE 3300 495 S E, 7411 NUE, 1202 7400 E GRICHARD RD, SUITE 3300 495 S E, 7411 NUE, 1202 7400 E GRICHARD RD, SUITE 3300 495 S E, 7411 NUE, 1202 7400 E GRICHARD RD, SUITE 3300 495 S E, 7411 NUE, 1202 7400 E GRICHARD RD, SUITE 3300 495 S E, 7411 NUE, 1202 7400 E GRICHARD RD, SUITE 3300 495 S E, 7411 NUE, 1202 7400 E GRICHARD RD, SUITE 3300 495 S E, 7411 NUE, 1202 7400 E GRICHARD RD, SUITE 3300 495 S E, 7411 NUE, 1202 7400 E GRICHARD RD, SUITE 3300 495 S E, 7411 NUE, 1202 7400 E GRICHARD RD, SUITE 3300 495 S E, 7411 NUE, 1202 7400 E GRICHARD RD, SUITE 3300 495 S E, 7411 NUE, 1202 7400 E GRICHARD RD, SUITE 3300 7400 E	WESTMINS CO Keenesbur Co Aurora CO Aurora CO Aurora CO Greeley CO Greeley CO BRIGHTON CO BRIGHTON CO COMMERC CO GREENING GREEN	80234-349 tallen@adamscountryed.com 80543 thes-fipsewelffire.org 8.021-09 tlanson@sevir.cepluscim.com 80631 toparloo@weldgov.com 80631 toparloo@weldgov.com 80631 toparloo@weldgov.com 80631 toparloo@weldgov.com 80605 these toparloo@weldgov.com 80605 these toparloo@weldgov.com 80605 twinson@elgov.com 80605 vaniare@comcast.net vaniare@comcast.net vaniare@comcast.net 9595 ONIV: recoration@centurylink.com 8061 wandire@comcast.net 9504 welloog.comcast.net 9504 welloog.com 9504 we
ADAMS COUNTY ECONOMIC DEV.  Southeast Wed if Per Potection District Box Effer Estates Home Owners Association Eastern Stope Rain Telephone Asso, Inc Weld County WERS CHOOLO DISTRICT 32) City of Tederal Heights Commerce City Worth Infra GID VANAME SEYPOR CORP. VANAME SEYPOR SEYPOR SEYPOR CORP. VANAME SEYPOR SEYPO	Reach Larson Simmons Parko TURRELL Williams Wilson Gann Gann Team Ollivier Email Even With Name Finley Williams Wilson Cann Cann Cann Cann Cann Cann Cann Ca	TRICIA Chief Tom Todd Tobe Tom Tom Tom Tim Tim Tim Tim Tim Becky B	12000 N. PECOS ST., STE 100 95 W BIROSAWAY AW 3190 S. Vaughn Way PO 100: 397 1555 N. 1711 Ave 444 E FRONT ST 2380 W 95th Ave PO 1557 N. 1711 Ave 144 E FRONT ST 2380 W 95th Ave PO 1501 LOSE MINISTER CRITICAL STEP PO 100: 1208 1254 E. Commons Ave 2154 E. Commons Ave 2156 E. COMMON BO SUITE 3300 7400 E. ORCHAND RO SUITE 3300 7400 E. ORCHAND RO, SUITE 3300 MON ED 1001 M. AVENUE P. O. BOX 471 COS CORIENCE STREET SUITE 110 2000 E. LONTH AVENUE P. O. BOX 471 COS CORIENCE STREET SUITE 110 2000 E. LONTH AVENUE P. O. BOX 471 COS CORIENCE STREET SUITE 110 2000 F. DANATH AVENUE	WESTMINS CO Keenesbur CO Aurora CO Aurora CO Greeley CO GREENEY CO	8023-496 tallen@adamscountryed.com 80643 thes-fibseweldfire.org 8.02E-109 tlancn@servicepluscm.com 80631 topsfre@servicepluscm.com 80631 topsfre@servicepluscm.com 80631 topsfre@servicepluscm.com 80501 transfre@servicepluscm.com 80502 twilliams@ferbelepits.org 80503 trype_gervice_triperbelepits.org 80503 trype_gervicepluscm.com 80502 twilliams@ferbelepits.org 80503 trype_gerviriliams.et 80502 twilliams@ferbelepits.org 80503 trype_gerviriliams.et 80502 twilliams@ferbelepits.org 80503 trype_gerviriliams.et 80503 trype_gerviriliams.
ADAMS COUNTY ECONOMIC DEV.  Southeast Wed if ire Protection District Box Elder Estates Home Owners Association Estaten Sippe Rajurd Telephone Asso, Inc Weld County Weld County WERS CHOOLO DISTRICT 322 City of Federal Heights Commerce City Worth Infra GID VANAURE SKYPORT CORP. VANAUR CORP. VANAUR CORP. VANAUR CORP. VANAUR CREEK METROPOUTAN DISTRICT NO.2  AND CONSULTING AMBER CREEK METROPOUTAN DISTRICT APEX AURORA POST OFFICE BUILDING COUNTY  BOE Elder Estates Homeste Subdivision BOE Elder Water & Saintation Obstrict BRIGHTON POSTMANTER	Beach Larson Simmons Parko TURRELL Williams Wilson Gann Gann Gann Gen Team Gen	TRICIA Chief Tom Todd Tobe Tom Tobe Tom Tom Tom Tom Tom Tom Tom Teresa Becky Network Real Estate Bob Referral Withiney Zachary Zachary Zachary BARBARA MS. Ronna 160TH AVENUE Robert BARBARA DAVE RICK PETE - Barbara	12000 N. PECOS ST., STE 100 95 W Broadway AP 3190 S. Vaughn Way PO 180x 397 155 N. 17th Ave 444 E FRONT ST 2380 W 95th Ave PO 80X 53 THIS ENTRY CREATED TO ADD PEOPLE IN PO 80X 1208 Mail CHECK to Ken Koebel 7890 Elimonod claim 8787 TUMPINE DRIVE #2280 12514 E Common St. 12514 E Common RO SUITE 3300 1404 E CORD STEET SUITE 110 1404 E CORD STEET SUITE 110 1404 E CORD STEET SUITE 110 1405 E CORD ROUTE 1300 1404 E CORD ROUTE 1300 1404 E CORD ROUTE 1300 1405 E CORD ROUTE 1300 1406 E CORD ROUTE 1300 1407 E CORD ROUTE 1300 1408 E CORD ROUTE 1300 1408 E CORD ROUTE 1300 1409 E	WISTMINS CO Keenesbur Co Aurora CO Aurora CO Aurora CO Federal Never Co BRIGHTON CO COMMERCE CO COMMERCE CO CO MISTMINS CO COMMERCE CO GREENOW CO GREEN GREE	80234-349 tallen@adamscountyed.com 80543 thes-fipsewelffire.org 8.021-09 tlanson@sevir.cepluscim.com 80631 toparloo@weldgov.com 80631 toparloo@weldgov.com 80631 toparloo@weldgov.com 80631 toparloo@weldgov.com 80605 twinson@elagov.org 80601 vanaive@comcast.net vanaive@comcast.net vanaive@comcast.net vanaive@comcast.net 9595 ONIV: relocation@elagov.org 80601 vanaive@comcast.net 80614 waldsifeyamshoa@gmail.com 80614 seventileyamshoa@gmail.com 806122 twinsine.decenturylink.com 806122 twinsine.decenturylink.net 806122 twinsine.decenturylink.net 806122 twinsine.decenturylink.net 806123 twinsine.decenturylink.net 80613 and 80613 seventile.
ADAMS COUNTY ECONOMIC DEV.  Southeast Wed if Per Potection District Box Effer Estates Home Owners Association Eastern Stope Rain Telephone Asso, Inc Weld County WERS CHOOLO DISTRICT 32) City of Tederal Heights Commerce City Worth Infra GID VANAME SEYPOR CORP. VANAME SEYPOR SEYPOR SEYPOR CORP. VANAME SEYPOR SEYPO	Beach Lanson Simmons Parko TURRELL Williams Wilson Gann Team Glivier Emnail Even PEHR White VANDER Finley HOLDINGS LIC Fleming VANDER SCHMOTINE ROSS FOGG - TOGG - TOGG - TOGG - Vander Wall	TRICIA Chief Tom Todd Tobe Tom Tobe Tom Tom Tom Tom Tom Tom Tom Teresa Becky Network Real Estate Bob Referral Withiney Zachary Zachary Zachary BARBARA MS. Ronna 160TH AVENUE Robert BARBARA DAVE RICK PETE - Barbara	12000 N. PECOS ST., STE 100 95 W BIROSAWAY AW 3190 S. Vaughn Way PO 100: 397 1555 N. 1711 Ave 444 E FRONT ST 2380 W 95th Ave PO 1557 N. 1711 Ave 144 E FRONT ST 2380 W 95th Ave PO 1501 LOSE MINISTER CRITICAL STEP PO 100: 1208 1254 E. Commons Ave 2154 E. Commons Ave 2156 E. COMMON BO SUITE 3300 7400 E. ORCHAND RO SUITE 3300 7400 E. ORCHAND RO, SUITE 3300 MON ED 1001 M. AVENUE P. O. BOX 471 COS CORIENCE STREET SUITE 110 2000 E. LONTH AVENUE P. O. BOX 471 COS CORIENCE STREET SUITE 110 2000 E. LONTH AVENUE P. O. BOX 471 COS CORIENCE STREET SUITE 110 2000 F. DANATH AVENUE	WESTMINS CO Keenesbur CO Aurora CO Aurora CO Greeley CO GREENEY CO	8023-496 tallen@adamscountryed.com 80643 thes-fibseweldfire.org 8.02E-109 tlancn@servicepluscm.com 80631 topsfre@servicepluscm.com 80631 topsfre@servicepluscm.com 80631 topsfre@servicepluscm.com 80501 transfre@servicepluscm.com 80502 twilliams@ferbelepits.org 80503 trype_gervice_triperbelepits.org 80503 trype_gervicepluscm.com 80502 twilliams@ferbelepits.org 80503 trype_gerviriliams.et 80502 twilliams@ferbelepits.org 80503 trype_gerviriliams.et 80502 twilliams@ferbelepits.org 80503 trype_gerviriliams.et 80503 trype_gerviriliams.
ADAMS COUNTY ECONOMIC DEV. Southeast Wed if Per Potection District Box Elder Estates Home Owners Association Eastern Stope Rauf Telephone Asso, Inc Weld County WERS CHOOL DISTRICT 32/ City of Federal Heights Commerce City Worth Infra GID VANAIRE SKYPORT CORP. VANAIRE CORP.	Reach Larson Simmons Parko TURRELL Williams Wilson Gann Gann Team Olivier Email Even PEHR White VANDER Frinley VANDER Frinley Frinley VANDER Frinley Tribley T	TRICIA Chief Ton Todd Todb Tom Tobe Tom	12000 N. PECOS ST., STE 100 95 W Broadway Aw 3190 S. Vaughn Way PO Box 397 155 N. 17th Awe 444 E FRONT ST 2380 W 90th Awe PO Box 37 155 N. 17th Awe 1446 E FRONT ST 2380 W 90th Awe PO Box 37 1105 ENTITY CREATED TO ADD PEOPLE IN 1105 E	WESTMINS CO Keenesbur CO Aurora CO Aurora CO Aurora CO Aurora CO Greeley CO GREENOV CO G	80324-349 tallen@adamscountryed.com 80543 thes-fipseweldfire.org 8.02E(-00) tlancon@servicepluscrn.com 80621 topsel-Beersta.com 80621 topsel-Beersta.com 80621 topsel-Beersta.com 80621 topsel-Beersta.com 80620 twillsams@feerheights.org 80620 twillsams@feerheights.org 80620 twillsams@feerheights.org 80620 twillsams@feerheights.org 80620 twillsams@feerheights.org 80621 twillsams@feerheights.org 80621 varietiege.com.est.net variatiege.com.est.net 80622 twillsams.geers.org 80621 varietiege.com.est.net 80622 twillsams.geers.org 80621 varietiege.com.est.net 80622 twillsams.geers.org 80621 twillsams.geers.org 80622 twillsams.geers.org 80623 twillsams.geers.org 80624 twillsams.geers.org 80625 twillsams.geers.org 80625 twillsams.geers.org 80626 twillsams.geers.org 80627 t
ADAMS COUNTY ECONOMIC DEV.  Southeast Wed if ire Protection District Box Elder Estates Home Owners Association Eastern Sippe Rainal Telephone Asso, Inc Weld County BYERS SCHOOL DISTRICT 322 City of Federal Heights Commerce Gity North Infra GID VANAURE SKYPORT CORP. VARIANS	Beach Lanson Simmons Parko TURRELL Williams Wilson Gann Gann Team Team Oliver White White White White White White White Schmids LLC Fleming VANDER Finley TOANDER SCHMIDTINE ROSS FOGG Ander Wall Pout Office ATTN_CITY PLANNER OF SHAD OF CHILDCARE BLAKE	TRICIA Chief Tom Todd Tobe Tom Tobe Tom	12000 N. PECOS ST., STE 100 95 W Broadway Aw 3190 S. Vaughn Way PO 180x 397 155 N. 17th Awe 444 E FRONT ST 2380 W 95th Awe PO 80X 53 THIS SHITM CREATED TO ADD PEOPLE IN PO 80X 1208 Mail CHECK to Ken Koebel 7880 Elimosod dane 8787 TUMPINE DRIVE #2280 1254 E. Commons Awe, STE 2000 PO 80X 1208 CONTRACT STREET SHITE 110 2000 E. 1004T W. H. 2802 2154 E. Commons Awe, STE 2000 PO 80X 1208 C. STREET SHITE 110 2000 E. 1004T W. H. 2802 2740 D. GRICHARD RO, SHITE 3300 405 S. T. 4711 M. VE, 2802 7400 E. ORCHARD RO, SHITE 3300 405 S. T. 4711 M. VE, 2802 405 S. T. 4711 M. V	WESTMINS CO Keenesbur Co Aurora CO Aurora CO Aurora CO Greeley CO Greeley CO BRIGHTON CO CO EASTLAKE CO EASTLAKE CO CO EASTLAKE CO EASTLAK	80234-949 tallen@adamscountryed.com 806451 bbes-fipseweldfire.org 8.0214-09 tlanson@sevincepluscins.com 80631 toparloo@weldgov.com 80631 tparloo@weldgov.com 80631 tparloo@weldgov.com 806031 tparloo@weldgov.com 80605 twilliams@flenbeights.org 80605 twilliams@flenbeights.org 80605 twilliams@flenbeights.org 80601 vanaive@comcast.net vanaive@comcast.net vanaive@comcast.net 9595 VNIV: relocations@comtylink.com 80614 washive@comcast.net 80614 washive@comcast.net 9504 washive@comcast.net 9504 washive@comcast.net 9504 vanaive@comcast.net 9504 vanaive@comcast.net 9505 vanaive@comcast.net 9505 vanaive@comcast.net 9505 vanaive@comcast.net 9506 vanaive@comcast.net 9506 vanaive@comcast.net 9506 vanaive@comcast.net 9506 vanaive@comcast.net 9507 vanai
ADAMS COUNTY ECONOMIC DEV. Southeast Wed fire Protection District Box Elder Estates Home Owners Association Eastern Stope Rain Telephone Asso, Inc Weld County West County West SCHOOL DISTRICT 322 City of Federal Heights Commerce City Worth Infra GID VANAIRE SKYPORT CORP. VANAIRE SKYPOR	Beach Larson Simmons Parko TURRELL Williams Wilson Gann Gann Team Olivier Email Even PEHR White VANDER Finley VANDER Finley VANDER Finley VANDER Finley VANDER Finley VANDER Finley VANDER SCHMOTUNE ROSS FOGG  - VANGER VANDER COSHEA OPTICATE OSHEA OSHEA OSHEA OSHEA OSHEA OSHEA OSHEA OSHEA	TRICIA Chief Tom Todd Todb Tom Tobe Tom	12000 K. PECOS ST., STE 100 95 W Broadway Aw 3190 S. Vaughn Way PO Box 397 155 N 17th Awe 444 E FRONT ST 2380 W 95th Awe PO BOX 37 155 N 17th Awe 155 N 17th Awe 155 N 17th Awe 155 N 17th Awe 156 N 17th Awe 157 N 17th	WESTMINS CO Keenesbur CO Aurora CO Aurora CO Aurora CO Aurora CO Greeley CO BRIGHTON CO BRIGHTON CO EASTLANE CO CENTERING CO CENTERING CO CENTERING CO CENTERING CO CENTERING CO CENTERING CO GREENWO CO THORNICO	80234-349 tallen@adamscountryed.com 80543 TbeachBeweedfire.org 8.02E1-09 tlanson@servicepluscm.com 80631 toparlo@weedgov.com 80631 toparlo@weedgov.com 80631 toparlo@weedgov.com 80531 toparlo@weedgov.com 80502 twillsom@egov.com 80512 twillsom@egov.com 80512 twillsom@egov.com 80511 80603 the twillsom@egov.com 80511 80611 80623 80500 the twillsom@egov.com 80511 80604 805
ADAMS COUNTY ECONOMIC DEV.  Southeast Wed if ire Protection District Boe Elder Estates Home Owners Association Eastern Sippe Rairal Telephone Asso, Inc Weld County BYERS SCHOOL DISTRICT 322 City of Federal Heights Commerce City Worth Infra GID VANAIRE SKYPORT CORP. VANAIRE SKYPORT CORP	Beach Larson Simmons Parko TURRELL Williams Wilson Gann Gann Team Olivier Email Even PEHR White VANIDER Finiely VANIDER FOSGE  VANIDER FOSGE  VANIDER FOSGE  - VANIDER O'SHEA OF CHILICABE BLAKE BLAKE LAKCASTER ZSMAN COSSON	TRICIA Chief Tom Todd Todb Tom Tobe Tom	12000 N. PECOS ST., STE 100 95 W Broadway Aw 3190 S. Vaughn Way PO 180x 397 155S N. 17th Awe 444 E FRONT ST 2380 W 95th Awe PO 80x 35 155N ST. 17th Awe 1444 E FRONT ST 2380 W 95th Awe PO 80x 53 155N ST. 100x 1208 MAIL CHECK to Ken Knebel 7580 Elimwood Lane 8787 TURNPIER DRIVE 2820 2154 E Commons Awe 2155 E Commons Awe 2156 E Commons Awe 2157 E Commons A	WESTMINS CO Aurora CO Aurora CO Aurora CO Aurora CO Aurora CO Greeley CO Greeley CO BRIGHTON CO BRIGHTON CO CENTER C	80234-349 tallen@adamscountryed.com 80543 thea-fipseweldfire.org 8.02£1-09 tlanson@servicepluscin.com 80631 toparlo@weldgov.com 80631 toparlo@weldgov.com 80631 toparlo@weldgov.com 80631 toparlo@weldgov.com 80630 twillsam@fecheights.org 80600 twillsam@fecheights.org 80601 variale@comcast.net variale@comcast.net variale@comcast.net 90601 variale@comcast.net 90601 variale@comcast.net 90601 variale@comcast.net 90601 variale@comcast.net 80614 variale@comcast.net 80612 veriale@comcast.net 80613 variale@comcast.net 80613 variale@comcast.net 80614 80611 80623 80606
ADAMS COUNTY ECONOMIC DEV.  SOUTHEAST WEIGH FEP POTECTION DISTICT BOE EIGHE FESTERS HOme Owners Association Eastern Sippe Right Telephone Asso, Inc Weld County BYERS SCHOOL DISTRICT 322 City of Federal Heights Commerce Gity North Infra GID VANAUR SKYPORT CORP.	Beach Lanson Simmons Farko TURRELL Williams Wilson Gann Gann Team Olivier Email Email White White White VANDER Frieley HOLDINGS LLC Fleming VANDER SCHMIDTLINE ROSS FOGG - Vander Wall POSt Office ATTN: CTTY FLANNER OTHELCASE LLAKE LLAKCASTER L	TRICIA Chief Tom Todd Tode Tom Tobe Tom	12000 N. PECOS ST., STE 100 95 W BIROSAWA WA 3190 S. Vaughn Way PO 100x 397 155S N. 1711 Ave 444 E FRONT ST 1250 W 901h Ave PO 100x 157 155D N. 1716 Ave 444 E FRONT ST 1250 W 901h Ave PO 100x 155 THIS ENTRY CREATED TO ADD PEOPLE IN PO 100x 1208 Mail CHECK TO KER Koebel 7580 Elmwood Lane 1578 TURNIPHE DRIVE 2280 1254 E Commons Ave 1256 E Commons Ave 1257	WISTMINS CO Aurora CO Aurora CO Aurora CO Aurora CO Aurora CO Greeley CO BRIGHTON CO CO EASTLANE CO EA	80324-948 tallen@adamscountyed.com 80635 tabes-fipseweldfire.org 8.02E1-09 tlanson@sevir.cepluscm.com 80631 toparloo@weldgov.com 80631 tparloo@weldgov.com 80631 tparloo@weldgov.com 80631 tparloo@weldgov.com 80605 welloomel.com.com.com.com.com.com.com.com.com.com
ADMAS COUNTY ECONOMIC DEV.  Southeast Welf in Protection District Boe Elder Estates Home Owners Association Eastern Sippe Rajural Telephone Asso, Inc Welf County Welf County Werd County Werd School District 322 City of Federal Heights Commerce City Worth Infra GID VANARE SKYPORT CORP. VANARE SKYPORT CO	Beach Larson Simmons Parko TURRELL Williams Wilson Gann Gann Team Glivier Email Even PEHR White VANDER Finiley VANDER Finiley VANDER Finiley VANDER Finiley VANDER Finiley TOGG  TOGG  ATTN: CITY PLANNER O'SHEA G'SHEA ELAKCASTER ZISMAN COSSON MURATA ADAMAS COUNTY TROOP	TRICIA  TOM  TOM  TOM  TOM  TIM  THERES  BECLY  NETWORK REAL ESTATE  BECLY  WHITE  JANA  J	12000 K. PECOS ST., STE 100 95 W Broadway Aw 3190 S. Vaughn Way PO 180x 397 155 N. 17th Awe 444 E FRONT ST 2380 W 90th Awe PO 80X SS 155 N. 17th Awe 1444 E FRONT ST 2380 W 90th Awe PO 80X SS 155 N. 1208 MAI CHECK to Ken Koebel 7980 Elimwood Lane 1789 Elimwood Lane 1789 Elimwood Lane 1789 Elimwood Lane 1789 Elimwood SW 1789 Elimwood Lane 178	WESTMINS CO Keenesbur CO Aurora CO Aurora CO Aurora CO Aurora CO Greeley CO Greeley CO BRIGHTON CO BRIGHTON CO COMMENT CO GREENEY CO GREENWER CO GREENWER CO GREENWER CO GREENWER CO DENVER CO DENVER CO DENVER CO DENVER CO DENVER CO GREENWER CO DENVER CO DEN	80234-349 tallen@adamscountryed.com 80543 thes-fibseweldfire.org 8.02E-09 tlanson@sevire.epluscin.com 80621 tobe-fibseventa.com 80621 tobe-fibseventa.com 80621 tobe-fibseventa.com 80621 tobe-fibseventa.com 80620 twilliams@fieshelpits.org 80620 twilliams@fieshelpits.org 80620 twilliams@fieshelpits.org 80620 twilliams@fieshelpits.org 80620 twilliams@fieshelpits.org 80621 twilliams.org 80621 twilliams.org 806221 twilliams.org 80623 80626 80666 80666 80666 80666 80626 8
ADAMS COUNTY ECONOMIC DEV. Southeast Weld Fire Protection District Box Effer Estates Home Owners Association Eastern Stope Rain Telephone Asso, Inc Weld County Weld County WERS SCHOOL DISTRICT 32] City of Tederal Heights Commerce City Worth Infa GID WANNES SYPORT CORP. 2 Century Lisik WADLEY FARMS HOA WEST ADMS SOLI CONSERVATION DISTRICT-westadamscd @gmail.com Adams County Fire Protection District RESISHAY DITCH COMPANY Pomponio Terrace Metropolitan District TODO CREEK FARMS METRO DIST 82 ARREDEEN METROPOLITAN DISTRICT NO 2 Adams East Development Co., Lic Adams East Development Co., Lic Adams East Metropolitan District OADC CONSULT OF THE COUNTY OF THE	Reach Lanson Simmons Farko TURRELL Williams Wilson Gann Gann Team Olivier Email White White White White White VANDER Finley HOLDINGS LLC Fleming VANDER SCHMIDTLINE ROSS FOGG Vander Wall POST Office ATTN: CITY PLANNER OTHICASE LLAKE LLAKCASTER LLAKCASTER LLAKCASTER LLAKCASTER LLAKCASTER LANCASTER LANCA	TRICIA Chief Tom Todd Todb Tobe Tom Tom Todn Tom	12000 K. PECOS ST., STE 100 95 W BIROMAWA WA 3190 S. Vaughn Way PO 100: 397 155S N 1711 Ave 444 E FRONT ST 1280 W 9501 Ave PO 100: 397 115S N 1710 Ave 444 E FRONT ST 1280 W 9501 Ave PO 100: 309 THIS ENTRY CREATED TO ADD PEOPLE IN PO 100: 1208 MAIL CRECK TO Ken Keebel 7580 Elimwood Lane 7587 TURNPIRE DRIVE 2280 1254 E Commons Ave 1254 E. Commons Ave 1255 E. Commons Ave 1256 E. Commons Ave 1257 E. Commons	WESTMINS CO Keenesbur CO Aurora CO Aurora CO Aurora CO Aurora CO Greeley CO Greeley CO Greeley CO Greeley CO Greeley CO GREENEY CO G	80234-945 tallen@adamscountryed.com 806451 BeachBeseweldfire.org 8.02E1-095 tlanson@servicepluscm.com 80631 Toparloo@weldgov.com 80631 Toparloo@weldgov.com 80631 Toparloo@weldgov.com 80501 transon@come.com 80502 twilliams(#jethelpjits.org 80503 trippe@earthlink.net 801022 twilliams(#jethelpjits.org 80503 trippe@earthlink.net 801022 twilliams(#jethelpjits.org 80503 trippe@earthlink.net 801021 twilliams(#jethelpjits.org 80503 trippe@earthlink.net 80101 twilliams(#jethelpjits.org 80503 trippe@earthlink.net 80513 80503 trippe@earthlink.net 80514 80503 trippe@earthlink.net 80514 80503 trippe@earthlink.net 80514 80503 trippe@earthlink.net 80514 80503 trippe@earthlink.net 8
ADMAS COUNTY ECONOMIC DEV.  Southeast Welf in Protection District Boe Elder Estates Home Owners Association Eastern Sippe Rajural Telephone Asso, Inc Welf County Welf County Werd County Werd School District 322 City of Federal Heights Commerce City Worth Infra GID VANARE SKYPORT CORP. VANARE SKYPORT CO	Beach Larson Simmons Parko TURRELL Williams Wilson Gann Gann Team Glivier Email Even PEHR White VANDER Finiley VANDER Finiley VANDER Finiley VANDER Finiley VANDER Finiley TOGG  TOGG  ATTN: CITY PLANNER O'SHEA G'SHEA ELAKCASTER ZISMAN COSSON MURATA ADAMAS COUNTY TROOP	TRICIA  TOM  TOM  TOM  TOM  TIM  THERES  BECLY  NETWORK REAL ESTATE  BECLY  WHITE  JANA  J	12000 K. PECOS ST., STE 100 95 W Broadway Aw 3190 S. Vaughn Way PO 180x 397 155 N. 17th Awe 444 E FRONT ST 2380 W 90th Awe PO 80X SS 155 N. 17th Awe 1444 E FRONT ST 2380 W 90th Awe PO 80X SS 155 N. 1208 MAI CHECK to Ken Koebel 7980 Elimwood Lane 1789 Elimwood Lane 1789 Elimwood Lane 1789 Elimwood Lane 1789 Elimwood SW 1789 Elimwood Lane 178	WESTMINS CO Keenesbur CO Aurora CO Aurora CO Aurora CO Aurora CO Greeley CO Greeley CO BRIGHTON CO BRIGHTON CO COMMENT CO GREENEY CO GREENWER CO GREENWER CO GREENWER CO GREENWER CO DENVER CO DENVER CO DENVER CO DENVER CO DENVER CO GREENWER CO DENVER CO DEN	80234-349 tallen@adamscountryed.com 80543 thes-fibseweldfire.org 8.02E-09 tlanson@sevire.epluscin.com 80621 tobe-fibseventa.com 80621 tobe-fibseventa.com 80621 tobe-fibseventa.com 80621 tobe-fibseventa.com 80620 twilliams@fieshelpits.org 80620 twilliams@fieshelpits.org 80620 twilliams@fieshelpits.org 80620 twilliams@fieshelpits.org 80620 twilliams@fieshelpits.org 80621 twilliams.org 80621 twilliams.org 806221 twilliams.org 80623 80626 80666 80666 80666 80666 80626 8
ADMAS COUNTY ECONOMIC DEV.  Southeast Welf in Protection District Boe Elder Estates Home Owners Association Eastern Sippe Right Telephone Asso, inc Weld County Welf County Welf County Welf County Welf County Welf County Welf School District 321 City of Federal Heights Commerce Oily Worth Infra GID VANAIRE SKYPORT CORP. VANAIRE CORP. V	Beach Larson Simmons Parko TURRELL Williams Wilson Gann Gann Gann Gann Gen Gen Gen Gen Gen Gen Gen Gen Gen G	TRICIA Chief Tom Todd Todb Tom Tobe Tom	12000 N. PECOS ST., STE 100 95 W Broadway Aw 3190 S. Vaughn Way PO 180x 397 155 N. 17th Awe 444 E FRONT ST 2380 W 95th Awe PO 80X ST 155 N. 17th Awe 1444 E FRONT ST 2380 W 95th Awe PO 80X ST 8787 E 60th Awe PO 80X ST 8787 E 60th Awe PO 80X ST 8787 E 100th Awe 1500 E 100th Awe 1500 E 100th Awe 1500 E 100th Awe 1500 E 100th Awe 1680 E ALAMEDA RX WY 1680 E ALAMEDA RX WY 170 B 0 ST 170 B 100th Awe 170 ST 170 E 100th Awe 170 E 10th Awe 170	WESTMINS CO Aurora CO Aurora CO Aurora CO Aurora CO Aurora CO Greeley CO BRIGHTON CO BRIGHTON CO COMMENT CO GREENEY CO BRIGHTON CO GREENEY GREENEY CO GREENEY CO GREENEY CO GREENEY	80324-349 tallen@adamscountryed.com 80543 thes-fipsewelfifer.org 8.02E-09 tlanson@sevir.cepluscin.com 80621 topse-fipse-trat.com 80621 topse-fipse-trat.com 80621 topse-fipse-trat.com 80621 topse-fipse-trat.com 80621 topse-fipse-trat.com 80622 twilliams@fiethe@hts.org 80620 twilliams@fiethe@hts.org 80620 twilliams@fiethe@hts.org 80620 twilliams@fiethe@hts.org 80620 twilliams@fiethe@hts.org 80621 twilliams@fiethe@hts.org 80621 twilliams@fiethe@hts.org 80621 twilliams@fiethe@hts.org 80621 twilliams@fiethe@hts.org 80621 twilliams.org 80621 twilliams.org 80621 twilliams.org 80622 twilliams.org 80623 twilliams.org 80623 twilliams.org 80623 twilliams.org 80623 twilliams.org 80623 twilliams.org 80623 twilliams.org 80624 twilliams.org 80624 twilliams.org 80625 twilliams.org 80626 twilliams.org 80627 twilliams.org 80627 twilliams.org 80628 twilliams.org 80629 twil
ADAMS COUNTY ECONOMIC DEV. Southeast Welf in Protection District Box Effer Estates Home Owners Association Eastern Stope Rain Telephone Asso, Inc Welf County Welf County WERS SCHOOL DISTRICT 32) Ety of Tederal Heights Commerce City Worth Infra GID VANAIRE SKYPORT CORP. VANAIRE SKYPORT	Reach Lanson Simmons Parko TURRELL Williams Wilson Gann Gann Team Ollivier Email Even PERR Wilkie Work HOLDINGS LLC Fleming VANDER Finley Vander Wall POST OF CHILDCARE LANSON MINETA OSHEA OF CHILDCARE BLAKE STER LOMAN LOSSON MILITAR ADAMS COUNTY TROOP LOWE DON MCBROOM Fletcher THOMAS	TRICIA Chief Tom Todd Todb Tom Tobe Tom	12000 N. PECOS ST., STE 100 95 W BIROMAWA WA 3190 S. Vaughn Way PO Box 397 155 N. 17th Ave 444 E FRONT ST 1280 W 95th Ave PO Box 397 155 N. 17th Ave 144 E FRONT ST 1280 W 95th Ave PO Box 317 185 ENTRY CREATED TO ADD PEOPLE IN THIS ENTRY CREATED TO ADD PEOPLE IN PO Box 1208 MAIL CRECK TO Ken Keebel 7880 Elimwood Lane 1878 T URAPHET DRIVE #280 1514 E Commons Ave 1514 E. Commons Ave 1515 E. Commons Ave 1514 E. Commons Ave 1516 E. Commons Ave 1515 E. Commons Ave 1516 E. Commons Ave 1517 E. Sont Ave 1518 E. Commons Ave 1518 E	WESTMINS CO Keenesbur CO Aurora CO Aurora CO Aurora CO Aurora CO Aurora CO Greeley CO Greeley CO Greeley CO BRIGHTON CO CO EASTLAKE CO CO CENTERINE CO C	80234-349 tallen@adamscountryed.com 806431 bearhe.Beweedfire.org 8.021c109 tlancon@servicepluscrn.com 80631 toparhe.Beweedfire.org 80631 toparhe.Beweedfire.org 80631 toparhe.Beweedfire.org 805031 toparhe.Beweedfire.org 80503 trainien@comest.net 80502 twilliams@feethe.ghts.org 80503 varianien@comest.net 80502 varianien@comest.net 80502 varianien@comest.net 80502 twilliams@feethe.Beweedfire.org 80503 dripe_deathink.net
ADMAS COUNTY ECONOMIC DEV.  Southeast Welf in Protection District Boe Elder Estates Home Owners Association Eastern Sippe Rain Telephone Asso, Inc Weld County Welf County Welf County Welf County Welf County Welf SCHOOL DISTRICT 322 City of Federal Heights Commerce Oily Worth Infra GID VANAIRE SKYPORT CORP. VANAIRE CORP. VANA	Beach Lanson Simmons Parko TURRELL Williams Wilson Gann Gann Gann Team Team Team Team Team Team Team Team	TRICIA Chief Tom Todd Todd Tobe Tom Tobe Tom	12000 N. PECOS ST., STE 100 95 W Broadway Aw 3190 S. Vaughn Way PO 180x 397 155 N. 17th Awe 444 E FRONT ST 2380 W 95th Awe PO 80X ST 155 N. 17th Awe 144 E FRONT ST 2380 W 95th Awe PO 80X ST 887 E 60th Awe PO 80X ST 887 E 1081 Awe 1800 E 1081 Aw	WESTMINS CO  Keenesbur Co  Aurora CO  Aurora CO  Aurora CO  Aurora CO  Federal He CO  Commerce CO  BRIGHTON CO  BRIGHTON CO  EASTLAKE CO  CENTERING CO  GREENBY  GREE	80324-349 tallen@adamscountryed.com 80543 thes-fipsewelfifer.org 8.02E-09 tlanson@servicepluscin.com 80631 toparloo@weldgov.com 80631 toparloo@weldgov.com 80631 toparloo@weldgov.com 80631 toparloo@weldgov.com 80603 toparloo@execution@execution@gov.com 80605 twilliams@feche@pits.org 80605 twilliams@feche@pits.org 80607 vanaire@comcast.net vanaire@comcast.net vanaire@comcast.net 9575 ONE: relocation@executyrink.com 8061 wanaire@comcast.net vanaire@comcast.net vana
ADAMS COUNTY ECONOMIC DEV. Southeast Welf in Protection District Box Effer Estates Home Owners Association Eastern Stope Rain Telephone Asso, Inc Welf County Welf County WERS SCHOOL DISTRICT 32) Ety of Tederal Heights Commerce City Worth Infra GID VANAIRE SKYPORT CORP. VANAIRE SKYPORT	Reach Lanson Simmons Parko TURRELL Williams Wilson Gann Gann Team Ollivier Email Even PERR Wilkie Work HOLDINGS LLC Fleming VANDER Finley Vander Wall POST OF CHILDCARE LANSON MINETA OSHEA OF CHILDCARE BLAKE STER LOMAN LOSSON MILITAR ADAMS COUNTY TROOP LOWE DON MCBROOM Fletcher THOMAS	TRICIA Chief Tom Todd Todb Tom Tobe Tom	12000 N. PECOS ST., STE 100 95 W BIROMAWA WA 3190 S. Vaughn Way PO Box 397 155 N. 17th Ave 444 E FRONT ST 1280 W 95th Ave PO Box 397 155 N. 17th Ave 144 E FRONT ST 1280 W 95th Ave PO Box 317 185 ENTRY CREATED TO ADD PEOPLE IN THIS ENTRY CREATED TO ADD PEOPLE IN PO Box 1208 MAIL CRECK TO Ken Keebel 7880 Elimwood Lane 1878 T URAPHET DRIVE #280 1514 E Commons Ave 1514 E. Commons Ave 1515 E. Commons Ave 1514 E. Commons Ave 1516 E. Commons Ave 1515 E. Commons Ave 1516 E. Commons Ave 1517 E. Sont Ave 1518 E. Commons Ave 1518 E	WESTMINS CO Keenesbur CO Aurora CO Aurora CO Aurora CO Aurora CO Aurora CO Greeley CO Greeley CO Greeley CO BRIGHTON CO CO EASTLAKE CO CO CENTERINE CO C	80234-349 tallen@adamscountryed.com 806431 bearhe.Beweedfire.org 8.021c109 tlancon@servicepluscrn.com 80631 toparhe.Beweedfire.org 80631 toparhe.Beweedfire.org 80631 toparhe.Beweedfire.org 805031 toparhe.Beweedfire.org 80503 trainien@comest.net 80502 twilliams@feethe.ghts.org 80503 varianien@comest.net 80502 varianien@comest.net 80502 varianien@comest.net 80502 twilliams@feethe.Beweedfire.org 80503 dripe_deathink.net
ADAMS COUNTY ECONOMIC DEV. Southeast Weld Fire Protection District Box Elder Estates Home Owners Association Eastern Stope Rain Telephone Asso, Inc Weld County Weld County WERS SCHOOL DISTRICT 32/ City of Federal Heights Commerce City Worth Infra GID VANAIRE SKYPORT CORP. VANAIRE CORP. V	Reach Larson Simmons Parko TURRELL Williams Wilson Gann Gann Team Olivier Email Even White Williams Wilson Cann Team Olivier Email Even PEHR White Williams Wilson Comparison Fieldy Fie	TRICIA Chief Tom Todd Todb Tom Tobe Tom	12000 N. PECOS ST., STE 100 95 W Broadway Aw 3190 S. Vaughn Way PO Box 397 155 N. 17th Awe 444 E FRONT ST 2380 W 95th Awe 77 SERVER ST.	WESTMINS CO Aurora CO Auro	80324-395 tallen@adamscountryed.com 80545 thes-fibseweldfire.org 8.02E-109 tlancn@servicepluscm.com 80631 toparlo@weldgov.com 80631 toparlo@weldgov.com 80631 toparlo@weldgov.com 80503 tureflo@weldgov.com 80502 twillsom@elgov.com 805012 twillsom@elgov.com 80511 805013 twillsom@elgov.com 80511 80503 the twillsom@elgov.com 80514 805025 80503 the twillsom@elgov.com 80514 805025 80503 the twillsom@elgov.com 80503 the twillsom 80503 the
ADMAS COUNTY ECONOMIC DEV. Southeast Welf in Protection District Box Elder Estates Home Owners Association Eastern Sippe Rain Telephone Asso, inc Weld County Welf County WERS SCHOOL DISTRICT 321 City of Federal Heights Commerce Oily Worth Infra GID VANAIRE SKYPORT CORP. VARIAND TORT CORP. V	Beach Lanson Simmons Parko TURRELL Williams Wilson Gann Gann Gann Team Team Team Team Team Team Team Team	TRICIA Chief Tom Todd Todb Tom Tobe Tom	12000 N. PECOS ST., STE 100 95 W BIROSAWA WA 3190 S. Vaughn Way PO 100x 397 155S N. 1711 Ave 444 E FRONT ST 1230 W 301h Ave 155S N. 1711 Ave 444 E FRONT ST 1230 W 301h Ave 1701 Ave 17	WISTMINS CO Aurora CO Aurora CO Aurora CO Aurora CO Aurora CO Greeley CO BRIGHTON CO COMMENT CO CO GREENEW CO GREENEW CO GREENEW CO GREENEW CO GREENEW CO GREENEW CO CO GREENEW CO GREENEW CO CO CO GREENEW CO CO CO GREENEW CO CO CO GREENEW CO C	80234-349 tallen@adamscountyed.com 80543 thes-fipsewelffire.org 8.021-09 tlanson@sevir.cepluscim.com 80631 toparloo@weldgov.com 80631 toparloo@weldgov.com 80631 toparloo@weldgov.com 80631 toparloo@weldgov.com 80603 toparloo@execution@executionge.gov.org 80601 vanaive@comcast.net vanaive@comcast.net vanaive@comcast.net vanaive@comcast.net 9575 ONIV: recontion@centurylink.com 8061 vanaive@comcast.net 8061 vanaive@comcast.net 95804 vanaive@vanaive.com 96804 vanaive.gov.gov.gov.gov.gov.gov.gov.gov.gov.gov
ADMAS COUNTY ECONOMIC DEV. Southeast Wed fire Protection District Box Elder Estates Home Owners Association Eastern Stope Rain Telephone Asso, Inc Weld County Weld Street State Stope County Commerce City Worth Infra GID VANAIRE STROTOR CORP. VANAIRE CORP. VANA	Reach Larson Simmons Parko TURRELL Williams Wilson Gann Gann Team Olivier Email Even PERR Willie Williams VANDER VANDER VANDER VANDER VANDER SCHMINDINE ROSS FOGG  - TORSON VANDER ATTN: CITY PLANNER O'SHEA BLAKE BLAKE LAKKASTER ZISMAN CONSON MURATA OOS HULCARE BLAKE LAKKASTER ZISMAN CONSON MURATA OOS HULCARE BLAKE LAKKASTER ZISMAN CONSON MURATA OOS HULCARE BLAKE LAKKASTER ZISMAN CONSON MURATA HEADRICK KIKIPASTICK SECTION BILL BLAKE LAKKASTER ZISMAN CONSON MURATA HEADRICK KIKIPASTICK SECTION BILL BLAKE HEADRICK KIKIPASTICK SECTION BILL BLAKE LAKKASTER ZISMAN CONSON MURATA LAKKASTER ZISMAN CONSON MURATA SECTION BILL SECTION BILL BLAKCASTER LAKKASTER ZISMAN CONSON MURATA SECTION BILL SECTION BILL BLAKE LAKKASTER ZISMAN CONSON MURATA SECTION BILL SECTION BILL BLAKE BLAKE SECTION BILL SECTION BILL BLAKE BLAKE SECTION BILL SECTION BILL BLAKE BLAKE SECTION BILL BLAKE BLAKE SECTION BILL BLAKE BLAKE SECTION BILL BLAKE BLAKE BLAKE BLAKE SECTION BILL BLAKE B	TRICIA Chief Tom Todd Todb Tom Tobe Tom Tobe Tom	12000 N. PECOS ST., STE 100 95 W BIROMAWN AWA 3190 S. Vaughn Way PO Box 397 155 N. 17th Awe 444 E FRONT ST 2380 W 95th Awe 79 SOX 397 155 N. 17th Awe 1444 E FRONT ST 2380 W 95th Awe PO BOX 33 87 TURNPIRE ORNER PO BOX 1208 MAIL CHECK to Ken Knebel 7980 Elimwood Lane 8787 TURNPIRE DRIVE 2280 2154 E Commons Awe 3154 E Commons Awe 3154 E Commons Awe 3154 E Commons Awe 3156 E COMMON BOW 217 2400 E ORCHARD RD SUITE 3300 7400 E ORCHARD RD SUITE 3300 7400 E ORCHARD RD SUITE 3300 300 E 1001H AVE, 2002 7400 E ORCHARD RD, SUITE 3300 405 E 74TH AVE, 2002 7400 E ORCHARD RD, SUITE 3300 405 E 74TH AVE, 2002 7400 E ORCHARD RD, SUITE 3300 405 E 74TH AVE, 2002 7400 E ORCHARD RD, SUITE 3300 405 E 74TH AVE, 2002 7400 E ORCHARD RD, SUITE 3300 405 E 74TH AVE, 2002 7400 E ORCHARD RD, SUITE 3500 405 E 74TH AVE, 2002 7400 E ORCHARD RD, SUITE 3500 405 E 74TH AVE, 2002 3100 E NORTH RD 3100 BROADOWNY 11 UNION BLVD, SUITE 150 3200 NORTH HOLLY STREET 1420 ECKNOT ST 3300 ROADOWNY 11 UNION BLVD, SUITE 150 3200 NORTH HOLLY STREET 1420 ECKNOT ST 3300 ROADOWNY 11 UNION BLVD, SUITE 150 3200 NORTH HOLLY STREET 1420 ECKNOT ST 3300 ROADOWNY 141 UNION BLVD, SUITE 150 3300 ROADOWNY 141 UNION BLVD, SUITE 150 3300 FANAMAW WAY 1313 Shemman St 8500 633 17TH STREET 8400 633 17TH STREET	WESTMINS CO Aurora CO Auro	80234-349 tallen@adamscountryed.com 806451 bearh.Beweedfire.org 8.02E-109 tlanson@servicepluscm.com 80631 toarfo@weeldgov.com 80631 toarfo@weeldgov.com 80631 toarfo@weeldgov.com 80501 transon@elegov.com 80502 twillsom@elegov.com 80512 twillsom@elegov.com 80511 twillsom@elegov.com 80512 twillsom@elegov.com 80513 twillsom@elegov.com 80514 twillsom@elegov.com 80514 twillsom@elegov.com 80514 twillsom@elegov.com 80514 twillsom@elegov.com 80523 twillsom 80524 twillsom 80524 twillsom 80525 twillsom 805
ADMAS COUNTY ECONOMIC DEV. Southeast Welf in Protection District Box Elder Estates Home Owners Association Eastern Sippe Rain Telephone Asso, inc Weld County Welf County WERS SCHOOL DISTRICT 321 City of Federal Heights Commerce Oily Worth Infra GID VANAIRE SKYPORT CORP. VARIAND TORT CORP. V	Reach Larson Simmons Parko TURRELL Williams Wilson Gann Gann Team Olivier Email Even White Williams Wilson Cann Team Olivier Email Even PEHR White Williams Wilson Comparison Fieldy Fie	TRICIA Chief Tom Todd Todb Tom Tobe Tom	12000 N. PECOS ST., STE 100 95 W BIROSAWA WA 3190 S. Vaughn Way PO 100x 397 155S N. 1711 Ave 444 E FRONT ST 1230 W 301h Ave 155S N. 1711 Ave 444 E FRONT ST 1230 W 301h Ave 1701 Ave 17	WISTMINS CO Aurora CO Aurora CO Aurora CO Aurora CO Aurora CO Greeley CO BRIGHTON CO COMMENT CO CO GREENEW CO GREENEW CO GREENEW CO GREENEW CO GREENEW CO GREENEW CO CO GREENEW CO GREENEW CO CO CO GREENEW CO CO CO GREENEW CO CO CO GREENEW CO C	80234-349 tallen@adamscountyed.com 80543 thes-fipsewelffire.org 8.021-09 tlanson@sevir.cepluscim.com 80631 toparloo@weldgov.com 80631 toparloo@weldgov.com 80631 toparloo@weldgov.com 80631 toparloo@weldgov.com 80603 toparloo@execution@executionge.gov.org 80601 vanaive@comcast.net vanaive@comcast.net vanaive@comcast.net vanaive@comcast.net 9575 ONIV: recontion@centurylink.com 8061 vanaive@comcast.net 8061 vanaive@comcast.net 95804 vanaive@vanaive.com 96804 vanaive.gov.gov.gov.gov.gov.gov.gov.gov.gov.gov
ADAMS COUNTY ECONOMIC DEV. Southeast Weld Fire Protection District Box Effer Estates Home Owners Association Eastern Stope Rain Telephone Asso, Inc Weld County Weld County WERS SCHOOL DISTRICT 32] City of Tederal Heights Commerce City Worth Infa GID Commerce City Worth Infa GID WANNER SWPORT CORP. 2 Century Link WADLEY FARMS HOA WEST ADMS SOLI CONSERVATION DISTRICT-westadamscd @gmail.com Adams County Fire Protection District RESISHAY DITCH COMPANY Pomponio Terrace Metropolitan District TODO CREEK FARMS METRO DIST 82 ARREDEEN NETROPOLITAN DISTRICT NO 2 Adams East Development Co., LIC Adams East Westpolitan District ADDIC CONSULT OF ASSOCIATION	Reach Lanson Simmons Farko TURRELL Williams Wilson Gann Gann Team Colliver TURRELL Williams Wilson Gann Team Team Team Team Team Team Team Team	TRICIA Chief Tom Todd Todb Tom Tobe Tom	12000 N. PECOS ST., STE 100 95 W BIROSAWA WA 3190 S. Vaughn Way PO 100: 397 155S N. 1711 Ave 444 E FRONT ST 1280 W SOTH AVE 1500 S. 1711 AVE 444 E FRONT ST 1280 W SOTH AVE 1701 AVE 17	WESTMINS CO Keenesbur CO Aurora CO Aurora CO Aurora CO Aurora CO Aurora CO Greeley CO Greeley CO Greeley CO Greeley CO Greeley CO Greeley CO GREENEY GREENEY CO GREENEY GREENEY CO GREENEY CO GREENEY CO GREENEY CO GREENEY CO GREENEY	80234-345 tallen@adamscountryed.com 806451 beach@sewedfire.org 8.02E1-095 tanson@sewice@luscrn.com 80631 toparlo@wedgov.com 80631 toparlo@wedgov.com 80631 toparlo@wedgov.com 80631 toparlo@wedgov.com 80630 twinser@come.com 80630 twinser@come.com 80630 twinser@come.com 80630 twinser@come.com 80631 warser@come.com 80631 warser@come.com 80631 warser@come.com 80631 twinser@come.com 80632 twinser@come.com 80633 twinser@come.com 80634 twinser@come.com 80634 twinser@come.com 80634 twinser@come.com 80635 twinser@com 80635 twinser@come.com 80635 twinser@come.com 80635 twinser@come.com 80635 twinser@c
ADMAS COUNTY ECONOMIC DEV.  Southeast Weld Fire Protection District Boe Elder Estates Home Owners Association Eastern Sippe Rain Telephone Asso, Inc Weld County BYERS SCHOOL DISTRICT 322 City of Federal Heights Commerce City Worth Infra GID VANAIRE SKYPORT CORP. VANAIRE CORP. V	Reach Lanson Simmons Parko TURRELL Williams Wilson Gann Gann Team Gann Team Team CHAPT TEAM TEAM TEAM TEAM TEAM TEAM TEAM TEA	TRICIA Chief Tom Todd Todd Tobe Tom Tobe Tom Tim Tim Tim Tim Tim Tim Tim Tim Tim Ti	12000 N. PECOS ST., STE 100 95 W Broadway Awa 3190 S. Vaughn Way PO 100: 397 155 N. 17th Awe 444 E FRONT ST 12380 W 95th Awe PO 80X 337 155 N. 17th Awe 1444 E FRONT ST 12380 W 95th Awe PO 80X 35 155 N. 1208 MAIL CHECK to Ken Knobel 17890 Elmwood Lane 17897 TURNPIRE DRIVE 2820 1254 E Commons Awe 1255 E Commons Awe 1255 E Commons Awe 1256 E Commons Awe 1257 E Commons Awe 12	WESTMINS CO Keenesbur CO Aurora CO Aurora CO Aurora CO Aurora CO Aurora CO Greeley CO Greeley CO BRIGHTON CO BRIGHTON CO COMMENT CO GREENWE CO	80234-349 tallen@adamscountyed.com 80543 thea-fibesevedfire.org 80241-09 tlanson@sevire.epluscin.com 80631 toparlo@wedgov.com 80631 toparlo@wedgov.com 80631 toparlo@wedgov.com 80631 toparlo@wedgov.com 80630 twilliams@fecheghts.org 80502 twilliams@fecheghts.org 80502 twilliams@fecheghts.org 80502 twilliams@fecheghts.org 80503 toparlo@cast.net variate@comcast.net variate@comcast.net 90503 toparlo@cast.net 90504 toparlo@cast.net 90504 twilliams@fecheghts.org 80504 twilliams@fecheghts.org 80504 twilliams.com 80504 twilliams.com 80122 twilliams.com 80122 twilliams.com 80111 80504 twilliams.com 80112 twilliams.com 80111 80504 twilliams.com 80111 80503 twilliams.com 80111 80503 twilliams.com 80503 twilliams.com 80503 twilliams.com 80503 twilliams.com 80503 twilliams.com 80503 twilliams.com 80504 twilliams.com 80504 twilliams.com 80505 twilliams.com 80505 twilliams.com 80506 twilliams.com 80507 twilli
ADAMS COUNTY ECONOMIC DEV. Southeast Weld Fire Protection District Box Effer Estates Home Owners Association Eastern Stope Rain Telephone Asso, Inc Weld County Weld County WERS SCHOOL DISTRICT 32] City of Tederal Heights Commerce City Worth Infa GID Commerce City Worth Infa GID WANNER SWPORT CORP. 2 Century Link WADLEY FARMS HOA WEST ADMS SOLI CONSERVATION DISTRICT-westadamscd @gmail.com Adams County Fire Protection District RESISHAY DITCH COMPANY Pomponio Terrace Metropolitan District TODO CREEK FARMS METRO DIST 82 ARREDEEN NETROPOLITAN DISTRICT NO 2 Adams East Development Co., LIC Adams East Westpolitan District ADDIC CONSULT OF ASSOCIATION	Reach Lanson Simmons Farko TURRELL Williams Wilson Gann Gann Team Colliver TURRELL Williams Wilson Gann Team Team Team Team Team Team Team Team	TRICIA Chief Tom Todd Todb Tom Tobe Tom	12000 N. PECOS ST., STE 100 95 W BIROSAWA WA 3190 S. Vaughn Way PO 100: 397 155S N. 1711 Ave 444 E FRONT ST 1280 W SOTH AVE 1500 S. 1711 AVE 444 E FRONT ST 1280 W SOTH AVE 1701 AVE 17	WESTMINS CO Keenesbur CO Aurora CO Greeley CO Greeley CO Greeley CO Greeley CO Greeley CO GREENEY GREENEY CO GREENEY	80234-345 tallen@adamscountryed.com 806451 beach@sewedfire.org 8.02E1-095 tanson@sewice@luscrn.com 80631 toparlo@wedgov.com 80631 toparlo@wedgov.com 80631 toparlo@wedgov.com 80631 toparlo@wedgov.com 80630 twinser@come.com 80630 twinser@come.com 80630 twinser@come.com 80630 twinser@come.com 80631 warser@come.com 80631 warser@come.com 80631 warser@come.com 80631 twinser@come.com 80632 twinser@come.com 80633 twinser@come.com 80634 twinser@come.com 80634 twinser@come.com 80634 twinser@come.com 80635 twinser@com 80635 twinser@come.com 80635 twinser@come.com 80635 twinser@come.com 80635 twinser@c

FRONT RANGE METRO DIST.	COLLINS & COCKREL		390 UNION BLVD., SUTIE 400	DENVER CO	80228
GERMAN DITCH CO. & RESERVOIR	HOWARD	JOHN	8679 WCR 4	BRIGHTON CO	80603
GREATROCK NORTH HOA	DRUSE	CYRENA	28650 E 160TH PL	BRIGHTON CO	80603
HAZELTINE HEIGHTS	MOLINARO	SAM	8450 COUNTER DR.	HENDERSO CO	80640
HERITAGE AT TODD CREEK METRO DIST.	BEUTLER	GARY	2154 E. Commons Ave. Suite 2000	Centennial CO	80122
HIGH LINE CANAL	BARELA	GERI	1600 W. 12TH AVENUE	DENVER CO	80254
HIGH PLAIN WATER USERS ASSOC.	SEYMOUR	RAY	13955 QUEBEC	BRIGHTON CO	80602
HIMALAYA WATE AND SANT. DIST	DALTON	MATHEW	1700 LINCOLN ST., SUITE 3800	DENVER CO	80203
Hope Ditch Company	Gutierrez	Jeanette	2531 E 165th Ave	Brighton CO	80601
Hope Ditch Company	Gutierrez	Jeanette	2531 E 165th Ave	Brighton CO	80601
INDUSTRIAL PARK	COTTER	KEARBY	6625 E. 49TH AVE.	COMMERC CO	80022
Jefferson Soil Conservation District	Yegert	Mitch	DFC, Bldg 56, Room 2604	Denver CO	80225
Kinder Morgan, Inc	Atwater	Tim	370 Van Gordon St	Lakewood CO	80228
McCann Ditch and Reservoir Company	Henley	Ron	4395 Washington St.	Denver CO	80216
Metro North Chamber of Commerce	Obermeyer	Debb	1870 W 122ND AVE	WESTMINS CO	80234
MOBILE GARDENS	JONES	VERA MARIE	6250 FEDERAL #29	DENVER CO	80221
Mobile Home Gardens HOA			6250 Federal Blvd.	Denver CO	80237
MORGAN COUNTY QUALITY WATER DIST	OSTWALD	JERRY	P.O. BOX 1218	FT. MORG/CO	80701
MORGAN COUNTY RURAL ELECTRIC ASSOCIATION	OFFICE	MAIN	P.O. BOX 738	FORT MOR CO	80701
MOUNTAIN VIEW	HOWARD	JOHN	3680 E 168TH AVE.	BRIGHTON CO	80601
MUSTANG ACRES	GREBENC	J-M	1364 W. 154TH AVE.	BROOMFIE CO	80023
Neighborhood Improvement Committee	QUINTANA	LARRY	7780 MAGNOLIA ST	COMMERC CO	80022
NORTH FEDERAL HILLS HOMEOWNERS	FOX	NANCY	2520 W. 66TH PLACE	DENVER CO	80221
NORTH FEDERAL HILLS HOMEOWNERS	PRICE	ROBIN	2831 WEST 66TH PLACE	DENVER CO	80221
NORTH GATE	POMPONIO	LEONARD	6856 FEDERAL BLVD.	DENVER CO	80221
NORTHERN METROPOLITAN DISTRICT	COLLINS	JIM	390 UNION BLVD, SUITE 400	DENVER CO	80228
PRAIRIE CENTER METRO NO. #1	SISNEROS, P.C.	MCGEADY	141 Union Boulevard, Suite 150	Lakewood CO	80228
PVPOA / PRAIRIE VIEW HOMEOWNERS ASSOC.	HUTCHERSON	DIANA	P.O. BOX 96	WATKINS CO	80137
RIVERDALE DUNES METRO DIST. #1	•	•	141 UNION BLVD.	LAKEWOOI CO	80228-1814
SECOND CREEK RANCH METRO DIST	SECOND	CREEK	c/o Miller & Associates Law Offices, LLC	DENVER CO	80202
SHAW HEIGHTS WATER DISTRICT	O'NEAL	LLOYD-PRESIDENT	8870 Hunter Way	WESTMINS CO	80031
SILVER SPRINGS MANAGEMENT SPECIALISTS, INC	HOLDREN	KEVIN	11002 BENTON ST	WESTMINS CO	80020
SOUTH BRIGHTON CITIZEN GROUP	•		14110 BRIGHTON RD.	BRIGHTON CO	80601
TDS TELECOM	LYMAN	JIM	PO BOX 730		81428
THE BRIGHTON DITCH COMPANY	ROSENBROCK	DON	PO BOX 185	FT. LUPTOI CO	80621
THE BRIGHTON LATERAL DITCH COMPANY	DIRECTORS	BOARD OF	PO BOX 413	BRIGHTON CO	80601
THE HIGHLAND DITCH CO., INC	BARNES	FRANK	4322 STATE HWY 66	LONGMON CO	80501
The TOD Group	GROUP	THE TOD	1431 Euterpe Street	New Orlea LA	70130
THIRD CREEK WATER DISTRICT TODD CREEK VILLAGE MASTER ASSOCIATION	THIRD CREEK WATER DISTRICT BLACKWOOD	KAREN	MIKE DEWEESE PO BOX 1324	BRIGHTON CO EASTLAKE CO	80601 80614
TOWER METROPOLITAN DISTRICT	DALTON	MATHEW	1700 LINCOLN ST SUITE 3800	DENVER CO	80203
Town of Bennett - Water & Sanitation District	DALION	MATREW	355 4th St.	BENNETT CO	80203 80102
TOWN OF LOCHBUIE	SANCHEZ	MARI	703 WCR 37 Lochbuie	LOCHBUIE CO	80102
TOWN OF PARKER	SANCHEZ	MAKI	20120 EAST MAINSTREET	PARKER CO	80138
TRANSPORT METROPOLITAN DISTRICT NO. 1	WHITE	GARY R	c/o White Bear & Ankele	HIGHLAND CO	80138
Tri-County Health: Mail CHECK to Sheila Lynch	Health	Tri-County	landuse@tchd.org	CO	80125
UNITED WATER AND SANITATION - PRESIDENT	LEMBKE	ROBERT A.	8301 E. Prentice Ave. Suite 120	GREENWO CO	80111
US FISH & WILDLIFE SERVICE	LEIVIBRE	ROBERT A.	134 UNION BLVD	LAKEWOO CO	80228
US GEOLOGICAL SURVEY	GEOLOGICAL SURVEY	US	P.O. BOX 25046 Federal Center	DENVER CO	80225
VANTAGE ESTATES	JAMES	JERILYN	30085 E 128TH AVE	COMMERC CO	80022
WADLEY FARMS 3RD FILING	MONROE	BEVERLY	HOMESTEAD MANAGEMENT CORP.	WESTMINS CO	80234
WELCH'S HILLTOP ACRES ARCH. CONTROL	KEIL	FRED	15373 KIMBARK DRIVE	BRIGHTON CO	80601
WESTLAKE WATER AND SAN, DIST.	GREAVES	DOROTHY	13751 STUART ST	BROOMFIE CO	80020
Wiggins Telephone Association	Hendri	Terry	PO Box 690	Wiggins CO	80654
		,	- · · · · ·		

4501 INVESTMENTS LLC 4440 W 52ND PL DENVER CO 80212-4012 BERKELEY VILLAGE CENTER LLC 1862 S PARKER RD DENVER CO 80231-2910

4600 W 60TH AVENUE LLC 884 SAINT PAUL ST DENVER CO 80206-3938 BIESEMEIER INDUSTRIAL PARK INC 4711 W 58TH AVE ARVADA CO 80002-7009

5195 LLC 5135 W 58TH AVE UNIT 5 ARVADA CO 80002-7025 CARTER ROGER D LIVING TRUST 1/2 INT AND RUDDEN-CARTER WENDY LIVING TRUST THE 1/2 4440 W 52ND PL DENVER CO 80212-4012

52ND AVENUE INVESTMENTS LLC 4420 W 52ND PL DENVER CO 80212-4012 CARTER ROGER D LIVING TRUST 50% INT AND RUDDEN-CARTER WENDY LIVING TRUST 50% INT 4440 W 52ND PL DENVER CO 80212-4012

ADVANTAGE PROPERTIES II LLC 4475 W 58TH AVE UNITE E ARVADA CO 80002 CHAVEZ ALDO 5128 ALCOTT ST DENVER CO 80221-1271

API INVESTMENTS LLC 16395 W 54TH AVE GOLDEN CO 80403-1124

DUCTS HOLDINGS LLC 5156 W 58TH AVE STE A ARVADA CO 80002-7013

BEHUNIN FAMILY TRUST THE 6114 UTICA ST ARVADA CO 80003-6854 FARRAR SCOTT A 5091 W 52ND AVE DENVER CO 80212

BERKELEY AT REGIS OWNER LLC 11965 VENICE BLVD STE 309 LOS ANGELES CA 90066-3981 GORALNIK PATRICIA E C/O GLORIA RUDDEN 4420 W 52ND PL DENVER CO 80212-4012

BERKELEY INVESTMENTS 5400 SHERIDAN BLVD ARVADA CO 80002-7046 GORALNIK PATRICIA E C/O GLORIA RUDDEN 4420 W 52ND PLACE DENVER CO 80212

BERKELEY VILLAGE 5400 SHERIDAN BLVD ARVADA CO 80002-7046 GREBB WEST 3 LLC 5595 FEDERAL BLVD DENVER CO 80221-6574 HILLEN WILLIAM D 2303 FOSSIL TRACE DR GOLDEN CO 80401-6149 PTG ADVENTURE LLC 17534 W 53RD DRIVE GOLDEN CO 80403

KC TRUST II THE 4096 YOUNGFIELD ST WHEAT RIDGE CO 80033-3862

PTG ADVENTURES LLC 17534 W 53RD DR GOLDEN CO 80403-1139

LEE KUNZ DEVELOPMENT LLC 4096 YOUNGFIELD ST WHEAT RIDGE CO 80033 READY MIXED CONCRETE COMPANY 5775 FRANKLIN ST DENVER CO 80216-1521

LESNIAK JAMES JOSEPH AND JERGE LESNIAK LISA ANN 3084 SUGARLOAF RD BOULDER CO 80302 REGIONAL TRANSPORTATION DISTRICT 1600 BLAKE ST DENVER CO 80202-1399

LOC NO 2 LLC 5520 HARLAN ST ARVADA CO 80002 SAND BROTHERS HOLDING LLC 4435 W 58TH AVENUE ARVADA CO 80002

LU-TEK INCORPORATED 5135 WEST 58TH AVE UNIT 5 ARVADA CO 80002 SBC ARCHWAY IX LLC 6161 S SYRACUSE WAY STE 330 GREENWOOD VILLAGE CO 80111-4755

MATHEWS FAMILY LLC 4700 W 60TH AVE UNIT 1 ARVADA CO 80003-6928 SBGM LAND TRUST (DATED 12/24/2008) PO BOX 306 PINE CO 80470-0306

PENDLETON BONNE LU 1/2 INT AND PENDLETON BRIAN CLARK 1/2 INT 4579 W 52ND AVE DENVER CO 80212-4007 SBS HOLDINGS LLC 5106 W 58TH AVE ARVADA CO 80002-7010

PKS ARVADA LLC C/O PRIORITY PLASTICS INC 500 INDUSTRIAL PARK DRIVE PORTLAND IN 47371 SCS COMMERCIAL PROPERTIES LLC 10759 YUKON STREET BROOMFIELD CO 80021

PLH LLC PO BOX 12439 DENVER CO 80212-0439 SHERIDAN STATION 5950 LLC 10835 RAINRIBBON RD HIGHLANDS RANCH CO 80126-5659 SIMPLY STORAGE HOLDINGS COLORADO LLC 2700 CUMBERLAND PKWY SE STE 530 ATLANTA GA 30339-3321 ARVADA RIDGE PROPERTIES LLC OR CURRENT RESIDENT 5016 W 58TH AVE ARVADA CO 80002-7002

SPS 4455 LLC 16032 W 74TH AVE ARVADA CO 80007-7506 BERKELEY INVESTMENTS OR CURRENT RESIDENT 5400 SHERIDAN BLVD ARVADA CO 80002-7046

SULLIVAN MANAGEMENT LLC 15133 W 55TH DR GOLDEN CO 80403-2924 BERKELEY WATER AND SANITATION DISTRICT OR CURRENT RESIDENT 4455 W 58TH AVE UNIT A ARVADA CO 80002

THRAILKILL GEORGE D AND THRAILKILL JESSIE A NEED ADDRESS BLUHM EDWARD L AND BLUHM LORRETTA K OR CURRENT RESIDENT 5089 W 52ND AVE DENVER CO 80212-4010

THREE BY FOUR HORSES INC 7851 S ELATI ST STE 201 LITTLETON CO 80120-8081 BOONESBORO ENTERPRISES LLC OR CURRENT RESIDENT 4781 W 58TH AVE ARVADA CO 80002

TRIPLE S HOLDINGS LLC 5106 W 58TH AVE ARVADA CO 80002-7010 CABRIALES RAMON AND CABRIALES MARIA OR CURRENT RESIDENT 4545 W 52ND AVE DENVER CO 80212-4007

W A WOOD SHOP LLC 10441 HOLLYHOCK CT HIGHLANDS RANCH CO 80129-6311 CARTER ROGER D LIVING TRUST 50% INT AND RUDDEN-CARTER WENDY LIVING TRUST 50% INT

OR CURRENT RESIDENT 4440 W 52ND PL DENVER CO 80212-4012

WA WOOD SHOP LLC 10441 HOLLYHOCK CT HIGHLANDS RANCH CO 80129-6311 CHAFFEE MIKE OR CURRENT RESIDENT 4960 W 60TH AVE ARVADA CO 80003-6917

WHITE JAMES F/EVELYN J TRUSTEES/WHITE JAMES F LIVING TRUST/WHITE EVELYN LIVING 2350 W 153RD PL BROOMFIELD CO 80023

CORNELL WILLIAM DAVID AND CORNELL JOY RENEE OR CURRENT RESIDENT 4804 W 60TH AVE ARVADA CO 80003-6915

ZAMARRIPA ALICE L TRUST THE 5048 W 60TH AVE ARVADA CO 80003-6919 DUCTS HOLDINGS LLC OR CURRENT RESIDENT 5156 W 58TH AVE STE A ARVADA CO 80002-7013 ELECTRICAL FEDERAL CREDIT UNION OR CURRENT RESIDENT 5080 W 60TH AVE ARVADA CO 80003-6919

GALLEGOS SCOTT A OR CURRENT RESIDENT 4651 W 52ND AVE DENVER CO 80212-4008

GOM HOLDINGS LLC OR CURRENT RESIDENT 5106 W 58TH AVE ARVADA CO 80002-7010

GORALNIK PATRICIA E OR CURRENT RESIDENT 4409 W 52ND AVE DENVER CO 80212

HILL LANA L AND HILL MATTHEW OR CURRENT RESIDENT 5095 W 52ND AVE DENVER CO 80212-4010

HOWLAND CHRISTINE L OR CURRENT RESIDENT 4900 W 60TH AVE ARVADA CO 80003-6917

INDUSTRIAL CHEMICALS CORPORATION OR CURRENT RESIDENT 4711 W 58TH AVE ARVADA CO 80002-7009

KLINE DAVID A OR CURRENT RESIDENT 4980 W 60TH AVE ARVADA CO 80003-6917

KRANTZ ROBERT MICHAEL AND KRANTZ JETTIE MARIE OR CURRENT RESIDENT 5030 W 60TH AVE ARVADA CO 80003-6919

LAES KATIE D AND LAES JANET RAE OR CURRENT RESIDENT 4806 W 60TH AVE ARVADA CO 80003-6915 LOCKWOOD ROBERT OR CURRENT RESIDENT 4569 W 52ND AVE DENVER CO 80212-4007

MARTINSON STEVEN E AND MARTINSON MARITA K OR CURRENT RESIDENT 4880 W 60TH AVENUE ARVADA CO 80003

MATHEWS FAMILY LLC OR CURRENT RESIDENT 4700 W 60TH AVE UNIT 1 ARVADA CO 80003-6928

MEDINA NICOLAS OR CURRENT RESIDENT 4705 W 52ND AVE DENVER CO 80212-4009

NEAL ROBERT OR CURRENT RESIDENT 5301 TENNYSON STREET DENVER CO 80212

NOTHDURFT MARK WESLEY OR CURRENT RESIDENT 4475 W 58TH AVE UNIT D ARVADA CO 80002-7008

PENDLETON BONNE LU 1/2 INT AND PENDLETON BRIAN CLARK 1/2 INT OR CURRENT RESIDENT 4579 W 52ND AVE DENVER CO 80212-4007

PERRY RICHARD OR CURRENT RESIDENT 4709 W 52ND AVE DENVER CO 80212-4009

RAH ENTERPRISES LLC OR CURRENT RESIDENT 5076 W 58TH AVE ARVADA CO 80002-7002

RUDDEN GLORIA G LIVING TRUST OR CURRENT RESIDENT 4420 W 52ND PL DENVER CO 80212-4012 RUDDEN MICHAEL J OR CURRENT RESIDENT 5205 TENNYSON ST DENVER CO 80212 CURRENT RESIDENT 4631 W 58TH AVE ARVADA CO 80002-7004

RUIZ JUAN OR CURRENT RESIDENT 5083 W 52ND AVE DENVER CO 80212-4010 CURRENT RESIDENT 4435 W 58TH AVE UNIT A ARVADA CO 80002-7006

S AND W INVESTMENTS LLC OR CURRENT RESIDENT 4455 W 58TH AVE UNIT E ARVADA CO 80002 CURRENT RESIDENT 4435 W 58TH AVE UNIT B ARVADA CO 80002-7006

SAND BROTHERS HOLDING LLC OR CURRENT RESIDENT 4435 W 58TH AVENUE ARVADA CO 80002 CURRENT RESIDENT 4435 W 58TH AVE UNIT C ARVADA CO 80002-7006

SANDERS ALLEN D OR CURRENT RESIDENT 4810 W 60TH AVE ARVADA CO 80003-6915 CURRENT RESIDENT 4435 W 58TH AVE UNIT D ARVADA CO 80002-7006

ST CLAIR MARIE E OR CURRENT RESIDENT 5295 TENNYSON ST DENVER CO 80212-4045 CURRENT RESIDENT 4435 W 58TH AVE UNIT E ARVADA CO 80002-7006

UNC S LLC OR CURRENT RESIDENT 5055 W 58TH AVE ARVADA CO 80002-7015 CURRENT RESIDENT 4455 W 58TH AVE UNIT B ARVADA CO 80002-7007

VO PHU THI OR CURRENT RESIDENT 4920 W 60TH AVE ARVADA CO 80003-6917 CURRENT RESIDENT 4455 W 58TH AVE UNIT C ARVADA CO 80002-7007

ZAMARRIPA ALICE L TRUST THE OR CURRENT RESIDENT 5048 W 60TH AVE ARVADA CO 80003-6919 CURRENT RESIDENT 4455 W 58TH AVE UNIT D ARVADA CO 80002-7007

CURRENT RESIDENT 5046 W 58TH AVE ARVADA CO 80002-7002 CURRENT RESIDENT 4475 W 58TH AVE UNIT A ARVADA CO 80002-7008 CURRENT RESIDENT 4475 W 58TH AVE UNIT B ARVADA CO 80002-7008 CURRENT RESIDENT 5550 SHERIDAN BLVD ARVADA CO 80002-7020

CURRENT RESIDENT 4475 W 58TH AVE UNIT C ARVADA CO 80002-7008 CURRENT RESIDENT 5400 SHERIDAN BLVD LOT 61 ARVADA CO 80002-7027

CURRENT RESIDENT 4475 W 58TH AVE UNIT E ARVADA CO 80002-7008

CURRENT RESIDENT 5400 SHERIDAN BLVD LOT 62 ARVADA CO 80002-7027

CURRENT RESIDENT 5300 SHERIDAN BLVD STE A ARVADA CO 80002-7011 CURRENT RESIDENT 5400 SHERIDAN BLVD LOT 63 ARVADA CO 80002-7027

CURRENT RESIDENT 5300 SHERIDAN BLVD STE B ARVADA CO 80002-7011 CURRENT RESIDENT 5400 SHERIDAN BLVD LOT 64 ARVADA CO 80002-7027

CURRENT RESIDENT 5156 W 58TH AVE STE B ARVADA CO 80002-7013 CURRENT RESIDENT 5400 SHERIDAN BLVD LOT 65 ARVADA CO 80002-7027

CURRENT RESIDENT 4911 W 58TH AVE ARVADA CO 80002-7014 CURRENT RESIDENT 5400 SHERIDAN BLVD LOT 66 ARVADA CO 80002-7027

CURRENT RESIDENT 4420 W 58TH AVE ARVADA CO 80002-7016 CURRENT RESIDENT 5400 SHERIDAN BLVD LOT 67 ARVADA CO 80002-7027

CURRENT RESIDENT 5398 SHERIDAN BLVD ARVADA CO 80002-7018 CURRENT RESIDENT 5400 SHERIDAN BLVD LOT 68 ARVADA CO 80002-7027

CURRENT RESIDENT 5402 SHERIDAN BLVD ARVADA CO 80002-7019 CURRENT RESIDENT 5400 SHERIDAN BLVD LOT 69 ARVADA CO 80002-7027 CURRENT RESIDENT 5400 SHERIDAN BLVD LOT 70 ARVADA CO 80002-7027 CURRENT RESIDENT 5400 SHERIDAN BLVD LOT 80 ARVADA CO 80002-7027

CURRENT RESIDENT 5400 SHERIDAN BLVD LOT 71 ARVADA CO 80002-7027

CURRENT RESIDENT 5400 SHERIDAN BLVD LOT 41 ARVADA CO 80002-7028

CURRENT RESIDENT 5400 SHERIDAN BLVD LOT 72 ARVADA CO 80002-7027

CURRENT RESIDENT 5400 SHERIDAN BLVD LOT 42 ARVADA CO 80002-7028

CURRENT RESIDENT 5400 SHERIDAN BLVD LOT 73 ARVADA CO 80002-7027 CURRENT RESIDENT 5400 SHERIDAN BLVD LOT 43 ARVADA CO 80002-7028

CURRENT RESIDENT 5400 SHERIDAN BLVD LOT 74 ARVADA CO 80002-7027 CURRENT RESIDENT 5400 SHERIDAN BLVD LOT 44 ARVADA CO 80002-7028

CURRENT RESIDENT 5400 SHERIDAN BLVD LOT 75 ARVADA CO 80002-7027 CURRENT RESIDENT 5400 SHERIDAN BLVD LOT 45 ARVADA CO 80002-7028

CURRENT RESIDENT 5400 SHERIDAN BLVD LOT 76 ARVADA CO 80002-7027 CURRENT RESIDENT 5400 SHERIDAN BLVD LOT 46 ARVADA CO 80002-7028

CURRENT RESIDENT 5400 SHERIDAN BLVD LOT 77 ARVADA CO 80002-7027 CURRENT RESIDENT 5400 SHERIDAN BLVD LOT 47 ARVADA CO 80002-7028

CURRENT RESIDENT 5400 SHERIDAN BLVD LOT 78 ARVADA CO 80002-7027 CURRENT RESIDENT 5400 SHERIDAN BLVD LOT 48 ARVADA CO 80002-7028

CURRENT RESIDENT 5400 SHERIDAN BLVD LOT 79 ARVADA CO 80002-7027 CURRENT RESIDENT 5400 SHERIDAN BLVD LOT 49 ARVADA CO 80002-7028 CURRENT RESIDENT 5400 SHERIDAN BLVD LOT 50 ARVADA CO 80002-7028 CURRENT RESIDENT 5400 SHERIDAN BLVD LOT 60 ARVADA CO 80002-7028

CURRENT RESIDENT 5400 SHERIDAN BLVD LOT 51 ARVADA CO 80002-7028 CURRENT RESIDENT 5400 SHERIDAN BLVD LOT 21 ARVADA CO 80002-7029

CURRENT RESIDENT 5400 SHERIDAN BLVD LOT 52 ARVADA CO 80002-7028

CURRENT RESIDENT 5400 SHERIDAN BLVD LOT 22 ARVADA CO 80002-7029

CURRENT RESIDENT 5400 SHERIDAN BLVD LOT 53 ARVADA CO 80002-7028 CURRENT RESIDENT 5400 SHERIDAN BLVD LOT 23 ARVADA CO 80002-7029

CURRENT RESIDENT 5400 SHERIDAN BLVD LOT 54 ARVADA CO 80002-7028 CURRENT RESIDENT 5400 SHERIDAN BLVD LOT 24 ARVADA CO 80002-7029

CURRENT RESIDENT 5400 SHERIDAN BLVD LOT 55 ARVADA CO 80002-7028 CURRENT RESIDENT 5400 SHERIDAN BLVD LOT 25 ARVADA CO 80002-7029

CURRENT RESIDENT 5400 SHERIDAN BLVD LOT 56 ARVADA CO 80002-7028 CURRENT RESIDENT 5400 SHERIDAN BLVD LOT 26 ARVADA CO 80002-7029

CURRENT RESIDENT 5400 SHERIDAN BLVD LOT 57 ARVADA CO 80002-7028 CURRENT RESIDENT 5400 SHERIDAN BLVD LOT 27 ARVADA CO 80002-7029

CURRENT RESIDENT 5400 SHERIDAN BLVD LOT 58 ARVADA CO 80002-7028 CURRENT RESIDENT 5400 SHERIDAN BLVD LOT 28 ARVADA CO 80002-7029

CURRENT RESIDENT 5400 SHERIDAN BLVD LOT 59 ARVADA CO 80002-7028 CURRENT RESIDENT 5400 SHERIDAN BLVD LOT 29 ARVADA CO 80002-7029 CURRENT RESIDENT 5400 SHERIDAN BLVD LOT 30 ARVADA CO 80002-7029 CURRENT RESIDENT 5400 SHERIDAN BLVD LOT 40 ARVADA CO 80002-7029

CURRENT RESIDENT 5400 SHERIDAN BLVD LOT 31 ARVADA CO 80002-7029

CURRENT RESIDENT 5400 SHERIDAN BLVD LOT 1 ARVADA CO 80002-7030

CURRENT RESIDENT 5400 SHERIDAN BLVD LOT 32 ARVADA CO 80002-7029

CURRENT RESIDENT 5400 SHERIDAN BLVD LOT 10 ARVADA CO 80002-7030

CURRENT RESIDENT 5400 SHERIDAN BLVD LOT 33 ARVADA CO 80002-7029 CURRENT RESIDENT 5400 SHERIDAN BLVD LOT 11 ARVADA CO 80002-7030

CURRENT RESIDENT 5400 SHERIDAN BLVD LOT 34 ARVADA CO 80002-7029 CURRENT RESIDENT 5400 SHERIDAN BLVD LOT 12 ARVADA CO 80002-7030

CURRENT RESIDENT 5400 SHERIDAN BLVD LOT 35 ARVADA CO 80002-7029 CURRENT RESIDENT 5400 SHERIDAN BLVD LOT 13 ARVADA CO 80002-7030

CURRENT RESIDENT 5400 SHERIDAN BLVD LOT 36 ARVADA CO 80002-7029 CURRENT RESIDENT 5400 SHERIDAN BLVD LOT 14 ARVADA CO 80002-7030

CURRENT RESIDENT 5400 SHERIDAN BLVD LOT 37 ARVADA CO 80002-7029 CURRENT RESIDENT 5400 SHERIDAN BLVD LOT 15 ARVADA CO 80002-7030

CURRENT RESIDENT 5400 SHERIDAN BLVD LOT 38 ARVADA CO 80002-7029 CURRENT RESIDENT 5400 SHERIDAN BLVD LOT 16 ARVADA CO 80002-7030

CURRENT RESIDENT 5400 SHERIDAN BLVD LOT 39 ARVADA CO 80002-7029 CURRENT RESIDENT 5400 SHERIDAN BLVD LOT 17 ARVADA CO 80002-7030 CURRENT RESIDENT 5400 SHERIDAN BLVD LOT 18 ARVADA CO 80002-7030 CURRENT RESIDENT 5400 SHERIDAN BLVD LOT 9 ARVADA CO 80002-7030

CURRENT RESIDENT 5400 SHERIDAN BLVD LOT 19 ARVADA CO 80002-7030

CURRENT RESIDENT 5400 SHERIDAN BLVD OFC OFC ARVADA CO 80002-7030

CURRENT RESIDENT 5400 SHERIDAN BLVD LOT 2 ARVADA CO 80002-7030 CURRENT RESIDENT 5400 SHERIDAN BLVD LOT 161 ARVADA CO 80002-7031

CURRENT RESIDENT 5400 SHERIDAN BLVD LOT 20 ARVADA CO 80002-7030 CURRENT RESIDENT 5400 SHERIDAN BLVD LOT 162 ARVADA CO 80002-7031

CURRENT RESIDENT 5400 SHERIDAN BLVD LOT 3 ARVADA CO 80002-7030 CURRENT RESIDENT 5400 SHERIDAN BLVD LOT 163 ARVADA CO 80002-7031

CURRENT RESIDENT 5400 SHERIDAN BLVD LOT 4 ARVADA CO 80002-7030 CURRENT RESIDENT 5400 SHERIDAN BLVD LOT 164 ARVADA CO 80002-7031

CURRENT RESIDENT 5400 SHERIDAN BLVD LOT 5 ARVADA CO 80002-7030 CURRENT RESIDENT 5400 SHERIDAN BLVD LOT 165 ARVADA CO 80002-7031

CURRENT RESIDENT 5400 SHERIDAN BLVD LOT 6 ARVADA CO 80002-7030 CURRENT RESIDENT 5400 SHERIDAN BLVD LOT 166 ARVADA CO 80002-7031

CURRENT RESIDENT 5400 SHERIDAN BLVD LOT 7 ARVADA CO 80002-7030 CURRENT RESIDENT 5400 SHERIDAN BLVD LOT 167 ARVADA CO 80002-7031

CURRENT RESIDENT 5400 SHERIDAN BLVD LOT 8 ARVADA CO 80002-7030 CURRENT RESIDENT 5400 SHERIDAN BLVD LOT 168 ARVADA CO 80002-7031 CURRENT RESIDENT 5400 SHERIDAN BLVD LOT 169 ARVADA CO 80002-7031 CURRENT RESIDENT 5400 SHERIDAN BLVD LOT 179 ARVADA CO 80002-7031

CURRENT RESIDENT 5400 SHERIDAN BLVD LOT 170 ARVADA CO 80002-7031

CURRENT RESIDENT 5400 SHERIDAN BLVD LOT 180 ARVADA CO 80002-7031

CURRENT RESIDENT 5400 SHERIDAN BLVD LOT 171 ARVADA CO 80002-7031 CURRENT RESIDENT 5400 SHERIDAN BLVD LOT 141 ARVADA CO 80002-7032

CURRENT RESIDENT 5400 SHERIDAN BLVD LOT 172 ARVADA CO 80002-7031 CURRENT RESIDENT 5400 SHERIDAN BLVD LOT 142 ARVADA CO 80002-7032

CURRENT RESIDENT 5400 SHERIDAN BLVD LOT 173 ARVADA CO 80002-7031 CURRENT RESIDENT 5400 SHERIDAN BLVD LOT 143 ARVADA CO 80002-7032

CURRENT RESIDENT 5400 SHERIDAN BLVD LOT 174 ARVADA CO 80002-7031 CURRENT RESIDENT 5400 SHERIDAN BLVD LOT 144 ARVADA CO 80002-7032

CURRENT RESIDENT 5400 SHERIDAN BLVD LOT 175 ARVADA CO 80002-7031 CURRENT RESIDENT 5400 SHERIDAN BLVD LOT 145 ARVADA CO 80002-7032

CURRENT RESIDENT 5400 SHERIDAN BLVD LOT 176 ARVADA CO 80002-7031 CURRENT RESIDENT 5400 SHERIDAN BLVD LOT 146 ARVADA CO 80002-7032

CURRENT RESIDENT 5400 SHERIDAN BLVD LOT 177 ARVADA CO 80002-7031 CURRENT RESIDENT 5400 SHERIDAN BLVD LOT 147 ARVADA CO 80002-7032

CURRENT RESIDENT 5400 SHERIDAN BLVD LOT 178 ARVADA CO 80002-7031 CURRENT RESIDENT 5400 SHERIDAN BLVD LOT 148 ARVADA CO 80002-7032 CURRENT RESIDENT 5400 SHERIDAN BLVD LOT 149 ARVADA CO 80002-7032 CURRENT RESIDENT 5400 SHERIDAN BLVD LOT 159 ARVADA CO 80002-7032

CURRENT RESIDENT 5400 SHERIDAN BLVD LOT 150 ARVADA CO 80002-7032 CURRENT RESIDENT 5400 SHERIDAN BLVD LOT 160 ARVADA CO 80002-7032

CURRENT RESIDENT 5400 SHERIDAN BLVD LOT 151 ARVADA CO 80002-7032 CURRENT RESIDENT 5400 SHERIDAN BLVD LOT 121 ARVADA CO 80002-7033

CURRENT RESIDENT 5400 SHERIDAN BLVD LOT 152 ARVADA CO 80002-7032 CURRENT RESIDENT 5400 SHERIDAN BLVD LOT 122 ARVADA CO 80002-7033

CURRENT RESIDENT 5400 SHERIDAN BLVD LOT 153 ARVADA CO 80002-7032 CURRENT RESIDENT 5400 SHERIDAN BLVD LOT 123 ARVADA CO 80002-7033

CURRENT RESIDENT 5400 SHERIDAN BLVD LOT 154 ARVADA CO 80002-7032 CURRENT RESIDENT 5400 SHERIDAN BLVD LOT 124 ARVADA CO 80002-7033

CURRENT RESIDENT 5400 SHERIDAN BLVD LOT 155 ARVADA CO 80002-7032 CURRENT RESIDENT 5400 SHERIDAN BLVD LOT 125 ARVADA CO 80002-7033

CURRENT RESIDENT 5400 SHERIDAN BLVD LOT 156 ARVADA CO 80002-7032 CURRENT RESIDENT 5400 SHERIDAN BLVD LOT 126 ARVADA CO 80002-7033

CURRENT RESIDENT 5400 SHERIDAN BLVD LOT 157 ARVADA CO 80002-7032 CURRENT RESIDENT 5400 SHERIDAN BLVD LOT 127 ARVADA CO 80002-7033

CURRENT RESIDENT 5400 SHERIDAN BLVD LOT 158 ARVADA CO 80002-7032 CURRENT RESIDENT 5400 SHERIDAN BLVD LOT 128 ARVADA CO 80002-7033 CURRENT RESIDENT 5400 SHERIDAN BLVD LOT 129 ARVADA CO 80002-7033 CURRENT RESIDENT 5400 SHERIDAN BLVD LOT 139 ARVADA CO 80002-7033

CURRENT RESIDENT 5400 SHERIDAN BLVD LOT 130 ARVADA CO 80002-7033 CURRENT RESIDENT 5400 SHERIDAN BLVD LOT 140 ARVADA CO 80002-7033

CURRENT RESIDENT 5400 SHERIDAN BLVD LOT 131 ARVADA CO 80002-7033 CURRENT RESIDENT 5400 SHERIDAN BLVD LOT 101 ARVADA CO 80002-7034

CURRENT RESIDENT 5400 SHERIDAN BLVD LOT 132 ARVADA CO 80002-7033 CURRENT RESIDENT 5400 SHERIDAN BLVD LOT 102 ARVADA CO 80002-7034

CURRENT RESIDENT 5400 SHERIDAN BLVD LOT 133 ARVADA CO 80002-7033 CURRENT RESIDENT 5400 SHERIDAN BLVD LOT 103 ARVADA CO 80002-7034

CURRENT RESIDENT 5400 SHERIDAN BLVD LOT 134 ARVADA CO 80002-7033 CURRENT RESIDENT 5400 SHERIDAN BLVD LOT 104 ARVADA CO 80002-7034

CURRENT RESIDENT 5400 SHERIDAN BLVD LOT 135 ARVADA CO 80002-7033 CURRENT RESIDENT 5400 SHERIDAN BLVD LOT 105 ARVADA CO 80002-7034

CURRENT RESIDENT 5400 SHERIDAN BLVD LOT 136 ARVADA CO 80002-7033 CURRENT RESIDENT 5400 SHERIDAN BLVD LOT 106 ARVADA CO 80002-7034

CURRENT RESIDENT 5400 SHERIDAN BLVD LOT 137 ARVADA CO 80002-7033 CURRENT RESIDENT 5400 SHERIDAN BLVD LOT 107 ARVADA CO 80002-7034

CURRENT RESIDENT 5400 SHERIDAN BLVD LOT 138 ARVADA CO 80002-7033 CURRENT RESIDENT 5400 SHERIDAN BLVD LOT 108 ARVADA CO 80002-7034 CURRENT RESIDENT 5400 SHERIDAN BLVD LOT 109 ARVADA CO 80002-7034 CURRENT RESIDENT 5400 SHERIDAN BLVD LOT 119 ARVADA CO 80002-7034

CURRENT RESIDENT 5400 SHERIDAN BLVD LOT 110 ARVADA CO 80002-7034

CURRENT RESIDENT 5400 SHERIDAN BLVD LOT 120 ARVADA CO 80002-7034

CURRENT RESIDENT 5400 SHERIDAN BLVD LOT 111 ARVADA CO 80002-7034

CURRENT RESIDENT 5400 SHERIDAN BLVD LOT 100 ARVADA CO 80002-7035

CURRENT RESIDENT 5400 SHERIDAN BLVD LOT 112 ARVADA CO 80002-7034 CURRENT RESIDENT 5400 SHERIDAN BLVD LOT 81 ARVADA CO 80002-7035

CURRENT RESIDENT 5400 SHERIDAN BLVD LOT 113 ARVADA CO 80002-7034 CURRENT RESIDENT 5400 SHERIDAN BLVD LOT 82 ARVADA CO 80002-7035

CURRENT RESIDENT 5400 SHERIDAN BLVD LOT 114 ARVADA CO 80002-7034 CURRENT RESIDENT 5400 SHERIDAN BLVD LOT 83 ARVADA CO 80002-7035

CURRENT RESIDENT 5400 SHERIDAN BLVD LOT 115 ARVADA CO 80002-7034 CURRENT RESIDENT 5400 SHERIDAN BLVD LOT 84 ARVADA CO 80002-7035

CURRENT RESIDENT 5400 SHERIDAN BLVD LOT 116 ARVADA CO 80002-7034 CURRENT RESIDENT 5400 SHERIDAN BLVD LOT 85 ARVADA CO 80002-7035

CURRENT RESIDENT 5400 SHERIDAN BLVD LOT 117 ARVADA CO 80002-7034 CURRENT RESIDENT 5400 SHERIDAN BLVD LOT 86 ARVADA CO 80002-7035

CURRENT RESIDENT 5400 SHERIDAN BLVD LOT 118 ARVADA CO 80002-7034 CURRENT RESIDENT 5400 SHERIDAN BLVD LOT 87 ARVADA CO 80002-7035 CURRENT RESIDENT 5400 SHERIDAN BLVD LOT 88 ARVADA CO 80002-7035 CURRENT RESIDENT 5400 SHERIDAN BLVD LOT 98 ARVADA CO 80002-7035

CURRENT RESIDENT 5400 SHERIDAN BLVD LOT 89 ARVADA CO 80002-7035 CURRENT RESIDENT 5400 SHERIDAN BLVD LOT 99 ARVADA CO 80002-7035

CURRENT RESIDENT 5400 SHERIDAN BLVD LOT 90 ARVADA CO 80002-7035

CURRENT RESIDENT 5400 SHERIDAN BLVD LOT 261 ARVADA CO 80002-7036

CURRENT RESIDENT 5400 SHERIDAN BLVD LOT 91 ARVADA CO 80002-7035 CURRENT RESIDENT 5400 SHERIDAN BLVD LOT 262 ARVADA CO 80002-7036

CURRENT RESIDENT 5400 SHERIDAN BLVD LOT 92 ARVADA CO 80002-7035 CURRENT RESIDENT 5400 SHERIDAN BLVD LOT 263 ARVADA CO 80002-7036

CURRENT RESIDENT 5400 SHERIDAN BLVD LOT 93 ARVADA CO 80002-7035 CURRENT RESIDENT 5400 SHERIDAN BLVD LOT 264 ARVADA CO 80002-7036

CURRENT RESIDENT 5400 SHERIDAN BLVD LOT 94 ARVADA CO 80002-7035 CURRENT RESIDENT 5400 SHERIDAN BLVD LOT 265 ARVADA CO 80002-7036

CURRENT RESIDENT 5400 SHERIDAN BLVD LOT 95 ARVADA CO 80002-7035 CURRENT RESIDENT 5400 SHERIDAN BLVD LOT 266 ARVADA CO 80002-7036

CURRENT RESIDENT 5400 SHERIDAN BLVD LOT 96 ARVADA CO 80002-7035 CURRENT RESIDENT 5400 SHERIDAN BLVD LOT 267 ARVADA CO 80002-7036

CURRENT RESIDENT 5400 SHERIDAN BLVD LOT 97 ARVADA CO 80002-7035 CURRENT RESIDENT 5400 SHERIDAN BLVD LOT 268 ARVADA CO 80002-7036 CURRENT RESIDENT 5400 SHERIDAN BLVD LOT 269 ARVADA CO 80002-7036 CURRENT RESIDENT 5400 SHERIDAN BLVD LOT 279 ARVADA CO 80002-7036

CURRENT RESIDENT 5400 SHERIDAN BLVD LOT 270 ARVADA CO 80002-7036

CURRENT RESIDENT 5400 SHERIDAN BLVD LOT 280 ARVADA CO 80002-7036

CURRENT RESIDENT 5400 SHERIDAN BLVD LOT 271 ARVADA CO 80002-7036 CURRENT RESIDENT 5400 SHERIDAN BLVD LOT 241 ARVADA CO 80002-7037

CURRENT RESIDENT 5400 SHERIDAN BLVD LOT 272 ARVADA CO 80002-7036 CURRENT RESIDENT 5400 SHERIDAN BLVD LOT 242 ARVADA CO 80002-7037

CURRENT RESIDENT 5400 SHERIDAN BLVD LOT 273 ARVADA CO 80002-7036 CURRENT RESIDENT 5400 SHERIDAN BLVD LOT 243 ARVADA CO 80002-7037

CURRENT RESIDENT 5400 SHERIDAN BLVD LOT 274 ARVADA CO 80002-7036 CURRENT RESIDENT 5400 SHERIDAN BLVD LOT 244 ARVADA CO 80002-7037

CURRENT RESIDENT 5400 SHERIDAN BLVD LOT 275 ARVADA CO 80002-7036 CURRENT RESIDENT 5400 SHERIDAN BLVD LOT 245 ARVADA CO 80002-7037

CURRENT RESIDENT 5400 SHERIDAN BLVD LOT 276 ARVADA CO 80002-7036 CURRENT RESIDENT 5400 SHERIDAN BLVD LOT 246 ARVADA CO 80002-7037

CURRENT RESIDENT 5400 SHERIDAN BLVD LOT 277 ARVADA CO 80002-7036 CURRENT RESIDENT 5400 SHERIDAN BLVD LOT 247 ARVADA CO 80002-7037

CURRENT RESIDENT 5400 SHERIDAN BLVD LOT 278 ARVADA CO 80002-7036 CURRENT RESIDENT 5400 SHERIDAN BLVD LOT 248 ARVADA CO 80002-7037 CURRENT RESIDENT 5400 SHERIDAN BLVD LOT 249 ARVADA CO 80002-7037 CURRENT RESIDENT 5400 SHERIDAN BLVD LOT 259 ARVADA CO 80002-7037

CURRENT RESIDENT 5400 SHERIDAN BLVD LOT 250 ARVADA CO 80002-7037

CURRENT RESIDENT 5400 SHERIDAN BLVD LOT 260 ARVADA CO 80002-7037

CURRENT RESIDENT 5400 SHERIDAN BLVD LOT 251 ARVADA CO 80002-7037 CURRENT RESIDENT 5400 SHERIDAN BLVD LOT 221 ARVADA CO 80002-7038

CURRENT RESIDENT 5400 SHERIDAN BLVD LOT 252 ARVADA CO 80002-7037 CURRENT RESIDENT 5400 SHERIDAN BLVD LOT 222 ARVADA CO 80002-7038

CURRENT RESIDENT 5400 SHERIDAN BLVD LOT 253 ARVADA CO 80002-7037 CURRENT RESIDENT 5400 SHERIDAN BLVD LOT 223 ARVADA CO 80002-7038

CURRENT RESIDENT 5400 SHERIDAN BLVD LOT 254 ARVADA CO 80002-7037 CURRENT RESIDENT 5400 SHERIDAN BLVD LOT 224 ARVADA CO 80002-7038

CURRENT RESIDENT 5400 SHERIDAN BLVD LOT 255 ARVADA CO 80002-7037 CURRENT RESIDENT 5400 SHERIDAN BLVD LOT 225 ARVADA CO 80002-7038

CURRENT RESIDENT 5400 SHERIDAN BLVD LOT 256 ARVADA CO 80002-7037 CURRENT RESIDENT 5400 SHERIDAN BLVD LOT 226 ARVADA CO 80002-7038

CURRENT RESIDENT 5400 SHERIDAN BLVD LOT 257 ARVADA CO 80002-7037 CURRENT RESIDENT 5400 SHERIDAN BLVD LOT 227 ARVADA CO 80002-7038

CURRENT RESIDENT 5400 SHERIDAN BLVD LOT 258 ARVADA CO 80002-7037 CURRENT RESIDENT 5400 SHERIDAN BLVD LOT 228 ARVADA CO 80002-7038 CURRENT RESIDENT 5400 SHERIDAN BLVD LOT 229 ARVADA CO 80002-7038 CURRENT RESIDENT 5400 SHERIDAN BLVD LOT 239 ARVADA CO 80002-7038

CURRENT RESIDENT 5400 SHERIDAN BLVD LOT 230 ARVADA CO 80002-7038

CURRENT RESIDENT 5400 SHERIDAN BLVD LOT 240 ARVADA CO 80002-7038

CURRENT RESIDENT 5400 SHERIDAN BLVD LOT 231 ARVADA CO 80002-7038 CURRENT RESIDENT 5400 SHERIDAN BLVD LOT 201 ARVADA CO 80002-7039

CURRENT RESIDENT 5400 SHERIDAN BLVD LOT 232 ARVADA CO 80002-7038 CURRENT RESIDENT 5400 SHERIDAN BLVD LOT 202 ARVADA CO 80002-7039

CURRENT RESIDENT 5400 SHERIDAN BLVD LOT 233 ARVADA CO 80002-7038 CURRENT RESIDENT 5400 SHERIDAN BLVD LOT 203 ARVADA CO 80002-7039

CURRENT RESIDENT 5400 SHERIDAN BLVD LOT 234 ARVADA CO 80002-7038 CURRENT RESIDENT 5400 SHERIDAN BLVD LOT 204 ARVADA CO 80002-7039

CURRENT RESIDENT 5400 SHERIDAN BLVD LOT 235 ARVADA CO 80002-7038 CURRENT RESIDENT 5400 SHERIDAN BLVD LOT 205 ARVADA CO 80002-7039

CURRENT RESIDENT 5400 SHERIDAN BLVD LOT 236 ARVADA CO 80002-7038 CURRENT RESIDENT 5400 SHERIDAN BLVD LOT 206 ARVADA CO 80002-7039

CURRENT RESIDENT 5400 SHERIDAN BLVD LOT 237 ARVADA CO 80002-7038 CURRENT RESIDENT 5400 SHERIDAN BLVD LOT 207 ARVADA CO 80002-7039

CURRENT RESIDENT 5400 SHERIDAN BLVD LOT 238 ARVADA CO 80002-7038 CURRENT RESIDENT 5400 SHERIDAN BLVD LOT 208 ARVADA CO 80002-7039 CURRENT RESIDENT 5400 SHERIDAN BLVD LOT 209 ARVADA CO 80002-7039 CURRENT RESIDENT 5400 SHERIDAN BLVD LOT 219 ARVADA CO 80002-7039

CURRENT RESIDENT 5400 SHERIDAN BLVD LOT 210 ARVADA CO 80002-7039

CURRENT RESIDENT 5400 SHERIDAN BLVD LOT 220 ARVADA CO 80002-7039

CURRENT RESIDENT 5400 SHERIDAN BLVD LOT 211 ARVADA CO 80002-7039

CURRENT RESIDENT 5400 SHERIDAN BLVD LOT 181 ARVADA CO 80002-7040

CURRENT RESIDENT 5400 SHERIDAN BLVD LOT 212 ARVADA CO 80002-7039 CURRENT RESIDENT 5400 SHERIDAN BLVD LOT 182 ARVADA CO 80002-7040

CURRENT RESIDENT 5400 SHERIDAN BLVD LOT 213 ARVADA CO 80002-7039 CURRENT RESIDENT 5400 SHERIDAN BLVD LOT 183 ARVADA CO 80002-7040

CURRENT RESIDENT 5400 SHERIDAN BLVD LOT 214 ARVADA CO 80002-7039 CURRENT RESIDENT 5400 SHERIDAN BLVD LOT 184 ARVADA CO 80002-7040

CURRENT RESIDENT 5400 SHERIDAN BLVD LOT 215 ARVADA CO 80002-7039 CURRENT RESIDENT 5400 SHERIDAN BLVD LOT 185 ARVADA CO 80002-7040

CURRENT RESIDENT 5400 SHERIDAN BLVD LOT 216 ARVADA CO 80002-7039 CURRENT RESIDENT 5400 SHERIDAN BLVD LOT 186 ARVADA CO 80002-7040

CURRENT RESIDENT 5400 SHERIDAN BLVD LOT 217 ARVADA CO 80002-7039 CURRENT RESIDENT 5400 SHERIDAN BLVD LOT 187 ARVADA CO 80002-7040

CURRENT RESIDENT 5400 SHERIDAN BLVD LOT 218 ARVADA CO 80002-7039 CURRENT RESIDENT 5400 SHERIDAN BLVD LOT 188 ARVADA CO 80002-7040 CURRENT RESIDENT 5400 SHERIDAN BLVD LOT 189 ARVADA CO 80002-7040 CURRENT RESIDENT 5400 SHERIDAN BLVD LOT 199 ARVADA CO 80002-7040

CURRENT RESIDENT 5400 SHERIDAN BLVD LOT 190 ARVADA CO 80002-7040

CURRENT RESIDENT 5400 SHERIDAN BLVD LOT 200 ARVADA CO 80002-7040

CURRENT RESIDENT 5400 SHERIDAN BLVD LOT 191 ARVADA CO 80002-7040 CURRENT RESIDENT 5400 SHERIDAN BLVD LOT 361 ARVADA CO 80002-7041

CURRENT RESIDENT 5400 SHERIDAN BLVD LOT 192 ARVADA CO 80002-7040 CURRENT RESIDENT 5400 SHERIDAN BLVD LOT 362 ARVADA CO 80002-7041

CURRENT RESIDENT 5400 SHERIDAN BLVD LOT 193 ARVADA CO 80002-7040 CURRENT RESIDENT 5400 SHERIDAN BLVD LOT 363 ARVADA CO 80002-7041

CURRENT RESIDENT 5400 SHERIDAN BLVD LOT 194 ARVADA CO 80002-7040 CURRENT RESIDENT 5400 SHERIDAN BLVD LOT 364 ARVADA CO 80002-7041

CURRENT RESIDENT 5400 SHERIDAN BLVD LOT 195 ARVADA CO 80002-7040 CURRENT RESIDENT 5400 SHERIDAN BLVD LOT 365 ARVADA CO 80002-7041

CURRENT RESIDENT 5400 SHERIDAN BLVD LOT 196 ARVADA CO 80002-7040 CURRENT RESIDENT 5400 SHERIDAN BLVD LOT 366 ARVADA CO 80002-7041

CURRENT RESIDENT 5400 SHERIDAN BLVD LOT 197 ARVADA CO 80002-7040 CURRENT RESIDENT 5400 SHERIDAN BLVD LOT 367 ARVADA CO 80002-7041

CURRENT RESIDENT 5400 SHERIDAN BLVD LOT 198 ARVADA CO 80002-7040 CURRENT RESIDENT 5400 SHERIDAN BLVD LOT 368 ARVADA CO 80002-7041 CURRENT RESIDENT 5400 SHERIDAN BLVD LOT 369 ARVADA CO 80002-7041 CURRENT RESIDENT 5400 SHERIDAN BLVD LOT 379 ARVADA CO 80002-7041

CURRENT RESIDENT 5400 SHERIDAN BLVD LOT 370 ARVADA CO 80002-7041 CURRENT RESIDENT 5400 SHERIDAN BLVD LOT 380 ARVADA CO 80002-7041

CURRENT RESIDENT 5400 SHERIDAN BLVD LOT 371 ARVADA CO 80002-7041 CURRENT RESIDENT 5400 SHERIDAN BLVD LOT 321 ARVADA CO 80002-7042

CURRENT RESIDENT 5400 SHERIDAN BLVD LOT 372 ARVADA CO 80002-7041 CURRENT RESIDENT 5400 SHERIDAN BLVD LOT 322 ARVADA CO 80002-7042

CURRENT RESIDENT 5400 SHERIDAN BLVD LOT 373 ARVADA CO 80002-7041 CURRENT RESIDENT 5400 SHERIDAN BLVD LOT 323 ARVADA CO 80002-7042

CURRENT RESIDENT 5400 SHERIDAN BLVD LOT 374 ARVADA CO 80002-7041 CURRENT RESIDENT 5400 SHERIDAN BLVD LOT 324 ARVADA CO 80002-7042

CURRENT RESIDENT 5400 SHERIDAN BLVD LOT 375 ARVADA CO 80002-7041 CURRENT RESIDENT 5400 SHERIDAN BLVD LOT 325 ARVADA CO 80002-7042

CURRENT RESIDENT 5400 SHERIDAN BLVD LOT 376 ARVADA CO 80002-7041 CURRENT RESIDENT 5400 SHERIDAN BLVD LOT 326 ARVADA CO 80002-7042

CURRENT RESIDENT 5400 SHERIDAN BLVD LOT 377 ARVADA CO 80002-7041 CURRENT RESIDENT 5400 SHERIDAN BLVD LOT 327 ARVADA CO 80002-7042

CURRENT RESIDENT 5400 SHERIDAN BLVD LOT 378 ARVADA CO 80002-7041 CURRENT RESIDENT 5400 SHERIDAN BLVD LOT 328 ARVADA CO 80002-7042 CURRENT RESIDENT 5400 SHERIDAN BLVD LOT 329 ARVADA CO 80002-7042 CURRENT RESIDENT 5400 SHERIDAN BLVD LOT 339 ARVADA CO 80002-7042

CURRENT RESIDENT 5400 SHERIDAN BLVD LOT 330 ARVADA CO 80002-7042

CURRENT RESIDENT 5400 SHERIDAN BLVD LOT 340 ARVADA CO 80002-7042

CURRENT RESIDENT 5400 SHERIDAN BLVD LOT 331 ARVADA CO 80002-7042 CURRENT RESIDENT 5400 SHERIDAN BLVD LOT 301 ARVADA CO 80002-7043

CURRENT RESIDENT 5400 SHERIDAN BLVD LOT 332 ARVADA CO 80002-7042 CURRENT RESIDENT 5400 SHERIDAN BLVD LOT 302 ARVADA CO 80002-7043

CURRENT RESIDENT 5400 SHERIDAN BLVD LOT 333 ARVADA CO 80002-7042 CURRENT RESIDENT 5400 SHERIDAN BLVD LOT 303 ARVADA CO 80002-7043

CURRENT RESIDENT 5400 SHERIDAN BLVD LOT 334 ARVADA CO 80002-7042 CURRENT RESIDENT 5400 SHERIDAN BLVD LOT 304 ARVADA CO 80002-7043

CURRENT RESIDENT 5400 SHERIDAN BLVD LOT 335 ARVADA CO 80002-7042 CURRENT RESIDENT 5400 SHERIDAN BLVD LOT 305 ARVADA CO 80002-7043

CURRENT RESIDENT 5400 SHERIDAN BLVD LOT 336 ARVADA CO 80002-7042 CURRENT RESIDENT 5400 SHERIDAN BLVD LOT 306 ARVADA CO 80002-7043

CURRENT RESIDENT 5400 SHERIDAN BLVD LOT 337 ARVADA CO 80002-7042 CURRENT RESIDENT 5400 SHERIDAN BLVD LOT 307 ARVADA CO 80002-7043

CURRENT RESIDENT 5400 SHERIDAN BLVD LOT 338 ARVADA CO 80002-7042 CURRENT RESIDENT 5400 SHERIDAN BLVD LOT 308 ARVADA CO 80002-7043 CURRENT RESIDENT 5400 SHERIDAN BLVD LOT 309 ARVADA CO 80002-7043 CURRENT RESIDENT 5400 SHERIDAN BLVD LOT 319 ARVADA CO 80002-7043

CURRENT RESIDENT 5400 SHERIDAN BLVD LOT 310 ARVADA CO 80002-7043

CURRENT RESIDENT 5400 SHERIDAN BLVD LOT 320 ARVADA CO 80002-7043

CURRENT RESIDENT 5400 SHERIDAN BLVD LOT 311 ARVADA CO 80002-7043 CURRENT RESIDENT 5400 SHERIDAN BLVD LOT 281 ARVADA CO 80002-7044

CURRENT RESIDENT 5400 SHERIDAN BLVD LOT 312 ARVADA CO 80002-7043 CURRENT RESIDENT 5400 SHERIDAN BLVD LOT 282 ARVADA CO 80002-7044

CURRENT RESIDENT 5400 SHERIDAN BLVD LOT 313 ARVADA CO 80002-7043 CURRENT RESIDENT 5400 SHERIDAN BLVD LOT 283 ARVADA CO 80002-7044

CURRENT RESIDENT 5400 SHERIDAN BLVD LOT 314 ARVADA CO 80002-7043 CURRENT RESIDENT 5400 SHERIDAN BLVD LOT 284 ARVADA CO 80002-7044

CURRENT RESIDENT 5400 SHERIDAN BLVD LOT 315 ARVADA CO 80002-7043 CURRENT RESIDENT 5400 SHERIDAN BLVD LOT 285 ARVADA CO 80002-7044

CURRENT RESIDENT 5400 SHERIDAN BLVD LOT 316 ARVADA CO 80002-7043 CURRENT RESIDENT 5400 SHERIDAN BLVD LOT 286 ARVADA CO 80002-7044

CURRENT RESIDENT 5400 SHERIDAN BLVD LOT 317 ARVADA CO 80002-7043 CURRENT RESIDENT 5400 SHERIDAN BLVD LOT 287 ARVADA CO 80002-7044

CURRENT RESIDENT 5400 SHERIDAN BLVD LOT 318 ARVADA CO 80002-7043 CURRENT RESIDENT 5400 SHERIDAN BLVD LOT 288 ARVADA CO 80002-7044 CURRENT RESIDENT 5400 SHERIDAN BLVD LOT 289 ARVADA CO 80002-7044 CURRENT RESIDENT 5400 SHERIDAN BLVD LOT 299 ARVADA CO 80002-7044

CURRENT RESIDENT 5400 SHERIDAN BLVD LOT 290 ARVADA CO 80002-7044 CURRENT RESIDENT 5400 SHERIDAN BLVD LOT 300 ARVADA CO 80002-7044

CURRENT RESIDENT 5400 SHERIDAN BLVD LOT 291 ARVADA CO 80002-7044 CURRENT RESIDENT 5400 SHERIDAN BLVD LOT 381 ARVADA CO 80002-7045

CURRENT RESIDENT 5400 SHERIDAN BLVD LOT 292 ARVADA CO 80002-7044 CURRENT RESIDENT 5400 SHERIDAN BLVD LOT 382 ARVADA CO 80002-7045

CURRENT RESIDENT 5400 SHERIDAN BLVD LOT 293 ARVADA CO 80002-7044 CURRENT RESIDENT 5400 SHERIDAN BLVD LOT 383 ARVADA CO 80002-7045

CURRENT RESIDENT 5400 SHERIDAN BLVD LOT 294 ARVADA CO 80002-7044 CURRENT RESIDENT 5400 SHERIDAN BLVD LOT 384 ARVADA CO 80002-7045

CURRENT RESIDENT 5400 SHERIDAN BLVD LOT 295 ARVADA CO 80002-7044 CURRENT RESIDENT 5400 SHERIDAN BLVD LOT 385 ARVADA CO 80002-7045

CURRENT RESIDENT 5400 SHERIDAN BLVD LOT 296 ARVADA CO 80002-7044 CURRENT RESIDENT 5400 SHERIDAN BLVD LOT 386 ARVADA CO 80002-7045

CURRENT RESIDENT 5400 SHERIDAN BLVD LOT 297 ARVADA CO 80002-7044 CURRENT RESIDENT 5400 SHERIDAN BLVD LOT 387 ARVADA CO 80002-7045

CURRENT RESIDENT 5400 SHERIDAN BLVD LOT 298 ARVADA CO 80002-7044 CURRENT RESIDENT 5400 SHERIDAN BLVD LOT 388 ARVADA CO 80002-7045 CURRENT RESIDENT 5400 SHERIDAN BLVD LOT 389 ARVADA CO 80002-7045 CURRENT RESIDENT 5400 SHERIDAN BLVD LOT 343 ARVADA CO 80002-7047

CURRENT RESIDENT 5400 SHERIDAN BLVD LOT 390 ARVADA CO 80002-7045

CURRENT RESIDENT 5400 SHERIDAN BLVD LOT 344 ARVADA CO 80002-7047

CURRENT RESIDENT 5400 SHERIDAN BLVD LOT 391 ARVADA CO 80002-7045

CURRENT RESIDENT 5400 SHERIDAN BLVD LOT 345 ARVADA CO 80002-7047

CURRENT RESIDENT 5400 SHERIDAN BLVD LOT 392 ARVADA CO 80002-7045 CURRENT RESIDENT 5400 SHERIDAN BLVD LOT 346 ARVADA CO 80002-7047

CURRENT RESIDENT 5400 SHERIDAN BLVD LOT 393 ARVADA CO 80002-7045 CURRENT RESIDENT 5400 SHERIDAN BLVD LOT 347 ARVADA CO 80002-7047

CURRENT RESIDENT 5400 SHERIDAN BLVD LOT 394 ARVADA CO 80002-7045 CURRENT RESIDENT 5400 SHERIDAN BLVD LOT 348 ARVADA CO 80002-7047

CURRENT RESIDENT 5400 SHERIDAN BLVD LOT 395 ARVADA CO 80002-7045 CURRENT RESIDENT 5400 SHERIDAN BLVD LOT 349 ARVADA CO 80002-7047

CURRENT RESIDENT 5400 SHERIDAN BLVD LOT 400 ARVADA CO 80002-7045 CURRENT RESIDENT 5400 SHERIDAN BLVD LOT 350 ARVADA CO 80002-7047

CURRENT RESIDENT 5400 SHERIDAN BLVD LOT 341 ARVADA CO 80002-7047 CURRENT RESIDENT 5400 SHERIDAN BLVD LOT 351 ARVADA CO 80002-7047

CURRENT RESIDENT 5400 SHERIDAN BLVD LOT 342 ARVADA CO 80002-7047 CURRENT RESIDENT 5400 SHERIDAN BLVD LOT 352 ARVADA CO 80002-7047 CURRENT RESIDENT 5400 SHERIDAN BLVD LOT 353 ARVADA CO 80002-7047 CURRENT RESIDENT 5135 W 58TH AVE UNIT 5 ARVADA CO 80002-7049

CURRENT RESIDENT 5400 SHERIDAN BLVD LOT 354 ARVADA CO 80002-7047 CURRENT RESIDENT 5135 W 58TH AVE UNIT 7 ARVADA CO 80002-7049

CURRENT RESIDENT 5400 SHERIDAN BLVD LOT 355 ARVADA CO 80002-7047 CURRENT RESIDENT 5135 W 58TH AVE UNIT 8 ARVADA CO 80002-7049

CURRENT RESIDENT 5400 SHERIDAN BLVD LOT 356 ARVADA CO 80002-7047 CURRENT RESIDENT 5135 W 58TH AVE UNIT F1 ARVADA CO 80002-7049

CURRENT RESIDENT 5400 SHERIDAN BLVD LOT 357 ARVADA CO 80002-7047 CURRENT RESIDENT 5135 W 58TH AVE UNIT G ARVADA CO 80002-7049

CURRENT RESIDENT 5400 SHERIDAN BLVD LOT 358 ARVADA CO 80002-7047 CURRENT RESIDENT 5195 W 58TH AVE STE A ARVADA CO 80002-7050

CURRENT RESIDENT 5400 SHERIDAN BLVD LOT 359 ARVADA CO 80002-7047 CURRENT RESIDENT 5195 W 58TH AVE STE B ARVADA CO 80002-7050

CURRENT RESIDENT 5400 SHERIDAN BLVD LOT 360 ARVADA CO 80002-7047 CURRENT RESIDENT 5195 W 58TH AVE STE C ARVADA CO 80002-7050

CURRENT RESIDENT 5135 W 58TH AVE UNIT 2-3 ARVADA CO 80002-7049 CURRENT RESIDENT 5195 W 58TH AVE STE D ARVADA CO 80002-7050

CURRENT RESIDENT 5135 W 58TH AVE UNIT 4 ARVADA CO 80002-7049 CURRENT RESIDENT 5195 W 58TH AVE STE E ARVADA CO 80002-7050 **CURRENT RESIDENT CURRENT RESIDENT** 5195 W 58TH AVE STE F 5050 W 60TH AVE ARVADA CO 80002-7050 ARVADA CO 80003-6919 **CURRENT RESIDENT CURRENT RESIDENT** 5950 SHERIDAN BLVD 5775 TENNYSON ST ARVADA CO 80002-7113 ARVADA CO 80003-6923 **CURRENT RESIDENT CURRENT RESIDENT** 4752 W 60TH AVE UNIT A 5952 SHERIDAN BLVD ARVADA CO 80003-6900 ARVADA CO 80003-6923 **CURRENT RESIDENT CURRENT RESIDENT** 4752 W 60TH AVE UNIT B 5954 SHERIDAN BLVD ARVADA CO 80003-6900 ARVADA CO 80003-6923 **CURRENT RESIDENT CURRENT RESIDENT** 5849 TENNYSON ST 5956 SHERIDAN BLVD ARVADA CO 80003-6902 ARVADA CO 80003-6923 **CURRENT RESIDENT CURRENT RESIDENT** 5861 TENNYSON ST 5958 SHERIDAN BLVD ARVADA CO 80003-6902 ARVADA CO 80003-6923 CURRENT RESIDENT CURRENT RESIDENT 5981 TENNYSON ST 5960 SHERIDAN BLVD ARVADA CO 80003-6923 ARVADA CO 80003-6904

CURRENT RESIDENT
4600 W 60TH AVE
5962 SHERIDAN BLVD
ARVADA CO 80003-6911
ARVADA CO 80003-6923

CURRENT RESIDENT
4800 W 60TH AVE
5966 SHERIDAN BLVD
ARVADA CO 80003-6915
ARVADA CO 80003-6923

CURRENT RESIDENT
4940 W 60TH AVE
5968 SHERIDAN BLVD
ARVADA CO 80003-6917
ARVADA CO 80003-6923

CURRENT RESIDENT 5970 SHERIDAN BLVD ARVADA CO 80003-6923 CURRENT RESIDENT 5371 TENNYSON ST UNIT 5 DENVER CO 80212-4000

CURRENT RESIDENT 5972 SHERIDAN BLVD ARVADA CO 80003-6923

CURRENT RESIDENT 5371 TENNYSON ST UNIT 6 DENVER CO 80212-4000

CURRENT RESIDENT 5980 SHERIDAN BLVD ARVADA CO 80003-6923 CURRENT RESIDENT 4405 W 52ND AVE DENVER CO 80212-4006

CURRENT RESIDENT 4700 W 60TH AVE UNIT 2 ARVADA CO 80003-6928 CURRENT RESIDENT 4407 W 52ND AVE DENVER CO 80212-4006

CURRENT RESIDENT 4700 W 60TH AVE UNIT 3 ARVADA CO 80003-6928 CURRENT RESIDENT 4501 W 52ND AVE DENVER CO 80212-4007

CURRENT RESIDENT 4700 W 60TH AVE UNIT 4 ARVADA CO 80003-6928 CURRENT RESIDENT 4503 W 52ND AVE DENVER CO 80212-4007

CURRENT RESIDENT 5371 TENNYSON ST UNIT 1 DENVER CO 80212-4000 CURRENT RESIDENT 4525 W 52ND AVE DENVER CO 80212-4007

CURRENT RESIDENT 5371 TENNYSON ST UNIT 2 DENVER CO 80212-4000 CURRENT RESIDENT 4647 W 52ND AVE DENVER CO 80212-4008

CURRENT RESIDENT 5371 TENNYSON ST UNIT 3 DENVER CO 80212-4000 CURRENT RESIDENT 4401 W 52ND PL DENVER CO 80212-4012

CURRENT RESIDENT 5371 TENNYSON ST UNIT 4 DENVER CO 80212-4000 CURRENT RESIDENT 4421 W 52ND PL DENVER CO 80212-4012 CURRENT RESIDENT 4441 W 52ND PL DENVER CO 80212-4012 CURRENT RESIDENT 4821 W 52ND AVE APT 10J DENVER CO 80212-4041

CURRENT RESIDENT 4402 W SAINT CLAIR PL DENVER CO 80212-4040 CURRENT RESIDENT 4821 W 52ND AVE APT 10K DENVER CO 80212-4041

CURRENT RESIDENT 4821 W 52ND AVE APT 10A DENVER CO 80212-4041 CURRENT RESIDENT 4821 W 52ND AVE APT 10L DENVER CO 80212-4041

CURRENT RESIDENT 4821 W 52ND AVE APT 10B DENVER CO 80212-4041 CURRENT RESIDENT 4821 W 52ND AVE APT IOI DENVER CO 80212-4041

CURRENT RESIDENT 4821 W 52ND AVE APT 10C DENVER CO 80212-4041 CURRENT RESIDENT 4510 W SAINT CLAIR PL APT 101 DENVER CO 80212-4050

CURRENT RESIDENT 4821 W 52ND AVE APT 10D DENVER CO 80212-4041 CURRENT RESIDENT 4510 W SAINT CLAIR PL APT 102 DENVER CO 80212-4050

CURRENT RESIDENT 4821 W 52ND AVE APT 10E DENVER CO 80212-4041 CURRENT RESIDENT 4510 W SAINT CLAIR PL APT 103 DENVER CO 80212-4050

CURRENT RESIDENT 4821 W 52ND AVE APT 10F DENVER CO 80212-4041 CURRENT RESIDENT 4510 W SAINT CLAIR PL APT 105 DENVER CO 80212-4050

CURRENT RESIDENT 4821 W 52ND AVE APT 10G DENVER CO 80212-4041 CURRENT RESIDENT 4510 W SAINT CLAIR PL APT 106 DENVER CO 80212-4050

CURRENT RESIDENT 4821 W 52ND AVE APT 10H DENVER CO 80212-4041 CURRENT RESIDENT 4510 W SAINT CLAIR PL APT 107 DENVER CO 80212-4051 CURRENT RESIDENT 4510 W SAINT CLAIR PL APT 108 DENVER CO 80212-4051 CURRENT RESIDENT 4821 W 52ND AVE APT 11B DENVER CO 80212-4054

CURRENT RESIDENT 4510 W SAINT CLAIR PL APT 109 DENVER CO 80212-4051 CURRENT RESIDENT 4821 W 52ND AVE APT 11C DENVER CO 80212-4054

CURRENT RESIDENT 4510 W SAINT CLAIR PL APT 110 DENVER CO 80212-4051 CURRENT RESIDENT 4821 W 52ND AVE APT 11D DENVER CO 80212-4054

CURRENT RESIDENT 4510 W SAINT CLAIR PL APT 112 DENVER CO 80212-4051 CURRENT RESIDENT 4821 W 52ND AVE APT 11E DENVER CO 80212-4054

CURRENT RESIDENT 4510 W SAINT CLAIR PL APT 113 DENVER CO 80212-4052 CURRENT RESIDENT 4821 W 52ND AVE APT 11F DENVER CO 80212-4054

CURRENT RESIDENT 4510 W SAINT CLAIR PL APT 114 DENVER CO 80212-4052 CURRENT RESIDENT 4821 W 52ND AVE APT 11G DENVER CO 80212-4054

CURRENT RESIDENT 4510 W SAINT CLAIR PL APT 201 DENVER CO 80212-4052 CURRENT RESIDENT 4821 W 52ND AVE APT 11H DENVER CO 80212-4054

CURRENT RESIDENT 4510 W SAINT CLAIR PL APT 202 DENVER CO 80212-4052 CURRENT RESIDENT 4821 W 52ND AVE APT 11I DENVER CO 80212-4054

CURRENT RESIDENT 4510 W SAINT CLAIR PL APT 203 DENVER CO 80212-4052 CURRENT RESIDENT 4821 W 52ND AVE APT 11J DENVER CO 80212-4054

CURRENT RESIDENT 4821 W 52ND AVE APT 11A DENVER CO 80212-4054 CURRENT RESIDENT 4821 W 52ND AVE APT 11K DENVER CO 80212-4054 CURRENT RESIDENT 4821 W 52ND AVE APT 11L DENVER CO 80212-4054 CURRENT RESIDENT 4510 W SAINT CLAIR PL APT 213 DENVER CO 80212-4056

CURRENT RESIDENT 4510 W SAINT CLAIR PL APT 204 DENVER CO 80212-4055 CURRENT RESIDENT 4510 W SAINT CLAIR PL APT 214 DENVER CO 80212-4057

CURRENT RESIDENT 4510 W SAINT CLAIR PL APT 205 DENVER CO 80212-4055 CURRENT RESIDENT 4510 W SAINT CLAIR PL APT 215 DENVER CO 80212-4057

CURRENT RESIDENT 4510 W SAINT CLAIR PL APT 206 DENVER CO 80212-4055 CURRENT RESIDENT 4510 W SAINT CLAIR PL APT 301 DENVER CO 80212-4057

CURRENT RESIDENT 4510 W SAINT CLAIR PL APT 207 DENVER CO 80212-4055 CURRENT RESIDENT 4510 W SAINT CLAIR PL APT 302 DENVER CO 80212-4057

CURRENT RESIDENT 4510 W SAINT CLAIR PL APT 208 DENVER CO 80212-4055 CURRENT RESIDENT 4510 W SAINT CLAIR PL APT 303 DENVER CO 80212-4057

CURRENT RESIDENT 4510 W SAINT CLAIR PL APT 209 DENVER CO 80212-4056 CURRENT RESIDENT 4510 W SAINT CLAIR PL APT 305 DENVER CO 80212-4058

CURRENT RESIDENT 4510 W SAINT CLAIR PL APT 210 DENVER CO 80212-4056 CURRENT RESIDENT 4510 W SAINT CLAIR PL APT 306 DENVER CO 80212-4058

CURRENT RESIDENT 4510 W SAINT CLAIR PL APT 211 DENVER CO 80212-4056 CURRENT RESIDENT 4510 W SAINT CLAIR PL APT 307 DENVER CO 80212-4058

CURRENT RESIDENT 4510 W SAINT CLAIR PL APT 212 DENVER CO 80212-4056 CURRENT RESIDENT 4510 W SAINT CLAIR PL APT 308 DENVER CO 80212-4058 CURRENT RESIDENT 4510 W SAINT CLAIR PL APT 309 DENVER CO 80212-4058 CURRENT RESIDENT 5351 TENNYSON ST UNIT 1D DENVER CO 80212-4065

CURRENT RESIDENT 4510 W SAINT CLAIR PL APT 310 DENVER CO 80212-4058 CURRENT RESIDENT 5351 TENNYSON ST UNIT 2 DENVER CO 80212-4065

CURRENT RESIDENT 4510 W SAINT CLAIR PL APT 311 DENVER CO 80212-4059 CURRENT RESIDENT 4703 W 52ND AVE UNIT 100 DENVER CO 80212-4068

CURRENT RESIDENT 4510 W SAINT CLAIR PL APT 312 DENVER CO 80212-4059 CURRENT RESIDENT 4703 W 52ND AVE UNIT 99 DENVER CO 80212-4068

CURRENT RESIDENT 4510 W SAINT CLAIR PL APT 313 DENVER CO 80212-4059 CURRENT RESIDENT 4703 W 52ND AVE UNIT 101 DENVER CO 80212-4069

CURRENT RESIDENT 4510 W SAINT CLAIR PL APT 314 DENVER CO 80212-4059 CURRENT RESIDENT 4703 W 52ND AVE UNIT 102 DENVER CO 80212-4069

CURRENT RESIDENT 4510 W SAINT CLAIR PL APT 315 DENVER CO 80212-4059 CURRENT RESIDENT 4703 W 52ND AVE UNIT 103 DENVER CO 80212-4069

CURRENT RESIDENT 5351 TENNYSON ST UNIT 1A DENVER CO 80212-4065 CURRENT RESIDENT 4703 W 52ND AVE UNIT 104 DENVER CO 80212-4069

CURRENT RESIDENT 5351 TENNYSON ST UNIT 1B DENVER CO 80212-4065 CURRENT RESIDENT 4703 W 52ND AVE UNIT 105 DENVER CO 80212-4069

CURRENT RESIDENT 5351 TENNYSON ST UNIT 1C DENVER CO 80212-4065 CURRENT RESIDENT 4703 W 52ND AVE UNIT 106 DENVER CO 80212-4069 CURRENT RESIDENT 4703 W 52ND AVE UNIT 107 DENVER CO 80212-4069 CURRENT RESIDENT 4703 W 52ND AVE UNIT 301 DENVER CO 80212-4070

CURRENT RESIDENT 4703 W 52ND AVE UNIT 108 DENVER CO 80212-4069 CURRENT RESIDENT 4703 W 52ND AVE UNIT 302 DENVER CO 80212-4070

CURRENT RESIDENT 4703 W 52ND AVE UNIT 201 DENVER CO 80212-4069

CURRENT RESIDENT 4703 W 52ND AVE UNIT 303 DENVER CO 80212-4070

CURRENT RESIDENT 4703 W 52ND AVE UNIT 202 DENVER CO 80212-4069 CURRENT RESIDENT 4703 W 52ND AVE UNIT 304 DENVER CO 80212-4070

CURRENT RESIDENT 4703 W 52ND AVE UNIT 203 DENVER CO 80212-4069 CURRENT RESIDENT 4703 W 52ND AVE UNIT 305 DENVER CO 80212-4070

CURRENT RESIDENT 4703 W 52ND AVE UNIT 204 DENVER CO 80212-4069 CURRENT RESIDENT 4703 W 52ND AVE UNIT 306 DENVER CO 80212-4070

CURRENT RESIDENT 4703 W 52ND AVE UNIT 205 DENVER CO 80212-4069 CURRENT RESIDENT 4703 W 52ND AVE UNIT 307 DENVER CO 80212-4070

CURRENT RESIDENT 4703 W 52ND AVE UNIT 206 DENVER CO 80212-4069 CURRENT RESIDENT 4703 W 52ND AVE UNIT 308 DENVER CO 80212-4070

CURRENT RESIDENT 4703 W 52ND AVE UNIT 207 DENVER CO 80212-4069 CURRENT RESIDENT 4703 W 52ND AVE UNIT 401 DENVER CO 80212-4070

CURRENT RESIDENT 4703 W 52ND AVE UNIT 208 DENVER CO 80212-4069 CURRENT RESIDENT 4703 W 52ND AVE UNIT 402 DENVER CO 80212-4070 CURRENT RESIDENT 4703 W 52ND AVE UNIT 403 DENVER CO 80212-4070 CURRENT RESIDENT 4703 W 52ND AVE UNIT 505 DENVER CO 80212-4071

CURRENT RESIDENT 4703 W 52ND AVE UNIT 404 DENVER CO 80212-4070 CURRENT RESIDENT 4703 W 52ND AVE UNIT 506 DENVER CO 80212-4071

CURRENT RESIDENT 4703 W 52ND AVE UNIT 405 DENVER CO 80212-4070 CURRENT RESIDENT 4703 W 52ND AVE UNIT 507 DENVER CO 80212-4071

CURRENT RESIDENT 4703 W 52ND AVE UNIT 406 DENVER CO 80212-4070 CURRENT RESIDENT 4703 W 52ND AVE UNIT 508 DENVER CO 80212-4071

CURRENT RESIDENT 4703 W 52ND AVE UNIT 407 DENVER CO 80212-4070 CURRENT RESIDENT 4703 W 52ND AVE UNIT 601 DENVER CO 80212-4072

CURRENT RESIDENT 4703 W 52ND AVE UNIT 408 DENVER CO 80212-4070 CURRENT RESIDENT 4703 W 52ND AVE UNIT 602 DENVER CO 80212-4072

CURRENT RESIDENT 4703 W 52ND AVE UNIT 501 DENVER CO 80212-4071 CURRENT RESIDENT 4703 W 52ND AVE UNIT 603 DENVER CO 80212-4072

CURRENT RESIDENT 4703 W 52ND AVE UNIT 502 DENVER CO 80212-4071 CURRENT RESIDENT 4703 W 52ND AVE UNIT 604 DENVER CO 80212-4072

CURRENT RESIDENT 4703 W 52ND AVE UNIT 503 DENVER CO 80212-4071 CURRENT RESIDENT 4703 W 52ND AVE UNIT 605 DENVER CO 80212-4072

CURRENT RESIDENT 4703 W 52ND AVE UNIT 504 DENVER CO 80212-4071 CURRENT RESIDENT 4703 W 52ND AVE UNIT 606 DENVER CO 80212-4072 CURRENT RESIDENT 4703 W 52ND AVE UNIT 607 DENVER CO 80212-4072 CURRENT RESIDENT 4703 W 52ND AVE UNIT 801 DENVER CO 80212-4073

CURRENT RESIDENT 4703 W 52ND AVE UNIT 608 DENVER CO 80212-4072 CURRENT RESIDENT 4703 W 52ND AVE UNIT 802 DENVER CO 80212-4073

CURRENT RESIDENT 4703 W 52ND AVE UNIT 701 DENVER CO 80212-4072 CURRENT RESIDENT 4703 W 52ND AVE UNIT 803 DENVER CO 80212-4073

CURRENT RESIDENT 4703 W 52ND AVE UNIT 702 DENVER CO 80212-4072 CURRENT RESIDENT 4703 W 52ND AVE UNIT 804 DENVER CO 80212-4073

CURRENT RESIDENT 4703 W 52ND AVE UNIT 703 DENVER CO 80212-4072 CURRENT RESIDENT 4703 W 52ND AVE UNIT 805 DENVER CO 80212-4073

CURRENT RESIDENT 4703 W 52ND AVE UNIT 704 DENVER CO 80212-4072 CURRENT RESIDENT 4703 W 52ND AVE UNIT 806 DENVER CO 80212-4073

CURRENT RESIDENT 4703 W 52ND AVE UNIT 705 DENVER CO 80212-4072 CURRENT RESIDENT 4703 W 52ND AVE UNIT 807 DENVER CO 80212-4073

CURRENT RESIDENT 4703 W 52ND AVE UNIT 706 DENVER CO 80212-4072 CURRENT RESIDENT 4703 W 52ND AVE UNIT 808 DENVER CO 80212-4073

CURRENT RESIDENT 4703 W 52ND AVE UNIT 707 DENVER CO 80212-4072 CURRENT RESIDENT 4703 W 52ND AVE UNIT 901 DENVER CO 80212-4073

CURRENT RESIDENT 4703 W 52ND AVE UNIT 708 DENVER CO 80212-4072 CURRENT RESIDENT 4703 W 52ND AVE UNIT 902 DENVER CO 80212-4073 CURRENT RESIDENT 4703 W 52ND AVE UNIT 903 DENVER CO 80212-4073 CURRENT RESIDENT 5371 TENNYSON ST UNIT 11 DENVER CO 80212-4078

CURRENT RESIDENT 4703 W 52ND AVE UNIT 904 DENVER CO 80212-4073 CURRENT RESIDENT 5371 TENNYSON ST UNIT 12 DENVER CO 80212-4078

CURRENT RESIDENT 4703 W 52ND AVE UNIT 905 DENVER CO 80212-4073

CURRENT RESIDENT 5371 TENNYSON ST UNIT 7 DENVER CO 80212-4078

CURRENT RESIDENT 4703 W 52ND AVE UNIT 906 DENVER CO 80212-4073 CURRENT RESIDENT 5371 TENNYSON ST UNIT 8 DENVER CO 80212-4078

CURRENT RESIDENT 4703 W 52ND AVE UNIT 907 DENVER CO 80212-4073 CURRENT RESIDENT 5371 TENNYSON ST UNIT 9 DENVER CO 80212-4078

CURRENT RESIDENT 4703 W 52ND AVE UNIT 908 DENVER CO 80212-4073 CURRENT RESIDENT 4821 W 52ND AVE APT 12A DENVER CO 80212-4079

CURRENT RESIDENT 4461 W 52ND PL APT 1 DENVER CO 80212-4075 CURRENT RESIDENT 4821 W 52ND AVE APT 12B DENVER CO 80212-4079

CURRENT RESIDENT 4461 W 52ND PL APT 2 DENVER CO 80212-4075 CURRENT RESIDENT 4821 W 52ND AVE APT 12C DENVER CO 80212-4079

CURRENT RESIDENT 4461 W 52ND PL APT 3 DENVER CO 80212-4075 CURRENT RESIDENT 4821 W 52ND AVE APT 12D DENVER CO 80212-4079

CURRENT RESIDENT 5371 TENNYSON ST UNIT 10 DENVER CO 80212-4078 CURRENT RESIDENT 4821 W 52ND AVE APT 12E DENVER CO 80212-4079 CURRENT RESIDENT 4821 W 52ND AVE APT 12F DENVER CO 80212-4079 CURRENT RESIDENT 4821 W 52ND AVE APT 13A DENVER CO 80212-4080

CURRENT RESIDENT 4821 W 52ND AVE APT 12G DENVER CO 80212-4079

CURRENT RESIDENT 4821 W 52ND AVE APT 13B DENVER CO 80212-4080

CURRENT RESIDENT 4821 W 52ND AVE APT 12H DENVER CO 80212-4079 CURRENT RESIDENT 4821 W 52ND AVE APT 13C DENVER CO 80212-4080

CURRENT RESIDENT 4821 W 52ND AVE APT 12I DENVER CO 80212-4079 CURRENT RESIDENT 4821 W 52ND AVE APT 13D DENVER CO 80212-4080

CURRENT RESIDENT 4821 W 52ND AVE APT 12J DENVER CO 80212-4079 CURRENT RESIDENT 4821 W 52ND AVE APT 13E DENVER CO 80212-4080

CURRENT RESIDENT 4821 W 52ND AVE APT 12K DENVER CO 80212-4079 CURRENT RESIDENT 4821 W 52ND AVE APT 13F DENVER CO 80212-4080

CURRENT RESIDENT 4821 W 52ND AVE APT 12L DENVER CO 80212-4079 CURRENT RESIDENT 4821 W 52ND AVE APT 13G DENVER CO 80212-4080

CURRENT RESIDENT 4821 W 52ND AVE APT 12M DENVER CO 80212-4079 CURRENT RESIDENT 4821 W 52ND AVE APT 13H DENVER CO 80212-4080

CURRENT RESIDENT 4821 W 52ND AVE APT 12N DENVER CO 80212-4079 CURRENT RESIDENT 4821 W 52ND AVE APT 13I DENVER CO 80212-4080

CURRENT RESIDENT 4821 W 52ND AVE APT 12O DENVER CO 80212-4079 CURRENT RESIDENT 4821 W 52ND AVE APT 13J DENVER CO 80212-4080 CURRENT RESIDENT 4821 W 52ND AVE APT 13K DENVER CO 80212-4080

CURRENT RESIDENT 4821 W 52ND AVE APT 13L DENVER CO 80212-4080

CURRENT RESIDENT 4821 W 52ND AVE APT 13M DENVER CO 80212-4080

CURRENT RESIDENT 4821 W 52ND AVE APT 13N DENVER CO 80212-4080

CURRENT RESIDENT 4821 W 52ND AVE APT 13O DENVER CO 80212-4080



# **Square Lake** Subarea Plan

Board of County Commissioners– February 1, 2022 Case Manager: Layla Bajelan, Senior Long Range Planner









## **Background/ Plan Boundaries**

- Meeting held between the City of Arvada and Adams County (2019)
  - Opportunity to collaborate on a long-range planning document to provide consistency in land use and zoning between the City and the County
- Consultants: MIG
- Character Areas:
  - G-Line Area
  - Central Area
  - Southern Area



## **Planning Process**

- Inventory of existing conditions- provided a framework for opportunities and constraints
- Virtual Site Tour- County and City Staff, the Stakeholders, and the Technical Advisory Committee (S.W.O.T)
- In-person Site Visit- City and County Staff
- Adopted Long Range Plan Analysis
- TAC and SAC
- Community Open Houses
- Website/Online Survey



## **Adopted Long Range Plan Analysis**


#### **Adams County:**


- Imagine Adams County Comp. Plan (2012)
- Adams County Balanced Housing Plan (2018)
- Berkley Neighborhood Plan (2008)
- Clear Creek Corridor Master Plan (2018)
- Making Connections (2016)

CLEAR CREEK CORRIDOR

Southwest Adams County Framework Plan (2005)







**City of Arvada:** 

- Arvada Clear Creek Corridor Plan (2019)
- Arvada Comp. Plan (2014)
- **Arvada Transit Station Framework** Plan (2007)
- Imagine Arvada Parks, Trails and Open Space Master Plan (2016)



## **Community Open Houses Report Out**

- Community Open House #1
  - Virtual
  - S.W.O.T
- Community Open House #2- Wednesday June 23, 2021
  - Clear Creek Valley Park
  - About 20 attendees (residents and local business owners from across the Subarea)
  - Stations included Draft Recommendations for the Plan
- Community Open House #3- Saturday, August 21, 2021
  - Arvada Days Festival-Clear Creek Valley Park
  - About 75 attendees (residents, local business owners, and frequent visitors from across the Subarea surrounding areas)
  - Stations included Priority Recommendations proposed within the Plan

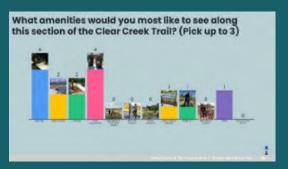




#### **Committees**

- <u>Technical Advisory Committee (TAC):</u>
  - 5 Meetings
  - Various City and County Staff Members, MHFD, CDOT, Berkley Sanitation District, CDPHE, and RTD
  - Contributions included:
    - Building upon recent and upcoming efforts
    - Brainstorming best solutions
    - Critical feedback on analysis and deliverables
- Stakeholder Advisory Committee (SAC):
  - 5 Meetings
  - 32 members primarily representing residents, property owners, and business owners in and near the study area
  - Contributions included:
    - Understanding of the area and the interests of the community
    - Ensuring that the recommendations in the Plan ref ect the Subarea's unique character and culture
    - Helped spread the word about the plan





### **Priority Plan Recommendations**

- Complete Streets
- Future Land Use Scenario
- Open Space Connections
- Environmental Constraints







#### **Future Land Use- G-Line Area**



#### Mixed Use Residentia



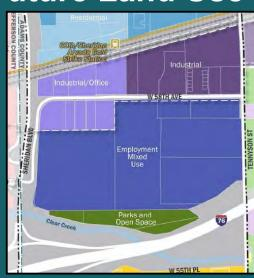


#### Mixed Use





### Future Land Use- Central Area



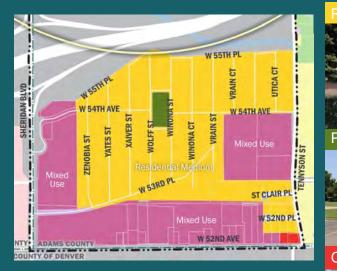








### **Future Land Use- Southern Area**









#### **Plan Priorities**

- TOD on RTD Parcel
- Gold Strike Station Access
- Underpass Improvements
- Ralston Road Intersection
- Sheridan Pedestrian Connections of I-76 Ramps
- Clear Creek Trail
- Development Along Sheridan
- Preservation of the Berkley Village Mobile Home Park
- Implementation Strategies
  - Priority Order
  - Action Item
  - Jurisdiction/Character Area
  - Timeline







#### Public/Referral Agency Comments

- Public Comment (4)
  - Support (2)- Excitement over the Complete Streets and improvements it will bring to the area
  - Concern (2)- Activity Center FLU, Height of the TOD proposed on the RTD parcel
- Referral Agency Comments (17)
  - · No concerns, support for the vision of the Plan
  - TCHD- Commends the County for Complete Streets/Preservation of Mobile Home Park
  - City of Westminster- Commends the City/County on their work, Interest in completing a similar Plan for Lowell Blvd.
  - Interest in commenting on specific projects

#### Staff Recommendation

PLN2021-00011; Square Lake Subarea Plan

• Staff recommends APPROVAL of the subject request (PLN2021-00011) with 3 Findings-of-Fact

#### Recommended Findings-of-Fact

- 1. The Comprehensive Plan amendment is consistent with the goals and policies of the Adams County Comprehensive Plan.
- 2. The Comprehensive Plan amendment is consistent and/or compatible with the land use, transportation, and open space maps in the Adams County Comprehensive Plan.
- 3. The Comprehensive Plan amendment advances the health, safety, and welfare of the citizens and property owners of Adams County.